



Social trail to gravel bar at Hasting Landing.



Social trail to gravel bar at Hasting Landing.



Gravel bar at Hasting Landing looking upstream.



Concessioner van and trailer entering Hasting Landing.



Vehicles positioned for loading and unloading at Hasty Landing.



Amphitheater on the Lost Valley Trail.



First steps on Lost Valley Trail to Eden Falls.




Drainage crossing/safety (trip) hazard on Lost Valley Trail.



Drainage crossing on Lost Valley Trail.



Social trail leading to creek from Lost Valley Trail.



Creek bed along Lost Valley Trail with social trail.


Old beech tree beside Lost Valley Trail.



Flagstone drainage crossing on Lost Valley Trail.

Natural drainage crossing on Lost Valley Trail.


Huge muscadine vine hanging from tree near Lost Valley Trail.




Last steps leading down to Eden Falls viewing area.




Rocks and roots in Lost Valley trail presenting trip hazards.




Rocks and roots in Lost Valley trail presenting trip hazards.



Natural bridge at Eden Falls.




First steps leading up to Eden Cave.



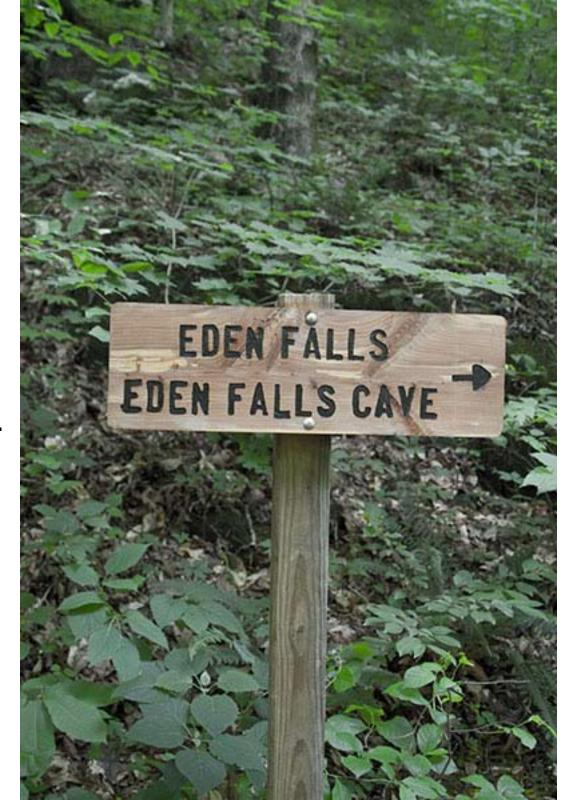
Eden Falls along the trail leading up to the cave from the natural bridge.

Huecos, or pockets, in lime-stone along the trail up to Eden Cave.





Petrified wood embedded in limestone on Lost Valley Trail.



NPS sign at the Lost Valley Trail.



Trillium alongside Lost Valley Trail.