



Rush Landing ramp exit road looking uphill from ramp.



Embankment on downstream side of Rush Landing ramp.




Existing gravel parking lot at Rush Landing.




Bowman road at Rush Landing.



Side road from Bowman road into powerline right-of-way.




Existing powerline right-of-way that parallels the Bowman road.




Bowman road looking back toward ramp from proposed turnaround loop.



Existing powerline right-of-way from proposed turnaround location.



Existing powerline right-of-way from proposed turnaround location.



Spring Creek Road/County Road 99 at proposed parking turnout location.



Hasty landing from the water showing the existing ramp to the gravel bar.



Existing ramp to gravel bar at Hasty Landing.





Existing ramp to gravel bar at Hasty Landing.




Existing ramp to gravel bar from Hasty Landing parking lot.

Additional ramp to gravel bar at the upstream end of the Hasty Landing parking lot.






A canoeist carrying gear up the ramp from the gravel bar.




More canoeists bring a canoe up the ramp at the end of the parking lot.



Proposed location of new trail to re-located bathroom at Hasty Landing.




Proposed location of new trail to re-located bathroom at Hasty Landing.




Proposed location of new bathroom at Hasty Landing.




Hasty Landing parking lot with oak tree in the middle.



Hasty Landing parking lot with oak tree in the middle.



Uphill side of Hasty Landing parking lot showing tree obstruction.



Social trail to the gravel bar at Hasty Landing.



Social trail to the gravel bar at Hasty Landing.



Social trail to the gravel bar at Hasty Landing.