U.S. Department of the Interior National Park Service, Northeast Region

FINDING OF NO SIGNIFICANT IMPACT SHOREBIRD MANAGEMENT PLAN

Cape Cod National Seashore
Massachusetts

INTRODUCTION

The National Park Service (NPS) has prepared this Finding of No Significant Impact for the Shorebird Management Plan/Environmental Assessment (September 2018) for Cape Cod National Seashore (national seashore). The Shorebird Management Plan / Environmental Assessment (EA) and this Finding of No Significant Impact (FONSI) were prepared in accordance with the National Environmental Policy Act of 1969 (NEPA) (42 U.S.C. 4321 et seq.); the regulations of the Council on Environmental Quality (40 Code of Federal Regulations [CFR] 1500–1508); and NPS Director's Order 12: Conservation Planning, Environmental Impact Analysis, and Decision-making (2011) and its accompanying NPS NEPA Handbook (2015).

The EA evaluated four alternatives for an integrated, comprehensive, and adaptive approach to conservation and management of special status shorebirds within the national seashore, while providing for recreational uses to the extent possible. The new management plan is needed because the current Standard Operating Plan (1994, updated 2012) for the management of threatened and endangered shorebird species at the national seashore has become outdated. The Standard Operating Plan has guided national seashore efforts in protecting and managing shorebirds based on the best available information at the time it was prepared. However, it is no longer adequate because conditions have changed and current biological information provides a better understanding of the federal and state listed (threatened) piping plover (*Charadrius melodus*), the federal and state listed (endangered) roseate tern (*Sterna dougallii dougallii*), and the federal listed (threatened) red knot (*Calidris canutus rufa*), and other special status shorebirds.

During preparation of the EA, the NPS consulted with federal and state agencies, tribes, interested and affected parties, and the general public. The EA was made available for a 60-day review period from November 2015 through January 2016. Comments received included: suggestions for new alternative elements or implementation ideas; questions regarding the adequacy of the data used; requests for more detail on proposed management actions; and opposition to the use of lethal predator management and increased restrictions on recreational uses. An analysis of the comments received on the EA with NPS responses to substantive comments is attached to this FONSI (Attachment A).

As a result of the comments received, the EA was revised to clarify actions regarding self-contained vehicles and aerial recreational activities, as well as clarifications and corrections made to the text with regard to terminology, history of exclosure use in the national seashore, and updates to trends and references. The revised EA (September 2018) incorporating all of the changes noted above is attached to this FONSI (Attachment B).

DECISION (SELECTED ACTION)

The NPS has selected Alternative B: Increased Protection and Flexible Management Plus Additional Management of Predator Impacts, which was identified as the NPS preferred alternative in the EA. As a result of agency and public comments, Alternative B has been modified; thus, the selected action in this FONSI is Alternative B with the following changes:

 Clarification regarding self-contained vehicle areas allowed per the 1998 Negotiated Regulations (1998 Neg Regs). Clarification of restrictions and prohibitions on aerial recreational activities (hang-gliding, paragliding, kitesurfing/kiteboarding) based on 36 CFR 2.17 and the Superintendent's Compendium.

Under the selected action, the national seashore would manage shorebirds to improve productivity to meet recovery goals through a combination of increased shorebird protection by implementing additional geographic or temporal restrictions paired with flexible management at specific high visitation areas to maintain visitor access, plus decrease predator impacts by implementing additional nonlethal and selective lethal management practices to reduce loss of nests and chicks. The full description of the selected action is provided on pages 36-43 of the revised EA attached to this FONSI (Attachment B). In summary, the selected action:

- Continues symbolic fencing and buffers to protect shorebirds in most areas as currently implemented (pages 36, 37).
- Eliminates symbolic fencing and buffers at the 6 life-guarded beaches (compared to 4 currently exempted) as well the main pedestrian paths and parking lots associated with each life-guarded beach, increasing the area of life-guarded beach available to visitors (pages 36, 37).
- Allows for reduced symbolic fencing in the ORV corridor under certain conditions (page 37).
- Allows for flexible management (reducing or eliminating protective measures) of up to 5 pairs of nesting piping plovers in specific high-visitation areas to accommodate visitor use (compared to 3 pairs currently subject to flexible management) (page 38).
- Continues existing use restrictions to protect nesting shorebirds with additional closures and use restrictions to provide greater protection for staging and migratory shorebirds (pages 38-40).
- Continues current restrictions and prohibitions on aerial recreational activities that disturb
 shorebirds; i.e., places restrictions on the time and location of kite surfing within the national
 seashore; prohibits hang gliding and paragliding; and prohibits the use of small hand-held aerial
 devices in proximity to posted shorebird areas and on life-guarded beaches (page 40).
- Establishes an integrated, adaptive predator management program to reduce loss of nests and chicks due to predation that includes non-lethal techniques (e.g., garbage management, education, electric fencing) and the option of lethal techniques for selective removal of mammalian and avian predators if needed (pages 40-43).

The selected action also includes the actions that were common to all alternatives evaluated that are described on pages 17-21 of the revised EA.

MITIGATION MEASURES

The selected action incorporates US Fish and Wildlife Service (USFWS) and US Department of Agriculture (USDA) Animal and Plant Health Inspection Service (APHIS) methodologies and best management practices. No additional mitigation measures are necessary.

FINDING OF NO SIGNIFICANT IMPACT

As described in the EA, both adverse and beneficial impacts on park resources will occur as a result of implementing the selected action. However, no significant, adverse impacts were identified that would require analysis in an environmental impact statement.

The selected action will result in substantial beneficial impacts on shorebirds due to a reversal in the current trend of productivity decline for nesting shorebirds and reduced disturbance to migrating and

staging shorebirds. These management actions maintain the integrity of the species and their habitat and increase protection on a regional and local scale.

The selected action will result in a slight reduction in the number of predators in the national seashore due to selective lethal removal of individuals that are preying on shorebird eggs and chicks. Overall, it is expected that the number of predators removed will be small and predator populations in the national seashore and surrounding Cape Cod region are expected to remain stable and viable.

The selected action will result in some adverse impacts on visitor use and experience caused by the increased restrictions, closures, and activity bans in some areas during certain times of the year. These negative impacts may be experienced more by visitors who tend to be more specific in their use of the national seashore such as boaters, dog walkers, and wildlife watchers. In the context of visitor enjoyment of the national seashore and providing appropriate recreational uses, these negative impacts are considered minor because while some visitors will notice more restrictions, other visitors may benefit from new or reduced restrictions. Overall, the majority of visitors would continue to use and experience the national seashore and have access to a variety of recreational opportunities.

Under the selected action, some visitors may opt to visit other destinations on the Cape due to restrictions or visit at different times of the year; however, businesses would continue to support visitors that visit the Cape, which would result in no overall change to the local economy. Businesses that rely on tourism and recreation may benefit from more predictable restrictions and closures and therefore plan accordingly.

The cumulative impacts of the selected action were examined in the environmental assessment. The selected action contributes some adverse impacts and some beneficial impacts to shorebirds, predator species, visitors, and the local socioeconomic environment but where the selected action contributes to adverse cumulative impacts, that incremental contribution does not result in cumulatively significant adverse impacts.

In summary, the selected action will result in some negative impacts on predator species, some visitors, and the socioeconomic environment, but no potential for significant adverse impacts was identified. No highly uncertain or controversial impacts, unique or unknown risks, significant adverse cumulative effects, or elements of procedures were identified. Implementation of the selected action will not violate any federal, state, or local environmental protection law.

For the reasons described above, the National Park Service has determined that an environmental impact statement is not required for this action and thus will not be prepared.

DECISION REACHED AND RATIONALE

All of the action alternatives evaluated (Alternatives B, C, and D) meet project objectives to support the USFWS recovery goals for piping plover productivity; provide an environment for increased productivity and contribute to state, regional, and national conservation goals for beach nesting, and staging and migrating shorebirds; provide clear direction for day-to-day operations; and be adaptable to and sustainable in changing conditions over time. However, the NPS selected Alternative B, "Increased Protection and Flexible Management," because it would result in the most benefits to shorebirds by providing an environment for reversing current productivity declines while maintaining consistent and predictable access at specific high visitor use areas even with some additional recreational use restrictions related to shorebird protection.

The selected action is best at minimizing new impacts and reducing existing impacts to special status shorebirds while maintaining, to the extent possible, recreational uses and visitor experience within the seashore. Visitors would experience increased restrictions, closures, and activity bans in some areas during certain times of the year. However, the area available to visitors at the life-guarded beaches would be maximized, to the extent possible, and their associated parking lots would be open on a reliable schedule.

There may be additional areas of beach opened due to possible lifting of beach restrictions earlier in the season. There would be more restrictions on boaters, dog walkers, and wildlife watchers. However, the protection this affords to nesting shorebirds could improve early-season productivity, which could result in a shortening of restrictions in the late summer months and reducing restrictions on some uses in specific areas, especially the high visitation areas.

For these reasons and in consideration of the likely environmental impacts described in this Finding of No Significant Impact, I have decided to select "Alternative B: Increased Protection and Flexible Management Plus Additional Management of Predator Impacts," for implementation with the modifications described above. A determination of non-impairment is attached to this FONSI (Attachment C).

Recommended:

Brian Carlstrom, Superintendent

Cape Cod National Seashore

National Park Service

Date

January 30, 2019
Date

Approved:

Gay Vietzke, Regional Director

Northeast Region National Park Service

Attachment A:

Comment Analysis Report

Attachment B:

Revised Environmental Assessment

Attachment C:

Non-Impairment Determination

ATTACHMENT A COMMENT ANALYSIS REPORT

CONTENTS

INTRODUCTION
Public and Agency Review1
Summary of Correspondence Received
Comment Analysis Methodology4
Summary of Comments Received5
Substantive Comment Report with NPS Responses 7
AL4010 - ALTERNATIVE: THE NO-ACTION ALTERNATIVE IS NOT DESCRIBED ACCURATELY 8
Concern Statement8
Response 8
Concern Statement9
Response 9
AL4015 - ALTERNATIVES: NEW ELEMENT FOR MANAGEMENT ACTIVITIES (GENERAL) 11
Concern Statement11
Response 11
Concern Statement
Response 12
AL4017 - ALTERNATIVES: NEW ELEMENT FOR MANAGEMENT - TRASH MANAGEMENT 14
Concern Statement14
Response 14
AL4018 - ALTERNATIVES: NEW ELEMENT FOR MANAGEMENT - VISITOR BEHAVIOR AND
COMPLIANCE
Concern Statement
Response 16
AL4019 - ALTERNATIVES: NEW ELEMENT FOR MANAGEMENT - AREA AND BEACH CLOSURES1
Concern Statement
Response 17
Concern Statement
Response 18
AL4020 - ALTERNATIVES: NEW ELEMENT FOR MANAGEMENT - PET MANAGEMENT AND RESTRICTIONS
Concern Statement 19
Response 19
AL4021 - ALTERNATIVES: NEW ELEMENT FOR RECREATION - ORV USE

Shorebird Management Plan EA - Comment Analysis Report

Concern Statement	20
Response 20	
AL4023 - ALTERNATIVES: NEW METRICS AND CRITERIA FOR SHOREBIRD MANAGEMENT	21
Concern Statement	21
Response 21	
Concern Statement	22
Response 22	
AL4024 - ALTERNATIVES: ALTERNATIVE ELEMENTS ARE UNCLEAR OR NEED MORE	•
EXPLANATION	
Concern Statement	23
Response 23	00
Concern Statement	23
Response 23	00
Concern Statement	23
Response 24	
Concern Statement	24
Response 24	
AL4025 - ALTERNATIVES: NEW ELEMENT FOR LETHAL PREDATOR MANAGEMENT ACTIVITI 27	ES
Concern Statement	27
Response 27	
Concern Statement	27
Response 27	
AL4026 - ALTERNATIVES: IMPLEMENTATION OF LETHAL PREDATOR MANAGEMENT ELEMENT IS UNCLEAR OR NEEDS MORE EXPLANATION	-
Concern Statement	29
Response 29	
Concern Statement	29
Response 29	
Concern Statement	33
Response 33	
AL4027 - ALTERNATIVES: NEW ELEMENT - PUBLIC OUTREACH AND RELATIONS	35
Concern Statement	35
Representative Quote(s) Error! Bookmark not defined	d.
Response 35	
AL4028 - ALTERNATIVES: NEW ELEMENT FOR AERIAL ACTIVITIES	36

Concern St	tatement				36
Response	36				
	ATIVES: NEW ELEMENT				
Concern St	tatement				38
Response	38				
-	CY OF DATA AND SCIEN				
Concern St	tatement				39
Response	39				
Concern St	tatement				39
Representa	ative Quote(s)	E	rror! Bookm	ark not def	ined.
Response	39				
	CY OF DATA AND SCIEN				
Concern St	tatement				41
Response	41				
KITEBOARDIN	CY OF DATA AND SCIENG AND PARAGLIDING ON tatement	SHOREBIRDS			42
Response					
VISITORS ON	CY OF DATA AND SCIENG SHOREBIRDS				45
Response	45				
Concern St Response	tatement				46
-	tatement				46
-	tatement				47
	CY OF DATA AND SCIENG				
Concern St	tatement				49
Response	49				
	CY OF DATA AND SCIENT				

Shorebird Management Plan EA - Comment Analysis Report

Concern Statement	51
Response 51	
Concern Statement	51
Response 52	
DS1009 - ADEQUACY OF DATA AND SCIENCE USED FOR ANALYSIS OF THE EFFECTIVENESS OF LETHAL PREDATOR MANAGEMENT	
Concern Statement	56
Response 56	
Concern Statement	56
Response 56	
Concern Statement	58
Response 58	
DS1010 - ADEQUACY OF DATA, SCIENCE, AND ANALYSIS USED FOR HUMAN BEHAVIOR CAUSING INCREASE IN PREDATOR POPULATION	59
Concern Statement	59
Response 59	
GA3000 - IMPACT ANALYSIS: GENERAL METHODOLOGY FOR ESTABLISHING IMPACTS/EFFECTS	60
Concern Statement	60
Response 60	
Concern Statement	60
Response 60	
ON1000 - OTHER NEPA ISSUES: GENERAL COMMENTS	61
Concern Statement	61
Response 61	
Concern Statement	62
Response 62	
Concern Statement	62
Response 62	
PN5000 - PURPOSE AND NEED: REGULATORY FRAMEWORK	65
Concern Statement	65
Response 65	
PN8000 - PURPOSE AND NEED: OBJECTIVES IN TAKING ACTION	68
Concern Statement	68
Response 68	
SE2000 - SOCIOECONOMICS: METHODOLOGY AND ASSUMPTIONS	69

Shorebird Management Plan EA - Comment Analysis Report

Response 69)				
VE4000 - VISITOR	EXPERIENCE: I	MPACT OF PRO	POSAL AND ALTE	RNATIVES	. 70
Concern Sta	tement				. 70
Response 70	l				
Concern Sta	tement				. 71
Response 71	-				

INTRODUCTION

Pursuant to the National Environmental Policy Act of 1969 (NEPA) and its implementing regulations (40 *Code of Federal Regulations* [CFR] 1500–1508) and National Park Service (NPS) Director's Order 12: *Conservation Planning, Environmental Impact Analysis, and Decision-making* (2011), and accompanying NPS NEPA Handbook (2015), the National Park Service prepared an environmental assessment (EA) to evaluate alternatives for a shorebird management plan for Cape Cod National Seashore (national seashore), Massachusetts. This report describes how the National Park Service considered all of the comments received on the Shorebird Management Plan / Environmental Assessment for Cape Cod National Seashore and provides responses to substantive comments.

PUBLIC AND AGENCY REVIEW

The EA was available for public and agency review from November 10, 2015 through January 10, 2016. The availability of the EA was announced through the national seashore's website (www.nps.gov/caco), through elected officials and appropriate local and state agencies, and through press releases. The document was made available on the NPS Planning, Environment, and Public Comment (PEPC) website. The public was encouraged to submit comments electronically through the NPS PEPC website, by US Postal Service or other mail delivery service, or hand delivery directly to the superintendent at national seashore headquarters.

A public open house event was held on November 17, 2015. Written public comments were accepted at the open house and entered into the PEPC system as correspondences.

SUMMARY OF CORRESPONDENCE RECEIVED

During the comment period, a total of 2,354 pieces of correspondence were received by one of the following methods: hard copy letter via mail or in-person delivery to the national seashore, written statement provided at a public meeting, e-mail, or entered directly into the PEPC website. All correspondence delivered by any of those methods were entered into the PEPC system for analysis.

There were five form letters representing 1,620 signatures resulting in 727 unique pieces of correspondence.

Of the 727 unique pieces of correspondence received, 709 (97.5%) were from the United States and 18 (2.5%) from Great Britain, Canada, and other countries. The majority of the correspondences (464 [63.8%]) were from the state of Massachusetts. The majority of correspondence came from individuals associated with conservation organizations (68%) or unaffiliated individuals (31%).

Table 1. Distribution by State

State	Percentage	Number of Correspondences
Massachusetts	63.8 %	464
Unknown	7.4 %	54
New York	5.8 %	42
Florida	2.3 %	17
Connecticut	1.9 %	14
California	1.7 %	12
New Hampshire	1.5 %	11
Rhode Island	1.5 %	11
New Jersey	1.2 %	9
Pennsylvania	1.1 %	8
Virginia	1.0 %	7
Texas	1.0 %	7
North Carolina	0.8 %	6
Vermont	0.8 %	6
Michigan	0.8 %	6
Maryland	0.7 %	5
Illinois	0.7 %	5
Washington	0.6 %	4
Oregon	0.6 %	4
Ohio	0.6 %	4
Kansas	0.4 %	3
Wisconsin	0.4 %	3
Tennessee	0.4 %	3

State	Percentage	Number of Correspondences
Colorado	0.3 %	2
Nebraska	0.3 %	2
Arizona	0.3 %	2
Missouri	0.3 %	2
South Carolina	0.3 %	2
Utah	0.1 %	1
Idaho	0.1 %	1
Arkansas	0.1 %	1
New Mexico	0.1 %	1
Alaska	0.1 %	1
Montana	0.1 %	1
Nevada	0.1 %	1
Minnesota	0.1 %	1
Oklahoma	0.1 %	1
Maine	0.1 %	1
South Dakota	0.1 %	1
Kentucky	0.1 %	1
Total		727

Table 2. Correspondence Signature by Organization Type

Organization Type	Correspondences	Signatures
Conservation/Preservation	5	1,620
Recreational Groups	1	1
State Government	2	2
Town or City Government	2	2
Unaffiliated Individual	717	729
Total	727	2,354

COMMENT ANALYSIS METHODOLOGY

Once all the correspondence was entered into PEPC, each was read and specific comments in each correspondence were identified. Of the correspondences, 1,246 comments were extracted, including 526 (42%) substantive comments, and 719 (58%) nonsubstantive comments.

In order to categorize comments, each comment was given a code to identify the general content of a comment and to group similar comments together. A total of 47 codes were used to categorize all of the public comments received. An example of a code developed for this project is A4010 – Alternative: The No-Action Alternative is Not Described Accurately. In some cases, the same comment may be categorized under more than one code, reflecting the fact that the comment may contain more than one issue or idea.

During coding, comments were also classified as substantive or nonsubstantive. As explained in section 4.6A of the 2015 NPS NEPA Handbook, a substantive comment does one or more of the following:

- Question, with a reasonable basis, the accuracy of information presented in the plan/EA.
- Question, with reasonable basis, the adequacy of the environmental analysis.
- Offer reasonable alternatives other than those presented in the plan/EA.
- Cause changes or revisions in the proposal.

Substantive comments raise, debate, or question a point of fact or policy. Comments in favor of or against the proposed action or alternatives, or comments that only agree or disagree with NPS policy, are not considered substantive. While all comments were read and considered, only those determined to be substantive are explicitly addressed by the NPS responses provided in this report.

Under each code, all substantive comments were grouped by similar themes, and those groups were summarized with a "concern statement." A concern statement summarizes the issues and ideas expressed in the comments that are grouped under that code. For example, under the code AL4010 – Alternative: The No-Action Alternative is Not Described Accurately, the concern statement is, "Commenters state that alternative A should be rewritten because it does not accurately reflect the language in the *Code of*

Federal Regulations for self-contained vehicles (SCV) and off-road vehicles (ORV)." This one concern statement captures all of the comments grouped under that code.

SUMMARY OF COMMENTS RECEIVED

The 526 substantive comments fell into 28 codes. Approximately 71% of the comments fell under three broad topics. The first broad topic included suggestions of new alternative elements or implementation ideas (31%). The second broad topic addressed the adequacy of the data used in the development of alternatives and the impacts analysis (27%). The third topic was to provide more definition of management actions (13%).

The 766 nonsubstantive comments fell into 19 codes. Most of the comments expressed an opinion of support or opposition for methods or alternatives, with a few comments relating to topics outside the scope of the shorebird management plan / EA. Of the nonsubstantive comments, the majority opposed alternative D and the use of lethal predator management.

The following tables display the number of comments that fall under each code or topic and the percentage of comments under each code.

TABLE 3. CORRESPONDENCE BY SUBSTANTIVE CODES

Code	Description	Correspondences	Signatures
AL4010	Alternative: No-Action Alternative Is Not Described Accurately	33	33
AL4015	Alternatives: New Element for Management Activities (General)	41	47
AL4017	Alternatives: New Element for Management – Trash Management	33	34
AL4018	Alternatives: New Element for Management – Visitor Behavior and Compliance	2	2
AL4019	Alternatives: New Element for Management – Area and Beach Closures	31	31
AL4020	Alternatives: New Element for Management – Pet Management and Restrictions	1	1
AL4021	Alternatives: New Element for Recreation – ORV Use	7	7
AL4023	Alternatives: New Metrics and Criteria for Shorebird Management	6	7
AL4024	Alternatives: Implementation of Non-Lethal Management Elements Is Unclear or Needs More Explanation	19	24
AL4025	Alternatives: New Element for Lethal Predator Management Activities	8	9

Code	Description	Correspondences	Signatures
AL4026	Alternatives: Implementation of Lethal Predator Management Elements Is Unclear or Needs More Explanation	10	11
AL4027	Alternatives: New Element – Public Outreach and Relations	2	2
AL4028	Alternatives: New Element for Aerial Activities	18	19
AL4029	Alternatives: New Element for Non-Lethal Predator Management – Use of Deterrents	3	3
DS1001	Adequacy of Data and Science Used for Analysis of Impacts to Piping Plover	9	11
DS1002	Adequacy of Data and Science Used for Analysis of Impacts Roseate Terns and Other Migrating Shorebirds	2	2
DS1004	Adequacy of Data and Science Used for Analysis of Impacts from Kiteboarding and Para/hang Gliding on Shorebirds	58	58
DS1006	Adequacy of Data and Science Used for Analysis of Impacts from Visitors on Shorebirds	14	15
DS1007	Adequacy of Data and Science Used for Assumptions That Visitors Will Keep Predators out of Areas and Therefore Away from Shorebirds.	5	5
DS1008	Adequacy of Data and Science Used for Analysis of Impacts of Avicide Use on Non-Target Species	31	37
DS1009	Adequacy of Data and Science Used for Analysis of the Effectiveness of Lethal Predator Management	12	12
DS1010	Adequacy of Data, Science and Analysis Used for Human Behavior Causing Increase in Predator Population	4	5
GA3000	Impact Analysis: General Methodology for Establishing Impacts/ Effects	31	31
ON1000	Other NEPA Issues: General Comments	17	17
PN5000	Purpose and Need: Regulatory Framework	4	4
PN8000	Purpose and Need: Objectives in Taking Action	5	6
SE2000	Socioeconomics: Methodology and Assumptions	7	7
VE4000	Visitor Experience: Impact of Proposal and Alternatives	38	38

Table 4. Correspondence by Nonubstantive Codes

Code	Description	Correspondences	Signatures
AL4001	Alternatives: Opposes Lethal Predator Management	387	396
AL4002	Alternatives: Opposes Ban to Aerial Activities	68	68
AL4003	Alternatives: Opposes the Preferred Alternative	32	34
AL4004	Alternatives: Supports the Preferred Alternative	8	8
AL4005	Alternatives: Supports Alternative D	48	1,664
AL4007	Alternatives: Opposes Additional Restrictions on ORVs	2	2
AL4008	Alternatives: Does Not Support Any of the Alternatives	4	4
AL4009	Alternatives: Opposes the Use of Poison	87	87
AL4011	Alternatives: Supports The No-Action Alternative (A)	3	3
AL4012	Alternatives: Does Not Support Increased Flexible Management	3	4
AL4013	Alternatives: Oppose Additional Restrictions on Visitors	6	6
AL4014	Alternatives: Oppose Increase in Recreational Opportunities	3	3
AL4016	Alternatives: New Element for Management – The Use of Exclosures and Fencing	8	9
GA3001	Impact Analysis: Adequacy of Science and Data Used in the Impacts Analysis	1	1
MI1000	Miscellaneous Non-Substantive Comments	19	24
MI1001	Miscellaneous Out of Scope Comments	5	5
VU2000	Visitor Use: Methodology and Assumptions	2	2
VU4000	Visitor Use: Impact of Proposal and Alternatives	1	1

SUBSTANTIVE COMMENT REPORT WITH NPS RESPONSES

The following report summarizes the substantive comments received during the public comment period and provides NPS responses. Where noted in the NPS response, clarifications and corrections to the text of the EA are reflected in the revised EA provided as Attachment B of the Finding of No Significant Impact.

AL4010 – ALTERNATIVE: THE NO-ACTION ALTERNATIVE IS NOT DESCRIBED ACCURATELY

CONCERN STATEMENT

(Concern ID: 57506) Commenters state that alternative A should be rewritten because it does not accurately reflect the language in the *Code of Federal Regulations* for self-contained vehicles and off-road vehicles. One commenter questioned the accuracy of the number of miles of ORV corridor stated in the EA.

RESPONSE

In response to comments, the National Park Service has revised the description of alternative A, the noaction alternative, on page 25 of the revised EA to clarify that management of self-contained vehicles within the ORV corridor would continue to follow the 1998 Negotiated Regulations (Neg Regs) that state:

"Self-contained vehicles will continue to be managed as they have in the past. A self-contained vehicle is a vehicle with water or chemical toilet and a permanently installed holding tank able to hold a minimum of three days of waste material. It is recognized that self-contained vehicles need to be located within close proximity to a beach access route. They also need to be located on a wider section of beach away from vegetation. The access route for self-contained vehicles must be fairly flat and stable. These factors will limit the possible locations for this activity. The committee agreed that, while the location of the self-contained parking area may need to shift somewhat, neither the scale nor the general level of impact would increase."

The Neg Regs allow two designated SCV areas with a maximum combined capacity of 100 vehicles. Presently and in the past, self-contained vehicle area(s) have been at Race Point North and/or Race Point South to the extent possible. The locations of the SCV areas are based on bird nesting activity and geography including beach surface configuration and tidal conditions to allow both SCV parking and protection of shorebird nesting habitat. These changes to the description of alternative A are incorporated into the revised EA.

The description of alternative B, the NPS preferred alternative, has also been revised and incorporated into the revised EA to clarify that the management of SCV areas under alternative B would be the same as under alternative A (symbolic fencing).

The statement on page 83 of the EA (84 of the revised EA) regarding the number of miles of ORV corridor is correct. The ORV-designated beach corridor from Provincetown to Truro is 8.5 miles. This was established in the Neg Regs according to the amount of beach that was available at the time the Neg Regs were published in 1998. The amount of beach available to ORVs has not changed since the Neg Regs were published, but the number of miles available in any given year is dependent on conditions such as erosion causing narrow beaches. Commenters are correct in saying that some areas of the ORV corridor have not been open but that is not due entirely to shorebird protection measures. It is because conditions along the beaches have caused the corridor to become too narrow to support vehicle traffic and, according to the Neg Regs, the over-sand route will be closed if surface configuration prevents travel along that section of the corridor.

CONCERN STATEMENT

(Concern ID: 57508) Commenters state that the description of alternative A is not status quo because it introduces new actions and restrictions that are not in current management documents.

RESPONSE

Page 23 of the EA states that: "Under the no-action alternative, the National Park Service would continue current procedures for managing and protecting shorebirds. Under the no-action alternative, the national seashore staff would continue to implement existing separate policies, programs, and updated guidance. The primary management procedures are defined in the existing standard operating procedure, which was developed in 1994 and revised and updated in 2012. The standard operating procedure describes management tools and actions, including symbolic fencing and buffer areas, flexible management, use restrictions, predator management, and other protection measures." The Final 2012 Shorebird Management Standard Operating Procedures (SOP) generally adhere to the following documents:

- 1994 Cape Cod National Seashore Standard Operating Procedures for Shorebird Management, signed 9/1/94
- Negotiated Rule for Cape Cod National Seashore Off-Road Vehicle Use as described in Federal Register Vol. 63 No 36 Tuesday February 24, 1998
- Finding of No Significant Impact (FONSI) and Alternative Selection Options for Managing ORV Access, Cape Cod National Seashore, signed June 2007. The FONSI specifies that shorebird management will be consistent with the state's 1993 Guidelines for Managing Recreational Use of Beaches to Protect Piping Plovers, Terns, and Their Habitats in Massachusetts
- Kite surfing as described in the Superintendent's Compendium
- Appendixes G and F of the 1996 US Fish and Wildlife Service (USFWS) Piping Plover (Charadrius melodus) Atlantic Coast Population Revised Recovery Plan
- Migratory Bird Treaty Act of 1918 (MBTA)
- Staging ROST terns: procedures developed in 2011

The shorebird management actions described under alternative A, the no-action alternative, are the actions that have been implemented by the national seashore each year for the protection of shorebirds since the 1994 standard operating procedure was developed and since it was updated in 2012. The national seashore makes every effort to make visitors aware of area closures and restrictions. Some short-term closures are announced via temporary signage and through visitor contact at visitor centers. Longer-term closures are made public via press releases. Management actions for a particular year are summarized in the national seashore's annual shorebird management reports, which are posted on the park's website.

It is possible that perceived differences are due to the fact that shorebird management actions in the national seashore can vary considerably from year to year. For example, conditions vary because of the number of nesting and migrating shorebirds present, the locations of suitable nesting habitat and concentrations of migrating shorebirds, width of beaches, etc. Also, some of the underlying documents listed above allow flexibility in management actions and area closures. And depending on when a visitor comes to the national seashore and which activities they pursue, some visitors may not encounter the full

Shorebird Management Plan EA - Comment Analysis Report

range of area closures, restrictions, or other actions that the national seashore may currently take for the protection of shorebirds. Finally, new bird species have recently become federally listed under the Endangered Species Act (ESA) (e.g., roseate tern and red knots), which influences changes in management actions at the seashore.

AL4015 – ALTERNATIVES: NEW ELEMENT FOR MANAGEMENT ACTIVITIES (GENERAL)

CONCERN STATEMENT

(Concern ID: 57509) Commenters state that lethal methods for predator control should not be used and suggest additional non-lethal methods for predator control.

RESPONSE

In developing this shorebird management plan, the national seashore evaluated many options for controlling predation on shorebirds that included both non-lethal and lethal methods. In the EA, two of the alternatives analyzed in detail - Alternatives A and D - are entirely non-lethal; i.e., neither of these alternatives used any lethal methods for controlling predators. Likewise, we carefully considered all of the additional suggestions for non-lethal predator control techniques that were submitted. The national seashore recognizes that addressing excessive levels of predation will have many different aspects to it, including non-lethal ones. However, it is important to recognize that the area the national seashore is charged to protect comprises approximately 44 miles of beaches, including private and town property within its boundaries. In addition, much of the human food subsidy for the lower Cape's predator populations (food waste and trash, road kill, wildlife feeders) originates outside the national seashore's boundaries in the communities that surround the national seashore. Thus, the challenge in applying nonlethal methods is that they must be effective and practical over an extended area, achievable within the national seashore's staff and funding limitations, and within the national seashore's power and ability to accomplish. For example, in addition to being impractical, relocating wildlife is illegal in Massachusetts. In addition, although the use of shells as cover material could be effective in some situations, it is not practical for the national seashore due to the extent of beach used by nesting shorebirds and the variability in nesting locations from year to year.

We agree that excessive trash left behind by visitors may attract predators such as foxes, gulls, and crows. Because of this, the National Park Service has a carry-in/carry-out policy to avoid having trash cans or dumpsters attract predators to beach areas. The national seashore is committed to evaluating a variety of options to enhance trash management, including increased education for visitors on the carry-in/carry-out policy and an afternoon or evening pick-up of litter. The national seashore has no control over managing trash outside its boundaries but would continue to educate and advise neighboring towns and private citizens about their role in trash management and impacts on wildlife.

The national seashore agrees with the comment regarding removal of predator perches near nesting shorebirds, where practical. Methods to frighten predators away, such as whistles, lasers, and falconry, would not be desirable because these methods would also scare the nesting shorebirds, disturbing and displacing them from their nesting area.

The national seashore will continue to use predator exclosures around some piping plover nests (see page 40 of the EA, page 41 of the revised EA). Exclosures can be an effective way to protect piping plover eggs, but exclosures do not protect the chicks as they leave the safety of the exclosure to feed a few hours after hatching. Non-lethal electric fencing may be installed around discrete, well-defined nesting areas (such as tern colonies) to prevent/reduce mammalian predation on nests and chicks. But, such fencing does not keep out avian predators such as crows, and it is not a practical solution for piping plovers because they are not colonial and nest singly across many miles of beach. Tern shelters have been used in

the past at the national seashore and would continue to be evaluated for use to provide shade and shelter to tern chicks.

CONCERN STATEMENT

(Concern ID: 57513) Commenters request clarification on the use of exclosures and state that the national seashore should be using more exclosures.

RESPONSE

Nest exclosures have been used to protect piping plover nests at the national seashore with great success throughout most of the 1990s and early 2000s. However in 2012 and 2013, no exclosures were used at the national seashore. Reasons for this decision were based on past and present observations and conditions including: (1) although exclosures can greatly increase nest survival, their benefits were outweighed by the increased frequency of predators keying into them, causing nest abandonment and an increased risk of adult mortality; (2) when predators keyed into an exclosure and the exclosure was removed (due to concerns of adult plover mortality), the nest was usually lost to predation soon after removal; and (3) it was not advantageous to put the adult birds at risk to protect the eggs only to have the chicks predated once they left the safety of the exclosures. These observations and concerns, which were common to managing nesting piping plovers across their range, were further reinforced by population models indicating that annual adult survival was the main factor influencing overall population growth. Thus, the impact of exclosure use on plover demographics was thought to be negative by the logic that even minor changes in annual adult survival may outweigh the gains in productivity resulting from exclosure use. By the end of the last decade, exclosure use was suspended at many sites across the US Atlantic population breeding range, and temporarily banned in Canada, with the new USFWS guidance that exclosures should not be used except in situations where there is an extremely compelling reason to deploy them.

In response to this dilemma of whether or not to exclose, a working group of academics and wildlife managers was formed in 2012 with the aim of developing a structured decision framework to determine the effect of exclosures on plover population growth in light of an array of conditions that would presumably vary from year to year, from site to site, and even from nest to nest. The group compiled historical data on nest success, exclosure use, and adult mortality from several Atlantic piping plover populations across the East Coast, including from the national seashore. They used an age-structured matrix projection model to estimate population growth in the presence and absence of exclosure use. This model was more sensitive and refined than the previously described demographic models, in part because it used data specific to exclosure use or absence from specific sites rather than averaging reproductive output across entire regions where exclosure use was variable. Preliminary results from this effort indicate that the complete absence of exclosure use was actually more harmful to overall population growth than the slight uptick in adult mortality that often resulted from exclosure use. The model showed that the gains in nest success were great enough to offset the decrease in adult survival in terms of population growth.

The national seashore's choice to discontinue exclosure use in 2012 and 2013 has provided valuable nest success and adult mortality data in the complete absence of exclosure use. This data is being used in conjunction with the exclosure use data, setting the framework for the very robust "before-after control-impact" study design at the national seashore to evaluate the positive and negative effects of exclosure use on piping plover recruitment. A final report on our findings and recommendations is forthcoming upon synthesis of the results of the study.

In light of these recent findings, the national seashore decided to cautiously resume the use of exclosures in 2014 as part of its own investigation into the effects of exclosure use. The current use of exclosures in

the national seashore is described under alternative A, the no-action alternative (pages 32–33, pages 32-34 of the revised EA). The two commonly used predator exclosure designs include the circular exclosure and the canopy exclosure. Predator exclosures are deployed to reduce the chance of predation on eggs. The use of exclosures would be evaluated annually and/or on a case-by-case basis. If an exclosure is used, the nest would be monitored after installation until an adult returns to the nest, resumes incubation, and then changes places with its mate. If neither adult returns to the nest within 60 minutes, or the bird's behavior appears abnormal (i.e., showing signs of stress including running in and out of the base of the exclosure), the exclosure would be removed. To reduce the chance of predation on eggs, some incomplete clutches may be exclosed before the pair is actively incubating eggs. If the incomplete nest is then abandoned, a re-nest attempt may not be exclosed until complete and the pair is actively incubating eggs to evaluate if the pair accepts the exclosure around the nest. Exclosures may also be removed at any time during incubation if there is concern for the safety of the adult birds. Examples of when removal could occur include: (1) if there is an adult mortality or vandalism at the exclosure or at a nearby exclosure, or (2) if predators are keying into the exclosure. Nests would not be exclosed when they are: (1) located in thick vegetation, (2) located on the side of a dune or cliff that precluded installing an exclosure due to slope or nest location, or (3) when a group of exclosed nests have been abandoned on a single day at a particular site and there are concerns regarding adult piping plover mortality associated with exclosure use. Exclosures may also be removed if tracking or direct observations indicate that predators are keying into (repetitively visiting and/or searching for) exclosures and harassing incubating adults. Under alternative B, the national seashore also proposes using electric fences.

Page 33 of the EA (page 34 of the revised EA) indicates that: "Exclosures may also be removed at any time during incubation if there is concern for the safety of the adult birds. Examples of when removal could occur include: (1) if there is an adult mortality or vandalism at the exclosure or at a nearby exclosure, or (2) if predators are keying into the exclosure." The park has removed exclosures in the past for these reasons.

The national seashore is currently participating in a larger exclosure modeling study with participants from sites along the Atlantic Coast led by State University of New York (SUNY) College of Environmental Science and Forestry. The study evaluates the effects of exclosures on piping plover nest survival at various sites and abandonment of the pairs when exclosures are installed around the nests. The results will be used to develop ways to help predict site-specific effects of management actions including the use of exclosures and its effect on population growth rate.

Further explanation of the history of exclosure use at the national seashore has been added to appendix D of the revised EA.

AL4017 – ALTERNATIVES: NEW ELEMENT FOR MANAGEMENT – TRASH MANAGEMENT

CONCERN STATEMENT

(Concern ID: 57514) Commenters state that the national seashore should include more trash management strategies in the alternatives to reduce garbage left on beaches that becomes a food source for predators, resulting in more predators foraging in shorebird nesting habitat.

RESPONSE

We agree that excessive trash left behind by visitors may attract predators such as foxes, gulls, and crows. Because of this, the National Park Service has a carry-in/carry-out policy to avoid having trash cans or dumpsters attract predators to beach areas. The national seashore is committed to evaluating a variety of options to enhance trash management, including increased education for visitors on the carry-in/carry-out policy and an afternoon or evening pick-up of litter. The national seashore has no control over managing trash outside its boundaries, but would continue to educate and advise neighboring towns and private citizens about their role in trash management and impacts on wildlife.

The National Park Service is proposing additional trash management in each of the action alternatives (B, C, and D), which is described on page 40 in alternative B (pages 40-41 of the revised EA). In addition to the existing carry-in/carry-out policy, the national seashore staff would evaluate a variety of options to enhance trash management including installing predator-proof receptacles, improved pick-up where needed (especially on life-guarded beaches near nesting areas), and increased interpretive and educational efforts to inform visitors of the importance of the carry-in/carry-out trash policy. The national seashore staff would educate residents of the surrounding communities about this problem and encourage appropriate trash management to reduce the availability of garbage to opportunistic wildlife species.

As stated previously, it is important to recognize that the area the national seashore is charged to protect comprises more than 40 miles of beaches, including private and town property within its boundaries. In addition, much of the human food subsidy for the lower Cape's predator populations (food waste and trash, road kill, wildlife feeders) originates outside the national seashore's boundaries, in the communities that surround the national seashore. Thus, the challenge in applying trash management methods is that they must be effective and practical over an extended area, achievable within the national seashore's staff and funding limitations, and within the national seashore's power and ability to accomplish. For example, the national seashore staff cannot prevent trash that originates outside its boundaries from washing up in the tides.

On page 20, "Actions Common to All Alternatives," the EA states: "Education, Outreach, and Public Involvement— Educating the public about the natural history, biology, and threats to nesting and staging shorebirds is important for increasing public understanding and gaining support for shorebird management that would foster public stewardship and help facilitate shorebird recovery. National seashore interpretation, education, and shorebird management staff would collaborate on program development by selecting informative messages, and providing a variety of media/delivery methods to communicate with the public.

 Concessioners, permit holders, summer seasonal employees, volunteers, contractors, and partners would be required to be briefed on shorebird protection measures, trash management, and impacts of feeding wildlife."

Shorebird Management Plan EA - Comment Analysis Report

In addition, the national seashore has numerous web links on its website to educate visitors about proper trash management and disposal and why it is so important. Rangers and other national seashore staff also interact with visitors directly on trash disposal issues, and the national seashore supports a volunteer program for trash cleanup. The national seashore would continue these programs. However, for reasons stated above, continued and enhanced trash management is not sufficient to solve the predation issues.

AL4018 – ALTERNATIVES: NEW ELEMENT FOR MANAGEMENT – VISITOR BEHAVIOR AND COMPLIANCE

CONCERN STATEMENT

(Concern ID: 57515) Commenters provide suggestions for improving visitor behavior and compliance with regulations regarding trash disposal imposed by the national seashore for the protection of shorebirds.

RESPONSE

The tools that national seashore staff have available to influence visitor and public behavior include education and enforcement of regulations. On page 20, "Actions Common to All Alternatives," the EA states: "Education, Outreach, and Public Involvement—Educating the public about the natural history, biology, and threats to nesting and staging shorebirds is important for increasing public understanding and gaining support for shorebird management that would foster public stewardship and facilitate shorebird recovery. National seashore interpretation, education, and shorebird management staff would collaborate on program development by selecting informative messages and providing a variety of media/delivery methods to communicate with the public.

Concessioners, permit holders, summer seasonal employees, volunteers, contractors, and partners would be required to be briefed on shorebird protection measures, trash management, and impacts of feeding wildlife.

In addition, the national seashore website contains links and documents to educate visitors on restrictions, regulations, and proper etiquette, and why each is so important. Rangers and other national seashore staff also interact with visitors directly to inform and educate them about the threats to shorebirds, appropriate behavior, and compliance with national seashore regulations. The national seashore would continue these programs within its budget and staffing allocations.

The National Park Service cannot regulate behavior and activities outside the boundaries of the national seashore. However, also common to all alternatives and described on pages 20-21 of the EA, the national seashore staff has increased efforts in communication and coordination among the national seashore, neighboring towns, and private landowners regarding shorebird management.

AL4019 – ALTERNATIVES: NEW ELEMENT FOR MANAGEMENT – AREA AND BEACH CLOSURES

CONCERN STATEMENT

(Concern ID: 57517) Commenters state that the alternatives do not provide enough detail for the public to understand how current access would be affected and request clarification on how the national seashore would decide to close specific areas, how buffers would be established, and what criteria would be used to make the decision.

RESPONSE

Area closure, buffers, and decision criteria are described under each alternative in Chapter 2 of the EA, and a summary table is included in Appendix G. Area closures to protect shorebirds are described on pages 23–31 for alternatives A and C; pages 35–39 (36-40 in the revised EA) for alternative B; and pages 45–47 for alternative D of the EA (pages 46-48 of the revised EA).

In general, under alternatives A and C, a decision to close an area would be based on arrival and departure dates of staging/migrating/nesting shorebirds; number of migratory shorebirds present in a certain area; and the potential for disturbance based on the location, species, and shorebird tolerance for visitor and recreational activity. A few clarifications have been added to alternative A and include:

- Page 24 of the EA originally stated that, "Limited areas of unoccupied suitable habitat may not be fenced to establish an ORV corridor on beaches that are wide enough to provide a 30-foot-wide ORV travel/parking corridor above the berm crest." The following has been incorporated into the revised EA: "Most suitable habitat for piping plovers along the ORV corridor would be symbolically fenced to protect breeding, feeding, or sheltering birds. To accommodate more width where it would not affect nesting plovers, this protective fencing could be moved inland 30 feet (9 meters) in limited areas of suitable habitat that are unoccupied by plovers; that is, no piping plovers are currently attempting to establish territories or nests and where the beach is wide enough to provide an adequate ORV travel/parking corridor above the berm crest. Apart from those limited exceptions, most of the suitable habitat for plovers along the ORV corridor would be symbolically fenced."
- Page 25 of the EA originally stated: "SCV areas would be accommodated when possible as described in the 1998 Neg Regs. Symbolic fencing would be adjusted to allow a SCV area where no shorebird activity is present (prior to Memorial Day weekend, SCV area would be 0.1 mile or less; starting Friday before Memorial Day weekend, two SCV areas combined would be 0.3 mile or less long); if there were only one SCV area it would not exceed 0.2 mile long; SCV area would be no larger than 75 feet deep during nesting/staging." This statement has been replaced in the revised EA with: "The Neg Regs allow for two designated SCV areas with a maximum combined capacity of 100 vehicles. Presently and in the past, SCV area(s) have been located at Race Point North and/or Race Point South to the extent possible. The locations of the SCV areas are based on bird nesting activity and geography including beach surface configuration and tidal conditions to allow for both SCV parking and protection of shorebird nesting habitat."

Under alternative B, the proposed action and NPS preferred alternative, the intention is to manage shorebirds to improve productivity to meet recovery goals through a combination of increased shorebird protection by implementing additional geographic or temporal restrictions that would balance reduced

protection at specific high-visitation areas where flexible management is implemented to maintain visitor access.

Under alternative D, the national seashore would manage shorebirds to improve productivity to meet recovery goals entirely through protective measures that prevent disturbance of birds by visitor activities. During the shorebird season (from March 15 to October 15), all historic shorebird-use-areas and other priority habitats, entire sections of beaches (i.e., from bluff toe to waterline), and access points where breeding, feeding, or sheltering activities are observed would be closed to visitor use, except at the six life-guarded beaches and their associated parking lots.

CONCERN STATEMENT

(Concern ID: 57518) The commenter provides suggestions and a case study indicating that nesting areas can be protected without eliminating visitor access to beaches.

RESPONSE

Thank you for sharing this success story. The national seashore is taking a similar approach with symbolic fencing, closing areas, and restricting uses in some areas for shorebird protection. The National Park Service strives to reach a balance in shorebird protection while providing multiple uses and recreation opportunities to the extent possible.

AL4020 – ALTERNATIVES: NEW ELEMENT FOR MANAGEMENT – PET MANAGEMENT AND RESTRICTIONS

CONCERN STATEMENT

(Concern ID: 57519) The commenter states that the seashore's pet policy is confusing, resulting in unleashed pets in areas where they are not allowed. The commenter suggests this can be remedied by a total ban on pets during the shorebird nesting and migrating season to eliminate confusion over where pets are and are not allowed.

RESPONSE

Per the objectives of the shorebird management plan (page 6), the national seashore strives to find a compatible management "balance" that achieves shorebird protection goals while accommodating recreational uses. Visitors with dogs enjoy strolling the beaches with their pets. The national seashore will continue to allow this activity with regulations and restrictions to protect shorebirds. The annual Superintendent's Compendium contains areas closed to pets. Currently (pages 30–31 of the EA), pets are required to be on a leash at all times in the national seashore (36 CFR 2.15). Coast Guard Beach (south of pedestrian access) / Nauset Marsh, Eastham, and Jeremy Point would be closed to pets from April 1 through September 30. The marsh area of Hatches Harbor would be closed to pets when there are more than 100 staging and migrating shorebirds; it would remain closed until September 30. The ocean side of the spit would remain open to leashed pets. These areas are also signed on the beaches, and national seashore staff at contact stations are aware of closures. The national seashore staff will continue to educate visitors about the importance of leash requirements for pets and enforce the existing regulations yet we do not see a need to impose a year-round ban.

Additional sections of bay and ocean beaches may be temporarily closed to pets as needed to protect staging and migratory shorebirds if more than 100 shorebirds are regularly observed using the beach habitat. Beaches that do not have nesting shorebirds or concentrations of staging and migrating shorebirds would remain open to leashed pets.

Pet closures would also occur for piping plovers, least terns, and American oystercatchers on bay and ocean beaches where nests and unfledged chicks are present. During the egg phase, pet closure would be posted approximately 200 feet (61 meters) from any nest or at the ends of any fencing that supports multiple nests. As eggs hatch and unfledged chicks are present, pet closures would be implemented until the chicks fledge.

As described on page 39 of the EA (pages 39-40 of the revised EA), under alternative B, the proposed action and NPS preferred alternative, areas would be closed to pets to protect shorebirds during nesting (generally April through August) and staging period (generally July 15 through October 15). Pet closures would be extended to October 15 for Coast Guard Beach (south of pedestrian access) / Nauset Marsh in Eastham, Jeremy Point, Hatches Harbor (including the marsh and spit), and the northern tip of Herring Cove. Sections of beach would reopen to pets when the post-breeding adults and fledged chicks are not seen for five consecutive days.

AL4021 – ALTERNATIVES: NEW ELEMENT FOR RECREATION – ORV USE

CONCERN STATEMENT

(Concern ID: 57520) Commenters state that ORV use is highly disturbing to nesting and foraging shorebirds and rather than lethal predator removals, a reduction or total ban of ORV use in shorebird nesting areas should be implemented instead.

RESPONSE

Per the objectives of the shorebird management plan, the national seashore strives to find a compatible management "balance" that achieves shorebird protection goals while accommodating recreational uses. The 1998 General Management Plan states: "The diversity of activities and unique uses that have historically occurred within the national seashore will continue. For example, individuals will still be able to find a retreat in a secluded natural environment, walk along the beach, or join in more social activities. There will continue to be private residential properties, and individuals will still be able to hunt and drive off-road vehicles (ORVs) in designated areas. NPS management efforts within the national seashore will continue to focus on protecting natural and cultural resources, carefully managing sensitive resources, providing facilities and services for the public, and offering interpretive and educational programs."

ORV use has been the subject of extensive negotiation and litigation since the 1980s. Currently, ORV use in the national seashore is guided by rules developed in response to Executive Orders 11644 and 11989 with national seashore-specific details provided in the 1985 ORV management plan, as modified through negotiated rule making (Neg Regs) (USDI 1998), and the 2007 Environmental Assessment: *Options for Managing ORV Access* (NPS 2007a) and 2007 FONSI (2007b).

The shorebird management plan is intended to protect shorebirds within the restrictions and allowances outlined in these documents. Impacts on shorebird foraging habitat is minimized by designating a specific driving corridor that minimizes driving on wrack and limits the area subject to sediment compaction and loss of the abundance and diversity of organisms. Unfledged tern, plovers, and American oystercatchers are vulnerable to crushing by vehicles. The park prevents this from occurring by closing areas with unfledged chicks to vehicles and by evaluating the birds' behavioral response to vehicles. We believe these measures provide a reasonable balance between the need to protect shorebirds and continuing use of the ORV corridor as outlined in the Neg Regs and the 1985 ORV management plan.

AL4023 – ALTERNATIVES: NEW METRICS AND CRITERIA FOR SHOREBIRD MANAGEMENT

CONCERN STATEMENT

(Concern ID: 57522) Commenters suggest additional protection and monitoring for flocks of terns.

RESPONSE

The national seashore has worked diligently to develop an integrated, comprehensive, and adaptive approach to the conservation and management of federal and state listed threatened and endangered shorebirds, and other special status shorebird species and their habitats. The national seashore has been at the forefront in the protection of migrating and staging shorebirds and terns, developing creative management protection strategies for breeding, feeding, and sheltering, while providing for multiple uses and recreation opportunities to the extent possible.

We are committed to minimizing negative impacts on migratory birds and promoting conservation of migratory bird populations to the greatest extent possible in accordance with our responsibilities under the Migratory Bird Treaty Act, the NPS Organic Act, NPS *Management Policies 2006*, and Executive Order 13186, "Responsibilities of Federal Agencies to Protect Migratory Birds." In addition, in April 2010, the National Park Service and the US Fish and Wildlife Service entered into a memorandum of understanding (MOU) to establish how the two agencies will jointly promote the conservation of migratory birds by incorporating bird conservation measures into agency actions and planning processes.

As in past years, the national seashore will continue to monitor staging terns during daily shorebird monitoring operations. The national seashore acknowledges that it is sometimes difficult to distinguish roseate and common terns in a flock. That said, realistically with present staffing, it would be impossible to protect every moving flock of resting terns and other shorebirds along the approximately 44 miles of the national seashore beach. The national seashore realized the need to prioritize efforts regarding this issue and consulted with tern specialists (personal communications I. Nisbit and J. Spendelow) and determined that the national seashore would focus on actively protecting flocks of 100 birds or more through detours or closures.

In alternative B, the proposed action and NPS preferred alternative, the national seashore is increasing its protection for migrating terns and shorebirds as outlined on pages 38 and 39 (pages 38-40 of the revised EA). For migrating shorebirds, area closures (before July 15, prior to the arrival of the shorebirds) would be established to protect historically important staging and feeding areas from human disturbance and to reduce displacement of the birds from the habitat caused by recreational beach use. Closures may occur on resting or feeding areas that have been important for roseate terns and red knots in more than one of the past five years; for example, sections of Hatches Harbor / Herring Cove, the southern tip of Coast Guard Beach in Eastham, Nauset Marsh, and sections of Jeremy Point (appendix F). At Hatches Harbor Spit and the northern tip of Herring Cove, "Area Closed" signs would be affixed to buoys prohibiting beachgoers from crossing the channel and disturbing flocks of staging birds (see appendix F).

We would like to clarify that in other areas, the national seashore is committed to continue reducing disturbance by implementing upper or lower beach closures, for flocks of 100 or more roseate terns or other protected species. An example of this is when shorebirds are observed in an area in the morning but leave the area when visitors arrive; however, if the shorebirds are observed in this same area again the following morning, it would indicate that this area is important for staging during this season. To reduce

disturbance to birds resting along the upper beach, symbolic fencing with string and "Area Closed – Bird Use Area" signs would be installed around these flocks (see appendix F). If these birds are using the intertidal zone at low- to mid-tides, pedestrians would be rerouted along the upper beach, around the resting flocks (see appendix F). In all cases, efforts would be made to provide pedestrian access.

A detailed, NPS-funded, three-year study on the importance of the national seashore to staging roseate terns and impacts of disturbance began in 2014. This study further builds on work done by Massachusetts Audubon and US Geological Survey on the geographic and temporal variation in staging site use by roseate terns within the national seashore, quantify the rates and types of disturbances that staging terns encounter, and documents any effects that disturbances might have on roseate tern behavior. It is hoped that data collected in this study will provide information needed for the national seashore to determine the critically important times, locations, and buffer distances to implement, along with other management strategies including public education and outreach to reduce disturbance and displacement of roseate terns. Not only will this information aid in the recovery and protection of roseate terns, it will benefit dozens of additional shorebird species that rest and feed on national seashore beaches, including red knots.

CONCERN STATEMENT

(Concern ID: 57523) Commenters state that there should be separate goals and objectives for management and protection of shorebird species, including piping plover, roseate tern, and red knot.

RESPONSE

The alternatives describe a number of actions to protect nesting, migrating, and staging shorebirds. The national seashore will continue to follow USFWS recovery goals for all nesting and migrating species listed under the Endangered Species Act, including piping plover, roseate tern, and red knot, but is also committed to protect state listed species and all migrating shorebirds protected under the Migratory Bird Treaty Act, to the greatest extent possible. As stated previously, different levels of protection are provided to nesting and migrating/staging shorebirds by varying the timing and location of signage and protective fencing and the timing and level of visitor use restrictions. The response to AL4019, Concern Statement ID 57517, provides a list of closures and under what circumstances they would occur for nesting and migrating shorebirds for pedestrians, boaters, and pets.

In the preferred alternative, the national seashore is increasing its protection for migrating terns and shorebirds, as outlined on pages 38 and 39 (pages 38-40 of the revised EA). For migrating shorebirds, area closures would be established by July 15th to protect historically important staging and feeding areas from human disturbance and to reduce displacement of the birds from the habitat caused by recreational beach use. Closures may occur on resting or feeding areas that have been important for roseate terns and red knots in more than one of the past five years as determined by monitoring data.

We would like to clarify that in other areas, the national seashore is committed to continue reducing disturbance to all migrating birds by implementing upper or lower beach closures, not only for flocks of 100 or more roseate terns but for flocks of red knots or mixed flocks of shorebirds, including mixed flocks of piping plovers and other shorebirds or terns that have established a use area (i.e., regularly observed for five consecutive days).

AL4024 – ALTERNATIVES: ALTERNATIVE ELEMENTS ARE UNCLEAR OR NEED MORE EXPLANATION

CONCERN STATEMENT

(Concern ID: 57526) The commenter requests clarification on terms used in document

RESPONSE

In alternative B, the proposed action, and NPS preferred alternative, "regularly observed" means if more than 100 staging/migrating protected shorebirds are observed in a specific area for five or more consecutive days. This is described in the EA on pages 20, 29, 38, 39, and table G on page 230 (pages 20, 30, 38, 39 and table G on page 241 in the revised EA). It is generally stated as three or five days (see section "Determining When Chicks Have Fledged," page 19–20 for an example) yet we are adhering to five days.

As stated on page 39 (pages 39-40 of the revised EA), areas would be closed to pets, for nesting and staging shorebirds, generally from July 15 through October 15. Pet closures would be extended to October 15 for Coast Guard Beach, Nauset Marsh in Eastham, Jeremy Point, Hatches Harbor (including the marsh and spit), and the northern tip of Herring Cove. For nesting shorebirds, pet closures would be posted approximately 200 feet (61 meters) from symbolically fenced areas where breeding, feeding, or sheltering are regularly observed. These sections of beach would reopen to pets when the post-breeding adults and fledged chicks are not seen for five consecutive days.

The term "immediate-lethal" is not a term used by the US Department of Agriculture (USDA), Animal and Plant Health Inspection Service – Wildlife Service (APHIS-WS) and has been stricken from the revised EA.

CONCERN STATEMENT

(Concern ID: 57527) Commenters believe that the title of alternative C is misleading and request clarification on how alternative C differs from the other alternatives.

RESPONSE

The introductory paragraph for alternative C on page 43 (page 44 in the revised EA) has been clarified to eliminate any apparent contradictions, as follows: "Under alternative C, the national seashore would manage shorebirds to improve productivity to meet recovery goals primarily through management of predator impacts to reduce the losses of nests and chicks to predation. Alternative C would include predator management as described under alternative B. Alternative C would continue all of the use and access restrictions that are currently in place as described under alternative A plus the current seasonal closure on kite boarding would be expanded to a year-round ban."

CONCERN STATEMENT

(Concern ID: 57528) Commenters request clarification on how flexible management would be implemented.

RESPONSE

Page 36 of the EA states that, under alternative B, the proposed action, and NPS preferred alternative, flexible management would be expanded and implemented in high-use areas including portions or all of the six life-guarded beaches and associated parking lots and main pedestrian access paths to the life-guarded beaches, as well as the Pole Line Road and Inner Dune Route in Provincetown. In response to comments and after further consideration, the parking lots and pedestrian paths have been removed from flexible management under alternative B and the ORV corridor has been added. Page 37 of the revised EA has been revised to reflect this change.

Flexible management under alternative B would increase to no more than five pairs of piping plovers total in a season, regardless of the total length of beach, number of sites, access route locations, etc.; whereas, under alternative A, up to three pairs of piping plovers could be flexibly managed. The national seashore acknowledges that the increased number of pairs that could be considered for flexible management under alternative B may result in short-term adverse effects. That said, the additional shorebird protection measures described in alternative B, including the implementation of selective predator removal, would result in an overall net gain to piping plover and other ground-nesting shorebird productivity.

Under the 1998 Neg Regs, the national seashore has the option to open the Pole Line route due to high tides, beach erosion, shorebird closure, or other circumstances that warrant public use of this alternative way to gain access to the outer beach driving corridor. Under alternative B, Pole Line Road would be available as a travel route starting April 15, if needed. However, if piping plover nests are established on or close to Pole Line Road and it is apparent through observation that the adults are likely to abandon a nesting attempt or would stop incubating eggs as vehicles passed, the road would be closed to vehicles and symbolic fencing would be erected.

Alternatively, the national seashore would have the discretion to consider this road for flexible management, as long as the flexible management threshold of five pairs has not been exceeded. If a piping plover nest is far enough away from Pole Line Road and not disturbed by passing vehicles, this sand access road would remain open as a 5 mph drive-through section with no pedestrian access until hatching. If or after eggs hatch, the road would be closed except for national seashore essential vehicles and vehicle escorts to the lighthouse in accordance with the USCG/ALF 2007 Race Point Lighthouse Essential Vehicle Management Plan (appendix D).

CONCERN STATEMENT

(Concern ID: 57893) Commenters state that the proposed changes and/or new restrictions for aerial activities are not clear and need further clarification.

RESPONSE

The restrictions on aerial activities are clearly identified and described under each alternative; however, one correction needs to be made regarding paragliding and hang gliding for all alternatives. NPS regulation at 36 CFR 2.17 – Aircraft and air delivery, prohibits aircraft delivery and retrieval of aircraft (aircraft is defined in the *Code of Federal Regulations* as a device that is used or intended to be used for human flight in the air, including powerless); therefore, currently the national seashore does not permit or allow paragliding or hang gliding; however, such craft can launch from town-owned or personal property. It should be noted that the Town of Wellfleet also has seasonal restrictions on hang gliding and paragliding.

We have itemized each aerial recreational activity and the applicable restrictions in this response to reflect this correction and provide additional clarity. The text below shows changes that have been made to the text of the revised EA, as noted.

Under alternative A (page 31), restrictions on aerial recreational activities are:

- Kite surfing is prohibited March 15 through October 15 on all open waters on ocean and bayside within the Seashore other than at the following specific locations:
 - Eastham: A total of approximately 1 3/4 miles of beach between the north end of the lifeguarded section of Coast Guard Beach, and a point north of the lifeguarded section of Nauset Light Beach will be open to kite surfing. The designated kite surfing boundary area will be marked on land by a post on either end. The ocean boundary around Nauset Light Beach lifeguarded section will be marked by a bright orange swim buoy. Land and water access for takeoff and landings is allowed both north of the lifeguarded area on Coast Guard Beach and at the north and south ends of Nauset Light Beach. Kite surfers must stay outside of, and may not launch from, the Nauset Light Beach lifeguarded area when lifeguards are on duty. The land boundary will be either end of the lifeguarded beach which is designated by large brown posts signed as "end of lifeguarded beach".
 - Wellfleet: The town of Wellfleet's Duck Harbor Beach on Cape Cod Bay is open to kite surfing all year long. This specifically applies to the corridor the width of the town owned property and extends off shore through the extent of the ¼ mile jurisdiction of Cape Cod National Seashore.
- The following conditions also apply:
 - Kite surfers must stay clear of other recreational users and at least 150 feet from seals, which are protected by the Marine Mammal Protection Act of 1972.
 - o Kites for kite surfing are subject to the general prohibition of any airborne device above or within 200 meters of any section of beach designated by signs as a "Closed Bird Use" area. This prohibition extends offshore as well as onshore. The area is based on a determination made by the Superintendent that such use is consistent with the protection of a park area's natural, scenic and aesthetic values, safety considerations and management objectives and will not disturb wildlife or park resources. All existing beach access parking restrictions apply (<u>Cape Cod National Seashore Superintendent's Compendium March 2017, CFR Title 36, Chapter 1</u>).

Hang gliding is prohibited per 36 CFR 2.17.

Paragliding is prohibited per 36 CFR 2.17.

Hand-held kites, remote- or radio-controlled planes, and similar small aerial devices are currently prohibited above and within 656 feet (200 meters) of posted shorebird use areas and on life-guarded beaches.

The changes to the description of alternative A are incorporated into the revised EA on page 31.

Under alternative B, restrictions on aerial recreational activities would be the same as alternative A (no-action alternative).

Under alternative C (page 45 of the revised EA), the existing seasonal restriction on kiteboarding would be expanded to a total ban on kiteboarding throughout the national seashore. All other existing restrictions on aerial recreational activities would remain the same. Thus, under alternative C, restrictions on aerial recreational activities would include:

- Kiteboarding would be prohibited year-round anywhere within the national seashore.
- Hang gliding would be prohibited per 36 CFR 2.17.
- Paragliding would be prohibited per 36 CFR 2.17.
- Hand-held kites, remote- or radio-controlled planes, and similar small aerial devices would be prohibited above and within 656 feet (200 meters) of posted shorebird use areas and on lifeguarded beaches (existing).

Under alternative D (pages 47-48 of the revised EA), all aerial recreational activities would be prohibited from March 15 to October 15 in all historic shorebird use areas and other priority habitats, entire sections of beaches (i.e., from bluff toe to waterline), and access points where breeding, feeding, or sheltering activities are observed. This is because, under alternative D, these areas would be closed to all visitor uses, including all forms of aerial recreational activities.

- Hang gliding would be prohibited per 36 CFR 2.17 year-round.
- Paragliding would be prohibited per 36 CFR 2.17 year-round.

AL4025 – ALTERNATIVES: NEW ELEMENT FOR LETHAL PREDATOR MANAGEMENT ACTIVITIES

CONCERN STATEMENT

(Concern ID: 57529) Commenters provide additional suggestions for lethal predator management either in addition to APHIS protocol or alternatives to APHIS protocols.

RESPONSE

Thank you for your comments and suggestions. APHIS-WS is the lead agency and the National Park Service believes that APHIS-WS has the necessary qualifications and is the most effective and cost-effective way to implement selective predator management at the national seashore. These protocols are commonly used by APHIS-WS throughout Massachusetts. At this time, the national seashore will rely on the expertise of USDA APHIS-WS to selectively remove predators from shorebird nesting areas rather than explore the use of skilled marksmen who would likely not have the depth of overall knowledge and safety training and requirement that APHIS brings to the program.

As described on page 40 of the EA (page 41 of the revised EA), success would be measured by increased productivity levels as documented by monitoring. Selective predator removal would be implemented when monitoring activity shows that:

- Piping plover productivity is below the 1996 USFWS Piping Plover Revised Recovery Plan productivity goal of 1.5 chicks fledged/pair and when predation is determined to be responsible for this low productivity.
- Least tern productivity is less than or equal to 0.75 fledgling/pair and predation is determined to be responsible for this low productive.

CONCERN STATEMENT

(Concern ID: 57530) Commenters state that the number of predators targeted for lethal removal may be too low.

RESPONSE

Regarding the threshold of when predator management would be implemented and where, the national seashore considered threshold numbers used for predator management at other shorebird sites. Since this is a new management tool at the national seashore, this number will likely be reevaluated after the first few years of implementation. Commenters may be correct in that 50% nest loss may be too high and removal of 50 individuals may not be enough, which is why we are using an adaptive management approach that may vary from year to year. We will know better once we start the selective lethal predator removal program.

To better reflect this, the text of the EA under alternative B, Lethal Tools (page 41 of the revised EA) has been revised as follows: "As lethal control will be limited to management of individuals predating on specific nests, the number of predators removed each year for the first two years would be capped at 50 animals (total of all species combined), representing fewer than one predator per nest (0.73) according to 2015 nesting data (page 153, Table C-2). After two years, this number would be evaluated based on the monitoring data. The number of animals removed may be adjusted up or down as

Shorebird Management Plan EA - Comment Analysis Report

needed to remove the fewest number of predators necessary to effectively achieve shorebird productivity targets."

AL4026 – ALTERNATIVES: IMPLEMENTATION OF LETHAL PREDATOR MANAGEMENT ELEMENTS IS UNCLEAR OR NEEDS MORE EXPLANATION

CONCERN STATEMENT

(Concern ID: 57531) Commenters request more details on how avicide will administered.

RESPONSE

As discussed on page 189 of the EA (page 193 of the revised EA), American crows have been identified as significant predators on piping plovers in Massachusetts, eating both the eggs and the chicks of nesting shorebirds. This threat is illustrated in a photo on page 194 (page 198 of the revised EA) that shows a group of crows foraging in shorebird nesting areas. Because of these concerns, crows could be targeted for removal using the avicide DRC-1339. This would be done by APHIS-WS personnel following APHIS-WS protocols outlined in their 2011 Environmental Assessment: Management of Predation Losses to Threatened and Endangered Species Populations in the Commonwealth of Massachusetts and accompanying Decision/Finding of No Significant Impact (2011).

Removal would begin in late winter or early spring and extend into late spring. The avicide DRC-1339 would be injected into hard-boiled chicken eggs and several (3–4) would be placed inside an open-topped wire predator exclosure on the back beach by APHIS-WS personnel. The contained and controlled method of application that would be used at the national seashore limits access to the eggs. The openings in the exclosures measure 2 inches by 4 inches, precluding access by medium-sized mammals (e.g., dogs). The DRC-1339 is contained in the egg and access to it would be limited to birds or small mammals inclined to eat eggs, which excludes seedeaters, insectivores, and birds of prey. For the DRC-1339 to affect an animal, it must be toxic to that species and must be ingested. DRC-1339 is selectively toxic to a small group of animals, with crows and blackbirds being most susceptible.

Through daily monitoring, the uptake of the baited eggs by crows would be determined, either by motion—triggered cameras outside the exclosure to monitor activity—or through observing crow tracks in the sand leading to the baited eggs inside the mock exclosure. Since each egg contains the lethal dose for a crow, each uptake of a baited egg would be counted as one crow killed. It is possible that this may overestimate the number of crows lethally removed, rather than underestimate because one crow may eat more than one baited egg.

CONCERN STATEMENT

(Concern ID: 57532) Commenters request more details on how lethal predator control will be administered.

RESPONSE

The national seashore staff would work in coordination with the APHIS-WS to choose the appropriate lethal management method or methods for the removal of predator species.

APHIS-WS uses a decision model for evaluating the need for and implementing selective lethal predator management. This provides a standardized procedure for evaluating and responding to damage complaints. The <u>APHIS-WS decision model</u> can be found online.

After consultation with the national seashore and cooperating agencies (e.g., US Fish and Wildlife Service), APHIS-WS would use the formalized decision model outlined below to determine the site-specific procedure for individual actions. The decision model is used to determine the most appropriate implementation strategy to resolve predator damage. APHIS-WS professionals evaluate the appropriateness of strategies and methods are evaluated for their availability (i.e., legal and administrative) and suitability based on biological, economic, environmental, and social considerations. Following the evaluation, the methods deemed practical for the situation are developed into a management strategy. After the management strategy has been implemented, monitoring is conducted and evaluation continues to assess the effectiveness of the strategy. If the strategy is effective, the need for management is ended in that particular case; records are kept and reported to the appropriate wildlife management agencies. This proposal would implement safe and practical methods for the prevention and control of damage caused by predators.

Specific lethal methods APHIS-WS would consider using include: (1) shooting with suppressed rifles and night vision equipment and/or air rifles, (2) shooting with shotguns and nontoxic shot, (3) placement and monitoring of live traps followed by euthanasia, and (4) application of DRC-1339 (avicide) to selectively remove avian predators. Other methods would be considered in the future if new techniques are developed or if site-specific conditions change.

For avian predators, specifically American and fish crows, APHIS-WS currently follows the protocols in their 2011 *Environmental Assessment: Management of Predator Losses to Threatened and Endangered Species Populations in the Commonwealth of Massachusetts* and accompanying Decision and Finding of No Significant Impact. APHIS-WS is presently working on a statewide plan for reducing bird damage in Massachusetts that will replace their 2011 documents once finalized.

For mammalian predators, APHIS-WS follows the protocols in their 2015 *Environmental Assessment: Mammal Damage Management in the Commonwealth of Massachusetts* and accompanying Decision and Finding of No Significant Impact.

The references on page 293 of the revised EA have been revised to include all of the documents noted above. These documents are also available online. The web address for each is provided as part of the citation.

The dominant native predators of beach-nesting birds at present are the American crow and eastern coyote, but other native species and nonnative species remain a concern. Regardless of species, selective predator management would be directed toward individuals at a particular nesting site, not at the larger population, and timed to achieve effects during the nesting season. Active shorebird nests and predator activity in nesting areas are monitored throughout the season. Lethal measures would target individual predators that are observed keying into specific nesting areas and exclosures. After identification of target predators, the most effective, selective, and humane tools available would be used to deter or remove individuals of the particular predator that is threatening nesting success.

Shooting is an effective method to remove an individual or small number of predators. It can provide immediate relief from both avian and mammalian predator impact and is, therefore, often the most efficient method. Under the proposed action alternative, shotguns would primarily be employed by APHIS-WS to lethally take bird species to alleviate or prevent nest predation. Rifles would primarily be used, when deemed appropriate, to lethally take mammalian wildlife species. All firearm safety precautions are followed by APHIS-WS when conducting activities, including strict compliance with all laws governing the use of firearms.

Coyote, red fox, gray fox, raccoons, skunk, and opossums are nocturnal animals. They may be illuminated at night with spotlights or found with thermal imaging equipment and then shot as they move about the area. Raccoons may be shot or captured with nets or catchpoles while exiting denning sites in the evening.

Firearm use is a public concern because of safety issues. To ensure safe use and awareness, APHIS-WS employees who use firearms to conduct official duties are required to attend an approved firearms safety and use training program within three months of their appointment and a refresher course every two years afterwards (APHIS-WS Directive 2.615). APHIS-WS employees who carry firearms as a condition of employment are required to sign a form certifying that they meet the criteria as stated in the Lautenberg Amendment, which prohibits firearm possession by anyone who has been convicted of a misdemeanor crime of domestic violence.

Trapping. As discussed on page 42 of the revised EA, authorized personnel from the US Department of Agriculture conducting the trapping will use their best professional judgment to determine the trap type, array alignment, and specific quantities of traps to be deployed. The spacing of the traps would depend on the amount of available habitat and predator activity.

Live traps would be placed in the immediate vicinity of noted predation events and would be spaced 164–328 feet (50–100 meters) apart. The spacing of the traps would depend on the amount of available habitat and mammalian predator activity. APHIS-WS biologists would usually set traps at dusk and check them the following morning each day. Page 42 of the revised EA has been updated to include the following: "APHIS-WS biologists would usually set traps at dusk and check them the following morning each day at first light. However, there may be situations where traps remain active or are set during daylight hours. In such cases, traps would be checked in the morning and/or evening as applicable. Trapped predators would be euthanized on-site using AVMA methods."

The national seashore realizes that live traps have the potential to capture non-target species. Trap placement in areas where target species are active and the use of target-specific attractants would minimize the capture of non-targets. Daily monitoring of traps would reduce the possibility of harming non-target animals captured. These individuals would be released back into the wild.

Trap locations are dependent on the following primary factors:

- Locations with historically high density of nesting shorebirds that have been heavily predated.
- Capturing a targeted mammal would reduce potential predation on the protected species.
- Visitor use in the vicinity.
- Suitability for trap deployment.
- Areas with restricted access points (islands and peninsulas) are desirable.

Trapping areas would be identified through signs and/or fencing and closed to pets. Increased patrol efforts would occur. Additional criteria for trapping would include:

- Authorized personnel can deploy trap arrays with minimal, if any, disturbance of protected species during breeding/nesting season.
- Authorized personnel can deploy and maintain trap arrays safely and efficiently.

- Surrounding habitat is conducive to effectively trapping targeted species.
- Deployment of trap arrays does not present an unacceptable risk to park neighbors, park visitors, employees, and domestic animals.
- Conditions (e.g., time of day, weather conditions, ambient temperatures) do not present an
 unacceptable risk or threat to human health and safety or the welfare of targeted or non-targeted
 animals.
- Live trapping of mammals will be the *only* trapping method considered. Lethal or foothold traps would not be used. The term "immediate-lethal" is not a term used by the US Department of Agriculture, Animal and Plant Health Inspection Service Wildlife Service (APHIS-WS) and has been stricken from the revised EA.

Avicide - DRC-1339. DRC-1339 is registered with the Environmental Protection Agency (EPA Reg. No. 56228-29) to control ravens, American crows, and blackbirds. DRC-1399 is also registered for the control of gulls. Page 42 of the revised EA has been updated to reflect this.

At the national seashore, American crows foraging in shorebird nesting areas would be targeted for removal. Removal would begin in late winter/early spring and extend into late spring. Open-topped circular predator exclosures (bait stations) would be placed on those beaches identified for selective crow removal. Hard-boiled chicken eggs would be placed in the sand in the center of the bait stations and monitored daily. Once consumption by crows is confirmed, pre-bait would be replaced with hard-boiled chicken eggs injected with DRC-1339.

The application of DRC-1339 is restricted and can only be used by certified applicators working for APHIS-WS. Numerous studies have shown that DRC-1339, when applied by APHIS-WS, poses minimal risk of poisoning non-target and threatened and endangered species. DRC-1339 acts in a humane manner producing a quiet and apparently painless death. Birds ingesting a lethal dose of DRC-1339 usually die in 12–72 hours. DRC-1339 is unstable in the environment and degrades rapidly when exposed to sunlight, heat, or ultra-violet radiation. DRC-1339 is highly soluble in water but does not hydrolyze and degradation occurs rapidly in water. Poisoned eggs would be monitored daily for uptake and replacement would be provided when needed. Crow abundance and distribution at treatment sites would be documented. Any unconsumed bait would be collected. The application area (not the whole beach) would be closed to public access and clearly signed.

Selective predator removal could take place anywhere in the national seashore and would be based on biological criteria. It would be focused on sections of beach with historically high shorebird activities that are experiencing low productivity and high depredation.

The use and environmental effects of DRC-1339 have been studied for decades and it is one of the most researched pesticides in use today. DRC-1339 is selectively toxic to a small group of animals, with crows and blackbirds most susceptible. Secondary poisoning with DRC-1339 is very unlikely as it metabolizes quickly in the target animal and, once metabolized, it is no longer toxic. In fact, raptors and mammals fed steady diets of birds poisoned with DRC-1339 for 100–200 days did not show any symptoms of illness or deaths. DRC-1339 breaks down rapidly in the environment, with a half-life of 25 hours. After one week, the DRC-1339 will have degraded to less than 1% of its original concentration and after two weeks it will be less than 0.01%. Thus, there is no potential for persistence or buildup in the environment, particularly since only 0.01 grams (10 milligrams) of DRC-1339 is used per egg and we expect to use less than 1.4 grams (1,400 milligrams) in total over a three-month period.

Many of the concerns about DRC-1339 stem from its application to rice fields to reduce the impacts of large flocks of birds to our food crops. In these cases, the DRC-1339 is applied on the ground and the bait may be eaten by any species of seed-eating animal. At the national seashore, the DRC-1339 will be injected into hard-boiled eggs and placed inside open-topped wire predator exclosures on the back beach. The openings in the exclosures measure 2 inches by 4 inches, precluding access by medium-sized mammals (e.g., dogs). The DRC-1339 is contained within the egg and access to it will be limited to birds or small mammals inclined to eat eggs, which excludes seedeaters, insectivores, and birds of prey. For the DRC-1339 to affect an animal, it must be toxic to that species and must be ingested. The contained and controlled method of application that will be used at the national seashore limits access to the eggs.

CONCERN STATEMENT

(Concern ID: 57533) Commenters request more details on how the maximum number of predators subject to lethal management will be determined each year and how the number of individuals killed will be counted.

RESPONSE

APHIS-WS would lethally remove the predators, either by shooting, trapping, or the use of avicide, following APHIS-WS protocols (see Concern ID 57532). Sites established for trapping and baiting will be monitored every day to check for targeted individuals. Individuals subject to successful trapping and avicide will be counted and tracked.

The national seashore consulted with other shorebird management sites in the region that were already engaged in selective predator management similar to what was being considered at the national seashore to get a sense of the numbers of predators that might likely be removed. Allowances were made for differences in the numbers of nesting shorebirds between sites, as well as miles of beach managed. Thus, the number 50 represents an informed estimate of the numbers of predators likely to be removed. Because the national seashore has never implemented lethal predator management, we acknowledge that it is difficult to know for certain if this number is too high or too low. That was the reason we developed this initial estimate as described above; to serve as a starting point from which to collect field data that could then be used in an adaptive management strategy (page 40 of the revised EA) to make more accurate projections for the succeeding seasons. Therefore, after two years of predator removals capped at 50 animals and monitoring the resulting effect on shorebird productivity in those two years, the national seashore would evaluate the effectiveness of the first two years of predator removals and the number of animals removed may be adjusted up or down as needed to remove the fewest number of predators necessary to effectively achieve shorebird productivity targets.

The text of the EA under alternative B, Lethal Tools (page 41 of the revised EA) has been revised as follows: "As lethal control will be limited to management of individuals predating on specific nests, the number of predators removed each year for the first two years would be capped at 50 animals (total of all species combined), representing fewer than one predator per nest (0.73) according to 2015 nesting data (page 152, Table C-2). After two years, this number would be evaluated based on the monitoring data and the number of animals removed may be adjusted up or down as needed to remove the fewest number of predators necessary to effectively achieve shorebird productivity targets."

To keep track of the number of predators removed and stay within the capped limit of 50 individual predators removed in the first two years of implementation, each individual predator that is shot or trapped would be counted. In addition, the avicide DRC-1339 would be injected into hard-boiled chicken eggs and several (3–4) be placed inside open-topped wire predator exclosures on the back beach by APHIS-WS personnel. The contained and controlled method of application that would be used at the

Shorebird Management Plan EA - Comment Analysis Report

national seashore limits access to the eggs. The openings in the exclosures measure 2 inches by 4 inches, precluding access by medium-sized mammals (e.g., dogs). The DRC-1339 is contained within the egg and access to it would be limited to birds or small mammals inclined to eat eggs, which excludes seedeaters, insectivores, and birds of prey. For the DRC-1339 to affect an animal, it must be toxic to that species and must be ingested. DRC-1339 is selectively toxic to a small group of animals, with crows and blackbirds most susceptible.

Through daily monitoring, the uptake of the baited eggs by crows would be determined by motion—triggered cameras outside the exclosure to monitor activity or through crow tracks leading up to the baited eggs inside the mock exclosure. Since each egg contains the lethal dose for a crow, each uptake of a baited egg would be counted as one crow killed, although this may overestimate the number of crows lethally removed since one crow may eat more than one baited egg.

AL4027 – ALTERNATIVES: NEW ELEMENT – PUBLIC OUTREACH AND RELATIONS

CONCERN STATEMENT

(Concern ID: 57627) The commenter suggests additional outreach and public awareness.

RESPONSE

The national seashore conducts public outreach in a number of ways. The national seashore has a website that provides information and alerts about regulations, restrictions, and any current closures to visitors that are planning trips to the national seashore. National seashore staff also interact with visitors at contact stations and in the national seashore. (Also see page 20 in the revised EA "Actions Common to All Alternatives, Education, Outreach, and Public Involvement.") The national seashore also has an advisory commission to consult about matters relating to the development of Cape Cod National Seashore and specific sections of the act establishing the national seashore. Commissioners represent the six towns within the national seashore boundary, plus Barnstable County, the Commonwealth of Massachusetts, and the Secretary of the Interior. The national seashore has a volunteer program with many opportunities for people to protect its resources and to share its compelling stories with the public in meaningful ways. Other outreach activities include shorebird staff visiting local schools (for example, in 2015 a total of 14 programs were given to 455 third through fifth grade students), public presentations, publications, providing technical assistance to scientists and teachers, supporting tours, field trips and seminars for students, scientific reviews of scholarly works and funding proposals, and an annual public "Science in the Seashore" symposium. In addition, in most years a shorebird information table is set up at the Salt Pond Visitor Center to educate and engage the public on the shorebird management and protection program.

AL4028 - ALTERNATIVES: NEW ELEMENT FOR AERIAL ACTIVITIES

CONCERN STATEMENT

(Concern ID: 57535) Commenters suggest that kiteboarding does not need to be completely restricted because shorebirds can be protected through additional geographic and temporal restrictions.

RESPONSE

Observations by national seashore staff over the years have shown that kiteboarding has the potential to disturb birds in a variety of ways including while they are on the shore launching large kites or while on the water.

Currently, kiteboarding (also known as kite surfing) is prohibited in the national seashore from March 15 through October 15 on all open waters on ocean and bayside (National Park Service, Cape Cod National Seashore Superintendent's Compendium, 36 CFR 1, 2015) with the exception of a small section of beach owned by the Town of Wellfleet at Duck Harbor where kite surfers can launch and take a direct route offshore, outside national seashore boundaries. However, even after the seasonal kite surfing ban was implemented, kite surfers were still observed in the national seashore.

In August 2014, staging terns were flushed by a kite surfer at Hatches Harbor in Provincetown. The terns continued to show disturbance behavior for at least 30 minutes after the kiteboarder left the harbor area. This behavior has also been observed at neighboring Monomoy National Wildlife Refuge in Chatham, Massachusetts, where disturbance to the common and roseate tern colony was witnessed by refuge staff and others. Kiteboarders have been documented using the areas in between the refuge islands near the common tern colony and inadvertently causing the entire colony to flush, leaving chicks and eggs unprotected.

Land forms, varied bird migration patterns, and visitor access are different at each national park so there is no unified national policy for all such units, but there are other examples where kiteboarding bans were implemented to support resource management goals. Other national seashore examples with similar restrictions noted in their compendiums include:

- Gulf Islands National Seashore, Florida and Mississippi kiteboarding ban from March 1– September 30.
- Padre Island National Seashore, Texas year-round.
- Assateague Island National Seashore seasonal ban on kite surfing on bay and ocean waters from October 1 through March 15 and from March 16 through September 30 on specific ocean and bayside beaches outlined in 2016 compendium. Area and time restrictions are to minimize visitor and operational conflicts and to protect shorebirds that are nesting.

In addition, Monomoy National Wildlife Refuge in Chatham, Massachusetts, recently banned kite surfing on all waters in the refuge. In 2012, New York State parks banned all kite surfing in 168 state parks and 78 undeveloped beaches, 14 miles of public beach. Stone Harbor Point in New Jersey is seasonally closed to kite surfing from March 15–September 30 to protect shorebirds. Some coastal state parks in New Jersey have kite surfing closures but it is not specifically named in regulations, but instead covered under paragliding. In 2010, Hobie Beach Park / Rickenbacher in Florida banned kite surfing.

National seashore staff has observed kiteboards with large kites (15 feet—49 feet) close in-shore riding just above the cresting wave traveling long distances (miles) along beaches. Some kiteboarders do travel away from the beach into open water, but most observations by national seashore staff are that kiteboarders remain close to shore; presumably, for easy access to land after capsizing to re-launch their kite.

Over the past several years of the seasonal ban on kite surfing in the park, the national seashore superintendent and other senior staff have met with kite surfers to review the history of protected shorebird nesting sites and recreational beach sites to see if there was at least a limited area or areas where kiteboarding could be considered. Ultimately, due to the extensive shorebird nesting and staging activity over the years, virtually covering the entire ocean and bayside of the national seashore, coupled with the lack of seashore staff to monitor 40 miles of shoreline for just the kiteboarding activity, made its allowance unrealistic.

We have used the best available science, direct observations, and our professional judgment to make the determination that aerial activities do disturb birds at the national seashore and maintain the position that kiteboarding will be prohibited at the national seashore on all ocean and bayside open waters from March 15 to October 15 for the protection of shorebirds with the following exceptions:

- Eastham: A total of approximately 1 3/4 miles of beach between the north end of the lifeguarded section of Coast Guard Beach, and a point north of the lifeguarded section of Nauset Light Beach will be open to kite surfing. The designated kite surfing boundary area will be marked on land by a post on either end. The ocean boundary around Nauset Light Beach lifeguarded section will be marked by a bright orange swim buoy. Land and water access for takeoff and landings is allowed both north of the lifeguarded area on Coast Guard Beach and at the north and south ends of Nauset Light Beach. Kite surfers must stay outside of, and may not launch from, the Nauset Light Beach lifeguarded area when lifeguards are on duty. The land boundary will be either end of the lifeguarded beach which is designated by large brown posts signed as "end of lifeguarded beach".
- Wellfleet: The town of Wellfleet's Duck Harbor Beach on Cape Cod Bay is open to kite surfing all year long. This specifically applies to the corridor the width of the town owned property and extends off shore through the extent of the ¼ mile jurisdiction of Cape Cod National Seashore.

The following conditions also apply:

- Kite surfers must stay clear of other recreational users and at least 150 feet from seals which are protected by the Marine Mammal Protection Act of 1972.
- Kites for kite surfing are subject to the general prohibition of any airborne device above or within 200 meters of any section of beach designated by signs as a "Closed Bird Use" area. This prohibition extends offshore as well as onshore. The area is based on a determination made by the Superintendent that such use is consistent with the protection of a park area's natural, scenic and aesthetic values, safety considerations and management objectives and will not disturb wildlife or park resources. All existing beach access parking restrictions apply (Cape Cod National Seashore Superintendent's Compendium March 2017, CFR Title 36, Chapter 1).

AL4029 – ALTERNATIVES: NEW ELEMENT FOR NON-LETHAL PREDATOR MANAGEMENT – USE OF DETERRENTS

CONCERN STATEMENT

(Concern ID: 57538) Commenters state that the national seashore should use non-lethal food deterrence to teach crows to avoid shorebird nests.

RESPONSE

The national seashore would certainly consider any non-lethal methods of predator management to reduce crow predation on piping plovers if methods were proven to be effective and practical. For example, the effectiveness of using electrified eggs to deter crows noted by one commenter is still unclear because the experiment was a proof of concept and did not contain a control group. Taste aversion or electrifying exclosures or eggs may help to reduce egg predation; however, crows that may learn to avoid eggs would still be likely to key into the nesting areas and prey on chicks of the piping plover, least tern, and American oystercatcher.

In addition, many of the aversion studies were done in tern colonies where the young remain in the protective confines of the colony and are fed by adults who bring food to them, primarily fish. Piping plovers have a different strategy. They generally nest far apart and the chicks immediately begin to actively forage along the shore, sometimes for great distances along the inter-tidal zone. This difference in behavior between the plover and the tern makes it impossible to contain the plovers to a specific area on the beach, which would be necessary to successfully employ predator aversion techniques.

DS1001 – ADEQUACY OF DATA AND SCIENCE USED FOR ANALYSIS OF IMPACTS TO PIPING PLOVER

CONCERN STATEMENT

(Concern ID: 57543) Commenter questions shorebird behavior as an indicator for nesting activity.

RESPONSE

The colonial nesting strategy used by terns as a means of protecting nesting areas by adult members of the colony is called "mobbing," which is a collective defense effort (Blodget and Melvin 1996). Adults react as a group to any perceived threat that comes close to the colony and use mobbing behavior (dive bombing and defecating on intruders) to deter the potential predator. This behavior is a common indicator used by shorebird biologists to identity tern nesting activity, including territorial and mating behavior that occurs before the eggs are laid and is used to identify the colony until the chicks are fledged. This has been clarified in the EA.

A totally different diving behavior that the commenter describes occurs when terns are feeding. Terns dive into the water to catch small fish with their bills. Often fishermen see groups of terns feeding and diving in the open ocean and use this as an indicator of areas rich in baitfish.

The 1996 publication noted above is in the "References" section of the revised EA.

CONCERN STATEMENT

(Concern ID: 57544) Commenters request recent science and studies on factors influencing plover population decline.

RESPONSE

We acknowledge that in some instances, there is no up-to-date scientific information regarding piping plovers and have added more recent data, some of which only recently became available. However, the information presented in appendix C is considered to be the best available and relevant as supported by the biological opinion from the US Fish & Wildlife Service in appendix A. Throughout the NEPA process, the national seashore conducted literature reviews, consulted with subject-matter experts, and used the most up-to-date information available. We used peer-reviewed science when available but also drew upon the professional expertise and experience of our trained biological staff using information collected through the annual monitoring program. We also applied lessons learned from the experiences of other land managers when applicable. The combination of available peer-reviewed science, staff expertise, and information provided by subject-matter experts and other land management agencies is a sound basis for decision making and fully complies with the requirements of the National Environmental Policy Act and NPS Director's Order 79: *Integrity of Scientific and Scholarly Activities*, which establishes and defines policies, standards, and procedures to ensure the integrity of NPS scientific and scholarly activities.

The following publications have been added to the "References" section in the revised EA; a correction to one of the publications cited in References has also been made:

- USFWS. 2016. <u>Estimated abundance of Atlantic Coast piping plovers 1986–2014 and preliminary 2015 estimates.</u>
- USFWS. 2012. Comprehensive conservation strategy for the piping plover (*Charadrius melodus*) in its coastal migration and wintering range in the continental United States (2012).
- Monz, C.A., E.A. Young and Y-F Leung. 2005. Monitoring the impacts of visitors to shorebird populations in the NPS coastal and barrier island network areas. Proceedings of the 2004 Northeastern Recreation Research Symposium. Gen. Tech. Rep. NE-326. Newtown Square, PA: U.S. Department of Agriculture, Forest Service, Northeastern Research Station. 422 pp.

DS1002 – ADEQUACY OF DATA AND SCIENCE USED FOR ANALYSIS OF IMPACTS TO ROSEATE TERNS

CONCERN STATEMENT

(Concern ID: 57549) The commenter requests recent science and studies on factors influencing roseate tern populations.

RESPONSE

The Massachusetts Division of Fisheries and Wildlife Fact Sheet for Roseate Terns, available at http://www.mass.gov/eea/docs/dfg/nhesp/species-and-conservation/nhfacts/roseate-tern.pdf, was updated in 2015 and still indicates that the population is declining.

The following publications have been added to the "References" section in the revised EA:

- Bird Life International. 2014. Species fact sheet: roseate tern *Sterna dougallii*. http://www.birdlife.org/datazone/speciesfactsheet.php?id=3266.
- Massachusetts Division of Fisheries & Wildlife. 2015. Roseate terns Sterna dougallii.
 http://www.mass.gov/eea/docs/dfg/nhesp/species-and-conservation/nhfacts/roseate-tern.pdf.
- Mostello C. S., Nisbet, I. C., Oswald S. A., and J. W. Fox. 2014. Non-breeding season movements of six North American roseate terns *Sterna dougallii* tracked with geolocators. SEABIRD 27 (2014): 1–21.
- Kruger. T. 2016. Zum Einfl uss von Kitesurfen auf Wasser- und Watvögel –eine Übersicht (Effects of Kitesurfing on Water- and Shorebirds – An Overview). Office of Water Management, Coastal- and Environmental Protection of Lower Saxony, Germany.

DS1004 – ADEQUACY OF DATA AND SCIENCE USED FOR ANALYSIS OF IMPACTS FROM KITEBOARDING AND PARAGLIDING ON SHOREBIRDS

CONCERN STATEMENT

(Concern ID: 57550) Commenters request that kiteboarding and para/hang gliding be treated as different activities because impacts are different. Commenters also state that there is not sufficient scientific evidence to conclude that shorebirds change their behavior due to kiteboarding or paragliding to the extent that a ban on the sport is necessary.

RESPONSE

As noted previously (Concern ID 57893), a correction has been made to the EA to reflect that paragliding and hang gliding are both banned year-round from the national seashore per 36 CFR 2.17.

The national seashore has used the best available science and our professional judgment in determining that a seasonal ban on kiteboarding is necessary for the protection of nesting, staging, and migrating shorebirds. It is true that there are few studies that have looked at the impact of aerial activities on nesting, foraging, and staging birds. This may be due to the fact that the activities are fairly new, or it may be due to the fact that the activity varies widely depending on the conditions at each individual site. In reality, the impacts are probably very different from site to site based on the use of that site by kite boarders (wind direction, proximity of shallow water to nesting birds, boat traffic, and channels, etc.). However, what is clear from a review of the available literature is that there is worldwide concern regarding the impact of kite surfing, paragliding, and hang gliding on shorebirds. This is seen in refereed journal articles, technical reports, and management plans for conservation sites and parks in Europe, Australia, New Zealand, and the United Kingdom. In a just-released review on the effects of kite surfing on birds (Krūger 2016) that included five countries (England, Germany, Netherlands, New Zealand, Switzerland). Twelve of the studies reviewed in this report describe the effects of kite surfing on birds in coastal habitats. The following are excerpts from that review. Please note that these were taken directly from the publication and no corrections have been made to spelling, etc.

- Compared to other types of human-made disturbances, water sports and especially kite surfing tend to present rather strong disturbance stimuli. It tends to have a high impact on birds with a substantial proportion of birds either taking long flights or leaving the site altogether.
- On days with kite surfing activities at a specific site almost always significantly less birds were present (or in many cases none at all) than on days without kite surfers. This is an indirect but clear evidence of a reaction to the disturbance stimuli caused by kite surfing, which influences both spatial and temporal distribution of birds.
- Systematic before-after-counts prove, that before kite surfing had started at a certain site always significantly more birds were present than during or shortly after the activities (if there were any birds left at all). This is due to the observed reactions to the disturbance stimuli of kite surfing.
- This also applies to tidal feeding areas in mudflats where bird numbers are naturally shifting through rising water level and therefore often have disappeared already before kite surfing activities started; the remaining birds were then displaced by kite surfing.

- Disturbance distances, species-specific and individual sensitivities, etc., notwithstanding, kite surfing has the potential to chase away all roosting or feeding birds from an area.
- Depending on the location, a single kite surfer who is surfing in areas used for resting and feeding intensively, can cause this effect.
- Only a fraction of the birds (species and individuals) that flushed in response to the disturbance stimulus return to the roost or the feeding area after kite surfing activity has ended. Very often, even a day after the disturbance event had occurred, local bird numbers were not as high as they had been before.
- Reactions to disturbance stimuli are particularly high when kite surfers are active outside the zones designated for kite surfing.
- Kite surfing in designated zones also has adverse effects on the spatial distribution of birds beyond the borders of the zones depending on the species-specific alarm and flight-initiation distances of the birds present in adjacent areas.
- Apart from effect distances, species-specific and individual sensitivities, kite surfing not only
 disturbs resting or feeding birds, but also flying/migrating birds. They usually react with flying
 around or with flying over the surfer. Sometimes shy species even change heading or direction of
 migration significantly.
- For foraging birds, kite surfing leads both to a reduction of time available for foraging and of space for feeding through its effect of disturbance. In coastal habitats, this effect is all the greater because time and area for many species (e.g., shorebirds) is already naturally limited by the tide.
- When several other disturbance stimuli caused by other recreational activities occur in an area in addition to kite surfing the effect of disturbance adds up and is then usually considerably.
- However, in many areas the disturbance level caused by other recreational activities (windsurfing, boat traffic, walkers, etc.) is already so high that the reaction to disturbance stimuli caused by kite surfing seems to be not as strong. In such cases effects are hardly (or not at all) measurable because no birds or only a few birds are still remaining.
- Habituation toward kite surfing was not found. This is explained by the quality of the disturbance source "kite surfing" itself (quick movements, sudden changes of course, no fixed routes, high speed) and also by the fact that especially staging birds are often present only for a short period of time (high turnover) at roosts and feeding sites.
- The data from the studies presented suggest that birds of open waters (open sea, lakes) show higher flight initiation distances toward kite surfers than birds staying at (semi-) terrestrial roosts or foraging in tidal mud flats.
- Studies as conducted in Lower Saxony give only small evidence of negative effects of kite surfing on breeding birds of coastal habitats. This is either due to the high level of disturbance stimuli by other human activities in those habitats, which caused low densities of breeding birds or a complete lack of sensitive breeding birds close to kite zones in the first place. Only a few more tolerant breeding birds stay there. But it can be an indication that the buffer zones defined in the study areas between kite zones and breeding bird habitats are effective. However, from other countries it is very well-known that kite surfing activities (which start with the entrance at the

beach or at the shore, walking along the beach and across the mudflats to open water, kite flying already at the beach, and waiting for the tide, etc.) explicitly have effects on breeding bird species of the beaches and dunes. This has led to temporary bans of kite surfing at those sites or the publication of best-practice guidelines or rules of conduct.

• With respect to the disturbance effect of kiteboarding compared with other water-related recreational activities (watercraft only) the data show that kite surfing is only surpassed by motorized, fast-moving boats, which produce loud noise at the same time. The following order emerges: speedboats and jet-skis > kitesurfer > windsurfer > small vessels, motorboats, and sailboats, rowing boats, canoes, and kayaks. The results of the studies on effects of disturbance of kite surfing compiled in this work clearly demonstrate a requirement for the protection of important habitats for waterbirds. Data suggest strong evidence that unregulated pursuit of kite surfing would affect the conservation status of each bird habitat, its species, and communities significantly. Therefore, kite surfing is banned at many sites already or limited to distinct zones outside. At these surf spots the exercise is regulated by specifications. From a conservation perspective, this is mandatory, especially in coastal habitats.

In addition, the 1996 *Massachusetts Tern and Piping Plover Handbook* (Massachusetts Division of Fisheries & Wildlife) also states that kite flying is disruptive to nesting plovers.

A University of Massachusetts master's thesis (Hoopes 1993) on the effects of human disturbance to piping plover at Cape Cod National Seashore found that plovers responded more strongly to hand-held kite flying than other forms of human disturbance. Although hand-held kites are different than kites used for kite surfing, this thesis provides important information on the relationship between the success of nesting piping plover and human disturbance on the national seashore. While the thesis was not peer reviewed or published, it has been cited widely when discussing plover disturbance, most notably in the 1996 USFWS Piping Plover Revised Recovery Plan. Shorebirds respond to objects approaching from overhead, which mimic aerial predators and cause a flush response. The timing and direction of the aerial object does not make a difference to the shorebirds, it is the fact that something large flies overhead. For this reason, the type of aerial activities or overhead object does not need to be distinguished for shorebird protection and management. This type of disturbance is defined as "take" according to the Endangered Species Act of 1973.

We have also spoken with other biologists from other sites including USFWS refuges, Town of Orleans and Dennis, and Mass Audubon, and they concurred that the activity was disruptive to birds as they had witnessed it in the field. The national seashore staff continue to receive reports from other biologists managing shorebirds of their concerns about the impact of kite surfing on nesting and staging shorebirds. Many of the reports provided accounts (direct observations and photos) of kite surfing disturbing beachnesting birds and birds foraging in shallow waters. Paragliders flying above least tern nesting areas cause terns to take flight, exposing eggs and chicks to predators and adverse weather conditions (see appendix C, page 183 of the revised EA).

We have used the best available science, direct observations, and our professional judgment to make the determination that aerial activities do disturb birds at the national seashore and maintain the position that kiteboarding will be prohibited at the national seashore on all ocean and bayside open waters from March 15 to October 15 for the protection of shorebirds.

Currently, there is a graduate student from the State University of New York, College of Environmental Science and Forestry, that is studying disturbance to staging terns on the outer cape, mostly within the boundary of the national seashore. Results from that study will inform future management.

DS1006 – ADEQUACY OF DATA AND SCIENCE USED FOR ANALYSIS OF IMPACTS FROM VISITORS ON SHOREBIRDS

CONCERN STATEMENT

(Concern ID: 57553) Commenters state that there is not sufficient scientific evidence to support a conclusion that ORV and fishing activities affect shorebird behavior or contribute to shorebird population decline.

RESPONSE

In a 2015 study published in the journal *Animal Conservation* (J. D. Rees et al. 2015) found that discarded fish carcasses left by fishermen attracted predators, which resulted in increased rates of predation on wildlife, including beach-nesting birds. Also, biologists have observed (noted in appendix E), coyotes may be attracted to the smells of garbage, food storage, and food cooking associated with human recreation. The increased number of fish remains left on the beach by fishermen during the nesting season may also encourage coyote use of these beaches, keying on exclosed nests. Gulls (*Larus* spp.) are also opportunistic feeders, exploiting virtually any food source available.

In addition, national seashore staff frequently observes predators attracted to discarded fish carcasses directly in front of shorebird nesting areas as documented in this photo taken in 2015 by a North District shorebird biological technician on High Head Beach in Truro. Photo shows coyote tracks at the discarded fish head in front of an active shorebird nesting area.



The following publication has been added to the "References" section in the revised EA:

Rees, J.D., J.K. Webb, S. Crowther, and M. Letnic. 2015. Carrion subsidies provided by fishermen increase predation of beach-nesting bird nests by facultative scavengers. *Animal Conservation* 18 (2015) 44-49.

CONCERN STATEMENT

(Concern ID: 57554) Commenters state that there is not sufficient scientific evidence to conclude that shorebirds change their behavior due to pets using the area to necessitate closure.

RESPONSE

We are aware that pet restrictions at town parks and other natural areas on Cape Cod are becoming more strict with fewer areas open to dogs, especially in the summer months. Brewster, Chatham, Eastham, Orleans, and Wellfleet all have seasonal no-dog restrictions, some beginning as early as April 1 and some extending through Columbus Day. Provincetown allows leashed pets in specific areas. Truro allows dogs after 6:00 p.m. and before 9:00 a.m.

We understand the desire for visitors to have their dog with them on a hike or trip to the beach and that with more Cape towns and nongovernment agencies restricting or banning dogs on beaches and parks, there are fewer places for people to walk or run their pets. However, the presence of dogs, even leashed, causes disturbance to shorebirds. The impact of dogs on wildlife has been described in many scientific literature reports. Appendix C of the EA (page 175 or 178 of the revised EA) cites studies related to the impacts of dogs on shorebirds.

In particular, we are concerned about the impact of dogs on staging, nesting, and/or foraging migratory birds in the national seashore, including but not limited to piping plovers, common terns, roseate terns, red knots, and American oystercatchers, as well as other wildlife such as seals that use seashore beaches for hauling out.

The national seashore is not proposing a permanent closure to dogs and other pets; instead, under alternative B, the proposed action and NPS preferred alternative, we will continue to allow pets on leash in most areas from October 15 through April 15. As described on page 39 of the EA (pages 39-40 of the revised EA), specific areas occupied by nesting shorebirds would be seasonally closed to pets during nesting—generally April through August—and areas where staging and migrating birds are congregating during the staging period, generally from July 15 through October 15. Areas where there is no shorebird nesting, foraging, or staging activity will remain open to leashed pets.

More data regarding the impacts of dogs on piping plover can be found at: http://www.pressherald.com/2013/07/16/dog-accused-of-killing-protected-maine-bird-owner-sought/.

CONCERN STATEMENT

(Concern ID: 57555) The commenter states that different recreational activities have different effects on shorebirds. All recreational activities should not be grouped together and subject to the same treatments.

RESPONSE

In the EA, the potential impacts of ORV use, aerial use, pets, pedestrians, and boat use are analyzed separately under each alternative. The varying effects of each of these activities is the reason that different restrictions are imposed on each, either temporally or geographically, depending on the effect to shorebirds. Where impacts on shorebirds are similar, as with aerial activities, the restrictions may be the

same; however, the impacts of each type of activity were taken into consideration in the restrictions included in the action alternatives. Under alternative A, the no-action alternative, the restrictions on various activities that are described are what are currently in effect in the national seashore and would not change.

CONCERN STATEMENT

(Concern ID: 57639) Commenters state that there is insufficient or misleading data regarding effects of ORV and SCV users on shorebirds.

RESPONSE

As presented in appendix D of the EA, studies have shown that ORVs can crush plover eggs and chicks. Unless managed, ORVs can degrade piping plover habitat or disrupt the birds' normal behavior patterns. They may harm or harass plovers by crushing wrack into the sand and making it unavailable as cover or a foraging substrate, by creating ruts that can trap or hinder movements of chicks, and by preventing plovers from using habitat that is otherwise suitable. ORVs can cause a decrease in brood foraging behavior. Similar impacts have also been noted for other beach-dependent species such as terns and American oystercatchers. Vehicles that drive too close to the toe of the dune may destroy "open vegetation" that may also furnish important piping plover habitat. Repeated shorebird disturbance by vehicles can dramatically affect the long-term use of areas as staging or resting areas. Burger (1991) found that the density of ORVs negatively correlated with abundance of roosting piping plovers on the ocean beach. ORVs extend the potential threat to remote stretches of beach where human disturbance would otherwise be slight.

A 2010 study (Forgues 2010, appendix C, page 176, page 178 of the revised EA) examined ORV effects to migrating shorebirds at Assateague Island National Seashore in Maryland and Virginia (it should be noted that ORVs here tend to access the beach, drive a short distance, and park with recreation occurring around the parked vehicle). Generally, the ORV effects varied by species and by season where some species exhibited season-long sensitivity and others were more sensitive in the fall season. Whimbrels maintained an approximately 250-foot distance from approaching ORVs. The number of species and abundance of the five shorebird species researched declined with higher ORV frequency along with the size and number of roosting areas. There was an increase in available food due to the decrease in birds foraging at these sites. On undisturbed beaches where shorebird foraging was concentrated the available forage was depleted. Migrating shorebirds spent less time foraging and were excluded from using prime food sources when ORVs were present. Thus, in addition to shorebirds being excluded from prime feeding areas by ORVs, ORV use may have important energetic and demographic consequences to migrating shorebird fitness. . Shorebird behavior also changed in areas with ORV use in that less time was spent foraging and more time was spent resting and shorebirds avoided areas where ORVs were present. The study concluded that shorebirds may be able to tolerate ORVs if the use levels are not highly concentrated; however, because shorebird species vary in sensitivity to disturbance, some species may be affected by low levels of ORV use, as well..

National seashore shorebird staff documented a 31-day-old, recently fledged piping plover chick that was accidently run over by a vehicle on Pole Line Road at Race Point North on July 4, 2008.

In July 2010, national seashore shorebird staff found an adult male plover dead in a tire track on the ORV corridor at Race Point North. It appeared flattened with open abdominal wounds so vehicle trauma was suspected. It was collected and sent to US Geological Survey (USGS), National Wildlife Health Center for necropsy. Results from the necropsy showed severe crushing injuries with many organs herniated

Shorebird Management Plan EA - Comment Analysis Report

through the abdominal wound. The likely cause of death was deemed trauma compatible with vehicle impact.

DS1007 – ADEQUACY OF DATA AND SCIENCE USED FOR ASSUMPTIONS THAT VISITORS WILL KEEP PREDATORS OUT OF AREAS AND THEREFORE AWAY FROM SHOREBIRDS

CONCERN STATEMENT

(Concern ID: 57556) Commenters suggest that people on the beaches keep predators out of areas and away from shorebirds.

RESPONSE

On occasion, people on a beach may scare off predators near a shorebird area, but more often, people (and their actions) attract predators to shorebird use areas and those same people on the beach often disturb shorebirds.

The main predators on shorebirds at the national seashore are crows and coyotes, both of which have a relatively high tolerance to humans and equate humans with a food source (subsidized feeding). These predators are attracted to the smells and food scraps left on beaches near or in front of shorebird nesting areas. In addition, the presence of people on the beach directly impacts shorebird behavior by disturbing and displacing them (Monz et al. 2005). So any small benefit they may get from an occasional flushing of a predator is outweighed by these negative factors. Any predator that is flushed by a person would return to that beach quickly, again due to their high tolerance of people.

People create garbage, which attracts predators to an area. Unnaturally high levels of predators (e.g., crows) cause an imbalance and adverse effect on a species that needs a more intact, wild ecosystem (plovers and terns).

A 2015 study (Rees et al. 2015) published in the journal *Animal Conservation* found that the discarded fish carcasses left by fishermen attracted predators that resulted in increased rates of predation on wildlife, including beach-nesting birds.

As discussed on page 78 of the revised EA, closure of beaches to all use may potentially decrease the number of predators because of the reduction in human-provided food sources that currently subsidize predators. If predators are habituated to daily foraging for food left on beaches by visitors, some may abandon this behavior and move to areas where garbage (i.e., food scraps) is still available. There may be some decrease in predator numbers on the beach but they may simply shift their range to find new human sources of food and overall population trends would remain stable on Cape Cod. It would depend on whether garbage on the beach outweighs garbage available elsewhere on the Cape.

Predators that continue to forage in beach habitats may potentially have less disturbance because there would be few or no people and pets around. This may help increase their survival because they can forage longer with no interference from human uses. But this reduced disturbance could be offset to some degree by the use of non-lethal methods of protecting shorebird nests such as exclosures and electric fencing that would prevent most predator access to eggs and chicks as a food source. This may reduce their available food or they may shift to foraging on unprotected nests or look for other naturally sourced food items, plus whatever human refuse is still available.

Alternative D may have slight adverse impacts on predator populations as a result of decreased availability of human-provided food sources; however, it is unlikely there would be any noticeable

Shorebird Management Plan EA - Comment Analysis Report

change in predator populations. Predators would shift their foraging areas and result in a corresponding shift in distribution of predators as they seek other alternative food sources or widen their search for natural food sources. In the case of predators that continue to forage on beaches, the closures and lack of humans and pets would benefit these predators because they would experience less disturbance while foraging and would be able to forage longer to compensate for reduced access to shorebird nests and reduced refuse on the beaches.

DS1008 – ADEQUACY OF DATA AND SCIENCE USED FOR ANALYSIS OF IMPACTS OF AVICIDE USE ON NON-TARGET SPECIES

CONCERN STATEMENT

(Concern ID: 57557) Commenters state that there will be unintentional consequences to non-target species from poisoning and shooting predators.

RESPONSE

The national seashore shares the commenters' concerns for impacting non-target species and all efforts will be made to prevent harm to any non-target species.

The selective predator removals proposed under alternatives B and C are not intended to eradicate large numbers of predator species; rather, predator removals would target individuals or small groups of predators that are selectively preying on adults, chicks/young, and eggs of nesting shorebirds as well as inducing abandonment of nests (page 40 of the revised EA). Application of DRC-1339 would not be wide-spread. The National Park Service will collaborate with APHIS-WS for lethal predator removals, APHIS-WS has strict protocols for lethal removal of wildlife to avoid and reduce the potential for impacts to non-target species (USDA-APHIS-WS 2011a).

When APHIS-WS conducts removal operations via shooting, identification of the target would occur prior to application greatly reducing the chance for impacting non-target species.

Personnel from APHIS-WS are experienced and trained in wildlife identification and in selecting the most appropriate methods for taking targeted animals and excluding non-target species. When conducting removal operations via shooting, APHIS-WS personnel identify the target prior to application to reduce the chance for taking a non-target animal. To reduce the likelihood of taking non-target wildlife when trapping or using poison, APHIS-WS personnel would employ the most selective methods for the target species, would employ the use of attractants that are as specific to target species as possible, and determine placement of methods to avoid exposure to non-targets. Also see Concern IDs 57531, 57532, and 57588 for more details on APHIS-WS protocols to avoid and reduce impacts to non-target species.

Despite the best efforts to minimize non-target take during program activities, the national seashore acknowledges that there exists a small probability that non-target species may be impacted by both the non-lethal and lethal methods proposed to manage nest predation. Those occurrences are expected to be rare and would not affect the overall populations of any species under the current program.

Many of the comments regarding the use of DRC-1339 stem from its common application in rice fields to reduce the impacts of large flocks of birds on food crops. In these cases, DRC-1339 is applied on the ground and the bait may be eaten by any species of seed-eating animal. At the national seashore, rather than having the avicide baits spread widely on the ground, the DRC-1339 would be injected into hard-boiled chicken eggs and placed inside open-topped wire predator exclosures on the back beach (also see Concern ID 57531). This would greatly limit the numbers of non-target species likely to be affected.

CONCERN STATEMENT

(Concern ID: 57558) Commenters are concerned that there is little reliable, science-based information on use of DRC-1339.

RESPONSE

As previously stated, the national seashore would coordinate with APHIS-WS for lethal predator removals, including the use of the avicide DRC-1339. The following information was provided by APHIS-WS to Massachusetts residents concerned with the use of DRC-1339:

DRC-1339 has many advantages as an avicide. It is restricted to use only by employees of USDA, Wildlife Services trained and licensed to use pesticides. Wildlife Services National Wildlife Research Center has been studying the use and environmental effects of DRC-1339 for decades and it is one of the most researched pesticides in use today. In fact, more acute avian toxicity data are available for DRC-1339 than any other pesticide used in the world; over 40 species have been tested. DRC-1339 is also very species specific in its toxicity. The target species for DRC-1339 (primarily crows, starlings, and blackbirds) are very susceptible to it at very low concentrations. This allows for applications of DRC-1339 for target species far below those required to be toxic to most non-target bird and mammal species that may come into contact with either treated bait or target birds that have ingested the treated bait. The following table shows LD50 and the number of poisoned baits required to kill a variety of target and non-target bird and mammal species. The LD50 is the amount of toxicant required to kill half of the animals in a treated sample. It is expressed as the number of milligrams of DRC-1339 applied to kilogram of body weight of the animal.

TABLE 5. DCR-1339 TOXICITY

Species	LD ₅₀ (mg/kg)	No. of Poisoned Baits
European starling	3.8	1
Blackbirds	3	1
American crow	2	1
Chicken	6	2
Turkey	6	2
Pheasant	10	3
Blue jay	10	3
Magpie	6–18	2–6
Dove	6–10	2–3
Duck	10–30	3–10
Teal	10–100	3-30
Northern harrier	100	30
American kestrel	320	100

Species	LD ₅₀ (mg/kg)	No. of Poisoned Baits
House sparrow	320–450	100–150
Sheep	400	130
Mouse	1000–2000	300–700
Rat	1200–1800	400–600

As can be seen by the table, DRC-1339 is far more toxic to crows than it is to the raptors or mammals that may prey upon or scavenge the carcasses of poisoned individuals. American crows range in size from 315 to 620 grams, giving an average weight of about 470 grams. With an LD50 of 2 milligrams per kilogram, less than 1 milligram of DRC-1339 would kill half the crows that consumed it.

Because chicken eggs are used, which are larger and more obvious than plover eggs, crows that have not predated plover eggs or chicks in the past may be lured to the area and eventually killed by the toxicant. However, crows that begin to feed on eggs placed in exclosures as pre-baits may have a predisposition to learning this behavior in the future.

As a result, only a very small amount (2 to 4 grams) of DRC-1339 is required to treat 100 eggs, resulting in concentrations of between 20 and 40 milligrams per treated egg. Massachusetts Wildlife Services has only used the lower concentration of 20 milligrams per egg and there is currently no expectation that a higher concentration will be needed. Treated egg baits are prepared by dissolving 2 milligrams of DRC-1339-COR into 100 milliliters of warm, potable water and then injecting 1 milliliter of solution into each hard-boiled egg. Each egg is then marked with the word "POISON" or a skull and crossbones and transported in a container marked "POISON."

The DRC-1339-COR label requires pre-baiting and observation of the pre-baiting site before an application can be made to ensure that non-target species are not consuming the pre-bait eggs. Pre-baiting and toxicant applications are made in mock nests placed inside exclosures. The application site is checked on a daily basis to ensure that non-target species are not accessing the site. If evidence of non-targets is found, the egg baits would be removed and the treatment site abandoned.

The exclosures are placed in upland areas away from actual plover nesting sites and high tides. The exclosures serve several purposes. First, they provide a visual attraction to crows that have experience in preying on exclosed plover nests. Second, they restrict access to the treated egg baits to mammalian predators or scavengers that could consume them. Finally, they act as a barrier to treated eggs entering the environment in the case of an extremely high-tide event that might over wash the treatment site.

DRC-1339 must be metabolized to be lethal and is usually completely metabolized by the time death occurs, generally within 12 to 72 hours after ingestion. Once metabolized, the product is no longer toxic and poses little risk of secondary toxicity to birds or mammals that scavenge the carcass. There is limited risk of a predator consuming undigested DRC-1339 if a target bird is killed and the digestive tract consumed before the product is fully metabolized. Even in this case, DRC-1339 has shown the inherent low toxicity to both raptors and mammals limits risks. To further limit risks, any carcasses of target or non-target species found in the area would be removed and disposed of according to label requirements.

Label requirements call for only one to four eggs to be placed at a site. This is because crows tend to cache unconsumed food for later consumption. This does pose the risk that some egg baits may enter the

environment in this manner. However, food cached by crows is generally well hidden and placed in areas with limited accessibility.

DRC-1339 has the further advantage of being unstable in the environment and degrading rapidly when exposed to sunlight, ultraviolet radiation, and heat. Although highly soluble in water, DRC-1339 does not hydrolyze and remain in the soil. Treated eggs are only useful for up to 7 days, if sun and heat are not too harsh. Also, after 7 days, the label requires retrieving all unconsumed baits and disposing of them properly. Additionally, the fact that boiled eggs are used instead of raw eggs means that there is less chance of treated bait leaking into the environment and allows for removal of pieces of egg baits left behind during consumption. These factors all contribute to limited environmental risks associated with the use of this product.

DRC-1339 causes irreversible necrosis of the kidney and the affected bird is subsequently unable to excrete uric acid with death occurring from uremic poisoning and congestion of major organs. The external appearances and behavior of starlings that ingested DRC-1339 slightly above the LD50 for starlings appeared normal for 20 to 30 hours, but water consumption doubled after 4 to 8 hours and decreased thereafter. Food consumption remained fairly constant until about 4 hours before death, at which time starlings refused food and water and became listless and inactive. The birds perched with feathers fluffed as in cold weather and appeared to doze, but were responsive to external stimuli. As death neared, breathing increased slightly in rate and became more difficult; the birds no longer responded to external stimuli and became comatose. Death followed shortly thereafter without convulsions or spasms. Birds ingesting a lethal dose of DRC-1339 become listless and lethargic, and a quiet death normally occurs in 24 to 72 hours following ingestion. In non-sensitive birds and mammals, central nervous system depression and the attendant cardiac or pulmonary arrest is the cause of death.

In 2010, national seashore biologists consulted with a research wildlife biologist in the wildlife damage division of USDA APHIS. The APHIS biologist indicated that in the course of the research into use of DRC-1339, the APHIS biologist had witnessed the deaths of many birds poisoned by DRC-1339. There was no thrashing, no spasms, no vocalizations, or any other behaviors indicative of pain or distress. The birds just settled down and quietly died. The APHIS biologist noted that this was witnessed in blackbirds and starlings, not crows, but considering that these species have the same degree of sensitivity to DRC-1339, there was no reason to believe that the death of crows was any different.

All APHIS-WS research into DRC-1339 is conducted by the National Wildlife Research Center in Fort Collins, Colorado. As a federal facility, all activities are in compliance with federal regulations, including 40 CFR 160 "Good Laboratory Practices" and follows all AVMA requirements for animal welfare and euthanasia protocols. APHIS-WS is currently renewing the EPA registration of DRC-1339 and is currently updating the research into the safety and efficacy of DRC-1339.

The following have been added to the "References" section in the revised EA:

- Knittle, C. E., E. W. Schafer Jr., and K. A. Fagerstone. 1990. Status of compound DRC-1339 registration. Vertebr. Pest Conf. 14:311-313.
- Decino, T. J., D. J. Cunningham, and E. W. Schafer. 1966. Toxicity of DRC-1339 to starlings. J. Wildl. Manage. 30:249-253.
- Letter from USDA, APHIS, Wildlife Services, 463 West Street, Amherst, MA 01002, to Concerned Residents of Massachusetts, dated February 18, 2010, regarding the use of DRC-1339.

- Cunningham, D. J., E. W. Schafer, and L. K. McConnell. 1979. DRC-1339 and DRC-2698 residues in starlings: Preliminary evaluation of their effects on secondary hazard potential. Pp 31-35 in W. B. Jackson, S. S. Jackson, and B. A. Jackson, eds. Proceedings Eighth Bird Control Seminar. October 30–November 1, 1979. Bowling Green State University, Bowling Green, Ohio.
- Schafer Jr., E. W. 1981. Bird control chemicals nature, modes of action, and toxicity. Pages 129-139 in CRC handbook of pest management in agriculture. Vol. 3. CRC Press, Cleveland, OH.

Added to Personal Communications:

Dr. Michael Avery, USDA -APHIS-WS, Project Leader of the National Wildlife Research Center's Florida Field Station in Gainesville, FL.

DS1009 – ADEQUACY OF DATA AND SCIENCE USED FOR ANALYSIS OF THE EFFECTIVENESS OF LETHAL PREDATOR MANAGEMENT

CONCERN STATEMENT

(Concern ID: 57559) Commenters state that there is not sufficient data to support the statement that predator populations are increasing.

RESPONSE

As stated in appendix E (page 194 of the EA, page 198 of the revised EA) studies indicate that two of the shorebird predators (the American crow and the coyote) are increasing. American crows have increased in the 20th century (*BirdLife International* 2009; Sauer et al. 2008). Crows are present year-round in Massachusetts with an estimated statewide population of 110,000 based on the North American Bird Breeding Survey (BBS) data. Crow populations in Massachusetts are believed to be increasing as data (1996–2007) from the BBS indicate an annual rate increase of 1.2% and data collected during the National Audubon Society Christmas Bird Count has also shown a general increasing trend since 1966. Coyotes are believed to be increasing throughout their population ranges in the United States. By the 1970s, coyotes expanded into the eastern areas of the state and Cape Cod. The USDA suggested that the statewide population could range from nearly 2,000 coyotes to a high of nearly 4,000 if coyotes occupy 50% of the land area. Additional information about predators is presented in appendix E.

CONCERN STATEMENT

(Concern ID: 57560) Commenters question the justification of implementing lethal predator removals as a management strategy for increasing shorebird productivity to meet recovery goals and the potential impacts to predator populations.

RESPONSE

As explained below, the National Park Service believes that implementing selective predator management would be effective in increasing shorebird productivity at the national seashore and helping to ensure survival of the regional population of these federal and state listed species.

Appendix D of the EA provides several examples of how the selective removal of predators has been an effective way to increase shorebird productivity at sites throughout the Atlantic coast. For example, page 181 of Appendix D (page 184 of the revised EA) states, "selective, lethal removal of predators, one option considered, can greatly reduce mortality rates among piping plovers (Brady and Ingelfinger 2008; M. Pforr, pers. comm. 2010), terns (Butchko and Small 1992; Guillemette and Brousseau 2001), and American oystercatchers (Martin et al. 2010). The US Fish and Wildlife Service conservatively estimates that in areas where selective predator removal is implemented, the long-term average productivity of special status shorebird species could increase by 20% (USFWS 2010)."

As stated on page 67 of the EA, when Parker River National Wildlife Refuge conducted lethal predator management for three years, chick survival increased to 75% with no nests being depredated. In appendix A, page 120, the biological opinion from the US Fish and Wildlife Service (2010), cites that predation has been identified as a major factor limiting piping plover reproductive success at many Atlantic Coast sites and substantial evidence shows that humans are affecting types, numbers, and activity patterns of predators, thereby exacerbating natural predation. The US Fish and Wildlife Service therefore includes

lethal predator management in the conservation recommendations on page 131 of appendix A and believes that this recommendation could increase productivity by 20%

As stated in appendix E, pages 190-191 (194-195 of the revised EA) at the Monomoy National Wildlife Refuge, preliminary data suggests that in 2014, one piping plover nest and three broods of piping plovers were lost to coyotes. In 2013, Eastern coyotes accounted for the known loss of four piping plover nests at the refuge, while eight piping plover nests were lost to coyotes in 2012 and 10 piping plover nests were lost to coyotes in 2011. In 2006, the stomach contents of one Eastern coyote on the refuge contained 69 common tern chicks in one night of feeding; in 2009 two coyote stomachs together contained 75 common tern chicks from the Monomoy National Wildlife Refuge. In 2011, the APHIS-WS removed one coyote from a nesting shorebird and gull colony in Plymouth, Massachusetts. A necropsy was performed and 3.4 pounds of tern chicks were in the stomach of the coyote. This would equal 50–100 chicks if using an estimated weight of 0.5 to 1.0 ounce per chick that was predated on a single night by a single coyote and demonstrates how an individual predator that keys into a nesting area can have a devastating impact on shorebirds.

Several commenters appear to believe that large numbers or entire populations of predators would be targeted for removal at the national seashore, with one equating the preferred alternative to an event that occurred at a gull colony at Monomoy National Wildlife Refuge in the 1990s. Besides the fact that Monomoy National Wildlife Refuge is managed by the US Fish and Wildlife Service and is not part of Cape Cod National Seashore, there is a significant and fundamental difference between the preferred alternative and that event, which attempted to reduce a population of several thousand birds. The selective predator removals proposed for the national seashore would be modeled after other programs by removing small numbers of individual predators that have keyed into shorebird nesting areas at a critical time in the nesting season and feed selectively on shorebird eggs, chicks, and adults. The removal would not be continuous, nor is it likely to affect long-term populations of the target predator species. It should also be noted that only a few of the species that are known or potential predators of shorebirds have been identified as potential targets of this activity.

The national seashore recognizes that removal of these individual predators is temporary and that other individuals of the predator species removed are likely to eventually move back into the area. However, this temporary reduction of predators provides the nesting shorebirds an important window of opportunity during their most vulnerable period, to allow more successful first nesting attempts, reduce adult mortality and nest abandonment, and increase overall productivity.

The following text has been added to the alternative B in the revised EA "Visitor Use and Experience" environmental consequences section (on page 90 of the revised EA) to provide an example of restrictions being lifted earlier due to successful first nesting:

Although increasing access for visitors is not the first priority, Crane's Beach in Ipswich, Massachusetts, also documented a secondary benefit to selective predator removals. Because first nesting attempts were more successful, there was less need for re-nesting. Less total monitoring effort was required and chicks fledged earlier in the season than in prior years, giving them more time to improve their body condition and practice their flying skills before migrating south in August/September. Because the plover "season" was shorter, vehicle and other visitor use restrictions could be lifted earlier. Beach managers found the value of these secondary benefits to be substantial; staff were able to accomplish additional tasks and beach managers and enforcement rangers benefited from earlier vehicle access, improving public safety and protection of natural resources through greater ranger presence and enforcement (Brady and Inglefinger 2008).

CONCERN STATEMENT

(Concern ID: 57562) Commenters request recent data and studies regarding unintended consequences of removing a predator from the ecosystem and how that affects other species.

RESPONSE

As stated in the above response (concern ID: 57560), the selective predator management program proposed for the national seashore will be limited to selective removal of a few individual predators that are affecting nesting shorebirds during a critical point in the nesting season. The removal will not be continuous, nor is it likely to affect the long-term populations of the target predator species. It should also be noted that removal of a small number of individuals of a species that is locally abundant will have no noticeable impacts on an ecosystem.

As stated in appendix E, predator populations are increasing, and a recent study concluded that: "Many predators are also scavengers that feed on carrion and human refuse. Therefore, the availability of carrion can elevate the abundance or activity of facultative scavengers, amplifying predation pressure on prey" (see response to Concern ID 57563, below). In addition, the selective removal of a predator is intended to create a temporary absence or vacuum in the local predator population that allows enough time for piping plovers or other nesting birds to nest, incubate eggs, and successfully fledge chicks before the vacuum is inevitably filled at the end of the nesting season.

DS1010 – ADEQUACY OF DATA, SCIENCE, AND ANALYSIS USED FOR HUMAN BEHAVIOR CAUSING INCREASE IN PREDATOR POPULATION

CONCERN STATEMENT

(Concern ID: 57563) Commenters request references to literature supporting the statement that human-caused factors have resulted in high levels of predation on shorebirds.

RESPONSE

Appendix E, starting on page 189 of the EA (page 193 of the revised EA), provides a discussion of the predator species that occur within the national seashore, seasonally or year-around, that are capable of capturing or feeding on shorebird eggs, chicks/fledglings, and adults. Although no population estimates are available for these species in and near the national seashore, field observations and data collected through tracking (up to shorebird nests) suggest that local predator populations are robust and growing.

In addition, a recent study (Rees et al. 2015) concluded that "Many predators are also scavengers that feed on carrion and human refuse. Therefore, the availability of carrion can elevate the abundance or activity of facultative scavengers, amplifying predation pressure on prey. On Australian beaches, fishermen often discard fish carcasses that could attract facultative scavengers, both native, such as Australian ravens (Corvus coronoides), and invasives, such as European red foxes (Vulpes vulpes), and result in elevated rates of predation on wildlife. We tested whether the presence of fish carcasses increased the risk of depredation for nearby nests of beach-nesting birds by deploying artificial nests in 12 subsidized and 12 control patches, spaced 1 km apart, on a beach. We placed a fish carcass in each subsidized patch, but not at control patches. In each patch, we placed two artificial nests, which resembled red-capped plover (Charadrius ruficapillus) nests, 80 m apart and 40 m from carcasses at subsidized patches. Nest predators were identified from tracks and predator activity near subsidized and control nests was measured by counting tracks crossing a straight transect (220 m). The activity of a native predator, the Australian raven, was 17 times higher near (<80 m) nests with fish carcasses than nests without carcasses. After 72 hours, 96% of nests near carcasses were depredated compared with 30% of nests without carcasses. Ravens were identified as the culprit for 80% of depredated nests. Although other predators were present in the study area, they did not depredate artificial nests in this experiment. Previous studies have highlighted the effects of permanent and/or large-scale food resources on scavenger abundance and impact. A key management implication of our study is that even small, sparsely distributed, temporally irregular food subsidies provided by humans, can elevate the activity and predatory impacts of facultative scavengers."

GA3000 – IMPACT ANALYSIS: GENERAL METHODOLOGY FOR ESTABLISHING IMPACTS/EFFECTS

CONCERN STATEMENT

(Concern ID: 57541) The commenter questions the methodology for incorporating climate change effects into the impact analysis.

RESPONSE

The National Park Service NEPA Handbook (2015) states that there are two distinct ways that climate change may be relevant to an impact analysis: (1) an action's contribution to climate change through greenhouse gas emissions, and (2) the implications of climate change effects on an action and its environmental impacts. In this EA, relevant impacts are discussed in the context of existing conditions as affected by climate change. Where climate change affects a specific park resource analyzed in the EA, the influence of climate change on the resource is considered to be part of the affected environment. The EA examines the influences of climate change on shorebirds (starting on page 60, page 62 of the revised EA). However, the national seashore manages shorebirds according to NPS policies and the requirements of the Endangered Species Act as stated in NPS *Management Policies 2006*, section 4.4.2.3 "Management of Threatened or Endangered Plants and Animals":

"The Service will survey for, protect, and strive to recover all species native to national park system units that are listed under the Endangered Species Act. The Service will fully meet its obligations under the NPS Organic Act and the Endangered Species Act to both proactively conserve listed species and prevent detrimental effects on these species."

The National Park Service cannot prevent or control any detrimental effects of climate change on piping plovers or other shorebirds. Therefore, while climate change effects may contribute to the loss of shorebird productivity, that would not cause the National Park Service to reduce or eliminate shorebird protection.

CONCERN STATEMENT

(Concern ID: 57542) The commenter questions the analysis under alternative D as not stating facts, but "mays."

RESPONSE

Analyzing impacts in a NEPA environmental review is predictive. There is an inherent level of uncertainty because the National Park Service can propose actions and predict what the impacts are likely to be based on our knowledge of current conditions and how the proposed action might change those conditions. However, the National Park Service cannot say with absolute certainty that any particular impact will happen; thus, it is common practice in NEPA documents to use the predictive "may" rather than "will." This is not a failing in the analysis, merely an acknowledgement that we are predicting an outcome that is reasonably foreseeable to the best of our ability based on the available information.

ON1000 - OTHER NEPA ISSUES: GENERAL COMMENTS

CONCERN STATEMENT

(Concern ID: 57565) Commenters state that the 2011 scoping was not adequate and additional scoping should have been done prior to releasing the EA, stating that new information on lethal predator control has become available since 2011. Commenters also stated that the public review and comment period should not have been held during the holiday season and that the review period was not long enough overall. Commenters express dissatisfaction with the public open house held during the review period and stated that a public hearing should be held.

RESPONSE

As explained in section 4.2 of the NPS NEPA Handbook (2015), public scoping is not required for an EA; however, it is NPS practice to conduct public scoping for an EA to the extent practicable. The purpose of scoping is to determine the extent and nature of issues and alternatives that should be considered during a NEPA review. The National Park Service acknowledges the length of time between the public scoping conducted in 2011 and release of the EA in 2015. However, the proposed action to develop a shorebird management plan that included lethal removal of selected predators, the range of reasonable alternatives to the proposed action, and the environmental issues associated with the proposed action and alternatives did not change during that time period. We believed that any additional issues could be effectively raised and addressed through public review and comment on the shorebird management plan and EA; thus, it was more efficient to proceed with preparation and release of the EA.

The National Park Service has reviewed and incorporated all relevant information that has become available since 2011, and we believe the shorebird management plan is accurate and up to date. Table 2 has been updated in the revised EA. Regional and National Piping Plover Abundance and Distribution from 1998 to 2010 (page 57) with estimated abundance of Atlantic Coast piping plovers from 1986–2014 and preliminary 2015 estimates (USFWS 2016), which can be found here.

Throughout the development of the EA, the national seashore consulted with subject matter experts from US Fish and Wildlife Service, US Department of Agriculture, US Geological Survey, Massachusetts Natural Heritage and Endangered Species Program, and Massachusetts Division of Fisheries and Wildlife, as well as shorebird experts including tern specialist, Ian Nisbit.

Throughout the development of the EA, the national seashore kept the public and the park's advisory commission updated on its progress. This was done verbally by the superintendent at public meetings and more formally at regularly scheduled advisory commission meetings held at park headquarters in which shorebird management planning has been on the meeting agendas through the EA process (and before). In addition, formal presentations were given to the advisory commission in 2013, 2014, and 2015 on the status of the shorebird management plan. In addition, there were several press releases and updates in 2014 and 2015 in newspapers including the *Cape Cod Times* and in the Friends of Cape Cod National Seashore publication.

NPS standard practice for public review of an EA is a 30-day review and comment period. The shorebird management plan was released on November 9, 2015, for a 30-day review period ending December 10, 2015. At the request of the public, and due to the holiday season, the review period was extended to January 11, 2016, for a total of 63 days. We recognize that the timing of the release with the holiday season was not ideal; however, the shorebird management plan and EA was not ready for public release until November and we made the decision to release the document rather than incur an additional delay in

what had already been a lengthy planning process. That was the primary reason that we granted the onemonth extension on the review period. Overall, we believe that the extended review period was adequate for the complexity of the document.

As explained in section 4.2 of the NPS NEPA Handbook (2015), there is no requirement to hold public meetings of any type during an EA process. The decision on whether or not to hold a public meeting is at the discretion of the agency. The National Park Service opted to hold a public meeting during the public review period for the shorebird management plan. The open house format was used because the primary purpose of the meeting was to present information about the plan and to assist the public in their review of the document. The open house format is effective for this purpose and is the most commonly used format for NPS public meetings during an EA process.

CONCERN STATEMENT

(Concern ID: 57566) The commenter states that an appendix or section is missing in the EA.

RESPONSE

The appendix J that is referenced on page 181 in the EA (page 185 of the revised EA) is appendix J of the Monomoy National Wildlife Refuge 2014 *Draft Comprehensive Conservation Plan and Environmental Impact Statement*, "Predator and Competitor Management Plan for MNWR." This document is cited in the "References" section of the revised EA, page 285, and includes the web address where the document can be accessed online. The text of the revised EA has been corrected to include the citation.

CONCERN STATEMENT

(Concern ID: 57917) Commenters state that an environmental impact statement should have been prepared due to the controversial nature of the plan as evidenced by the intense public interest and because the alternatives would result in significant impacts to resources and visitors.

RESPONSE

In making the determination that an EA was the appropriate level of environmental review for the shorebird management plan rather than an environmental impact statement, the National Park Service applied the guidance in section 1.5D of the NPS NEPA Handbook (2015), which explains the circumstances that indicate an environmental impact statement is the appropriate NEPA pathway. These are:

- the proposal is designated by the National Park Service as an action normally requiring preparation of an EIS (see section 1.5E)
- the proposal is expected to or has the potential to result in significant adverse environmental impacts
- there is incomplete or unavailable information to the extent that a FONSI (i.e., Finding of No Significant Impact) cannot be supported
- there is a high degree of controversy over the environmental impacts of a proposed action (see section 1.6)
- an environmental impact statement is legislatively or judicially mandated

The 2015 NPS NEPA Handbook has been added to the "References" section of the revised EA.

Development of a shorebird management plan is not an action for which the National Park Service would normally require an environmental impact statement nor is an environmental impact statement legislatively or judicially mandated. Information on shorebirds and shorebird management is readily available in the scientific literature, in the professional expertise and experience of national seashore staff and managers, and through consultation with the US Fish and Wildlife Service and other agencies that protect and manage shorebirds, and is sufficient to support the impact analysis presented in the EA. Thus, the information is not incomplete or unavailable to the extent that a FONSI could not be supported. Therefore, the circumstances that apply in determining whether an environmental impact statement is required for the shorebird management plan are limited to the potential for the proposed action to result in significant adverse environmental impacts and/or a high degree of controversy over the environmental impacts of the proposed action. For the shorebird management plan, the proposed action is alternative B, the NPS preferred alternative.

The impact analysis for alternative B, the proposed action and NPS preferred alternative, presented in the EA shows adverse impacts on visitor use and experience caused by the increased restrictions, closures, and activity bans in some areas during certain times of the year but does not indicate that these adverse impacts would be significant. The majority of visitors would not see a noticeable change and for those whose specific activity is affected, it does not mean that the activity is completely banned; it means that visitors may have to change how they engage in their favorite activity (e.g., go to another location on Cape Cod outside the national seashore where the activity is not restricted; visit the national seashore at a different time of year when there are few or no restrictions in place, or engage in their activity to the extent possible within the limits imposed by the management actions). For example, alternative B would prohibit kiteboarding from March 15 through October 15, with exceptions of 1 3/4 miles of beach between the north end of the lifeguarded section of Coast Guard Beach, and a point north of the lifeguarded section of Nauset Light Beach will be open to kite surfing (Eastham) outside the seashore at Wellfleet (same as alternative A). Kiteboarding would also continue to be allowed outside the seashore off Harding's Beach, a major launch site, and other Nantucket Sound beaches. Visitors that enjoy bringing their leashed pets into the national seashore would encounter extended closure prior to egglaying in areas closed to pets during the shorebird nesting and migratory season but would still be able to walk their leashed pets in other areas of the national seashore where there are no shorebird protection concerns.

Regarding controversy and high public interest: We acknowledge that members of the public strongly disagree with any course of action that involves killing wildlife in the park. This disagreement does not constitute controversy that would elevate the analysis to an environmental impact statement. As explained in Section 1.6 of the NPS NEPA Handbook (NPS 2015) "Controversy does not refer simply to the existence of opposition to a proposal whose effects are relatively undisputed ([43 CFR] 46.30). Rather, the term "controversial" refers to cases where a substantial dispute exists as to the nature of the environmental consequences of a proposed action. This consideration specifically references effects that are "highly controversial." While in many cases there will be some disagreement about the nature of the effects of a proposed action, the mere existence of controversy does not necessarily equate to significance. However, substantial dispute within the scientific community about the effects of a proposed action would indicate that the effects are likely to be highly controversial and therefore likely significant." In preparing the EA, the NPS found no substantial scientific dispute over the effects of lethal predator removal indicating potentially significant adverse impacts that would require preparation of an EIS.

The National Park Service has authority to lethally remove wildlife when necessary to accomplish management goals. Selective removal of predators on nesting plovers is an established management tool that is used in other areas and was recommended in the USFWS biological opinion for inclusion in the

national seashore's comprehensive shorebird management plan. There is no potential for significant impacts to predator populations. As described on page 76 of the EA (page 77 of the revised EA), the number of predators lethally removed is expected to be on the order of 10s (total number per year capped at 50 total for the first two years), which would not have any noticeable adverse impacts on predator populations. The only potential adverse impact to other wildlife is poisoning of non-target species from the use of the avicide DRC-1339, a concern that was raised in comments on the EA. As described in the EA and addressed under Concern IDs 57531 and 57532 in this comment analysis report, the use of DRC-1339 would be coordinated with APHIS-WS and conducted according to their protocols, resulting in a very low risk of non-target poisoning.

Having conducted a thorough analysis of the potential impacts of the proposed action and alternatives to the proposed action, and having reviewed and responded to agency and public comments on the EA, the National Park Service reaffirms that no potentially significant adverse impacts have been identified as a result of the proposed action (alternative B, the NPS preferred alternative) and that an EA is the appropriate NEPA pathway for the shorebird management plan.

PN5000 - PURPOSE AND NEED: REGULATORY FRAMEWORK

CONCERN STATEMENT

(Concern ID: 57569) Commenters are concerned that management actions could result in violation of federal and state regulations and/or guidelines.

RESPONSE

Massachusetts State Guidelines regarding least terns

Page 27 of the EA describes the use of symbolic fencing to protect nesting least terns under alternative A, the no-action alternative:

Symbolic Fencing Outside the ORV Corridor

Symbolic fencing and signs would be installed around all suitable least tern nesting habitat in high visitation areas. For beaches outside the ORV corridor that receive relatively little pedestrian visitation, symbolic fencing would be installed around all areas when least terns are observed exhibiting territorial and courtship behavior and/or where scrapes and nests are discovered. All least tern nests would be protected, including individual nests isolated from a larger colony. The 1993 MADFW Guidelines recommends providing a 50-yard (46-meter) radius buffer around least tern nests above the high tide line. Fencing around nests would be evaluated and may be adjusted, smaller or larger, depending on the behavior of individual birds (i.e., tolerance to disturbance).

In cases where the nest is less than 50 yards (46 meters) above the high tide line, fencing would be placed at the high tide line and a shorebird biological technician would monitor the response of the terns to pedestrians. Provided that the birds are not exhibiting signs of disturbance, this smaller buffer may be maintained in such cases. If terns show signs of disturbance, a primary fenceline would be placed along the high tide line. This fenceline alone might not protect the nest from disturbance, but the fence would generally be safe from being washed away by the tide. An additional secondary fenceline (with no cotton twine) would be installed and extend into the intertidal zone, providing the adequate buffer distance from the nest to prevent disturbance. If this second line of fence washes away at high tide and needs regular replacement, this section of beach may need to be temporarily closed to provide adequate least tern protection."

It should be noted that alternative A is the no-action alternative, meaning the shorebird management practices that are currently being implemented by the national seashore. As described on page 27, any adjustment in the size of the protective buffer has been accompanied by careful monitoring and based on our monitoring data and observations, has not resulted in disturbance of nesting terns and nest failure. This management practice would remain the same under alternative B, the proposed action and NPS preferred alternative, and we would not expect to see any difference in least tern nest success from current conditions.

The only difference between alternative A and alternative B with regard to the 1993 MADFW Guidelines for least terns is the use of symbolic fencing inside the ORV corridor. Under alternative B, every least tern nest inside the ORV corridor would be protected using symbolic fencing and the size of the protective buffer would follow the 1993 MADFW Guidelines where possible, but the size of protective buffers may vary depending on the management scenario (page 36 of the EA, page 37 of the revised EA). Fencing on all other beaches, outside the ORV corridor, would continue according to current practices as described under alternative A, the no-action alternative. As with symbolic fencing to protect nesting least

terns outside the ORV corridor, any adjustment of the protective buffer for nesting least terns inside the ORV corridor would be accompanied by careful monitoring and any necessary corrective action to minimize or prevent disturbance to nesting terns that may result in nest failure.

These management practices with regard to application of the 1993 MADFW Guidelines are in accordance with section 4.4.2.3 of NPS *Management Policies 2006*, which states: "The National Park Service will inventory, monitor, and manage state and locally listed species in a manner similar to its treatment of federally listed species to the greatest extent possible" (emphasis added). There is no substantive requirement on the National Park Service to adhere to state guidelines. The National Park Service retains discretion to apply state guidelines in ways that do not conflict with NPS management objectives.

However, the commenter is correct in referring to consultation with the state under section 4.4.2.3 of NPS *Management Policies 2006*, which states "The Service will determine all management actions for the protection and perpetuation of federally, state, or locally listed species through the park management planning process, and will include consultation with lead federal and state agencies as appropriate." The national seashore will, therefore, consult with Massachusetts Division of Fisheries & Wildlife – Natural Heritage & Endangered Species Program in implementing shorebird management actions that may deviate from the 1993 MADFW Guidelines.

Endangered Species Act

All actions to manage piping plovers under alternative A, the no-action alternative (continuing current management) and alternative B, the proposed action and the NPS preferred alternative, that would continue or increase flexible management of plovers have been developed in consultation with the US Fish and Wildlife Service and are fully consistent with the requirements of the Endangered Species Act.

As explained on page 28 of the EA, as part of formal consultation under section 7 of the Endangered Species Act, the US Fish and Wildlife Service issued a biological opinion and incidental take statement in May 2010 for the national seashore to flexibly manage up to three pairs of piping plovers nesting on or near high-visitation beaches where the beach has eroded to the point where 164-foot (50-meter) buffers around plover nests would render the beach unusable to visitors at high tide. The national seashore can apply flexible management measures at no more than two of the beaches and the total number of pairs of nesting plovers affected cannot exceed three. Under alternative A, the no-action alternative, the biological opinion has been extended to cover management through the 2019 piping plover nesting season. Any take that may result from flexible management that would be continued under the no-action alternative is in accordance with the 2010 biological opinion and incidental take statement.

Under alternative B, the proposed action and NPS preferred alternative, flexible management of piping plovers would expand the number of pairs to five and would expand the areas where flexible management could be applied to the six life-guarded beaches, the ORV corridor, and Pole Line and Inner Dune Roads. In addition, alternative B would reduce piping plover protection at the parking lots used to access the six life-guarded beaches. These proposed changes in flexible management and piping plover protection at the parking lots have been discussed with the US Fish and Wildlife Service as part of ongoing section 7 consultation for the Comprehensive Shorebird Management Plan. In order to implement the preferred alternative, the national seashore would reinitiate formal consultation with the US Fish and Wildlife Service to request a new biological opinion and incidental take statement in compliance with the Endangered Species Act.

Migratory Bird Treaty Act

As noted on page 9 of the EA, the Migratory Bird Treaty Act (MBTA) prohibits taking, killing, or possessing migratory birds. The regulatory definition of "take," as defined by 50 CFR 10.12, means to

pursue, hunt, shoot, wound, kill, trap, capture, or collect, or attempt hunt, shoot, wound, kill, trap, capture, or collect. Section 703(a) provides that "it shall be unlawful at any time, by any means or in any manner, to...take...any migratory bird, any part, nest, or egg of any such bird" that is protected under the migratory bird treaties to which the United States is a party. Unlike the Endangered Species Act of 1973, "take" under the MBTA does not include harm or harass in its definition. However, the MBTA does allow for the lethal take of some migratory bird species (e.g., crows) listed in 50 CFR 10.13 under depredation permits or depredation orders. The only proposed management action subject to the "take" provision of the MBTA is the lethal removal of crows that selectively prey on piping plover nests. As noted on page 41 (page 42 of the revised EA) of the EA, national seashore staff would work in coordination with the USDA, APHIS-WS to choose the appropriate lethal management method or methods for each targeted predator species. The US Department of Agriculture has the authority to conduct migratory bird damage management through permits issued by the US Fish and Wildlife Service under 50 CFR 21.41 (page 196 of the EA, page 200 of the revised EA). Selective removal of crows that are observed foraging in shorebird nesting areas would be done by APHIS-WS, following APHIS-WS protocol (see page 42, page 43 of the revised EA and Concern ID 57558).

Kiteboarding

NPS jurisdiction beyond the mean high-water mark supersedes state laws. Kitesurfing is not "navigation by such means and in such areas as is now customary" from the perspective of the park unit's enabling legislation, and the United States has full power as a sovereign to regulate navigation. The federal government is not a private landowner but a sovereign entity with power under both the Commerce and Property clauses of the Constitution to regulate navigation, both in navigable waters of the United States generally, and within the boundaries of national parks specifically.

PN8000 - PURPOSE AND NEED: OBJECTIVES IN TAKING ACTION

CONCERN STATEMENT

(Concern ID: 57570) Commenters assert that there is no stated need to increase recreational use and reduce shorebird protection.

RESPONSE

Chapter 1 of the EA clearly explains the purpose in taking action and the objectives of the shorebird management plan; i.e., page 5 of the EA states that "...the purpose of the proposed action is to achieve and maintain population recovery objectives (e.g., five-year weighted average productivity for piping plover, defined by the US Fish and Wildlife Service (USFWS) for federally listed, beach-nesting species); and to provide a suitable environment so that migrating species can rest and feed, relatively undisturbed, during migration while supporting recreational use to the extent consistent with achieving those goals" (emphasis added); and page 6 of the EA states "Therefore, an additional objective of the new Shorebird Management Plan is to find a compatible management "balance" that achieves shorebird protection goals while accommodating recreational uses" (emphasis added).

Alternative B, the proposed action and NPS preferred alternative, proposes some reduction in shorebird protection at specific areas that already experience high visitation in order to allow consistent use, meaning a visitor that comes to the national seashore to spend time at one of the high-visitation areas (particularly the life-guarded beaches) during the shorebird season could reasonably expect that the area would be open. This is balanced with additional restrictions in other areas when shorebirds are present, plus the addition of selective predator removals to increase shorebird productivity.

All of these proposed management actions have been developed in consultation with the US Fish and Wildlife Service. We believe that the balance between use and protection under alternative B, the proposed action and NPS preferred alternative, is reasonable.

SE2000 - SOCIOECONOMICS: METHODOLOGY AND ASSUMPTIONS

CONCERN STATEMENT

(Concern ID: 57572) Commenters question the adequacy of the analysis of impacts on the local economy and communities.

RESPONSE

This analysis describes how existing conditions would change if the NPS implements the alternatives assessed in this EA. Under alternative A, there would be no changes to current policy and thus no effects attributable to NPS action under this proposal on socioeconomics. Effects under alternative B would not be substantially different than under alternative A, because beaches and parking lots would remain open. Under alternatives B and C, additional benefits may occur from a decrease in the length of the shorebird breeding and nesting protection season. It is also acknowledged that the greatest adverse effects on socioeconomics would occur under alternative D and changes to visitor spending would have a noticeable adverse effect to the local economy. Changes in recreational restrictions and area closures and flexible management are all proposed to provide more consistent recreational use and access. We will continue to work toward making certain areas of the national seashore accessible for visitors while continuing our responsibility to protect the shorebirds.

VE4000 – VISITOR EXPERIENCE: IMPACT OF PROPOSAL AND ALTERNATIVES

CONCERN STATEMENT

(Concern ID: 57574) Commenters assert that the proposed restrictions on recreational opportunities and access will have a large adverse impact on visitors.

RESPONSE

Per the objectives of the shorebird management plan, the national seashore strives to find a compatible management "balance" that achieves shorebird protection goals while accommodating recreational uses. The 1998 General Management Plan states: "The diversity of activities and unique uses that have historically occurred within the national seashore will continue. For example, individuals will still be able to find a retreat in a secluded natural environment, walk along the beach, or join in more social activities. There will continue to be private residential properties, and individuals will still be able to hunt and drive ORVs in designated areas. National Park Service management efforts within the national seashore will continue to focus on protecting natural and cultural resources, carefully managing sensitive resources, providing facilities and services for the public, and offering interpretive and educational programs."

The impact analysis for alternative B, the proposed action and NPS preferred alternative, presented in the EA shows adverse impacts on visitor use and experience caused by the increased restrictions, closures, and activity bans in some areas during certain times of the year but does not indicate that these adverse impacts would be significant. The majority of visitors would not see a noticeable change and for those whose specific activity is affected, it does not mean that the activity is completely banned; it means that visitors may have to change how they engage in their favorite activity (e.g., go to another location on Cape Cod outside the national seashore where the activity is not restricted, visit the national seashore at a different time of year when there are few or no restrictions in place, or engage in their activity to the extent possible within the limits imposed by the management actions). For example, alternative B would prohibit kiteboarding from March 15 through October 15 with exceptions of 1 3/4 miles of beach between the north end of the lifeguarded section of Coast Guard Beach, and a point north of the lifeguarded section of Nauset Light Beach will be open to kite surfing (Eastham) outside the seashore at Wellfleet (same as alternative A). Kiteboarding would also continue to be allowed outside the seashore off Harding's Beach, a major launch site, and other Nantucket Sound beaches. Visitors that enjoy bringing their leashed pets into the national seashore would encounter extended closure prior to egg laying in areas closed to pets during the shorebird nesting and migratory season but would still be able to walk their leashed pets in other areas of the national seashore where there are no shorebird protection concerns.

Life-guarded beaches represent the highest use areas within the national seashore. For example, during the peak months in 2014 (June–August), approximately 67% of visitors used the six life-guarded beaches (NPS 2014).

Visitors that come to use the life-guarded beaches would see either no change or would see benefits because the beaches and associated parking lots would be open on a reliable schedule. Further, while we cannot guarantee this would happen, we think there is a reasonable expectation that increased protection early in the nesting season would help increase the success of first nesting attempts that would then allow beach restrictions to be lifted earlier in the season, making additional beach areas available to visitors.

The national seashore will continue to work toward making certain areas of the national seashore accessible for visitors while continuing the responsibility to protect nesting and migrating shorebirds.

The following reference will be added to the revised EA:

NPS. 2014. Cape Cod National Seashore monthly public use report for June, July, and August 2014.

CONCERN STATEMENT

(Concern ID: 57576) Commenters state that the assumptions and perceived impacts of recreational activities on shorebirds and other visitors, including failure to comply with regulations, noise from aerial activities, bird-watchers, pedestrians, and ORV use, are biased and misrepresented.

RESPONSE

The National Park Service acknowledges that each user group will perceive the effects of their activities differently than others. Some visitors come to experience solitude, while others seek more active sports. The analysis attempts to balance those perspectives when necessary and use scientific data where possible. We believe that our analysis of the disturbance to shorebirds and on other visitors caused by human activities and presence is reasonable. It is based on observation, experience, training, previous studies, and talking with other resource managers. As indicated by the USFWS letter, page 119: "Disturbance by humans and pets often reduces the suitability of habitat and causes direct and indirect mortality of eggs and chicks." Recreational use of piping plover beaches includes both pedestrian and vehicular activities. Appendix D also provides additional information on how visitor and recreational use affects shorebirds.

ATTACHMENT B ENVIRONMENTAL ASSESSMENT (REVISED SEPTEMBER 2018)



Shorebird Management Plan Environmental Assessment

Revised

September 2018





US Department of the Interior National Park Service Shorebird Management Plan / Environmental Assessment Cape Cod National Seashore, Massachusetts

Executive Summary

The National Park Service (NPS) proposes to develop an integrated, comprehensive, and adaptive approach to conservation and management of special status shorebirds within Cape Cod National Seashore (national seashore), while providing for recreational uses to the extent possible. The recent Standard Operating Plan (1994, updated in 2012) for the management of threatened and endangered shorebird species at the national seashore needs to be updated. This plan has guided national seashore efforts in protecting and managing shorebirds based on the best available information at the time it was prepared. However, it is no longer adequate because conditions have changed and current biological information provides a better understanding of the federal and state listed (threatened) piping plover (*Charadrius melodus*), the federal and state listed (endangered) roseate tern (*Sterna dougallii dougallii*), and the federal listed (threatened) red knot (*Calidris canutus rufa*), and other special status shorebirds.

This environmental assessment evaluates four alternatives to protect special status shorebirds and their habitats for breeding, feeding, and sheltering at the national seashore, including the no-action alternative (alternative A) and three action alternatives (alternatives B, C, and D). Alternative A (no action) would continue to implement the existing suite of practices for special status shorebirds at the national seashore as conducted in 2018. Alternative B (preferred alternative) would implement a comprehensive plan, accommodating most recreational uses with some restrictions that would include nonlethal and selective lethal management of avian and mammal predators through an integrated predator selective removal program, greater protection for staging and migratory shorebirds, and flexible management of piping plovers in areas of high use recreation. Alternative C offers similar protection and management of special status shorebirds and similar management of recreational uses as alternative A, but would also include selective lethal predator management of avian and mammal predators through an integrated predator selective removal program and a total ban on kiteboarding/kitesurfing throughout the national seashore. Alternative D would provide similar protection and management of special status shorebirds and similar management of recreational uses as alternative B, but with no lethal predator management.

This environmental assessment describes the environment and resources that would be affected by the alternatives and the environmental consequences of implementing these alternatives. The National Park Service identified alternative B, "Increased Protection and Flexible Management," as the NPS preferred alternative because it would result in the most benefits to shorebirds by providing an environment for reversing current productivity declines while maintaining consistent and predictable access at specific high visitor use areas even with some additional recreational use restrictions related to shorebird protection.

For further information contact:

Chief, Natural Resource Management and Science, Cape Cod National Seashore, 508.957.0737

<u>Note to reviewers and respondents</u>: The environmental assessment was released for public review in November 2015. Comments received are summarized in the comment analysis report. This version of the environmental assessment has been revised to incorporate clarifications from public comments.

Superintendent, Cape Cod National Seashore Headquarters; 99 Marconi Site Road; Wellfleet, MA 02667

National Park Service • US Department of the Interior

EXECUTIVE SUMMARY

CONTENTS

EXECUTIVE SUMMARY i **CHAPTER 1: PURPOSE AND NEED** Introduction 3 Background Purpose of and Need for Action Objectives in Taking Action 5 Purpose of Cape Cod National Seashore Legal and Policy Framework Species Recovery Plans, Guidelines, and Other Conservation Plans 10 Existing Cape Cod National Seashore Management Plans Scoping **Impact Topics** 13 **CHAPTER 2: ALTERNATIVES** Introduction 17 **Development of Alternatives** 17 Actions Common to All Alternatives 17 Alternative A: No Action 23 Symbolic Fencing and Buffers 23 Parking Lots 27 Flexible Management 28 Use Restrictions 28 Management of Predator Impacts 31 Alternative B: Increased Protection and Flexible Management Plus Additional Management of Predator Impacts (NPS Preferred Alternative) Symbolic Fencing and Buffers Flexible Management 36 Use Restrictions Management of Predator Impacts 39 Alternative C: Current Management Actions Plus Additional Management of Predator Impacts 43 Symbolic Fencing and Buffers Symbolic Fencing in the ORV Corridor 43 Symbolic Fencing of All Other Beaches 43 Flexible Management Use Restriction

44

43

Motorized and Nonmotorized Boat Landing

Pets

43

Aerial Recreation Activities

Management of Predator Impacts Alternative D: Maximum Shorebird Habitat Protection Symbolic Fencing and Buffers Flexible Management Use Restrictions Management of Predator Impacts Alternatives or Actions Considered But Dismissed CHAPTER 3: AFFECTED ENVIRONMENT AND ENVIRONMENTAL CONSEQUENCES 49 Introduction 51 General Methods for Analyzing Impacts 51 Affected Environment and Impact Analysis Shorebirds' Affected Environment Influence of Climate Change on Shorebirds 61 Influence of Predation on Shorebirds Shorebirds Impact Analysis Methodology Impacts of Alternative A: No Action 65 Alternative B: Increased Protection and Flexible Management Plus Additional Management of Predator Impacts (NPS Preferred Alternative) Impacts of Alternative C: Current Management Actions Plus Additional Management of **Predator Impacts** Impacts of Alternative D: Maximum Shorebird Habitat Protection Predator Species Affected Environment Predator Species Impacts Assessment Impacts of Alternative A: No Action 75 Impacts of Alternative B: Increased Protection and Flexible Management Plus Additional Management of Predator Impacts (NPS Preferred Alternative) Impacts of Alternative C: Current Management Actions Plus Additional Management of Predator Impacts Impacts of Alternative D: Maximum Shorebird Protection without Additional Management of Predator Impacts 77 Public Use and Visitor Experience Affected Environment 79 Visitor Access and Facilities Recreation Opportunities 81 Visitor Use and Experience Impacts Assessment 88 Impacts of Alternative A: No Action Impacts of Alternative B: Increased Protection and Flexible Management Plus Additional Management of Predator Impacts (NPS Preferred Alternative) Impacts of Alternative C: Current Management Actions Plus Additional Management of Predators Impacts of Alternative D: Maximum Shorebird Protection without Additional Management of Predators 92 Socioeconomics Affected Environment

Tours/Concessions/Permits 96

Impacts of Alternative A: No Action 99

Impacts of Alternative B: Increased Protection and Flexible Management Plus Additional Management of Predator Impacts (NPS Preferred Alternative 99

Impacts of Alternative C: Current Management Actions Plus Additional Management of Predator Impacts 100

Impacts of Alternative D: Maximum Shorebird Protection without Additional Management of Predator Impacts 101

CHAPTER 4: CONSULTATION AND COORDINATION 103

Scoping 105

Internal Scoping 105
External Scoping 105
Agency Consultation 105

CHAPTER 5: APPENDIXES, REFERENCES, GLOSSARY, AND PREPARERS 107

Appendix A: USFWS Correspondence 109

Appendix B: Other Relevant Correspondence 137

Appendix C: Special Status Species Background and Threats 145

Appendix D: Predator Management Review 179

Appendix E: Predator Species Background 189

Appendix F: Maps of Hatches Harbor Showing Pet Restriction and Signage and Buoy Locations for Staging/Migrating Shorebirds for Alternatives A, B, and C, and Examples of Upper and Lower Beach Closures 207

Appendix G: Summary of Alternatives 213

References 246

Glossary and Acronyms 275

List of Preparers and Contributors 283

Tables

- Table 1. Alternatives Considered But Dismissed from Further Review 47
- Table 2. Regional and National Piping Plover Abundance and Distribution from 1998 to 2015 55
- Table 3. National Seashore Visitation Figures (monthly number of visits) 2008–2014 79
- Table 4. Parking Lot Capacity Near Six Designated Swim Beaches 81
- Table 5. Visitation Figures at Life-Guarded Beaches, 2008–2014 82
- Table 6. US Census Data for Barnstable County, MA 2000–2010 94

Figures

- Figure 1. Overview of Cape Cod National Seashore 4
- Figure 2. Circular Predator Exclosure Design Used at Cape Cod National Seashore 33
- Figure 3. Canopy Predator Exclosure Design Used at Cape Cod National Seashore 33
- Figure 4. Roseate tern staging sites in southeastern coastal Massachusetts, including Cape Cod National Seashore. Sites included 1,000 or greater mixed terns present with a large percentage of roseate terns on a regular basis during the post breeding period 59
- Figure 5. Areas Vulnerable to Climate Change Impacts in or Near Cape Cod National Seashore 62
- Figure 6. ORV Routes and Seasonal Restrictions on Cape Cod National Seashore 85
- Figure 7a. ORV Corridor Open and Available Miles During the 2013 Nesting Season and Fall Migration 86
- Figure 7b. ORV Corridor Open and Available Miles During the 2014 Nesting Season and Fall Migration 86
- Figure 8. Number of Employed Persons, By Month, 2014 95
- Figure 9. ORV Permit Sales History 2004–2014 98

Chapter 1: Purpose and Need

CHAPTER 1: PURPOSE AND NEED

INTRODUCTION

The National Park Service (NPS) proposes to develop and adopt a new Shorebird Management Plan for Cape Cod National Seashore (national seashore) to replace a 2012 Standard Operating Plan that the seashore currently uses to manage and protect special status shorebirds and shorebird habitat within the national seashore.

The National Park Service has prepared this environmental assessment (EA) to assist in the decision-making process for developing and adopting a new Shorebird Management Plan for the national seashore. This environmental assessment evaluates four alternative strategies for shorebird management and discloses the likely environmental consequences of implementing the alternatives. This environmental assessment has been prepared in accordance with the National Environmental Policy Act of 1969 (NEPA) (42 *United States Code* [USC] 4321–4370), and its implementing regulations (40 *Code of Federal Regulations* [CFR] Parts 1500–1508), and with NPS Director's Order 12: *Conservation Planning, Environmental Impact Analysis, and Decision-making* (2011), and accompanying NPS NEPA Handbook (2015).

BACKGROUND

The national seashore manages approximately 44,600 acres of uplands, wetlands, and tidal lands on Outer Cape Cod, Massachusetts (figure 1), including seaward to 0.25 mile offshore. The great Outer Beach is one of the last relatively undeveloped beachfronts in Massachusetts, is one of the largest expanses of contiguous beach on the east coast of the United States and provides important habitat for a wide range of wildlife including shorebirds.

The national seashore contains approximately 43 miles of beach, much of which is prime breeding, feeding, and sheltering habitat for beach-nesting and migrating shorebirds. Presently, approximately 33% of the Atlantic Coast population of piping plovers (*Charadrius melodus*) (591 pairs in 2010) nest in Massachusetts (USFWS 2011a) and the national seashore accounts for approximately 14% of the number of piping plover pairs in the state. The piping plover is a federally listed threatened species and is protected under the Endangered Species Act of 1973, as amended (ESA) (16 USC 1531 et seq.). The piping plover is also a state listed threatened species and is protected under the Massachusetts Endangered Species Act (MESA) (MGL c. 131A and its implementing regulations (321 CMR 10.00)).

The Northwest Atlantic roseate tern (*Sterna dougallii dougallii*) is both federally listed and state listed as endangered. The roseate tern population has experienced a 25% population decline since 2000, with fewer than 3,100 adult breeding pairs remaining (USFWS 2010). The national seashore provides some of the most important staging areas for roseate terns. A staging area is habitat used prior to or during bird migration for resting, feeding, and/or congregating. Staging areas on Cape Cod (Hadden 2001; Trull et al. 1999) and within the national seashore support approximately 75% to 85% of the Northwest Atlantic breeding population of roseate terns.



FIGURE 1. OVERVIEW OF CAPE COD NATIONAL SEASHORE

The red knot (*Calidris canutus rufa*) is federally listed as threatened. The North Atlantic region is important for red knots during both spring and fall migrations. The national seashore provides important staging and foraging habitat for red knots, especially during the southbound migration from July through September. From 2000 through 2014, flocks of up to 360 red knots were recorded at the national seashore. In addition, from 2008 through 2010, flocks of 350 to 1,000 red knots were recorded on Cape Cod, both at the national seashore and on adjacent lands including North and South Beach and sections of Pleasant Bay (unpublished field observations, USFWS, Eastern Massachusetts National Wildlife Refuge (NWR) Complex, MA).

In addition to the threatened and endangered piping plover, roseate tern, and red knot, the national seashore also provides habitat for many other nesting and migrating shorebirds, including other special status species.

PURPOSE OF AND NEED FOR ACTION

The purpose of the proposed action is to implement a comprehensive shorebird management plan to protect threatened and endangered and other special status shorebirds and their habitats for breeding, feeding, and sheltering at the national seashore. More specifically, the purpose of the proposed action is to achieve and maintain population recovery objectives (e.g., five-year weighted average productivity for piping plover, defined by the US Fish and Wildlife Service (USFWS) for federally listed, beach-nesting species); and to provide a suitable environment so that migrating species can rest and feed, relatively undisturbed, during migration while supporting recreational use to the extent consistent with achieving those goals.

Action is needed because changing conditions and new available information are not adequately addressed in current national seashore operations, and species recovery objectives are not being achieved. Since 2000, the "five-year weighted average" piping plover productivity in the national seashore has met the recovery goal in only 4 of 15 years and once in the past eight years (2009–2017) resulting in a statistically significant, negative trend. A primary driver for this negative trend is an excessively high level of predation. The high level of predation is the result, in part, of human-caused factors such as bird feeders, garbage left on beaches, and animal road kills, which artificially increase predator populations because of the easily available and abundant food sources that subsidize predator populations. Once predators are attracted into an area by artificial food sources, they will also continue to prey on natural food sources such as shorebird eggs and chicks.

Beach conditions and shorebird habitat at the national seashore have changed and continue to change seasonally and sometimes daily. New biological information and understanding concerning special status shorebird species have become available and new approaches to managing predator impacts have been developed and applied by various agencies. There have also been a number of management guidelines and policies developed that are meaningful to current shorebird management at the national seashore.

Current conditions and information need to be incorporated into an integrated, comprehensive, and adaptive management plan to conserve these special status shorebird species and to meet species recovery and other program objectives.

OBJECTIVES IN TAKING ACTION

Objectives are the goals that must be accomplished by taking action in order for the action to be considered a success. Objectives for this shorebird management plan must be grounded in the

enabling legislation, purpose, and mission goals of the national seashore and must be compatible with the national seashore's General Management Plan (GMP) direction and guidance, NPS *Management Policies 2006*, and/or other NPS management guidance. All alternatives selected for detailed analysis must meet these objectives to a large degree and resolve the purpose of and need for action.

The new Shorebird Management Plan must meet the following objectives:

Support the USFWS recovery goals for piping plover productivity.

Provide an environment for increased productivity and contribute to state, regional, and national conservation goals for beach nesting, and staging and migrating shorebirds.

Provide clear guidance for operations.

Be adaptable to and sustainable in changing conditions over time.

The proposed shorebird management plan must also consider that the national seashore provides a variety of recreational activities for over four million visitors annually. Among the greatest attractions are the miles of ocean and bay beaches used for sunbathing, swimming, strolling, and sport fishing. Off-road vehicle (ORV) access is permitted along 8.5 miles of designated beach in Provincetown and Truro. While conservation of park resources remains predominant, the National Park Service is also mandated to provide for public enjoyment of the national seashore in a manner that leaves those resources unimpaired. Therefore, an additional objective of the new Shorebird Management Plan is to find a compatible management "balance" that achieves shorebird protection goals while accommodating recreational uses.

PURPOSE OF CAPE COD NATIONAL SEASHORE

The US Congress authorized Cape Cod National Seashore in 1961. According to the national seashore's General Management Plan, the authorization "was an attempt to conserve a fragile and precious resource that overlays six established communities so that residents and visitors alike may enjoy it for generations to come." The national seashore purpose is to:

preserve the nationally significant and special cultural and natural features, distinctive patterns of human activity, and ambience that characterize the Outer Cape, along with the associated scenic, cultural, historic, scientific, and recreational values, as well as

provide opportunities for current and future generations to experience, enjoy, and understand these features and values of both the natural environment and the cultural character of the Cape.

LEGAL AND POLICY FRAMEWORK

The following laws, regulations, and policies provide mandates and direction for NPS management of shorebirds.

The National Park Service Organic Act of 1916

The National Park Service Organic Act of 1916, as amended (54 USC 100101 et seq.) created the National Park Service with the mission to "... conserve the scenery and the natural and historic objects and the wild life therein and to provide for the enjoyment of the same in such manner and by such means as will leave them unimpaired for the enjoyment of future generations."

Redwood National Park Act of 1978, as Amended

All national park system units are to be managed and protected as parks, whether established as a recreation area, historic site, or any other designation. This act states that the National Park Service must conduct its actions in a manner that will ensure no "derogation of the values and purposes for which these various areas have been established, except as may have been or shall be directly and specifically provided by Congress."

NPS Management Policies 2006

NPS Management Policies 2006 (NPS 2006) sets the framework and provides the direction for actions of the National Park Service. Adherence to policies is mandatory unless allowed by enabling legislation, or waived or modified by the Secretary, Assistant Secretary, or the Director, or if a law directly and specifically directs an action contrary to NPS policy. Specific policies relevant to this management plan require NPS units to maintain plant and animal populations by preserving and monitoring natural abundances and diversity of species, preserving the processes that sustain them, restoring populations that have been reduced or extirpated by human activities, and minimizing human impacts on native species.

Section 4.4.1.1 *Plant and Animal Population Management Principles,* states that relative to migratory species, the National Park Service will adopt park resource preservation, development, and use

management strategies that are intended to maintain the natural population fluctuations and processes that influence the dynamics of individual plant and animal populations, groups of plant and animal populations, and migratory animal populations in parks.

Section 4.4.2 *Management of Native Plants and Animals*, states the National Park Service may intervene to manage individuals or populations of native species only when such intervention will not cause unacceptable impacts to the populations of the species or to other components and processes of the ecosystems that support them. Management can be employed to protect rare, threatened, or endangered species. Management may remove plant and animal individuals if it meets specific park objectives.

Section 4.4.2.1 NPS Actions That Remove Native Plants and Animals, states the National Park Service will seek to ensure that animal removals will not cause unacceptable impacts on native resources, natural processes, or other park resources. Whenever the National Park Service identifies a possible need for reducing the size of a plant or animal population, the National Park Service will use scientifically valid resource information obtained through consultation with technical experts, literature review, inventory, monitoring, or research to evaluate the identified need for population management.

Section 4.4.4.2 Removal of Exotic Species Already Present, states that all exotic plant and animal species that are not maintained to meet an identified park purpose will be managed—up to and including eradication—if, (1) control is prudent and feasible, and (2) the exotic species interferes with natural processes and the perpetuation of natural features, native species, or natural habitats.

Section 4.4.2.3 Management of Threatened or Endangered Plants and Animals, states that the National Park Service will manage state and locally listed species in a manner similar to its treatment of federally listed species to the greatest extent possible. The National Park Service will determine all management actions for the protection and perpetuation of federally, state, or locally listed species through the park management planning process, and will include consultation with lead federal and state agencies as appropriate. The National Park Service also cooperates with other agencies, states, and private entities to promote candidate species conservation agreements aimed at precluding the need to list species and conduct actions and allocate funding to address endangered, threatened, proposed, and candidate species. The National Park Service will control detrimental nonnative species as necessary to maintain threatened and endangered plants and animals and the habitat they depend on.

Section 8.2 *Visitor Use*, states the National Park Service will provide for enjoyment of the parks and encourage visitor activities provided those forms of enjoyment are suited and appropriate to the natural and cultural resources found in the parks. Enjoyment of park resources and values is part of the fundamental purpose of all parks.

Endangered Species Act of 1973, as amended

The purposes of the Endangered Species Act include providing "a means whereby the ecosystems upon which endangered species and threatened species depend may be conserved." The US Fish and Wildlife Service administers the Endangered Species Act as it relates to threatened and endangered shorebirds and the National Park Service implements the act within the national seashore in consultation with the US Fish and Wildlife Service. The effects of any agency action that may affect endangered, threatened, or proposed species must be evaluated in consultation with the US Fish and Wildlife Service (Section 7(a)(2) of the ESA). According to the Endangered Species Act, "all Federal departments and agencies shall seek to conserve endangered species and threatened species" and "JeJach Federal agency shall…insure that any action authorized, funded, or

carried out by such agency...is not likely to jeopardize the continued existence of any endangered species or threatened species or result in the destruction or adverse modification of habitat of such species which is determined by the Secretary, after consultation as appropriate with affected States, to be critical..." Implementing regulations that describe procedures for interagency cooperation to determine the effects of actions on endangered, threatened, or proposed species are contained in 50 CFR 402. Section 9 prohibits any taking of a listed species. The definition of "take" includes harass, harm, hunt, shoot, wound, kill, trap, capture, or collect, or attempt to engage in any such conduct. A notable component of this definition is the definition of harm. Harm in the definition of "take" means an act that actually kills or injures protected wildlife. Such actions may include significant habitat modification or degradation that actually kills or injures wildlife by significantly impacting essential behavioral patterns, including breeding, feeding, or sheltering. Harass can be defined as an intentional or negligent act or omission that creates the likelihood of injury to wildlife by annoying it to such an extent as to significantly impair normal behavioral patterns including breeding, feeding, or sheltering.

Migratory Bird Treaty Act

While the Endangered Species Act protects only species listed as endangered or threatened by the US Fish and Wildlife Service, the Migratory Bird Treaty Act, as amended (16 USC 703-712) (MBTA) protects all migratory birds and their nests from direct harm. The MBTA implements various treaties and conventions among the United States and Canada, Japan, Mexico, and the former Soviet Union for the protection of migratory birds. Under the MBTA, taking, killing, or possessing migratory birds is unlawful. The regulatory definition of "take," as defined by 50 CFR 10.12, means to pursue, hunt, shoot, wound, kill, trap, capture, or collect, or attempt hunt, shoot, wound, kill, trap, capture, or collect. Section 703(a) provides that "it shall be unlawful at any time, by any means or in any manner, to...take...any migratory bird, any part, nest, or egg of any such bird" that is protected under the migratory bird treaties to which the United States is a party. Unlike the Endangered Species Act, "take" under the MBTA does not include harm or harass in its definition. However, the MBTA does allow for the lethal take of some migratory bird species (e.g., crows) listed in 50 CFR 10.13 under depredation permits or depredation orders. "Take" can occur under the depredation order for blackbirds, cowbirds, grackles, crows, and magpies (50 CFR 21.43) established by the US Fish and Wildlife Service. Crows are also allowed to be lethally taken during migratory bird hunting seasons as established under guidelines developed by the US Fish and Wildlife Service and implemented by the Massachusetts Division of Fish and Wildlife (MADFW.)

Memorandum of Understandings between the National Park Service and US Fish and Wildlife Service

To meet Section 3 of Executive Order 13186, 66 Federal Register 3853, 2001 – "Responsibilities of Federal Agencies to Protect Migratory Birds," a 2008 memorandum of understanding between the National Park Service and the US Fish and Wildlife Service was developed to outline a collaborative and proactive approach to promote the conservation of migratory bird populations. The memorandum of understanding includes partnerships and comprehensive planning strategies and conservation measures for breeding, migrating, or wintering habitats. In addition, in April 2010, the National Park Service signed a memorandum of understanding with the US Fish and Wildlife Service to strengthen coordination for migratory bird conservation. The memorandum of understanding helps identify and implement strategies to complement and support existing efforts and facilitate new collaborative migratory bird conservation partnerships and comprehensive planning strategies for migratory birds under the MBTA.

Fish and Wildlife Coordination Act of 1956

The Fish and Wildlife Coordination Act (16 USC 661 et seq.) provides the basic authority for state and federal cooperation and coordination in the area of fish and wildlife conservation. State and federal agencies have implemented cooperative agreements for a variety of fish and wildlife programs on federal lands. Appropriate topics for such cooperative agreements include, but are not limited to: animal damage management, endangered and threatened species, management activities involving fish and wildlife, and disposition of fish and wildlife taken in conjunction with the activities listed in this paragraph.

Superintendent's Compendium

The Superintendent's Compendium provides a concise written document with all of the special designations, closures, public use limits, and permit requirements imposed under the discretionary authority of the national seashore superintendent (54 CFR Parts 1–7 for Cape Cod National Seashore). The Superintendent's Compendium provides park-specific regulations in addition to 36 *Code of Federal Regulations*. It is the mechanism that has been used, and will continue to be used, to inform the public of the protective measures for shorebirds including restrictions on aerial recreational activities, vehicle use, pets, pedestrian access, horseback riding, and ORV corridor access. These restrictions and closures can change from year to year.

SPECIES RECOVERY PLANS, GUIDELINES, AND OTHER CONSERVATION PLANS

The national seashore also consulted the plans and resources below during refinement of management objectives and strategies:

Piping Plover Recovery Plan and Five-Year Review

The Atlantic Coast Piping Plover Recovery Plan was published in 1988 and later revised in 1996 (USFWS 1996). A five-year review was completed in 2009 (USFWS 2009a). The primary objective of the revised recovery program is to remove the piping plover population from the USFWS List of Endangered and Threatened Wildlife and Plants by: (1) achieving well-distributed increases in numbers and productivity of breeding pairs, and (2) providing for long-term protection of breeding and wintering plovers and their habitat. The recovery plan delineates four recovery units within the population: Atlantic Canada, New England, New York-New Jersey, and southern (Delaware, Maryland, Virginia, and North Carolina). Recovery criteria established within the recovery plan defined population and productivity goals for each recovery unit, as well as for the population as a whole. The recovery plan states:

A premise of this plan is that the overall security of the Atlantic Coast piping plover population is profoundly dependent upon attainment and maintenance of the minimum population levels for the four recovery units. Any appreciable reduction in the likelihood of survival of a recovery unit will also reduce the probability of persistence of the entire population (USFWS 1996).

The national seashore falls within the New England Recovery Unit, which has a population goal of 625 breeding pairs (maintained for five years) and a five-year average productivity goal of 1.50 chicks fledged per pair (USFWS 1996, 2009a). The *U.S. Shorebird Conservation – North Atlantic*

Regional Shorebird Plan endorses these goals (Brown et al. 2001; Clark et al. 2000). To maintain a stationary population within the New England Recovery Unit, an estimated productivity of 1.21 chicks fledged per pair is needed, based on regression analysis (Hecht and Melvin 2009). This value is similar to 1.24 chicks fledged per pair that was estimated through population modeling from the Massachusetts banding studies in the 1980s (Melvin and Gibbs 1996 as cited in USFWS 2009a). The five-year review supports effective integrated predator management and the development of agreements to ensure long-term protection and management that will maintain population targets and productivity (USFWS 2009a).

The 1996 Revised Recovery Plan provides guidance to beach managers and property owners to avoid potential violations of Section 9 of the Endangered Species Act and its implementing regulations (50 CFR 17) that could occur as the result of recreational activities on beaches used by breeding piping plovers along the Atlantic Coast. The 1996 Revised Recovery Plan provides management options that will prevent direct mortality, harm, or harassment of piping plovers and their eggs due to recreational activities. The National Park Service generally follows the 1996 Revised Recovery Plan for various elements of piping plover management such as protective fencing, vehicle management, pets on the beach, and other recreational activities to protect piping plovers and their eggs from harm or disturbance.

Roseate Tern Recovery Plan and Five-Year Review (Northwest Atlantic Population)

The Roseate Tern Recovery Plan was published in 1989 and later revised in 1998 (USFWS 1998). A five-year review was completed in 2010 (USFWS 2010). The primary objective of the recovery program for the roseate tern is to promote an increase in breeding populations, distribution, and productivity so that this species can be reclassified as threatened and eventually delisted. The updated recovery plan actions include: (1) increasing roseate tern survival and productivity by overseeing breeding roseate terns and their habitat, (2) developing a monitoring plan for wintering and migration areas, (3) obtaining unprotected sites through acquisition and easements, (4) developing outreach materials and implementing education programs, (5) conducting scientific investigations that will help facilitate recovery efforts, and (6) annually reviewing recovery progress and revising recovery efforts as necessary. The five-year review identified a lack of available information about distribution, movements, or ecology during the staging or migration period. It recommends that a better understanding of the habitats used by roseate terns during the postbreeding staging period should be developed and that the factors limiting the use of preferred sites should be addressed. Further it recommends that any ongoing conservation activities should continue. The Roseate Tern Recovery Team working group is currently evaluating how and where losses are suppressing the roseate tern population, as well as available and needed information for fall/winter migration and analysis of banding return data (S. von Oettingen, USFWS, pers. comm. 2015).

EXISTING CAPE COD NATIONAL SEASHORE MANAGEMENT PLANS

The 1998 Negotiated Regulations (1998 Neg Regs) for Off-Road Vehicle Use at Cape Cod National Seashore (NPS 1997a) (36 CFR, Part 7 – Special Regulations, Areas of the National Park System, Section 7.67 – Cape Cod National Seashore) amended the national seashore 1985 ORV Plan (NPS 1985). The piping plover was listed as threatened under the Endangered Species Act the year after the 1985 ORV Plan went into effect. Because of a lack of flexibility in the 1985 ORV Plan, there was an inability to adapt it to changing natural resource concerns. The piping plovers had dramatically increased their annual nesting activity within the existing ORV corridor. The 1998 Neg Regs revised the existing regulation of ORV use at the national seashore as an attempt to

manage ORV access on the outer beach in a way that accommodates use by ORV enthusiasts and those choosing other forms of beach use, while minimizing impacts to natural and cultural resources and providing a degree of flexibility for managing the beach.

The **2007 Options for Managing ORV Access Plan** (NPS 2007a and NPS 2007b). The 2007 Options for Managing ORV Access Plan addressed modifications of the 1998 Neg Regs guiding management of ORV access to the beaches of the national seashore. The plan adjusts the dates, times, and locations that ORVs are allowed to access the beach. The plan also stipulates that management would not invoke the option to modify ORV access unless there was a near or total closure of access to the existing ORV corridor as currently managed. The plan provides up to 0.5 mile of ORV corridor to avoid near total closure of ORV access to the beach.

The **1998 Cape Cod National Seashore General Management Plan** (NPS 1998b) reflects a systematic approach to park management whereby recreational use and development are balanced with the need to ensure long-term preservation of natural resources, processes, and values. The 1998 General Management Plan states the National Park Service commitment to ensuring that national seashore management is:

... consistent with the protection of rare, threatened, or endangered species listed by or proposed for listing by the state or Federal government. In accordance with the ESA of 1973 and NPS policies, the NPS will work with the USFWS, the Massachusetts Natural Heritage Program, towns, and groups such as the Native Plant Conservation Program to protect and manage such species. Where information is available, work will be undertaken to restore native species lost because of human intervention. State authorities will be regularly contacted to update inventory lists and to consult on all activities that may affect state-listed species...As needed, special management plans will be prepared for listed and proposed species. These plans will include assessments of existing and proposed management actions as they might affect a species. Species listed by the state and Federal government will be protected at a similar level throughout the seashore, regardless of management zones. To protect or manage listed threatened or endangered species, human access will be maintained to the extent possible for an area and will be consistent with the management needs of that species.

SCOPING

Scoping is an early and open process to determine the breadth of environmental issues and alternatives to be addressed in the environmental assessment. Scoping is used to identify which issues need to be analyzed in detail and which can be eliminated from in-depth analysis. Scoping is conducted both internally, with appropriate NPS staff and agencies with jurisdiction by law or special expertise, such as the US Fish and Wildlife Service and Massachusetts State Historic Preservation Office (SHPO; and externally with interested and affected organizations and the public.

Public scoping was conducted from May 26 to August 5, 2011, and resulted in a broad range of ideas and alternatives for the management of shorebirds (see chapter 5). Issues related to the management of shorebirds at the national seashore identified through the scoping process included enhancing protection, reducing habitat loss, improving habitat, establishment of specific nesting and nonnesting areas, recognizing the importance of breeding stages and life cycles, and whether or not shorebird protection takes precedence over visitor use. Comments indicated both support of and opposition to the use of lethal strategies to control predators that target nesting and fledging shorebirds. Exhaustion of all nonlethal methods to control predators prior to the use of lethal methods was suggested. Concerns were also raised for the disturbance caused by kites and

kiteboarding, recreational beach walkers, dogs, fishermen, and other users of beach and dune habitats. Comments received supported more, less, or no ORV/self-contained vehicles ([SCV]; a motor home or truck with an attached camper shell, with permanently mounted separate holding tanks for black and gray water storage), beach access, and use. A few commenters expressed concern that beach closures for protecting shorebirds would have an economic impact to the local economy. Since the 2015 the public has been kept informed of the status of the shorebird management plan through advisory commission briefs, community engagement and congressional briefings.

IMPACT TOPICS

Impact Topics Retained for Detailed Analysis

Based on the issues raised during scoping, the following impact topics were retained for detailed analysis:

Shorebirds (Special Status Species)
Predator Species
Visitor Experience and Recreation Opportunities
Socioeconomics

Impact Topics Dismissed from Detailed Analysis

The following impact topics were initially considered but were subsequently dismissed from analysis. In each case, it was determined that the impact topic did not warrant detailed analysis for the reason(s) outlined.

Floodplains and Wetlands. The action alternatives evaluated in this environmental assessment that protect ocean and bayside threatened, endangered, and species of concern habitat and populations, are dependent on the habitat being within areas of the 100-year flood; however, none of the alternatives would add any structures to the floodplain that would result in a change in the ability of the floodplain to convey water; neither would any of the alternatives elevate the areas above the floodplain or reduce the capacity and function of the floodplain. Therefore, the impact topic of floodplains was dismissed from further analysis.

Cultural Resources. The National Park Service categorizes cultural resources as archeological resources; museum collections; submerged cultural resources; ethnographic resources; cultural landscapes; and historic buildings, structures, and districts. None of the alternatives include actions that would have an effect on known archeological resources in the project area. None of the alternatives include activities in off-shore waters that would affect submerged cultural resources. None of the alternatives include actions that would change or remove cultural landscape features or intrude on the landscape setting nor do the alternatives include actions that would change or remove any building or structure, or district features or intrude on the historic setting. No museum collections would be affected under any of the alternatives and there are no known ethnographic sites in the project area. For these reasons, cultural resources were dismissed from further analysis.

Indian Trust Resources and Sacred Sites. Secretarial Order 3175 requires that any anticipated impacts on Indian Trust resources from a proposed project or action by the US Department of the Interior (USDI) agencies be explicitly addressed in environmental documents. There are no known Indian Trust resources in the project area and the remaining land and water comprising the national

seashore. Therefore, the impact topic of Indian Trust resources and sacred sites were dismissed from further analysis.

Environmental Justice. Executive Order 12898, "General Actions to Address Environmental Justice in Minority Populations and Low-Income Populations" requires all federal agencies to incorporate environmental justice into their missions by identifying and addressing the disproportionately high and/or adverse human health or environmental effects of their programs and policies on minorities and low-income populations and communities. The impact topic of environmental justice was dismissed from further analysis for the following reasons:

The national seashore staff and planning team solicited public participation as part of the planning process and gave equal consideration to all input from persons regardless of age, race, income status, or other socioeconomic or demographic factors.

Implementation of the proposed action would not result in any identifiable adverse human health effects. Therefore, there would be no direct or indirect adverse impacts on any minority or low-income population.

The impacts associated with implementation of the proposed action would not disproportionately affect any minority or low-income population or community.

Implementation of the proposed action would not result in any identified effects that would be specific to any minority or low-income community.

Chapter 2: Alternatives

CHAPTER 2: ALTERNATIVES

INTRODUCTION

This section describes the four alternatives (three action alternatives and the no-action alternative) that were considered reasonable and feasible to meet the NPS-defined purpose and need and objectives (see chapter 1). Only those alternatives determined to have potential for meeting the objectives were included for full evaluation in this environmental assessment. Other alternatives and actions that were eliminated from detailed analysis are described in table 1, including the reasons they were eliminated. A summary table of the key features of each alternative can be found in appendix G in this document.

DEVELOPMENT OF ALTERNATIVES

The alternatives described in this chapter were developed through a multiyear process that included opportunities for both agency and public input. At the start of this planning process, the National Park Service solicited input from the public, towns, park staff, government agencies, tribal officials, and other organizations for input on key issues and concerns for shorebird management at the national seashore.

An interdisciplinary planning team of national seashore staff reviewed and considered comments received during the 2011 scoping period. From these comments, professional judgment, and understanding of applicable laws, and through new information, lessons learned, and regional office guidance, the interdisciplinary planning team, in consultation with the US Fish and Wildlife Service, identified the key concepts and management approaches that would be necessary in the alternatives to meet objectives defined in the purpose and need. Using varied information, studies, reports and input, the interdisciplinary planning team identified key aspects of shorebird management that needed to be addressed in the management plan, including fencing and buffer zones, flexible management, other protection measures and use restrictions, and selective predator management.

The interdisciplinary planning team then developed four alternative approaches for managing shorebirds to achieve the desired outcomes stated in the purpose and objectives, and allowing for public access to the extent possible. The main differences between these alternatives lie in predator management and use/area-access restrictions.

ACTIONS COMMON TO ALL ALTERNATIVES

There are some actions, current practices, and policies for managing shorebirds or other related resources within the national seashore that would continue to be implemented regardless of which alternative is selected. These actions, practices, and policies include:

1996 U.S. Fish and Wildlife Service Piping Plover (Charadrius melodus), Atlantic Coast Population, Revised Recovery Plan (USFWS 1996a), Appendices F and G (Guidelines for the Use of Predator Exclosures to Protect Piping Plover Nests and Guidelines for Managing Recreational Activities in Piping Plover Breeding Habitat on the U.S. Atlantic Coast to Avoid Take under Section 9 of the Endangered Species Act, respectively)— National seashore shorebird management operations would follow these guidelines.

Shorebird Management Along the Pole Line Road (re: Vehicle Access to Race Point Lighthouse)— Vehicle access would be permitted in accordance with the 2007 Race Point

Lighthouse Essential Vehicle Management Plan developed by the US Coast Guard (USCG) and the American Lighthouse Foundation (ALF). Under this plan, shorebird management would be adapted to allow for limited vehicle access to the Race Point Lighthouse during the piping plover nesting season; although, there are times when the national seashore would close the Pole Line Road to all ORV use due to, for example, flooding or shorebird activity.

Nest Searching and Monitoring— During the piping plover nest location phase (mid-April), the national seashore shorebird staff would search the beach regularly for adult plovers, nests, and plover tracks in the sand. Increased vigilance would be given to those areas that are not symbolically fenced to ensure nesting activity is identified and protected by fencing, when necessary. Symbolic fencing involves placing 5- or 6-foot (1.5 or 2-meter) wooden posts approximately 40–50 feet (12–15 meters) apart, connected by a line of cotton twine to delineate habitat. "Area Closed" signs are affixed to every second or third post. To provide accurate predictions of hatching dates, most beaches would be monitored daily to find nests before clutch completion. All incomplete piping plover nests would be checked on most days until clutch (egg-laying) completion. When complete, nearly all other piping plover nests throughout the national seashore would be monitored daily and no less than every other day. Nest locations would be documented by using a geographic positioning system (GPS) receiver to record the x/y coordinates, field observations, and other pertinent information to incorporate into the national seashore geographic information system (GIS) and shorebird management databases.

Following clutch completion, shorebird staff would monitor exclosed nests (nests that have been enclosed within wire mesh "cages" to protect adults, eggs, and newly hatched chicks from predators, see figures 2 and 3 under no-action alternative) every few days to check for predation/adult plover mortality and ensure that the openings at the base of the exclosure are exposed. On alternate days, these nests would be checked from a distance. Unexclosed nests would be monitored from a distance and approached less frequently to reduce any human scent or visual clue that might attract predators.

To ensure that chicks are found immediately after hatching, nests along the ORV corridor would be checked twice daily starting 25 days after nest completion. Nests outside the ORV corridor are usually checked daily starting 25 days after nest completion. Incubation periods average 27-28 days (range 25-39 days). To determine the fate of unhatched eggs greater than 39 days old consultation with US FWS is advised.

As standard monitoring procedure, shorebird staff visually estimates the colony size of terns from outside the symbolic fencing several times per week. Shorebird staff may walk inside the tern colony one to two times per week to count nests and/or chicks. To predict hatching dates of tern nests in the ORV corridor, terns would be monitored more frequently to find nests before clutch completion. Colony/nest locations would be documented by using GPS receivers and incorporated into the national seashore GIS and shorebird management databases. The main defense of least, common, and arctic terns is to "dive-bomb" and defecate on perceived threats (e.g., humans, pets, predators, etc.) that approach the colony, making it relatively easy to identify active tern nesting sites.

Shorebird staff also searches the beach for American oystercatcher (*Haematopus palliatus*) nests and tracks in the sand. Areas of the national seashore with oystercatcher nests are monitored most days. These nest locations would also be documented by using GPS receivers and incorporated into the national seashore GIS and shorebird management databases.

Brood Monitoring— All piping plover chicks would be monitored daily on most beaches, noting their movements, location, and number in each brood. Broods near open ORV corridor sections would often be monitored twice a day, in the mornings and evenings, to ensure that there is an adequate protective buffer between the flightless chicks and ORVs.

Least, common, and arctic terns outside the ORV corridor would be monitored several times/week noting general number of chicks and locations. Tern chicks in the ORV corridor would be monitored daily, noting their movements, location, and number in each brood.

American oystercatcher chicks would be monitored daily, noting their movements, location, and number in each brood. If a brood nests in an open ORV corridor section, shorebird staff would monitor the brood twice a day, in the mornings and evenings.

Roseate Terns, Red Knots, and other Staging / Migrating Bird Monitoring—

Per observation the national seashore provides essential staging and foraging habitat for roseate terns, red knots and other staging birds, which are present in greatest numbers during migration (mid-July through September), using sandy ocean beaches and tidal mudflats to feed and rest. Generally, shorebird staff would not specifically search for roseate terns, red knots and other staging birds, but rather observe and record them when performing daily fieldwork activities. When staging shorebirds are observed, data on location, flock size, composition, and movement would be recorded.

Determining When Chicks Have Fledged— Shorebird staff would determine that a piping plover chick has fledged if it is observed in sustained flight of at least 49 feet (15 meters) irrespective of age. In most cases, piping plovers attain flight capability by 35 days of age, but longer pre-fledge periods may occur. Broods less than 35 days old that appear "flight ready" (i.e., flight feathers fully developed) would be monitored closely, especially in the ORV corridor for flight distance by the shorebird staff once per day.

For broods more than or equal to 35 days old, shorebird staff would test the chicks no more than twice daily to determine if chicks meet the flight criteria. The ORV corridor may be re-opened when, all unfledged chicks have moved out of the area or have not been observed for five consecutive days. To determine the fate of underdeveloped or injured chick more than or equal to 35 days consultation with US FWS is advised.

Shorebird staff would determine that a least tern chick has fledged when it is observed in sustained flight of at least 49 feet (15 meters) as outlined in 1993 state guidelines. Rearing or nursery areas used by unfledged or recently fledged tern chicks would be delineated with protective fencing. Vehicle access would be managed in and around tern nursery areas while unfledged or recently-fledged tern chicks are present in these areas. It is important to note that tern nursery areas are not always located at nest sites.

American oystercatchers typically require 35–45 days to fledge but, adult oystercatchers often stay with fledged chicks until 60 days old. Shorebird staff would determine that an American oystercatcher chick has fledged when observed in sustained flight of at least 328 feet (100 meters). For broods more than or equal to 45 days old, shorebird staff would test the chicks no more than twice per day to determine if chicks meet the flight criteria. Shorebird staff may consider the chick's behavioral response to vehicles when determining fledging. The ORV corridor may be re-opened when all unfledged chicks have moved out of the area or have not been observed for five consecutive days.

Under all alternatives, when these fledging criteria are met, national seashore staff would lift any fledgling restrictions placed on recreational uses.

Interdivisional Communication/Weekly and Annual Reporting— Shorebird management requires frequent communication among all the national seashore divisions. During the shorebird season,

weekly interdivisional meetings among key field staff are held to communicate about shorebird nesting migrating/staging activity and related management activities. A weekly shorebird activity report is also transmitted to national seashore employees. An annual report summarizing shorebird activity and management is prepared, forwarded to appropriate NPS, USFWS, and state personnel and posted on the national seashore webpage for public dissemination. In addition, annual census statistics on breeding piping plovers, least terns, and American oystercatchers are summarized and shared with the Massachusetts Natural Heritage Program following the end of the nesting season.

Education, Outreach, and Public Involvement— Educating the public about the natural history, biology, and threats to nesting and staging shorebirds is important for increasing public understanding and gaining support for shorebird management that would foster public stewardship and help facilitate shorebird recovery. National seashore interpretation, education, and shorebird management staff would collaborate on program development by selecting informative messages, and providing a variety of media/delivery methods to communicate with the public.

Concessioners, permit holders, summer seasonal employees, volunteers, contractors, and partners would be required to be briefed on shorebird protection measures, trash management, and impacts of feeding wildlife.

Shorebird Management on Non-NPS Land within the National Seashore— The protection and management of shorebirds within the national seashore is complex, due in part to the matrix of private, federal, and town ownership within the legislated boundary. This ownership pattern results in varying beach management practices including the level of resource protection and the associated laws. The lack of continuity in beach regulations, signage, and management between the various landowners within the national seashore boundaries has created a complicated and sometimes confusing situation for the general public and recreationists who may not differentiate between land ownership.

In recent years, there has been an increased effort in communication and coordination between the national seashore, neighboring towns, and private landowners regarding shorebird management. Historically, a small number of piping plover and/or least terns have nested on non-NPS land within the national seashore. As a courtesy and at the request of the landowners, the national seashore managed some of these additional nesting sites. The national seashore would manage small sections of beach with nesting piping plovers for the towns of Wellfleet and Truro. The towns agreed to adopt management practices used by the national seashore to protect piping plovers and other nesting shorebirds and provide signage. In addition, the national seashore shorebird staff would contact the town conservation officer to require logs of any administrative (i.e., emergency) use of vehicles in areas with unfledged special status species shorebird chicks. Regular communication, including several site visits between town managers and the national seashore staff, would continue. Some towns, for example, Orleans and Chatham would continue to take the lead role in the protection and management of nesting, staging, and migrating shorebirds to USFWS standards on town-owned lands within the national seashore boundaries unless they request the National Park Service to provide management and protection.

The national seashore would mail letters in early spring to all owners of private beach parcels within the national seashore boundaries to inform them of private landowner responsibilities under state and federal law and to offer assistance in managing shorebirds and suitable habitat. Requests from towns or private landowners for assistance with managing habitat and nests would be evaluated on a case-by-case basis. The following actions would take place if the national seashore agreed to oversee shorebird management on these neighboring lands.

The landowners would support national seashore shorebird protection and management practices, which would be provided if the need arises. Effort would be made to accommodate any reasonable

requests made by the landowners within staffing and funding availability. National seashore staff would work closely with the landowners to provide regular updates throughout the nesting season.

Archeological Resources— Should archeological resources be uncovered during fencing or other ground-disturbing activities, work would be halted in the area and the NPS archeologist, state historic preservation office, and appropriate American Indian tribes (if applicable) would be contacted for further consultation.

ALTERNATIVE A: NO ACTION

Under the no-action alternative, the National Park Service would continue current procedures for managing and protecting shorebirds. Under the no-action alternative, the national seashore staff would continue to implement existing separate policies, programs, and updated guidance. The primary management procedures are defined in the existing standard operating procedure, which was developed in 1994 and revised and updated in 2012. The standard operating procedure describes management tools and actions, including symbolic fencing and buffer areas, flexible management, use restrictions, predator management, and other protection measures. These current shorebird management actions are described in more detail below.

SYMBOLIC FENCING AND BUFFERS

Symbolic fencing is used to identify and protect shorebird nesting and staging habitat (depending on the season) and provide a buffer between the birds and human disturbance. Five- or 6-foot (1.5- or 2-meter) wooden posts would be used and placed approximately 40–50 feet (12–15 meters) apart, connected by a line of cotton twine to delineate habitat. Plastic and wooden "Area Closed- Bird Use Area" informational signs would be affixed to every second or third post.

The national seashore would establish symbolic fencing and appropriate buffers and evaluate the need for beach closures pertaining to shorebird nesting activity based on biological and management criteria and policies. Decisions regarding the need for symbolic fencing, buffers, and beach closures would be made by the Division of National Resource Management and Science on a case-by-case basis; however, decisions would be made with input from Visitor and Resource Protection personnel and staff from other park divisions. Although protection of shorebirds would be the primary consideration, the effects of these decisions on recreational activities and visitor safety would be evaluated.

A buffer is the distance between the shorebird activity and the fenceline. Protection of shorebirds to breed, feed, and shelter would continue to be the primary considerations. Informational and regulatory signs and symbolic fencing would be installed around most suitable piping plover nesting habitat in high visitation area. In some areas where fencing in the intertidal area is necessary, symbolic fencing may be signs/posts without string.

The amount of fencing and timing varies from year to year, but approximately 27 miles of beach that is suitable shorebird habitat in the national seashore is being symbolically fenced each year.

Symbolic fencing would be installed around most piping plover suitable habitat by April 1 of each year, or soon thereafter, regardless of shorebird activity. Areas of nesting shorebird (piping plover, tern, or oystercatcher) habitat that have been symbolically fenced would be carefully monitored as part of the national seashore normal monitoring program. If no nesting birds, eggs, or chicks are present, fencing specific to nesting piping plover, tern, or oystercatcher protection would be removed starting on July 1. However, fencing may remain in some of these areas for continued shorebird protection needs including for breeding, feeding and resting. Symbolic fencing would be removed by mid-October once the majority of the migratory species have migrated south.

Symbolic Fencing of Life-Guarded Beaches

With concurrence from the US Fish and Wildlife Service, starting in 2012, four life-guarded beaches (Coast Guard Beach in Eastham, Nauset Light, Marconi Beach, and Herring Cove) were not symbolically fenced early in the season (by April 1) for a total length of 3,960 feet (0.75 mile or a little over 1.0 km) to allow for consistent recreational/pedestrian use of these beaches. Shorebird staff closely monitors these sections of beach and would erect symbolic fencing if or when a concentration of piping plover tracks or territorial or courtship behavior is observed; or these sections of beach would be considered for flexible management (see below).

Symbolic Fencing of ORV Corridors

ORV access is permitted along a designated beach corridor in Provincetown and Truro. Management of ORV access along the corridor would be based on the 1998 Neg Regs.

Piping plover management in areas open to ORVs would continue in accordance with the procedures in the "Motor Vehicle Management" section of the 1996 *USFWS Piping Plover Atlantic Coast Population, Revised Recovery Plan.* The 1996 USFWS Guidelines outline dates and criteria for the protection of nesting plovers in areas open to ORVs. Protection measures include the installation of symbolic fencing, vehicle restrictions, and monitoring efforts needed for different vehicle access scenarios. Areas not yet opened to ORVs would be managed in accordance with the procedures in the "Management of Non-motorized Recreational Uses" section of the 1996 *USFWS Piping Plover Revised Recovery Plan.* If these areas become opened to ORVs, the "Motor Vehicle Management" procedures would be implemented. Similar to other ORV operators, dune tour operators would be subject to all closures for shorebird activity. Details on both the nonmotorized and motorized vehicle management are discussed below.

All piping plover suitable habitat on Hatches Harbor Spit would be symbolically fenced, likely closing the area to vehicle use. Most suitable habitat on beaches where the ORV corridor exists would be symbolically fenced by April 1, or soon thereafter in accordance with the 1996 USFWS Piping Plover Revised Recovery Plan.

Most suitable habitat for piping plovers along the ORV corridor would be symbolically fenced to protect breeding, feeding, or sheltering birds. To accommodate greater width where it would not affect nesting plovers, this protective fencing could be moved inland 30 feet (9 meters) in limited areas of suitable habitat that are unoccupied by plovers; that is, no piping plovers are currently attempting to establish territories or nests and where the beach is wide enough to provide an adequate ORV travel/parking corridor above the berm crest. Apart from those limited exceptions, most of the suitable habitat for plovers along the ORV corridor would be symbolically fenced.. An over-sand route is closed at any time that tides, nesting birds, or surface configuration prevent vehicle travel within the designated corridor (1998 Neg Regs). Therefore, placement of symbolic fencing to protect nesting shorebirds may temporarily close sections of the ORV corridor during the nesting season.

Shorebird management along ORV access along the corridor with nesting least terns is based on the 1998 Neg Regs, and the 2007 Options for Managing ORV Access Plan (NPS 2007b). As outlined in the 2007 plan, "measures to protect least terns in the ORV corridor would continue to follow the 1993 State Guidelines." These documents provide detailed dates and criteria for installing symbolic fencing, minimum buffer distances for nests and unfledged chicks, and other aspects of managing recreation in proximity to terns. ORV use would not be allowed on any part of the corridor or other areas unless ORV use can be managed consistent with these guidelines and in a manner that provides adequate protection for terns (NPS 2007b).

The Neg Regs allow for two designated SCV areas with a maximum combined capacity of 100 vehicles. Presently and in the past, SCV area(s) have been located at Race Point North and/or Race Point South to the extent possible. The locations of the SCV areas are based on bird nesting activity and geography including beach surface configuration and tidal conditions to allow for both SCV parking and protection of shorebird nesting habitat.

Vehicles would be allowed access in the designated ORV corridor during the egg-laying and incubating phase of the nesting season provided that the beach is wide enough to adequately provide a protective buffer between the incubating adult plovers, terns, or American oystercatchers and the passing vehicles.

On sections of beach along the ORV corridor, piping plovers and least terns are occasionally within several feet (meters) of the high tide line. Field observations have shown that nesting birds often need less of a protective buffer from a moving vehicle passing in front of the symbolic fencing than a stopped vehicle or pedestrians. To provide vehicle access past these nests, "drive through only" corridors may be established if the incubating birds remain on the nest when the vehicle passes by and the vehicle corridor is in compliance with the 1998 Neg Regs. Shorebird staff would regularly monitor response of nesting plovers to disturbance since the amount of buffer needed by a particular nesting pair may change throughout the nesting season. Vehicles would be prohibited from stopping in these designated areas and must drive no faster than 5 miles per hour through these areas. If the section of beach with the nesting shorebird(s) is too narrow to drive on, or if the birds are disturbed by the passing vehicle, it would be closed to vehicular traffic.

As eggs hatch, sections of beach within the ORV corridor would be closed to protect the flightless chicks. These vehicle closures extend 0.2 mile (1,056 feet or 322 meters) on each side of the broods for piping plovers, 300 feet (91 meters) for least terns, and 656 feet (200 meters) for American oystercatchers; however, actual closure limits for each brood would be adjusted based on beach morphology, brood behavior, or other conditions as appropriate to ensure the chicks are protected, based on best professional judgment.

As of 2017, there are no records of American oystercatchers nesting in the North District, including the ORV corridor, but they are a common breeder in the South District. Every American oystercatcher nest would be protected using symbolic fencing, but the size of protective buffers may vary depending on location. Symbolic fencing and buffers would be placed around nests to reduce harm or minimize disturbance to incubating adults, eggs, and/or unfledged chicks.

Staging and migrating roseate terns, red knots, and other migrating shorebirds tend to be more tolerant of vehicles than they are of pedestrians or pets. In most cases, "drive/walk through areas" would be established in the ORV corridor along the upper beach, above staging/migratory shorebirds using the intertidal zone (appendix F). These areas would allow vehicle access through the area, but prevent vehicles from parking in front of resting birds. Pedestrians would be required to walk above the high tide berm. In recent years, approximately 1.5 miles (2.5 km) of beach has had these restrictions. Under this alternative, it is estimated that as much as 2.5 miles (4.0 km) of the ORV corridor may be under such restrictions at any one time; however, this figure is only an estimate and would vary according to the actual pattern of use by the birds each year.

In addition, staging and migratory shorebirds sometimes congregate on sections of upper (dry) beach to rest, especially at high tide. To reduce disturbance, symbolic fencing/signs may be installed around consistently observed flocks or remain up on beaches after shorebird nesting is complete (appendix F). Areas along the corridor where resting or loafing of staging and migratory shorebirds is common includes, for example, Hatches Harbor, Race Point, and Exit 9 to High Head.

On stretches of beach where more than 100 roseate terns or red knots or other staging/migrating shorebirds are observed, sections of the beach may be temporarily closed if suitable buffers to reduce disturbance cannot be established. All efforts will be made to provide ORV access around the concentrations of shorebirds, when possible.

Pole Line Road (Power Line Route) would not be open if piping plovers or least terns are exhibiting territorial or nesting behavior in or adjacent to the route. If nesting activity occurs near Pole Line Road, a "drive-through only" area may be established past the nesting activities if the birds are not disturbed (e.g., remain on nest) when the vehicle passes. If American oystercatcher nests are established on or in proximity to Pole Line Road, an operational plan would be developed on a case-by-case basis.

If piping plover nests are established on or in proximity to the Inner Dune Route, an operational plan would be developed on a case-by-case basis.

Symbolic Fencing Outside the ORV Corridor

Symbolic fencing of suitable and historic shorebird nesting habitat outside the ORV corridor and lifeguarded beaches occurs throughout the national seashore. These habitats would be considered for symbolic fencing in the future.

Some portions of suitable habitat on beaches outside the ORV corridor and life-guarded beaches that receive relatively little pedestrian visitation would not be initially symbolically fenced. On beaches that are not fenced, symbolic fencing and signs would be installed around all areas where piping plovers are observed exhibiting territorial and courtship behavior or where scrapes (a type of bird nest that is little more than a shallow depression in the sand) and nests are discovered.

Once nests are discovered, national seashore staff would adjust symbolic fencing to provide a 164-foot (50-meter) radius (buffer) to prevent disturbance around nests above the high tide line as recommended in the 1996 USFWS Piping Plover Revised Recovery Plan. Fencing around nests would be evaluated and may be adjusted smaller or larger, depending on behavior of individual birds.

In cases where the nest is less than 164 feet (50 meters) above the high tide line, fencing would be placed at the high tide line and response of individual or more piping plover(s) to pedestrians would be monitored. Provided that the plover(s) are not exhibiting signs of disturbance, this smaller buffer may be maintained (USFWS 1994a). If the plover does show signs of disturbance or stress, a primary fenceline would be placed along the high tide line. This fenceline alone might not protect the nest from disturbance, but the fence would generally be safe from being washed away by the tide. An additional secondary fenceline (with no cotton twine) would be installed and extend into the intertidal zone, providing the adequate buffer distance from the nest to prevent disturbance. If the second line of fence washes away at high tide and needs regular replacement, this section of beach may need to be temporarily closed to provide adequate piping plover protection.

Symbolic fencing and signs would be installed around all suitable least tern nesting habitat in high visitation areas. For beaches outside the ORV corridor that receive relatively little pedestrian visitation, symbolic fencing would be installed around all areas when least terns are observed exhibiting territorial and courtship behavior and/or where scrapes and nests are discovered. All least tern nests would be protected, including individual nests isolated from a larger colony. The 1993 MADFW Guidelines recommends providing a 50-yard (46-meter) radius buffer around least tern nests above the high tide line. Fencing around nests would be evaluated and may be adjusted, smaller or larger, depending on the behavior of individual birds (i.e., tolerance to disturbance).

In cases where the nest is less than 50 yards (46 meters) above the high tide line, fencing would be placed at the high tide line and a shorebird biological technician would monitor the response of the terns to pedestrians. Provided that the birds are not exhibiting signs of disturbance, this smaller buffer may be maintained in such cases. If terns show signs of disturbance, a primary fenceline would be placed along the high tide line. This fenceline alone might not protect the nest from disturbance, but the fence would generally be safe from being washed away by the tide. An additional secondary fenceline (with no cotton twine) would be installed and extend into the intertidal zone, providing the adequate buffer distance from the nest to prevent disturbance. If this second line of fence washes away at high tide and needs regular replacement, this section of beach may need to be temporarily closed to provide adequate least tern protection.

American oystercatchers would be evaluated on-site and management decisions would be made on a case-by-case basis. In most cases, American oystercatchers nest within established and protected piping plover and least tern nesting areas and would be managed with symbolic fencing and signs as described for least terns. A buffer would be placed around nests to reduce harm or minimize disturbance to incubating adults or unfledged chicks.

Symbolic fencing for staging and migrating shorebird would be installed for roseate terns, red knots, and other shorebirds along sections of beach throughout the national seashore. During staging and migration, these shorebirds tend to concentrate on upper (dry) sections of beach at high tide when sand flats are inundated by water. To reduce disturbance to shorebirds resting along the upper beach, symbolic fencing and "Area Closed – Bird Use Area" signs may be installed around flocks or remain up on beaches after shorebird nesting is complete to protect arriving staging and migrating shorebirds. Areas where this management strategy has occurred include:

Coast Guard Beach in Eastham
Jeremy Point
Duck Harbor
Hatches Harbor

In addition, at low-to-mid-tides, staging, and migrating shorebirds often rest in the intertidal zone. To reduce disturbance to these shorebirds, interpretive signs would be posted (without cotton twine) in the intertidal zone, thus guiding pedestrians along the upper beach, around the resting flocks. Areas where this management strategy has occurred include:

Marconi Beach
Jeremy Point
Hatches Harbor
High Head
Race Point (North and South)

PARKING LOTS

Parking lots in proximity to piping plover nesting areas (e.g., Head of the Meadow) would be monitored frequently for piping plover activity and may close if there is shorebird activity in the lot. If it appears likely that unfledged piping plover chicks may access a parking lot from the beachfront, silt fencing or other similar material would be installed around sections of the perimeter of the parking lot and across pedestrian walkways. A set of stairs would be positioned over the silt fencing, at the main

pedestrian path to provide pedestrian access to the beach. Depending on piping plover activity around the lot, certain pedestrian pathways may be temporarily closed at times throughout the season. If, after silt fencing, chicks are still observed in the parking lot, staff would be stationed in the lot each day until adults and chicks are no longer using the area, or the lot may be temporarily closed. In addition, to deter piping plover activity, parking lots would be kept clean of accumulated sand or standing water.

FLEXIBLE MANAGEMENT

Flexible management consists of reducing or eliminating protective measures in specific high-visitation areas to accommodate visitor use. Flexible management means not installing standard protection measures around piping plovers observed exhibiting courtship behavior and/or where there are active scrapes. Therefore, within sections of life-guarded beaches, symbolic fencing would not be installed as described in "Symbolic Fencing at Life-Guarded Beaches" above. If a nest is found within this area, it would be provided minimal protection. Symbolic fencing and signs would be erected to prevent the nest from being stepped on, but with less buffer distance than recommended in the 1996 USFWS Piping Plover Revised Recovery Plan. Predator exclosures would not be installed around nests, even if exclosures were deployed elsewhere at the national seashore.

In May 2010, the US Fish and Wildlife Service issued a biological opinion and incidental take statement for the national seashore to flexibly manage up to three pairs of piping plovers nesting on or near high visitation beaches where the beach has eroded to the point where 164-foot (50-meter) buffers around plover nests would render the beach unusable to visitors at high tide. Under the no-action alternative, the biological opinion has been extended to cover management through the 2019 piping plover nesting season.

As outlined in the 2010 USFWS biological opinion, up to two sites in the national seashore would have these management options applied within a year. Flexible management may be implemented for no more than three pairs of piping plover, and extend along no more than 820 linear feet (250 meters) of beach at one site (measured from pedestrian access point), and a parkwide total of up to 1,312 feet (400 meters). A lateral buffer (parallel to the water) of 131 feet (40 meters) on each side of the nest would be installed, but the buffer would not extend far enough out toward the water to impede pedestrian access past the nesting area at high tide. If eggs within the nest hatch under these conditions, the lateral symbolic fencing would be maintained to provide a travel corridor for the chicks.

USE RESTRICTIONS

Fencing and buffers described above would be used to protect shorebird breeding, feeding, or sheltering habitat and activities and achieve the purpose and need as defined in this document (chapter 1). Therefore, sections of beach may be temporarily closed. Additional restrictions on various use would be necessary to meet management goals and objectives defined below.

Closures to protect staging/migrating shorebirds would generally occur from July 15 through October 15, although in all instances, closures may begin earlier or end later depending on the arrival or departure dates of shorebirds.

Pedestrians

Where beaches are narrow, it is not always possible to provide a sufficient buffer to prevent disturbance to the piping plover, least tern, and American oystercatcher nests from visitors. Therefore, sections of beach may be temporarily closed at times if adequate buffers cannot be established at high tide during the incubation phase of nesting. Pedestrians would be able to access the area at low tide when there is adequate exposed beach. Additionally, sections of beach may be temporarily closed if visitors are observed several times during a week inside the unstrung secondary fenceline or if there are concerns that day hikers who start at low tide may not be off the beach in time to safely pass the nesting area without disturbing the nesting piping plovers, least terns, or American oystercatchers. These sections of beach may remain closed for an additional one to three days after hatching to protect newly hatched chicks. Where possible, detours would be established to allow visitor access around any closed sections of beach.

Examples of areas at the national seashore that have been closed to pedestrian access to protect piping plovers, least terns, and American oystercatchers include:

Coast Guard Beach in Eastham
Duck Harbor
Great Island
Head of the Meadow
Jeremy Point
Race Point

Pedestrian walkways, or access past areas of piping plover breeding, feeding, or sheltering, may also be temporarily closed or re-routed if incubating piping plovers are observed leaving or getting off their nests when pedestrians walk by. These sections of beach may remain closed for an additional one to three days after hatching to protect the newly hatched chicks. The placement and design of informational/directional signs would be evaluated on a case-by-case basis. On beaches with high visitation, national seashore staff and volunteers may be stationed at closures to explain the closure and provide information on alternative routes.

For staging and migrating shorebirds, the national seashore would limit disturbance to roseate terns, red knots, and other shorebirds by limiting some activities and directing pedestrians and pets around areas where the birds congregate in colonies greater than 50 staging/migrating shorebirds. Sections of beach with historic concentrations of migratory and staging shorebirds and with pedestrian access to tidal flats and distal tips could continue to be restricted from July 15 through October 15.

Interpretive signs would continue to be installed on the marsh side of Hatches Harbor Spit to discourage beachgoers from approaching too close to staging shorebirds. In addition, signs would continue to be affixed to buoys mid-channel on the marsh side of the spit specifically to deter beachgoers from crossing the channel and disturbing flocks of staging shorebirds on the exposed mudflats. Signs may continue to be installed in the intertidal zone and upper beach to prevent pedestrian disturbance of shorebirds as has occurred at the southern tip of Coast Guard Beach in Eastham and sections of Jeremy Point (appendix F).

Motorized and Nonmotorized Boat Landing

To prevent disturbance to nesting shorebirds from boat traffic, the national seashore would temporarily close to boat landing on narrow section of the southern tip of Jeremy Point that support

nesting piping plovers, least terns, and American oystercatchers if the buffer to prevent disturbance, especially at high tide cannot be attained. Large informational signs (or buoys) would be placed in the water or on the shoreline in front of the closed area to inform approaching boaters of this closure. Sections of shoreline on either side of this closure would remain open to boat landing, if possible.

Other sections of narrow beach (e.g., Coast Guard Spit in Eastham) with nesting piping plovers would be temporarily closed to boat landings. If least terns and American oystercatchers are present, the sections of narrow beaches would be evaluated on a case-by-case basis for temporary closure to boat landing if an adequate buffer to prevent disturbance cannot be made between the visitors and nesting shorebirds.

Interpretive signs would be installed on the marsh side of Hatches Harbor Spit to discourage boaters from approaching staging/migrating birds. Interpretive signs would also be placed throughout the marsh at Hatches Harbor (appendix F).

Sections of intertidal zone with greater than 100 staging/migrating shorebirds may be temporarily closed to boat landing. An example of intertidal zone shorebird habitat subject to closures occurs on the southern tip of Jeremy Point. Large informational signs would be installed in the water in front of the closed area to inform approaching boaters of this closure. Sections of shoreline on either side of this closure would be open to boat landing.

Pets

Pets are required to be on a leash at all times in the national seashore (36 CFR 2.15). Coast Guard Beach (south of pedestrian access) / Nauset Marsh, Eastham, and Jeremy Point would be closed to pets from April 1 through September 30. The marsh area of Hatches Harbor would be closed to pets when there are more than 50 staging and migrating shorebirds; it would remain closed until September 30th. Signs would be posted along the high tide line on the marsh-side of Hatches Harbor Spit. The ocean-side of the spit would remain open to leashed pets.

Additional sections of bay and ocean beaches may be temporarily closed to pets as needed to protect staging and migratory shorebirds if more than 50 shorebirds are regularly observed using the beach habitat. Beaches that do not have nesting shorebirds or concentrations of staging and migrating shorebirds would remain open to leashed pets.

Pet closures would also occur for piping plovers, least terns, and American oystercatchers on bay and ocean beaches where nests and unfledged chicks are present. During the egg phase, pet closure would be posted approximately 200 feet (61 meters) from any nest or at the ends of any fencing that supports multiple nests. Signs would extend from the symbolic fencing down into the intertidal zone. The only exception to this scenario would be along the ORV corridor where a dog inside a vehicle can pass pet closures to access areas of beach open to pets. As eggs hatch and unfledged chicks are present, pet closures would be implemented until the chicks fledge. The extent of the closures would be based on a determination of the area used by the chicks with a 164–246 foot (50–75 meter) buffer applied to each side of that brood's area of use (piping plovers and American oystercatchers) or colony (least terns).

Beaches that do not have nesting shorebirds or concentrations of staging and migrating shorebirds would remain open to leashed pets.

Aerial Recreation Activities

Kite surfing is prohibited March 15 through October 15 on all open waters on ocean and bayside within the national seashore other than at the following specific locations:

- Eastham: A total of approximately 1 3/4 miles of beach between the north end of the lifeguarded section of Coast Guard Beach, and a point north of the lifeguarded section of Nauset Light Beach will be open to kite surfing. The designated kite surfing boundary area will be marked on land by a post on either end. The ocean boundary around Nauset Light Beach lifeguarded section will be marked by a bright orange swim buoy. Land and water access for takeoff and landings is allowed both north of the lifeguarded area on Coast Guard Beach and at the north and south ends of Nauset Light Beach. Kite surfers must stay outside of, and may not launch from, the Nauset Light Beach lifeguarded area when lifeguards are on duty. The land boundary will be either end of the lifeguarded beach which is designated by large brown posts signed as "end of lifeguarded beach".
- Wellfleet: The town of Wellfleet's Duck Harbor Beach on Cape Cod Bay is open to kite surfing all year long. This specifically applies to the corridor the width of the town owned property and extends off shore through the extent of the ¼ mile jurisdiction of Cape Cod National Seashore.

The following conditions also apply:

• Kite surfers must stay clear of other recreational users and at least 150 feet from seals which are protected by the Marine Mammal Protection Act of 1972.

Kites for kite surfing are subject to the general prohibition of any airborne device above or within 200 meters of any section of beach designated by signs as a "Closed – Bird Use" area. This prohibition extends offshore as well as onshore. The area is based on a determination made by the Superintendent that such use is consistent with the protection of a park area's natural, scenic and aesthetic values, safety considerations and management objectives and will not disturb wildlife or park resources. All existing beach access parking restrictions apply (Cape Cod National Seashore Superintendent's Compendium March 2017, CFR Title 36, Chapter 1 (https://www.nps.gov/caco/learn/management/upload/March-2017Superintendent-s-Compendium-508.pdf)

Hang gliding is prohibited per 36 CFR 2.17.

Paragliding is prohibited per 36 CFR 2.17.

Hand-held kites, remote- or radio-controlled planes, and similar small aerial devices are currently prohibited above and within 650 feet (200 meters) of posted shorebird use areas and on life-guarded beaches.

MANAGEMENT OF PREDATOR IMPACTS

For the protection of piping plover nests, under the no-action alternative, national seashore staff would evaluate and use (when and where deemed appropriate) nonlethal predator management through education, garbage management, and installation of predator exclosures around piping plover nests and tern shelters.

Education and Enforcement of Prohibition on Feeding National Seashore Wildlife

National Seashore staff would provide interpretation, education, and outreach efforts with visitors to communicate that feeding wildlife by the public is illegal in all national park units (36 CFR 2.2(a)(2)).

Garbage Management

Garbage or trash left by visitors attracts predators such as American crow, Eastern coyote, gulls, raccoons, skunks, feral cats, and red fox. The National Park Service has a carry-in/carry-out policy at the national seashore to avoid having trash cans as concentrated food sources for wildlife to take advantage of on beaches. The national seashore staff would continue interpretive and educational efforts to inform visitors of the importance of the carry-in/carry-out trash policy.

Predator Exclosures

Two predator exclosure designs are commonly used at the national seashore:

- 1. Circular Exclosure This design has been used at the national seashore since the early 1990s (figure 2). The circular exclosure is 10 feet (3 meters) in diameter, 3 feet (1 meter) high, and constructed of wire fencing. Plastic mesh bird netting is secured to the top.
- 2. Canopy Exclosure This design uses fencing to create a 4 x 4 foot (1.2 x 1.2 meter) square exclosure, 3 feet (1 meter) high (figure 3). Heavy gauge plastic netting is secured over the top and extends from all sides creating a canopy secured with posts. Additional fencing is attached to two of the sides creating a second, domed top.

Also, if predator exclosures are deployed, some incomplete clutches (nests where egg-laying is in process) would be exclosed to reduce the chance of predation on eggs. Nests would not be exclosed when they are: (1) located in thick vegetation, (2) located on the side of a dune or cliff that precluded installing an exclosure due to slope or nest location, or (3) when a group of exclosed nests have been abandoned on a single day at a particular site and there are concerns regarding adult piping plover mortality associated with exclosure use. Exclosures may also be removed if tracking or direct observations indicated that predators are keying-in-to (repetitively visiting and/or searching for) exclosures and harassing incubating adults.



FIGURE 2. CIRCULAR PREDATOR EXCLOSURE DESIGN USED AT CAPE COD NATIONAL SEASHORE



FIGURE 3. CANOPY PREDATOR EXCLOSURE DESIGN USED AT CAPE COD NATIONAL SEASHORE

The use of exclosures would be evaluated annually and/or on a case-by-case basis. If an exclosure is used, the nest would be monitored after installation until an adult returns to the nest, resumes incubation, and then exchanges places with its mate. If neither adult returns to the nest within 60 minutes, or the bird's behavior appears abnormal (i.e., showing signs of stress including running in and out of the base of the exclosure), the exclosure would be removed. To reduce the chance of

predation on eggs, some incomplete clutches may be exclosed before the pair is actively incubating eggs. If the incomplete nest is then abandoned, a re-nest attempt may not be exclosed until complete and the pair is actively incubating eggs to evaluate if the pair accepts the exclosure around the nest. Exclosures may also be removed at any time during incubation if there is concern for the safety of the adult birds. Examples of when removal could occur include: (1) if there is an adult mortality or vandalism at the exclosure or at a nearby exclosure, or (2) if predators are keying into the exclosure.

Tern Shelters

In an effort to increase least tern chick survival, triangular plywood tern shelters (25 in x 8 in x 8 in [approximately 55 centimeters [cm] x 20 cm x 20 cm]) may be placed inside colonies to provide shade and shelter to the chicks (Kress and Hall 2004).

ALTERNATIVE B: INCREASED PROTECTION AND FLEXIBLE MANAGEMENT PLUS ADDITIONAL MANAGEMENT OF PREDATOR IMPACTS (NPS PREFERRED ALTERNATIVE)

Under alternative B, the national seashore would manage shorebirds to improve productivity to meet recovery goals through a combination of increased shorebird protection by implementing additional geographic or temporal restrictions balanced with flexible management at specific high visitation areas to maintain visitor access, plus decrease predator impacts by implementing additional nonlethal and selective lethal management practices to reduce loss of nests and chicks.

Management in alternative B would be the same as described under the no-action alternative with the following changes listed below.

SYMBOLIC FENCING AND BUFFERS

Same as no-action alternative.

Symbolic Fencing of Life-Guarded Beaches

Portions or all of the six life-guarded beaches would not be symbolically fenced (four beaches are excluded in the no-action alternative) regardless of suitable habitat or historic use by any shorebird species, and would be considered for flexible management if necessary. The total length of all life-guarded beaches that would not initially be symbolically fenced would be 7,052 feet) (1.3 miles), as compared to the no-action alternative which would not symbolically fence 0.75 miles of life-guarded beach. In addition, main pedestrian access paths to the life-guarded beaches will remain open, regardless of shorebird activity. This would allow for consistent recreational and pedestrian use of these beaches. Shorebird staff would closely monitor these unfenced sections of beach and symbolically fence them if a concentration of piping plover tracks or territorial or courtship behavior is observed; in lieu of symbolically fencing these sections, park management could designate them for flexible management (see below).

The beaches and nominal approximate lengths that would not be symbolically fenced are as follows:

Coast Guard (Eastham): 1,634 feet (498 meters) of life-guarded beach.

Nauset Light: 1,319 feet (402 meters) of life-guarded beach.

Marconi Beach: 1,319 feet (402 meters) of life-guarded beach.

Head of the Meadow: 285 feet (87 meters) of the life-guarded beach (south side). If in the future the area of use by nesting shorebirds shifts laterally, north or south, away from the life-guarded beach area, additional lengths of Head of the Meadow life-guarded beach may remain unfenced.

Herring Cove: 1,204 feet (367 meters) of life-guarded beach.

Race Point: 1,204 feet (367 meters) of the life-guarded lower beach would not be symbolically fenced to provide shorebird protection. If in the future the Race Point life-guarded beach seasonally narrows, similar to the configuration of Marconi or Nauset Light beaches, this entire life-guarded beach may remain unfenced to provide continued public access.

Symbolic Fencing in ORV Corridor

Limited areas of unoccupied suitable habitat may remain unfenced to accommodate use of the ORV corridor. Suitable plover habitat would be symbolically fenced except in areas where the beach is wide enough to protect most suitable habitat for breeding, feeding, or sheltering; in these areas, 45 feet (14 meters) would remain unfenced (an increase from 30 feet [9 meters] under no action) between the berm crest and the fencing to accommodate driving lanes. Areas to be considered for removing and reducing the amount of fencing must have adequate buffer from any shorebird nest to reduce threats to birds foraging.

To provide vehicle access past nests, "drive through only" corridors may be established with the following restrictions: (1) the nest or territorial /courting behavior (including nests prior to egg laying) is at least 82 feet (25 meters) from the drive-through corridor and (2) the birds are tolerant of this reduced buffer. Where the beach is too narrow, the 45 feet (14 meter) driving lane would be reduced accordingly or could be closed until the beach is wide enough to protect most suitable habitat and allow safe vehicle access.

Every least tern nest would be protected using symbolic fencing. The national seashore staff would follow the 1993 MADFW Guidelines where possible, but the size of protective buffers may vary depending on the management scenario.

Shorebird management action for American oystercatchers would be the same as the no-action alternative.

Management of SCV areas would be the same as under the no-action alternative.

Symbolic Fencing on All Other Beaches

Same as the no-action alternative.

Parking Lots

Parking lots at the national seashore would remain open regardless of shorebird activity except for a temporary closure to "herd" flightless chicks to the beach. If a flightless chick or brood is observed in a parking lot, the lot would be temporarily closed to vehicle activity until the chick or brood is herded back to the beach by shorebird staff and silt fencing is in place. If adult birds are observed in the parking lot, shorebird staff would approach the bird(s) causing them to fly away. Sands accumulating in parking lots would be attractive to shorebirds seeking to nest and therefore would be removed to discourage nesting. Since it is likely that birds may return to a parking lot, shorebird staff would closely monitor the parking lot for any bird activity (adult or chicks) throughout the rest of the nesting season.

FLEXIBLE MANAGEMENT

Under alternative B, flexible management would be expanded to include all life-guarded beaches, 8.5 miles of ORV corridors in Truro and Provincetown and accesses, the Pole Line Road, and Inner Dune Route in Provincetown. Flexible management would increase to no more than five pairs of piping plovers total in a season, regardless of the total length of beach, number of sites, access route locations, etc., whereas under the no-action alternative, up to three pairs of piping plovers could be flexibly managed.

Life-Guarded Beaches

If flexible management is implemented at life-guarded beaches the lateral buffer would be reduced to 33 feet (10 meters) on each side of the nest. Under the no-action alternative, this buffer is larger at 131 feet (40 meters).

ORV Corridor

ORV corridor could be considered for flexible management at the discretion of park management, as long as the flexible management threshold (five pairs) has not been exceeded.

Pole Line Road and Inner Dune Route

Pole Line Road and Inner Dune Route would be managed in accordance with the 1998 Neg Regs. Sections of the Pole Line Road and Inner Dune Routes would not initially be symbolically fenced in the spring and would remain open (available) as travel routes. However, if piping plover nests are established on or close to the Pole Line Road and it is apparent through observation that the plover adult is likely to abandon a nesting attempt or would stop incubating eggs as vehicles passed, the road would be closed to vehicles and symbolic fencing would be erected. Also in this scenario, these access roads could be considered for flexible management at the discretion of park management, as long as the flexible management threshold (five pairs) has not been exceeded. If piping plovers nest off Pole Line Road, including in the cobble field, the road would remain open as a 5 miles per hour (mph) drive-through section with no pedestrian access until hatching. If or after eggs hatch, the road would be closed except for national seashore essential vehicles and vehicle escorts to the lighthouse in accordance with the USCG/ALF 2007 Race Point Lighthouse Essential Vehicle Management Plan (appendix D).

USE RESTRICTIONS

Pedestrians

Pedestrian restrictions for nesting shorebirds (piping plovers, least terns, and American oystercatchers) would be the same as the no-action alternative for closures, buffers, and signs.

For migrating shorebirds, area closures would be established to protect historically important staging and feeding areas from human disturbance and reduce displacement of the birds from the habitat caused by recreational beach use. Closures may occur on resting or feeding areas that have been important for roseate terns and red knots in more than one of the past five years for example: sections of Hatches Harbor/Herring Cove, the southern tip of Coast Guard Beach in Eastham, Nauset Marsh, and sections of Jeremy Point (appendix F).

At Hatches Harbor Spit and the northern tip of Herring Cove, "Area Closed" signs would be installed throughout the marsh prohibiting pedestrian access (appendix F).

In other areas throughout the national seashore that are not historically important staging areas and where more than 100 roseate terns, red knots, or mixed flocks of shorebirds have congregated, upper or lower beach protective measures would be implemented. An example of this is if shorebirds are observed in an area in the morning but leave the area when visitors arrive; however, the shorebirds are observed in this same area again the following morning indicating that this area is important for staging during this season. To reduce disturbance to birds resting along the upper beach, symbolic fencing with string and "Area Closed – Bird Use Area" signs would be installed around these flocks (appendix F). If these birds are using the intertidal zone at low- to mid-tides,

pedestrians would be rerouted along the upper beach, around the resting flocks (appendix F). In all cases, efforts would be made to provide pedestrian access.

Motorized and Nonmotorized Boat Landing

Coast Guard spit in Eastham is highly used by shorebirds for both nesting and staging; however, a portion of the tip of Coast Guard spit in Eastham would remain open for boat landing; the only exception would be times that this portion had to be closed to protect nesting piping plover, as described in the no-action alternative. If, in the future, new information indicates a boat closure would be warranted, the national seashore may implement additional boat landing restrictions here.

Boat closures would be established on some beaches for roseate terns, red knots, and other migrating shorebirds as the birds begin to arrive. This closure would protect historically important staging and feeding areas from boat disturbance and reduce displacement of the birds from the habitat. Closures would be located on resting or feeding areas that have been important for roseate and common terns and red knots in the current year.

In addition to the closures described under the no-action alternative, other sections of bay and ocean beaches may be temporarily closed to boats from July 15 through October 15 to protect staging/migrating shorebirds if more than 100 roseate terns, red knots, or mixed flocks of shorebirds are regularly observed using the beach habitat.

Additional intertidal areas with concentrations of staging and migrating shorebirds would be temporarily closed to boat landings. Signs would be placed in the water in front of the closed areas to inform approaching boaters of such closures. Areas on either side of the closure would be open for boat landing. It is anticipated that closures of this type would be necessary at Jeremy Point in all or most years.

Tidal flats along the east side of Hatches Harbor would be closed to boat landing. Signs would designate closed areas in the mid-channel between the spit and the marsh. Signs would be installed along the perimeter of these flats where needed, including along the northeast corner of Herring Cove (appendix F).

Pets

Areas would be closed to pets when needed to protect shorebirds during nesting (generally April through August) and staging period (generally July 15 through October 15). An exception would be along the ORV corridor where a dog inside a vehicle can pass pet closures to access areas of beach open to pets.

Pet closures would be extended to October 15 for Coast Guard Beach (south of pedestrian access), Nauset Marsh in Eastham, Jeremy Point, Hatches Harbor (including the marsh and spit), and the northern tip of Herring Cove.

For nesting shorebirds, pet closures would be posted approximately 200 feet (61 meters) from symbolically fenced areas where breeding, feeding, or sheltering are regularly observed. These sections of beach would re-open to pets when the post-breeding adults and fledged chicks are not seen for five consecutive days.

Aerial Recreation Activities

Restrictions on aerial recreational activities would be the same as the no-action alternative.

MANAGEMENT OF PREDATOR IMPACTS

Alternative B incorporates an integrated predator management program using methods approved by the national seashore and US Department of Agriculture (USDA) Animal and Plant Health Inspection Service (APHIS), Wildlife Services Directives 2.430 and 2.505) and American Veterinary Medical Association (AVMA 2007). The integrated predator management program would use both nonlethal and lethal techniques for selective management of mammalian (USDA 2004, 2005, 2011a) and avian (USDA 2003, 2010a, 2010b) predators (2011a). Depending on the circumstances at any given time, use of a particular method may have advantages and disadvantages. Therefore, these methods would be used in various combinations and degrees of intensity depending on local conditions and history or other circumstances.

Predator management, particularly the use of lethal controls, is not intended to eradicate national seashore-wide populations of any predator species; rather, predator management would target individuals or small groups of predators that are selectively preying on adults, chicks/young, and eggs of nesting shorebirds as well as inducing abandonment of nests. Selective predator management on specific beaches at the national seashore would be analyzed on a yearly basis. The US Fish and Wildlife Service would be consulted prior to selective predator removal actions to determine if the proposed project is compatible with the 1996 USFWS Piping Plover Revised Recovery Plan.

The dominant native predators of beach nesting birds at present are the American crow and Eastern coyote, but other native species such as gulls, raccoons, or skunks or nonnative species such as the red fox and feral cat remain a concern. Regardless of species, selective predator management would be directed toward individuals at a particular nesting site, not at the larger population, and timed to achieve effects during the nesting season. The proposed predator management program would be adaptive in nature, allowing the national seashore staff to use the predator control methods most appropriate for the predator species (mammalian or avian). After identification of target predators, the most effective, selective, and humane tools available would be used to deter or remove individuals of the particular predator that is threatening nesting success. For example, denning, a technique that targets species or entire subgroups and not individuals, will not be approved for use in the national seashore. The following nonlethal or lethal predator management tools would be available, as described.

Nonlethal Tools

Nonlethal tools would include those described under the no-action alternative plus the following:

Garbage Management.-In addition to existing carry-in/carry-out policy, the national seashore staff would evaluate a variety of options to enhance trash management including installing predator-proof receptacles, improved pick-up where needed (especially on life-guarded beaches near nesting areas), and increased interpretive and educational efforts to inform visitors of the importance of the carry-in/carry-out trash policy. The national seashore staff would educate residents of the surrounding communities to this problem and encourage appropriate garbage management to reduce the availability of garbage to opportunistic wildlife species.

Electric Fencing. Nonlethal electric fencing may be installed around nesting areas to prevent/reduce mammalian predation on nests/chicks.

Lethal Tools

Selective Predator Removal Criteria. Selective predator removal could take place anywhere in the national seashore. The specific locations and timing of predator removals will likely vary year to year according to the results of monitoring data collected in the previous years and during the current nesting season. The specific predator species, number of individuals removed, and locations of removal would be evaluated according to the following criteria:

Predator removal would be focused on sections of beach with historically high shorebird activities that are experiencing low productivity and high depredation as determined by monitoring during the previous season(s).

Predator removal would be focused on beaches where predation is responsible for more than 50% of shorebird nest loss, as determined by monitoring results from the previous year and during the current nesting season.

Selective predator removal would be implemented when monitoring activity shows that:

- piping plover productivity is below the 1996 USFWS Revised *Piping Plover Recovery Plan* productivity goal of 1.5 chicks fledged/pair and when predation is determined to be responsible for this low productivity
- and/or
- least tern productivity is less than or equal to 0.75 fledgling/pair and predation is determined to be responsible for this low productive

In the first two years of implementation, the number of predators removed each year would be capped at 50 animals (total of all predator species combined). After two years, this number would be evaluated based on the monitoring data and the number of animals removed may be adjusted up or down as needed to remove the fewest number of predators necessary to effectively achieve shorebird productivity targets.

Beaches with nesting American oystercatchers might not be specifically selected for predator removal, but their presence would be considered in the decision-making process.

The need for predator management on specific beaches would be evaluated on a yearly basis. In a typical year, the entire seashore could be reviewed to determine selective predator management priorities for that year but it is anticipated that selective predator management would take place on only a small fraction of national seashore beaches in any given year.

Removal Methods

The national seashore staff would work in coordination with the USDA, APHIS Wildlife Services to choose the appropriate lethal management method or methods for the targeted predator species. APHIS Wildlife Services would also work closely with national seashore staff to ensure appropriate public safety and enforcement. Efforts would be made to use lethally removed animals for research and educational purposes which would result in additional knowledge being gained relative to local predator biology.

It is expected that one or more of the following methods would be used when the lethal management method is determined to be necessary:

Shooting. Shooting is an effective method to remove an individual or small number of predators. It can provide immediate relief from a predator impact and is, therefore, often the most efficient

method. The appropriate firearm will be used by APHIS Wildlife Services to lethally remove the predators. All firearm safety precautions would be followed by APHIS Wildlife Services when conducting activities using firearms and would comply strictly with all laws governing the use of firearms.

Nocturnal predators, such as coyotes, foxes, skunks, etc., may be illuminated at night with spotlights or located with thermal imaging equipment.

Trapping. Authorized personnel from APHIS Wildlife Services conducting trapping would make recommendations to the national seashore using their best professional judgment about the trap type, array alignment, and specific quantities of traps to be deployed. Full-body live traps would be the only removal methods considered. Foot-hold traps would not be used. Traps would be placed in the immediate vicinity of noted predation events and would be spaced 164–328 feet (50–100 meters) apart. The spacing of the traps would be dependent on the amount of available habitat and mammalian predator activity. APHIS-WS biologists would usually set traps at dusk and check them the following morning each day at first light. However, there may be situations where traps remain active or are set during daylight hours. In such cases, traps would be checked in the morning and/or evening as applicable. Trapped predators would be euthanized on-site using AVMA methods Trap locations would be chosen dependent on the following primary factors:

Locations with historically high density of nesting shorebirds that have been heavily predated. Capturing a targeted mammal would reduce potential predation on the protected species. Visitor use in the vicinity.

Suitability for trap deployment. Areas with restricted access points (islands and peninsulas) are desirable.

Trapping areas would be identified through signs and/or fencing and closed to people and pets.

Avicide. Crows that are selectively preying on shorebird nests (eggs and chicks) could be removed with DRC-1339 (3-chloro-4-methylbenenamine hydrochloride), a slow-acting avian toxicant that is rapidly metabolized and/or excreted. DRC-1339 is registered with the Environmental Protection Agency (EPA) (EPA Reg. No. 56228-29) to control ravens, crows, and blackbirds. DRC-1339 is also registered for the control of gulls. Birds ingesting a lethal dose of DRC-1339 usually die in 12–72 hours. Because of the rapid metabolism of DRC-1339 in the body, it poses little risk of secondary poisoning to nontarget animals (Cunningham et al. 1979; Schafer 1981; Knittle et al. 1990). DRC-1339 is unstable in the environment and degrades rapidly when exposed to sunlight, heat, or ultraviolet radiation. DRC-1339 is highly soluble in water but does not hydrolyze and degradation occurs rapidly in water (USDA 1997). This compound is also unique because of its relatively high toxicity to some species (e.g., crows), but low-to-moderate toxicity to most predatory birds and almost no toxicity to mammals (DeCino et al. 1966; Schafer 1981).

At the national seashore, crows foraging within shorebird nesting areas could be targeted for removal, following APHIS Wildlife Services protocol. Removal would begin in late winter–early spring and extend into late spring.

CHAPTER 2: ALTERNATIVES

ALTERNATIVE C: CURRENT MANAGEMENT ACTIONS PLUS ADDITIONAL MANAGEMENT OF PREDATOR IMPACTS

Under alternative C, the national seashore would manage shorebirds to improve productivity to meet recovery goals primarily through management of predator impacts to reduce the losses of nests and chicks to predation. Alternative C would include predator management as described under alternative B. Alternative C would continue all of the use and access restrictions that are currently in place as described under alternative A plus the current seasonal closure on kite boarding would be expanded to a year-round ban.

SYMBOLIC FENCING AND BUFFERS

Symbolic Fencing on Life-Guarded Beaches

Same as no-action alternative.

SYMBOLIC FENCING IN THE ORV CORRIDOR

Same as no-action alternative.

SYMBOLIC FENCING OF ALL OTHER BEACHES

Same as no-action alternative.

FLEXIBLE MANAGEMENT

Same as no-action alternative.

USE RESTRICTION

Pedestrians

Same as no-action alternative.

MOTORIZED AND NONMOTORIZED BOAT LANDING

Same as no-action alternative.

PETS

Same as no-action alternative.

AERIAL RECREATION ACTIVITIES

The existing seasonal restriction on kiteboarding would be expanded to a total ban on kiteboarding throughout the national seashore. All other existing restrictions on aerial recreational activities would remain the same as described under the no-action alternative.

MANAGEMENT OF PREDATOR IMPACTS

Predator management would be conducted as described in alternative B.

ALTERNATIVE D: MAXIMUM SHOREBIRD HABITAT PROTECTION

Under alternative D, the national seashore would manage shorebirds to improve productivity to meet recovery goals entirely through protective measures that prevent disturbance of birds by visitor activities. During the shorebird season (from March 15 to October 15), all historic shorebird-use-areas and other priority habitats, entire sections of beaches (i.e., from bluff toe to waterline), and access points where breeding, feeding, or sheltering activities are observed would be closed to visitor use, except at the six national seashore life-guarded beaches and their associated parking lots. Alternative D includes nonlethal methods to manage predator impacts but does not include any lethal methods of managing predator impacts.

SYMBOLIC FENCING AND BUFFERS

Same as alternative B.

Symbolic Fencing of Life-Guarded Beaches

Same as alternative B.

Symbolic Fencing in ORV Corridor

Entire sections of beach (i.e., from bluff toe to waterline) and access points would be closed where shorebird breeding, feeding, or sheltering activities are observed.

Symbolic Fencing at All Other Beaches

Symbolic fencing would be placed along all suitable and historic shorebird breeding, feeding, or sheltering habitat and access points from March 15 through October 15. This would include much of the ocean and bayside beach managed by the national seashore. The amount of fencing will vary from year to year, but approximately 27 miles (44 kilometers [km]) of beach from the bluff toe to the waterline in the national seashore would be closed to visitor access under alternative D, versus a similar 27 miles where typically only the upper beach would be closed under alternatives A, B, and C.

FLEXIBLE MANAGEMENT

Same as alternative B.

Life-Guarded Beaches

Same as alternative B.

Parking Lots

Same as alternative B.

Pole Line Road and Inner Dune Route

The Pole Line Road and Inner Dune Route would be managed in accordance with the 1998 Neg Regs. Unless sections of outer beach immediately accessible by these access routes are open to ORV use (i.e., not closed for shorebird protection as described in this alternative), the Pole Line Road and Inner Dune Route would be closed for general and commercial ORV use but available for access to dune shacks and the race point lighthouse per USCG/ALF 2007 Race Point Lighthouse Essential Vehicle Management Plan (appendix D). If piping plover nests are established on or in proximity to the Inner Dune Route, an operational plan would be developed on a case-by-case basis.

USE RESTRICTIONS

Pedestrian

From March 15 to October 15, all historic shorebird-use-areas and other priority habitats, entire sections of beaches (i.e., from bluff toe to waterline), and access points where breeding, feeding, or sheltering activities are observed would be closed to visitor use, including pedestrian access, except at the six identified national seashore life-guarded beaches.

Motorized and Nonmotorized Boat Landing

From March 15 to October 15, all historic shorebird-use-areas and other priority habitats, entire sections of beaches (i.e., from bluff toe to waterline), and access points where breeding, feeding, or sheltering activities are observed would be closed to visitor use, including motorized and nonmotorized boat landing.

Pets

From March 15 to October 15, all historic shorebird-use-areas and other priority habitats, entire sections of beaches (i.e., from bluff toe to waterline), and access points where breeding, feeding, or sheltering activities are observed would be closed to visitor use, including pet access.

Beaches not identified as shorebird use areas would be open to leashed pets. Regulations would require that pets be on a leash at all times in the national seashore (36 CFR 2.15). Dogs used for hunting would be managed under current regulations (36 CFR 1.5 Section 2.15 [b]).

Aerial Recreation Activities

Under alternative D, all aerial recreational activities would be prohibited from March 15 to October 15 in all historic shorebird use areas and other priority habitats, entire sections of beaches (i.e., from bluff toe to waterline), and access points where breeding, feeding, or sheltering activities are observed. This is because, under alternative D, these areas would be closed to all visitor uses,

including all forms of aerial recreational activities. In addition, hang gliding would be prohibited per 36 CFR 2.17 year-round and paragliding would be prohibited per 36 CFR 2.17 year-round.

MANAGEMENT OF PREDATOR IMPACTS

Predator management would be conducted using the nonlethal tools described in alternatives A and B. Alternative D does not include lethal predator management.

ALTERNATIVES OR ACTIONS CONSIDERED BUT DISMISSED

Table 1 summarizes the actions initially considered as potential solutions for updating management of ocean beach and bayside special status species of the national seashore, but were later dismissed from further analysis.

TABLE 1. ALTERNATIVES CONSIDERED BUT DISMISSED FROM FURTHER REVIEW

Alternative	Reason for Dismissal
No ORVs allowed during nesting season or phase out ORVs.	Inconsistent with the national seashore establishing legislation or ORV Negotiated Rule Making (36 CFR 7.67).
Open the entire beach from P-Town to Chatham to ORVs (spread out impacts).	This action does not meet NPS mission, ORV Negotiated Rule Making (36 CFR 7.67), nor the purpose and needs to protect shorebirds.
Close portions of the beach to all people all year-round to protect birds.	The shore bird nesting season is generally March through August, and the staging period is generally from mid-July through mid-October. Closing the beaches year-round would not provide additional benefit for the shorebirds.
Create "shorebird advisory board."	Federal Advisory Committee Act board already exists within seashore to advise the superintendent.
Establish "no bird areas" and "bird areas" and move any birds/eggs from no bird to bird areas.	This action is determined to be infeasible. This action would require additional funding and staff to move nests and regulate areas, which is not available. Further, this action would also create enormous stressors on the birds that would lead to nesting failures, causing "take" under the Endangered Species Act" and reduce productivity. Does not meet NPS mission and purpose and needs to protect shorebirds.
Keep whole ORV corridor open to driving with escorts or "self-escorts." Establish on and off hours (1 hour in a.m. and 1 in p.m.)	Inconsistent with the ORV Negotiated Rule Making (36 CFR 7.67), NPS conservation mandate and resource management policies, and other laws related to the protection of endangered species including habitat for breeding, feeding, and sheltering.

CHAPTER 2: ALTERNATIVES

Chapter 3: Affected Environment and Environmental Consequences

CHAPTER 3: AFFECTED ENVIRONMENT AND ENVIRONMENTAL CONSEQUENCES

INTRODUCTION

This chapter describes the methodology for analyzing impacts, the affected environment of each impact topic retained for detailed analysis, and an analysis of the impacts that could result from implementing any of the alternatives. This chapter is organized by impact topic to allow a comparison among alternatives based on issues. The impact topics are presented in the order they appear in chapter 1.

GENERAL METHODS FOR ANALYZING IMPACTS

In accordance with Council on Environmental Quality regulations, direct, indirect, and cumulative impacts are described (40 CFR 1502.16) and the intensity of the impacts is discussed in the context of the park and region. (40 CFR 1508.27). Where appropriate, mitigating measures for adverse impacts are also described and incorporated into the evaluation of impacts. The specific methods used to assess impacts for each resource may vary; therefore, these methodologies are described under each impact topic.

The National Park Service based these impact analyses and conclusions on a review of existing literature, studies, and research performed by the national seashore, information provided by experts within the national seashore, and other agencies and institutions, professional judgment, staff expertise and insights, and public input.

Type of Impacts. Impacts are discussed by type, as follows:

Direct Impacts	Impacts that would occur as a direct result of NPS management actions.
Indirect Impacts	Impacts that would occur as a result of NPS management actions but would occur later in time or farther in distance from the action.
Cumulative Impacts	Defined as "the impact on the environment that results from the incremental impact of the action when added to other past, present, and reasonably foreseeable future actions regardless of what agency (federal or nonfederal) or person undertakes such other actions" (40 CFR 1508.7).
Beneficial Impact	A positive change in the condition or appearance of the resource or a change that moves the resource toward a desired condition.
Adverse Impact	A change that degrades the resource or moves the resource away from a desired condition, or detracts from its appearance or condition.

Scenario for Cumulative Impact Analysis. Past, present, and reasonably foreseeable actions that contribute to cumulative impacts on the resources that would be affected by the shorebird management plan were identified during internal and external scoping. These include actions taken by others in the surrounding area and/or actions taken at the national seashore that are unrelated to the shorebird management plan; but in all cases, these other actions may have impacts on the same resources or values as the alternatives evaluated for shorebird management, resulting in an additive (cumulative) effect. Once these other actions were identified, cumulative impacts were determined

by generally assessing the impacts of those other actions then combining those impacts with the impacts of the shorebird management alternatives to estimate the overall cumulative impacts. Some projects that were identified are in the early planning stages or too far into the future, and impacts could not be determined. Other projects or actions that may affect the same resources as the proposed shorebird management alternatives include:

Cape Cod Master Plan – Water Quality/Restoration – Clean Water Act Section 208: This is a Cape-wide water quality plan to protect human health and wildlife habitat provided within the Cape Cod Master Plan. The plan has been completed and is in the process of being implemented. Implementation of a Cape-wide plan to comply with Clean Water Act Section 208 would positively impact shorebirds by reducing nutrient inputs, leading to improved water quality and reducing hypoxia/anoxia, and blooms of macroalgal and toxic algal. These changes would in turn lead to increased invertebrate diversity and abundance. These improvements will lead to a more complex and resilient food web for breeding and feeding resident and migrating shorebirds, and reduce the potential for impacts from toxic algal blooms. Increased food availability would positively affect energy conservation (increased fitness for breeding, staging and migrating), including enhancing food availability for young shorebirds thus increasing their chances of survival and post-fledging success.

Herring River Restoration Project – The Herring River restoration project impacts nearly 1,000 acres and over 6 miles of tidally restricted estuaries along the Herring River in the towns of Wellfleet and Truro. The goal of the project is to restore the natural tidal flow and salt marsh/estuarine habitat altered over 100 years ago. While still a work in progress, salt marsh- and tidal creek-dependent species such as common and roseate terns are expected to benefit directly through an increase in feeding opportunities (primarily estuarine fish) and resting (on exposed flats) in the Herring River. Tidal restoration would also restore wetland and open-water habitats used by resident and migratory shorebirds including red knots for feeding and resting. Increased food availability would positively affect energy conservation (increased fitness for breeding, staging and migrating), including enhancing food availability for young shorebirds thus increasing their chances of survival and post-fledging success.

Monomoy National Wildlife Refuge Draft Comprehensive Conservation Plan – The US Fish and Wildlife Service released a draft plan and environmental assessment in 2014 for public and agency review. Although the plan is not final and actions may change in the future, the release of the draft plan is sufficient to include proposed actions related to shorebirds in our analysis of cumulative impacts. The following management actions in the preferred alternative for the Draft Comprehensive Conservation Plan are considered:

Increase actions to protect and manage upland, dune and beach habitats and help recover federally listed species such as the roseate tern, piping plover, red knot, and northeastern beach tiger beetle.

Potentially expand predator management when and where necessary to protect nesting birds of concern.

Increase habitat management for common terns (75 acres instead of 30 acres) and roseate terns (10 acres instead of 2 acres).

Closing available high quality habitat to the public. Timing and locations of seasonal closures would vary year to year based on wildlife use and habitat.

Expand the area of seasonal closures of marsh and intertidal habitat to protect nesting, migrating, and staging birds. Timing and locations of would vary from year to year based on wildlife use and habitat.

Prohibit dogs and other pets from all areas of the refuge (currently leased pets allowed on Morris Island properties.)

Prohibit beach sports, grilling, kite flying, jet skis, and other activities that are not wildlife-dependent.

Since pedestrians, pets, and aerial recreational activity can disturb and displace breeding, feeding and sheltering shorebirds, these additional seasonal restrictions would benefit shorebirds. The additional bans and restrictions on visitor use would have an adverse impact to visitors that enjoy these activities.

Nauset Spit:The Town of Eastham – The Town of Eastham has recently begun enforcing a town bylaw that prohibits driving on the beach south of Coast Guard Beach, in particular on the last mile of Nauset Spit in Eastham. This approximately 1-mile section of ocean beach and intertidal marsh is prime habitat for breeding, feeding and sheltering shorebirds. Up until this current enforcement effort, the area had a high volume of ORV use and recreational activity, especially at the distal tip. This enforcement effort reduces the volume of human activity on this 1 mile of beach, therefore having an adverse impact on recreationalists. However this will reduce disturbance and displacement to breeding, feeding and sheltering shorebirds and prevents negative impacts to the beach ecosystem (see above impacts to wrack and vegetation). This section of beach supports several pairs of nesting piping plover as well as least terns and other beach-dependent species. The distal tip is an important resting and feeding area for thousands of migrating shorebirds, most notably the federally endangered roseate tern and federally threatened red knot. The continued enforcement of the Eastham town bylaw and resultant lack of vehicles will benefit these special status species.

Town of Orleans Piping Plover Habitat Conservation Plan (HCP) (2015) - US Fish and Wildlife Service has permitted the Town of Orleans to increase access for over-sand vehicles (OSV) on Nauset Beach South when unfledged piping plover chicks are present on this section of beach. The town will take steps to avoid "take" and make up for effects to plover chicks. The Service has issued a three-year incidental take permit under the Endangered Species Act, which after July 15 authorizes the passage of 180 self-escorting vehicles past two broods of piping plovers (up to eight chicks) within each of two 2-hour periods, each day. In addition, the town has proposed mitigations to offset these actions including nonlethal predator management, public outreach and education programs, and off-site management and/or monitoring to contribute to a conservation fund managed by the Massachusetts Division of Fisheries and Wildlife to increase productivity of piping plovers on State beaches through selective predator management. As outlined in the Orleans's HCP, according to MassWildlife National Heritage and Endangered Species Program (NHESP), the state and federal governments do not anticipate receiving more than two incidental take permits in Massachusetts for 2015, i.e., the town of Orleans and the national seashore. Although no other permit applications have yet been filed, it is likely that if the Town of Orleans is successful with its habitat conservation plan, more towns would follow in the future.

As a result of the Orleans HCP, up to 180 vehicles/day will have access to drive on roughly four miles of beach that in years past was closed to vehicle access when there were unfledged shorebird chicks on the beach. This will have a beneficial effect on recreationalists. Potential impacts include increased levels of displacement and disturbances to feeding and resting adults and chicks, and harming, harassing and killing of up to eight piping plover chicks. If least terns nest in this area, they would also likely be affected by the increase in vehicle activity and human presence on these beaches.

AFFECTED ENVIRONMENT AND IMPACT ANALYSIS

SHOREBIRDS' AFFECTED ENVIRONMENT

This section describes the existing conditions with regard to the special status shorebirds that are the focus of this management plan, This description also incorporates the likely effects of climate change on the affected environment of these shorebirds.

Piping Plover (Federally Threatened, State Threatened)

The national seashore comprises a portion of the New England Recovery Unit as described in the *Piping Plover Recovery Plan* (USFWS 1996). This regional recovery unit has exceeded (or been within three pairs of) its 625-pair abundance goal (or minimum desired subpopulation size recommended for long-term viability of the species in this recovery unit) since 1998, attaining a post-listing high of 865 pairs in 2012 (USFWS 2015) (table 2), but has not yet reached the productivity goals or other delisting criterion. Approximately 36-7% of the Atlantic coast population of piping plovers (676 of 1,884 pairs in 2012 and 861 of 1,1,779 pairs in 2014) and over 77-8% of piping plovers in the New England Recovery Unit (676 of 865 pairs in 2012 and 663 of 861 pairs in 2014) nest in Massachusetts (USFWS 2015) (table 2). The national seashore accounts for approximately 14.4% of the number of pairs in Massachusetts (85 of 591 pairs in 2010).

For the five-year period ending with 2014, the average productivity for piping plover at the national seashore was 0.84 chicks fledged/pair/year, which is the second lowest it has been at the seashore since 1989 (with 2013 being the lowest). Since 2000, the five-year annual productivity has narrowly reached the recovery goal four times in the past 15 years (table C-1, appendix C). When viewed over a 20-year period (1995–2014), the five-year weighted average annual productivity has declined significantly by 0.0426 chicks/pair/year (p < 0.0001, $F_{1,18} = 36.14$, $r^2 = 0.6675$) (figure C-2, appendix C). The number of nesting pairs within the national seashore has not drastically changed in recent years (68 to 99 pairs from 2001–2014) however, productivity is in great decline (trending downward with 25-year lows of 0.30 chicks fledged/pair in 2012, 0.54 chicks fledged/pair in 2013 and 0.76 chicks fledged/pair in 2014) and the USFWS recovery goal of a five-year average annual productivity of 1.5 fledged chicks/pair/year is not being achieved. This statistically significant negative trend of productivity is driven by high levels of predation on national seashore beach habitats, particularly by American crows, Eastern coyotes, and red fox (NPS 2014 Shorebird Monitoring and Management, Cape Cod National Seashore Annual Report. Wellfleet, MA).

TABLE 2. REGIONAL AND NATIONAL PIPING PLOVER ABUNDANCE AND DISTRIBUTION FROM 1998 TO 2015

						Pairs												
	1998	1999	2000	2001	2002	2003	2004	2005	2006	2007	2008	2009	2010	2011	2012	2013	2014	2015
Maine	60	56	50	55	66	61	55	49	40	35	24	27	30	33	42	44	50	62
New Hampshire	5	6	6	7	7	7	4	3	3	3	3	5	4	4	6	7	6	8
Massachusetts	495	501	496	495	538	511	488	467	482	558	566	593	591	656	676	666	663	687
Rhode Island	46	39	49	52	58	71	70	69	72	73	77	84	85	86	90	92	91	99
Connecticut	21	22	22	32	31	37	40	34	37	36	41	44	43	52	51	45	51	62
New England Recovery Unit	627	624	623	641	700	687	657	622	634	705	711	753	753	831	865	854	861	918
New York / New Jersey Recovery Unit	338	350	401	431	507	530	519	485	538	586	554	542	498	429	463	397	378	411*
Southern Recovery Unit	203	182	183	208	209	203	245	300	321	333	331	302	06	294	377	358	354	362
US Total	1,168	1,156	1,207	1,280	1,416	1,420	1,421	1,407	1,493	1,624	1,596	1,597	1,557	1554	1705	1609	1593	1691*
Atlantic Coast Total	1,379	1,392	1,437	1,530	1,690	1,676	1,658	1,624	1,749	1,890	1,849	1,849	1,782	1763	1884	1793	1779	1870*

(Source: USFWS 2015)

Note: The Southern Recovery Unit region includes Delaware, Maryland, Virginia, North Carolina, and South Carolina. The difference between the US Total and the Atlantic Coast Total is the addition of the number of pairs from eastern Canada (not shown).

*Preliminary estimates

Note: The Southern Recovery Unit region includes Delaware, Maryland, Virginia, North Carolina, and South Carolina. The difference between the US Total and the Atlantic Coast Total is the addition of the number of pairs from eastern Canada (not shown).

This page intentionally left blank

Roseate Tern (Federally Endangered, State Endangered)

The Northwest Atlantic roseate tern population is listed as endangered by the US Fish and Wildlife Service and the Massachusetts Department of Fish and Wildlife and has experienced a 25% population decline since 2000, with fewer than 3,100 adult breeding pairs remaining (USFWS 2010). Approximately 90% of the Northwest Atlantic population is concentrated at just three nesting colonies at Great Gull Island, New York (1,413 pairs); Bird Island, Marion, Massachusetts (708 pairs); and Ram Island, Mattapoisett, Massachusetts (588 pairs) (2009 peak period estimates) (USFWS 2010). The only other nesting colonies in Massachusetts are at Penikese Island (43 pairs in 2009) and Monomoy National Wildlife Refuge (South Monomoy and Minimoy Island) in Chatham (45 pairs in 2007) (USFWS 2010).

Although roseate terns have not nested at the national seashore since 2001, the available habitats represent some of the most important staging and roosting areas for roseate terns on Cape Cod (Hadden 2001; Trull et al. 1999). Earlier studies by Trull et al. (1999) identified 20 sites around Cape Cod where roseate terns (and common terns) staged during daylight hours between mid-July through mid-October with some sites supporting thousands of roseate terns (figure 4). Current data suggest that the entire northwest Atlantic breeding population of roseate terns may be staging in southeastern coastal Massachusetts. Large flocks of greater than 1,000 terns (consisting of high percentages of roseate terns) are commonly seen at the Hatches Harbor Complex, Nauset Marsh Complex, Race Point North, and Race Point South. High counts and banding studies show that potentially 63% to 93% of all roseate terns (adults and juveniles) are present simultaneously at sites within the national seashore during August to September (best estimate by Massachusetts Audubon and J. Spendelow [USGS] based on data provided in NHESP 2011 report and Jedrey et al. 2010).

Additionally, recovery goals for the roseate tern are not being met. One possibility for this lack of population recovery may be that they are experiencing post-fledgling survival limitations while they feed and rest during migration at the national seashore. To test this theory, a detailed, NPS-funded, three-year study on the importance of the national seashore to staging roseate terns began in 2014. This study further investigates work done by Massachusetts Audubon and US Geological Survey on the geographic and temporal variation in staging site use by roseate terns within the national seashore, quantify the rates and types of disturbances that staging terns encounter, and documents any effects that disturbances might have on roseate tern behavior.

Red Knot (Federally Threatened)

The red knot has recently been listed as a threatened species under the Endangered Species Act, critical habitat designation is currently being proposed and evaluated by the US Fish and Wildlife Service. Red knots are species of highest priority for the North Atlantic region under the *U.S. Shorebird Conservation Plan - North Atlantic Regional Shorebird Plan* (Clark et al. 2000) and are recognized as a migratory target species of greatest conservation need in the Massachusetts 2005 Comprehensive Wildlife Conservation Strategy (MADFW 2006). The North Atlantic region is important for red knots during both spring and fall migrations. Red knots occur during fall migration (mid-July through September) throughout Massachusetts. Major fall stopover areas include: Third Cliff in Scituate, Plymouth Beach, Duxbury Beach, Monomoy National Wildlife Refuge, South Beach in Chatham, and Nauset Marsh in Eastham (MADFW 2006).

The national seashore provides important staging and foraging habitat for red knots. From 2008 through 2010, flocks of 350–1,000 red knots were recorded on stretches of ocean beach within the administrative boundary of the national seashore including North Pleasant Bay (encompassing beach and flats from Sampson Island down to the south end of North Beach Island) and South Pleasant Bay (encompassing beach and flats of South Beach) from July through October

(Harrington et al. 2010; unpublished field observations USFWS, Eastern Massachusetts NWR Complex, MA).

In addition, through formal and informal observations, the greatest numbers of red knots have historically been observed at Coast Guard Beach in Eastham and within Nauset Marsh, although over the past three years, hundreds have been observed along the ocean beach in Truro (Armstrong area within Race Point South). In 2000, 360 red knots were recorded at Coast Guard Beach in Eastham (Hadden 2001), and in 2012, 200 red knots were observed foraging throughout sections of Race Point South for two weeks in August. In 2013, red knots were observed in Nauset Marsh in August and September, with a high of 326 individuals recorded on August 18 (2013 MAS, unpublished field observations) and 200 individuals were observed at Armstrong on August 22 (National Seashore 2013). In 2014, 100 to 120 red knots were regularly observed at Coast Guard Beach in Eastham and a flock of 35 were regularly observed at Race Point. In addition, as part of a long-term study to identify important migration stop-over sites throughout Cape Cod and on their wintering grounds, scientists from the US Fish and Wildlife Service captured and affixed tracking devices to five red knots at Coast Guard Beach in Eastham.



(Source: USFWS 2010, originally prepared by E. Jedrey of the Coastal Waterbird Program of the Massachusetts Audubon Society)

FIGURE 4. ROSEATE TERN STAGING SITES IN SOUTHEASTERN COASTAL MASSACHUSETTS, INCLUDING CAPE COD NATIONAL SEASHORE. SITES INCLUDED 1,000 OR GREATER MIXED TERNS PRESENT WITH A LARGE PERCENTAGE OF ROSEATE TERNS ON A REGULAR BASIS DURING THE POST BREEDING PERIOD

[Note: Green outline depicts the national seashore boundary.]

Least Tern (USFWS Conservation Concern, State Special Concern)

The least tern is listed by the Massachusetts Department of Fish and Wildlife as a species of special concern and as a bird of conservation concern by the US Fish and Wildlife Service. The *North American Waterbird Conservation Plan* lists the least tern as a species of high concern (Kushlan

et al. 2002). Regionally, the breeding population of least terns increased from the 1970s to the 1990s from an estimated population of 15,190 in the 1970s to 16,018 in the 1990s (MANEM 2006). Least terns in Massachusetts increased from 1985 through 2001, declined for several years and then increased sharply after 2006. From 1985 to 2001, the population size in Massachusetts declined subsequently, and increased sharply after 2006. Since 1985, numbers have ranged from 2,109 to 4,309 pairs with a mean of 2,914 pairs (Mostello 2013).

In 2013, Massachusetts provided habitat for over 40% of the total 8,854 pairs of least terns from Virginia to Maine (K. O'Brien, pers. comm. USFWS 2014). It must be emphasized that because initial counts were often performed with inferior survey techniques and less inclusive survey coverage area early increases in observed numbers do not necessarily indicate increasing populations (Thompson et al. 1997). Furthermore, because least terns are relatively long-lived, the effect of poor productivity on population status is delayed. Thus, annual reproductive success is just as critical an indicator of least tern population stability as annual numbers of individuals counted (Thompson et al. 1997).

In the mid-1970s through 1980s, the number of nesting pairs of least terns at the national seashore generally ranged from 200 to 600 pairs. Over the past 10 years (2005–2014), the number of nesting pairs of least terns has fluctuated with 2014 being the lowest with 77 pairs to a high of 268 in 2011. In 2014, the number of nesting least terns within the national seashore declined by nearly half compared to 2013 (77 and 136, respectively). Productivity has varied at the national seashore but has generally been poor with less than one chick fledged/pair. Since 2002, productivity has been less than 0.45 chicks fledged/pair (for example in 2014, only 7 chicks fledged from 77 nesting pairs (0.09 chicks fledged/pair). This low productivity within the national seashore is due primarily to intense predation on eggs and chicks, mainly by coyotes.

Common Tern (State Special Concern)

The common tern is listed by the Massachusetts Department of Fish and Wildlife as a species of special concern. From 1985 to 2003, common tern numbers rose fairly steadily in Massachusetts. Since then, however, the population seems to have stabilized (with the exception of 2012) at about 16,000–17,000 pairs. Since 1985, population size has ranged from 6,483 to 16,760 pairs (mean, 12,643 pairs). In 2013, 16,336.5 pairs of common terns nested at 28 sites in Massachusetts. The South Monomoy Island common tern colony (7,526 pairs) dwarfed all other colonies in the state. The next-largest colony was Ram Island (3,525 pairs), Bird Island (2,500 pairs), and Plymouth Beach (1,026 pairs) (Mostello 2013).

Over the past 10 years at the national seashore, a few common tern pairs (<10) have nested within or near least tern colonies at Jeremy Point, Coast Guard Beach in Eastham, Race Point North, and Wood End but the majority of nesting has historically occurred on New Island, Orleans (in 1999, 2,176 pairs nested on this small island). This number sharply declined by over 50% in both 2000 and 2001 (to 1,078 and 495 pairs, respectively) and productivity was low due to intense egg predation from coyotes, gulls, striped skunks, and ants. In 2002, for the first time in 20 years, common terns did not nest on New Island (Peter Trull, pers. comm.). More recently, nine pairs attempted to nest on New Island in 2009, but all nests were lost to predation. From 2009 to 2013, one or two pairs unsuccessfully nested on New Island each year. Common terns did not nest at the national seashore in 2014.

American Oystercatcher (USFWS Conservation Concern)

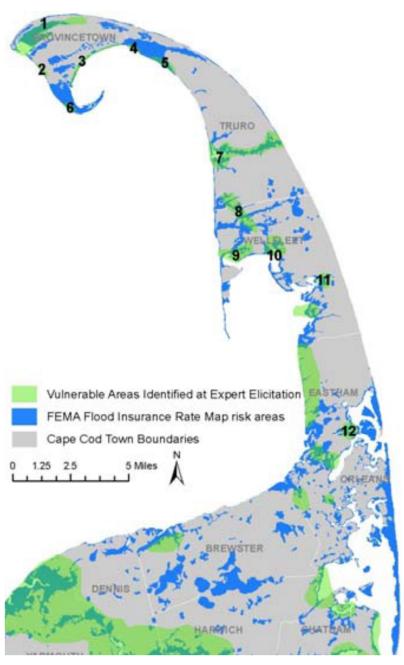
The *U.S. Shorebird Conservation Plan* (Brown et al. 2001) lists the American oystercatcher as a species of high concern with threats during the breeding season (Brown et al. 2001) and is considered by the US Fish and Wildlife Service as a bird of conservation concern in the United States (USFWS 2008a). Although not listed in Massachusetts, the American oystercatcher is recognized in the Massachusetts 2005 Comprehensive Wildlife Conservation Strategy (MADFW 2006) because of its inclusion in the *U.S. Shorebird Conservation Plan* (Brown et al. 2001).

American oystercatchers on the Atlantic and Gulf coasts have a population size of approximately 11,000 birds (Brown et al. 2005). In Massachusetts, a statewide census conducted in 2004 estimated 189 pairs of American oystercatchers at 58 sites, with the largest numbers on Nantucket, Martha's Vineyard, Monomoy National Wildlife Refuge in Chatham, and the Boston Harbor Islands (MADFW 2006). More recent pair numbers in Massachusetts include 185 pairs in 2005, 191 pairs in 2006, 201 in 2007, and 197 in 2008 (Murphy 2010). There are current conservation actions occurring in Massachusetts for American oystercatchers including predator control, monitoring, and human disturbance management (Schulte et al. 2010). At the national seashore, over the last 10 years (2005–2014), a total of 33 American oystercatchers nested, (range = 2-5 nesting pairs/year) with productivity of 0.26 chicks fledged/pair. American oystercatchers have nested at Jeremy Point, Coast Guard Beach (Eastham), and New Island, Orleans. Nesting American oystercatchers are experiencing extremely low to no productivity due to intense predation on eggs and chicks, mainly by coyotes.

INFLUENCE OF CLIMATE CHANGE ON SHOREBIRDS

In July 2010, national seashore staff participated in an expert workgroup to identify areas on Cape Cod, including the national seashore, which are vulnerable to the anticipated impacts of climate change. The consensus-based workgroup evaluated vulnerability of a location based on elevation, susceptibility to erosion, and exposure to storm surges and sea level rise. Figure 5 depicts areas within or adjacent to the national seashore identified as vulnerable areas.

In general, Cape Cod shorebird habitats would be negatively affected by climate change, which is anticipated to affect temperature, precipitation, frequency and intensity of extreme events (storms and drought), and accelerated sea level rise. Piping plovers, terns, and American oystercatchers are obligate coastal species, using low-lying coastal habitats for breeding, feeding, and sheltering. Red knots are obligate coastal species in migration. This makes these shorebirds vulnerable to effects of climate change, particularly sea level rise. Narrowing beaches due to accelerated erosional processes causes flooding and more frequent overwash, which can destroy habitat and nests and result in shorebird mortality (adults and chicks). In rare instances, storms can be beneficial by removing vegetation on beaches, enhancing suitable nesting and roosting habitat for piping plovers, least terns and American oystercatchers.



(Source: Cape Cod National Seashore (CCNS) Climate Change Action Plan [NPS 2010b])

FIGURE 5. AREAS VULNERABLE TO CLIMATE CHANGE IMPACTS IN OR NEAR CAPE COD NATIONAL SEASHORE

As beaches narrow, the lack of dry beach, especially at high tide, forces beachgoers and the highly mobile plover broods to come in close contact with one another, increasing the frequency and probability of human disturbance. Narrow beaches may also funnel predators to hunt in bird nesting area that they may not have encountered on a wider beach. While the specific long-term impacts are difficult to predict, these factors can generally be expected to adversely affect shorebird habitat, and prolong the nesting season (due to re-nesting when nests are lost to storms) which may reduce productivity. In addition, the effects of ocean acidification on shellfish are already manifesting themselves and will magnify up the food web affecting the availability of some food sources. This is potentially serious, since some shorebirds (e.g., American oystercatchers) depend on foraging for shellfish and other marine organisms. In addition, the ability of these shorebirds to adjust to rising sea levels is relatively unknown. The negative effects of climate change are likely to be similar for migrating shorebirds and seabirds such as red knots and roseate terns that rely on these same coastal habitats for resting and foraging during long migrations to South America.

INFLUENCE OF PREDATION ON SHOREBIRDS

The overarching threat to rare shorebirds throughout their range is loss or degradation of habitat; however, predation can also be a major influence on reproductive success and may also remove adults from the population (USFWS 2009a). Ground-nesting shorebirds like piping plover, terns, and American oystercatcher are highly susceptible to predation, due in part to the narrow or eroding coastal habitat where they live; modeling of red fox movements indicated increased nest predation risk for ground-nesting bird species in strip habitats (Seymour et al. 2004). Predation risk also increased in narrow habitats which are sensitive to changes in width by even a few meters (Seymour et al. 2004). There is evidence that barrier beach systems have become unsuitable breeding habitats for ground-nesting species due to human encroachment, habitat destruction, and invasion of mammalian predators (Erwin 1980; Rounds et al. 2004).

Some predator populations in coastal areas have increased to artificially high levels due to range expansion and, in some cases, their ability to adapt and benefit from human-provided foods (e.g., food from human sources, such as food scraps left on the beach or intentional feeding) (NPS 2014). These "subsidized" predators often reach populations beyond the natural capacity of the landscape, and exert unnaturally high levels of predation pressure on many species, including ground-nesting shorebirds (NPS 2014). At the national seashore, Eastern coyotes and other mammals may be attracted to the smells of garbage, food wastes and storage, and food cooking associated with human recreation near shorebird nesting areas. Fish remains left on the beach by fishermen or food scraps left by beachgoers also attracts Eastern coyotes, crows, and gulls to shorebird nesting areas.

Currently in the national seashore, species recovery objectives are not being achieved for piping plover as the five-year weighted average recovery goal has been met only four of 15 years and there is a statistically significant negative trend of productivity driven by high levels of predation on national seashore beach habitats, particularly by American crows, Eastern coyotes, and red fox. Nesting least terns and American oystercatchers are also experiencing extremely low to no productivity due to intense predation on eggs and chicks, mainly by coyotes. This trend has accelerated in recent years, as follows:

- (1) In 2014, 70% of piping plover nest loss within the national seashore was due to predation and from 2005 through 2014, the leading cause of nests lost to predation has been to American crows (42%), unknown predator (unable to identify species) (27%), and Eastern coyotes (23%) (nests lost to unknown predators were instances where wind and rain prevented predator identification via tracks in the sand).
- (2) In 2013, only two least tern chicks fledged from 136 nesting pairs (0.01 chicks fledged/pair), in 2014, only seven chicks fledged from 77 nesting pairs (0.09 chicks

fledged/pair), and predator tracks of Eastern coyote and American crow were observed daily throughout the least tern colonies.

(3) In 2013, 10 American oystercatcher nests were recorded with four lost to Eastern coyote predation, four lost to overwash, and two lost to unknown causes, there was no productivity. In 2014, two pairs of American oystercatchers nested at the national seashore; a total of four nests were laid, Coyote predation was the main cause of egg and likely chick loss, there was no productivity. The last American oystercatcher nest that successfully hatched and fledged chicks was in 2008.

SHOREBIRDS IMPACT ANALYSIS

METHODOLOGY

Impacts on special status species of shorebirds are based on one or more the following criteria: (1) the known or likely occurrence of the species or its preferred habitat within the national seashore; (2) use of the national seashore habitat for breeding (i.e., courtship, territorial displays, nesting) and fledging behavior; and/or (3) use of the national seashore habitat for feeding or sheltering (i.e., resting or staging behavior during migration).

Generalized categories of effects and types of actions analyzed herein include: (1) changes in using symbolic fencing on approximately 27 miles (of national seashore beach (with exclusion of selected life-guarded beaches), ORV corridor, Pole Line Road/Inner Dune Route, and at parking lots; (2) changes due to use of flexible management (reduced protection for a few nesting pairs of piping plovers on high-visitor use areas); (3) changes due to use restrictions and closures (seasonal closures of recreation on habitat used by breeding, feeding, or sheltering shorebirds); (4) changes due to application of education and outreach (website, visitor center, pamphlets/flyers, field signs); and (5) changes in the management of predator impacts (shorebird productivity and the recent decline of nesting pairs, reduced length of nesting/fledging season).

Resource-specific context for assessing impacts of alternatives to special status shorebirds includes:

These species are protected by international, federal, and state laws, meaning that their protection is significant on an international, national, regional, and local scale.

NPS *Management Policies 2006* and Director's Order 77: *Natural Resource Protection* directs the National Park Service regarding protected species management in park units.

The presence of special status shorebird species is an important component of the visitor experience.

Maintaining the integrity of listed species habitat is important because the habitats are rare and vital to beach-dependent shorebirds.

IMPACTS OF ALTERNATIVE A: NO ACTION

Under alternative A, there would be no changes in shorebird management; therefore, existing trends would be expected to continue. Annual and five-year average productivity of nesting shorebirds in the national seashore would likely fluctuate but would be expected to remain low and the generally declining trend in productivity would likely continue.

Cumulative Impacts. Alternative A does not result in any changes to existing conditions for shorebirds; therefore, there are no cumulative impacts.

Conclusion. Alternative A would continue current management actions with regard to shorebirds in the national seashore. There would be no changes in the existing conditions of shorebirds and shorebird productivity; therefore, current trends would continue.

ALTERNATIVE B: INCREASED PROTECTION AND FLEXIBLE MANAGEMENT PLUS ADDITIONAL MANAGEMENT OF PREDATOR IMPACTS (NPS PREFERRED

ALTERNATIVE)

Alternative B would implement an integrated, comprehensive, and adaptive management plan to conserve special status shorebird species. This approach would include, among other measures, managing predator impacts through lethal, selective predator removal, as needed. This alternative combines some additional recreational use restrictions related to shorebird management and protection with additional recreational opportunities offered.

Under alternative B, less of the life-quarded beaches would be symbolically fenced (portions or all of the six life-guarded beaches and up to 7,052 feet under alternative B compared to four life-guarded beaches and 3,960 feet under alternative A). The use of flexible management could be increased to five pairs with a reduced buffer at life-guarded beaches, parking lots, and Pole Line Road and Inner Dune Route. These changes are proposed to provide more consistent recreational opportunities at these high use locations. Shorebirds may arrive in these high use areas and nest prior to peak visitation season (beginning in June). As visitors arrive, the nesting shorebirds can be disturbed and displaced causing the pair to abandon nests and relocate to an area of beach with fewer disturbances. If this first nesting attempt fails, piping plovers will re-nest up to six times during the breeding season. Although re-nests provide additional opportunities for the birds to successfully hatch and fledge chicks, re-nesting causes an energetic strain on adults and prolongs the nesting season. In addition, nests laid later in the season, often result in lower productivity due to increased predator pressures (i.e., loss of eggs and chicks) because predators are not only looking for food to feed themselves, but also for their offspring. There would also be an increased likelihood of disturbance and displacement to the adults, eggs, and chicks due to higher visitation to the park during the peak summer season.

Flexible management would be increased to five pairs of piping plovers on selected life-guarded beaches, parking lots, Pole Line Road, and Inner Dune Route. The increased flexible management and excluding symbolic fencing from life-guarded beach areas (longer unprotected beach segments as compared to alternative A) would result in less potential habitat available to support breeding, feeding, or sheltering shorebirds, and potentially increased nest abandonment in these areas. Because no or very few fledglings would likely be produced on the six life-guarded beaches, there would be little or no contribution to least tern populations or to recovery goals for piping plover.

ORVs can have adverse effects to piping plovers and other ground-nesting shorebirds, including crushing eggs and chicks, degrading habitat, disrupting normal behavior patterns, crushing wrack into the sand (making it unavailable as cover or a foraging substrate), creating ruts (can trap or hinder movements of chicks), preventing habitat use that is otherwise suitable, decreasing brood foraging behavior, and killing vegetation. Increasing the width of the ORV corridor where the beach is wide enough to accommodate the corridor is anticipated to have a minimal to no adverse effect on shorebirds. "Drive through only" corridors would need to meet additional restriction or corridors may be temporarily closed, which would benefit nesting shorebirds through reduced encounters.

Under alternative B, the national seashore would continue using nonlethal methods of reducing predator impacts including predator exclosures (as described in alternative A to protect piping plover nests) plus electric fencing (primarily to protect terns) where practical as methods to reduce predation on nesting adults, chicks, and eggs from predators. However, predator exclosures cannot be used for terns or American oystercatchers and do nothing to protect piping plover chicks after they leave the safety of the exclosure and have inherent risks (adult piping plover mortality, nest abandonment, and predators keying in on exclosures, etc.).

Under alternative B, experienced USDA APHIS Wildlife Services staff would lethally remove individual predators on sections of beach with historically high shorebird activities that are experiencing low productivity due to predation. The specific predator species, number of individuals

removed, and locations of removal would likely vary year to year according to the results of monitoring data collected in the previous years and during the current nesting season. This would result in increased adult and egg survival, less nest abandonment, greater chick survival, likely a shorter nesting season (due to less re-nesting), and greater contribution to special status shorebird species productivity and recovery (see appendixes C and D).

Lethal selective predator management leads to higher productivity for shorebird populations as reported in detail in appendix D, supported by research from several managed shoreline habitats in the region. For example, Parker River National Wildlife Refuge, on Plum Island in Newburyport, Massachusetts, manages breeding piping plover populations on approximately 6 miles of refuge beach. The refuge contracted with USDA APHIS from 2008 to 2010 to conduct three years of predator control. Following these three years of predator management predation events reached an all-time low, with zero nests being depredated and chick survival climbing to 75%. In 2011–2012, when the refuge discontinued predator management, the probability of nest depredation increased and chick survival decreased (Pau 2014) (figure D-1).

The US Fish and Wildlife Service conservatively estimates that in areas where selective predator removal is implemented, the long-term average productivity of special status shorebird species could increase by 20% (USFWS 2010). In addition, the US Fish and Wildlife Service, which administers the Endangered Species Act, recommends that selective predator removal be a component of the national seashore's future management plan to offset potential reduction in productivity of the flexible management program (5/2010 CCNS BO).

Under alternative B, the national seashore staff would evaluate a variety of options to enhance trash management beyond the NPS carry-in/carry-out policy as presented under alternative A. Enhanced refuse management that reduces or eliminates garbage discarded on beaches or is otherwise accessible to predators, would result in fewer predators foraging in shorebird nesting habitat and may increase the potential for fledging chicks, helping to increase levels of annual and five-year average productivity for shorebirds within the national seashore.

Under alternative B, pet closures would occur earlier and longer on more selected beaches than described under alternative A. In addition, Hatches Harbor (including the marsh and spit) and sections of Herring Cove would be closed to pets from April 1 through October 15 (dates may be earlier or later reflecting shorebird arrival/departure annually) when breeding, feeding, and sheltering shorebirds are observed. Pets (leashed and unleashed) cause a predator escape behavior by shorebirds (see appendix C). A Cape Cod study (USFWS 1996) determined that piping plovers were disturbed by pets at approximately 150 feet; plovers reacted by moving approximately 185 feet from pets. In 2014, there were 597 incidents of dogs off-leash documented by national seashore shorebird staff. Closing or otherwise restricting beach and shoreline access to pets would prevent adults, eggs, and chicks from being eaten and adult birds from flushing off nests, exposing eggs and chicks to the elements, which can cause death, abandon nest sites, and flush from resting and foraging sites. These management actions would help to increase annual and five-year average productivity for shorebirds within the national seashore over current levels, contribute to the recovery goals for piping plover and other special status species, help to increase post-fledging survival, and help shorebird flocks be better prepared by allowing them to rest and feed, increasing their fitness and chances for survival during long migratory flights.

Restrictions on aerial recreation activities under alternative B would be the same as under the noaction alternative, and thus the impacts would be the same.

Under alternative B, additional restrictions would be implemented to provide additional protection for staging and migrating shorebirds. Historically important migratory bird staging and feeding areas, the marsh side of Hatches Harbor, and the northern tip of Herring Cove, and some narrow sections of beach, channels, and mud flats would be closed to pedestrians and boats resulting in less

disturbance to migrating shorebirds. In addition, these restrictions could also occur on other beaches when concentrations of more than 100 staging and migrating shorebirds are regularly present. Temporary closures of bay, spits, mud flats, and ocean beach sections to pedestrians and boats from July 15 through October 15 would likely result in less shorebird displacement from this habitat. Pedestrians and boaters are perceived as threats by shorebirds (see appendix C); therefore, the reduction in disturbance related to these management actions under alternative B would allow birds to feed and rest, positively affect energy conservation (fitness for migration and successful overwintering), allow feeding of young, protect cohesion of family groups, increase survival of young helping to increase post-fledging success, and enhance the ability of sites to support shorebirds staging for migration

Cumulative Impacts. Actions outside the national seashore and within the surrounding region that would have an effect on shorebirds include the Cape Cod Master Plan – Water Quality / Restoration: Clean Water Act (section 208), the Herring River Restoration Plan, the *Monomoy National Wildlife Refuge Comprehensive Conservation Plan*, the town of Eastham's enforcement of the ORV ban, and the Town of Orleans Habitat Conservation Plan. The water quality plan and Herring River restoration plan would benefit shorebirds by general improvements in quality and availability of habitat. The comprehensive conservation plan and ORV ban would also have beneficial effects to the shorebirds. The Habitat Conservation Plan would adversely affect a small number of shorebirds through incidental take as a result of opening additional beach to ORV use. Together, the impacts of these other actions are likely to be beneficial, as the general habitat improvements would outweigh the incidental take. Alternative B would contribute both very localized adverse impacts at high use areas, and seashore-wide beneficial impacts. In conjunction with the impacts of these other actions, the overall cumulative impacts would be beneficial, with alternative B contributing a beneficial increment due to increased productivity of nesting shorebirds and post-fledging survival of staging/migrating shorebirds.

Conclusion. Overall, alternative B would greatly benefit shorebird populations in the national seashore. The number of nesting shorebirds and their annual and five-year weighted average productivity would be expected to increase and reverse the current declining trend (as described in appendix C) due mostly to lethal removal of individual or small groups of predators foraging in nesting areas (i.e., American crows, Eastern coyotes, and red fox) by experienced USDA APHIS Wildlife Services staff. Hence, piping plover productivity would likely equal or exceed USFWS recovery goal of a five-year average annual productivity of 1.5 fledged chicks/pair/year and lead to increased levels of annual recruitment.

Similarly, productivity of least terns (77–371 nests/year from 2002–14) and American oystercatchers (2–5 nests/year from 2002–2014) would be expected to increase greatly above the current very low levels (0.01-0.089 [2002–2014, table C-8] 0-1.0 [2002–2014, table C-10]), respectively. Shorebird nesting/fledging season may be shortened due to lethal selective predator management (i.e., reducing the need for adult pairs to renest due to predation of eggs and chicks). Chicks that fledge earlier in the season will also have a longer time to prepare for migration (gain fat reserves, build stronger flight muscles) for their migration in late summer which would increase survival of these first year birds.

Alternative B would also contribute a noticeable beneficial increment to cumulative impacts in combination with other efforts to increase protection of shorebirds and enhance shorebird habitat.

Alternative B would result in substantial beneficial impacts on shorebirds due to a reversal in the current productivity decline for nesting shorebirds, and reduced disturbance to migrating and staging shorebirds. These management actions maintain the integrity of the species and their habitat and increase protection on a regional and local scale.

IMPACTS OF ALTERNATIVE C: CURRENT MANAGEMENT ACTIONS PLUS ADDITIONAL MANAGEMENT OF PREDATOR IMPACTS

Under alternative C, current management guidance and actions, as described under alternative A, would remain in place with two additions:

- the options to use electric fencing and selective lethal predator management a described under alternative B
- 2. total ban on kiteboarding/kitesurfing throughout the national seashore.

There would be no change in existing conditions with regard to disturbance and reduced productivity of nesting shorebirds at the lifeguarded beaches and along the ORV corridor, as there would be no changes in management actions in these areas. However, alternative C would increase protection of breeding, feeding, and resting shorebirds over alternatives A and B because of the additional restrictions on aerial activities. This would be expected to benefit the health and productivity of both nesting and migratory shorebirds, which may help offset some of the adverse impacts experienced at the high-visitation areas.

Alternative C would not provide as much protection to migrating and staging shorebirds as alternative B because it does not include the additional restriction on pedestrians, boaters, and pets. However, alternative C would be nearly as effective at increasing the national seashore annual and five-year average productivity for shorebirds, reducing or eliminating the amount of decline, and likely meeting the recovery goals for the piping plover because it would provide the same level of control on the impacts of predation.

Cumulative Impacts. Actions outside the national seashore and within the surrounding region that would have an effect on shorebirds include the Cape Cod Master Plan – Water Quality/Restoration: Clean Water Act (section 208), the Herring River Restoration Plan, the *Monomoy National Wildlife Refuge Comprehensive Conservation Plan*, the town of Eastham's enforcement of the ORV ban, and the Town of Orleans Habitat Conservation Plan. The water quality plan and Herring River restoration plan would benefit shorebirds by general improvements in quality and availability of habitat. The comprehensive conservation plan and ORV ban would also have beneficial effects to the shorebirds. The Habitat Conservation Plan would adversely affect a small number of shorebirds through incidental take as a result of opening additional beach to ORV use. Together, the impacts of these other actions are likely to be beneficial, as the general habitat improvements would outweigh the incidental take. Alternative C would contribute seashore-wide beneficial impacts. In conjunction with the impacts of these other actions, the overall cumulative impacts would be beneficial, with alternative C contributing a beneficial increment due to increased productivity of nesting shorebirds through increased predator management.

Conclusion. Overall, alternative C would result in greater beneficial effects to national seashore shorebirds than alternative A because of additional protection due to restrictions on aerial activities and increased productivity due to lethal selective predator management (reducing predator impacts and the need for adult pairs to renest due to predation of eggs and chicks). Chicks that fledge earlier in the season will also have a longer time to prepare (i.e., gain fat reserves, build stronger flight muscles) for their migration in late summer which would increase survival of these first year birds. Alternative C would not provide as much overall protection of shorebirds as alternative B but would likely be as effective in increasing the national seashore annual and five-year average productivity and annual number of nesting pairs for shorebirds in most years, reduce or eliminate the amount of decline, and likely meet the recovery goals for the piping plover. These benefits would be substantial

in the context of recovery goals and would maintain the integrity of the species and their habitat and increase protection to nesting shorebirds on a regional and local scale.

IMPACTS OF ALTERNATIVE D: MAXIMUM SHOREBIRD HABITAT PROTECTION

Under alternative D, all historic shorebird use areas (for breeding, feeding, and sheltering) and other priority habitats including entire sections of beaches (i.e., from bluff toe to waterline along approximately 27 miles) would be closed for all visitor use during the shorebird season (from March 15 to October 15) except for the six sections of life-guarded beach and associated parking lots.

Shorebirds would have few to no human, pet, ORV, or boat interactions (disturbance) and as a result would have substantially more access to breeding, feeding, and sheltering habitat, may have higher rates of successful first-nesting attempts, may have increases in the annual number of nesting pairs and productivity, and would exhibit much less displacement behavior. Closures to visitors, pets. ORVs, and boats would result in an increase of time spent by shorebirds feeding and sheltering prior to staging for migration. Closures would also result in less injury or death to shore birds from encounters with ORVs and pets. In addition, there would be reduced food left on beaches and visitors actively feeding wildlife (such as gulls, crows and Eastern Coyotes). Shorebirds would benefit from these actions; however, the benefits to nesting shorebirds may be offset and ultimately negated by losses due to predation. With little human presence to frighten them away, predators that forage on beach habitat will likely spend more time hunting, especially those that selectively prey on shorebird nests, and some predators may key in on nesting areas and protective structures. As a result, alternative D is not likely to change current trends in shorebird productivity because the continued levels of predation would likely result in maintaining current or possibly decreasing levels of annual and five-year average productivity, continuing shorebird decline within the national seashore, and not achieving recovery goals for piping plover and other special status species.

The shorebird staff would install predator exclosures around some piping plover nests and tern shelters as presently occurs under alternative A. Installation of predator exclosures around piping plover nests would provide protection for eggs but does not protect the precocial chicks as they leave the safety of the exclosure. Exclosures also have inherent risks that can contribute to nest failure such as adult piping plover mortality, nest abandonment, and predators keying in on exclosures, plus terns and American oystercatchers do not tolerate exclosures, so this method would not provide any protection for these species.

Cumulative Impacts. Actions outside the national seashore and within the surrounding region that would have an effect on shorebirds include the Cape Cod Master Plan – Water Quality/Restoration: Clean Water Act (section 208), the Herring River Restoration Plan, the Monomov National Wildlife Refuge Comprehensive Conservation Plan, the town of Eastham's enforcement of the ORV ban, and the Town of Orleans Habitat Conservation Plan. The water quality plan and Herring River restoration plan would benefit shorebirds by general improvements in quality and availability of habitat. The comprehensive conservation plan and ORV ban would also have beneficial effects to the shorebirds. The Habitat Conservation Plan would adversely affect a small number of shorebirds through incidental take as a result of opening additional beach to ORV use. Together, the impacts of these other actions are likely to be beneficial, as the general habitat improvements would outweigh the incidental take. Actions outside the national seashore and within the surrounding region that would have an effect on shorebirds include dog regulations, ORV use, aerial recreation opportunities, the Cape Cod Master Plan – Water Quality / Restoration: Clean Water Act section 208, the Monomoy National Wildlife Refuge Comprehensive Conservation Plan, and the Town of Orleans Habitat Conservation Plan. The impact of alternative D in conjunction with the impacts of these other actions would result in both beneficial and adverse cumulative impacts on shorebirds

over a long time period. Alternative D would contribute imperceptible adverse and beneficial increments to the overall cumulative impact because productivity of shorebirds, due to predation, is not anticipated to greatly vary from current conditions.

Conclusion. Overall, alternative D would reduce human disturbance and shorebird displacement, and protect shorebird habitat to the highest level, both within the national seashore and to regional populations, of any of the alternatives. This would result in substantial benefits to both nesting and migrating shorebirds through better body condition because shorebirds can feed, rest, and breed with relatively little disturbance. This would likely result in some increase in shorebird productivity throughout the general population. However, it is unlikely that the overall declining trend in productivity could be reversed through protection, alone. The primary driver of the downward trend in shorebird productivity and failure to meet recovery goals seen in recent years is the impacts of unnatural levels of predation, even with recreational restriction and habitat protection measures in place which reduce disturbance to nesting birds. Therefore, without effective controls on predation, it is unlikely that alternative D would substantially reverse the current decline in annual and five-year average productivity because the measures to increase protection of shorebirds would not reduce the losses to predation; indeed, there is some potential for predation to increase because of the lack of human presence to frighten predators away. Thus, while the benefits of alternative D would be substantial in the context of federal and NPS policies for protecting and managing shorebirds, the adverse impacts would also be substantial because we would not expect to meet or exceed recovery goals.

CHAPTER 3: AFFECTED ENVIRONMENT AND ENVIRONMENTAL CONSEQUENCES

PREDATOR SPECIES AFFECTED ENVIRONMENT

Predators that use the habitats of the national seashore seasonally or year-around are diverse and include carnivorous and omnivorous species of mammals and birds (NPSpecies Database 2014). A few predators are relatively sedentary with small home ranges, but most are mobile and forage in moderate to large sized areas encompassing several habitats. Predator species discussed in this environmental assessment include those capable of capturing or feeding on shorebird eggs, chicks/fledglings, and adults; they also forage on a variety of additional vertebrate and invertebrate wildlife species, fruits and vegetation, pet food left outdoors, food scraps (including human garbage), and road kills. Additional information describing the range, diet, and habits of mammalian and avian predators in the national seashore, relative to shorebird predation, is summarized by species in the following subsections and detailed in appendix E.

Direct observation and tracking indicates that the predominant predators of nesting shorebirds in the national seashore are currently the American crow, Eastern coyote, and red fox. The USDA estimates that there is an estimated statewide population of 110,000 crows based on the North American Bird Breeding Survey (BBS) data (Rich et al. 2004). Crow populations in Massachusetts are believed to be increasing as data (1996–2007) from the BBS indicate an annual rate increase of 1.2% and data collected during the National Audubon Society (NAS) Christmas Bird Count (CBC) has also shown a general increasing trend since 1966 (see appendix E).

The US Department of Agriculture (2011a) suggested that the statewide population could range from nearly 2,000 coyotes to a high of nearly 4,000 coyotes if coyotes occupy 50% of the land area by using density estimates from Knowlton (1972) (appendix E). A coyote researcher of eastern Massachusetts estimates 200–250 coyotes are likely present on the Cape. The Massachusetts Division of Fish and Wildlife most recently estimated that the coyote population (summer) is approximately 10,000 coyotes statewide, based on reported coyote densities in rural and suburban areas and extrapolated over the state (L. Conlee, pers. comm. 2014). Population trends for Massachusetts provided by Monomoy National Wildlife Refuge (2004) indicate an increasing trend in the coyote population (see appendix E).

The elusive nature of the red fox makes it difficult to determine population estimates. The US Department of Agriculture (2011a) estimated that based on an assumption that red fox occupy 50% of the land area, and the density of red fox is 2.6 fox/mile², the statewide population could be estimated at 10,200 red fox (see appendix E).

Although no population estimates are available for these species within and near the national seashore, field observations and data collected through tracking (animal tracks up to shorebird nests, see appendix C) suggest that local predator populations are robust and growing. This has been attributed to increased availability of human-sources of food on beaches and shorelines. Food sources include food scraps left by visitors on the beaches; direct feeding by visitors of animals that beg, such as gulls; or fish remains left on the beach by fishermen. Human-sourced food supplements the natural food sources of these predators and subsidizes artificially high populations, higher than would likely be supported by natural food sources, alone. There are regulations in place directed at reducing and controlling refuse left by visitors on beaches and other areas of the park, which are published in the Superintendent's Compendium and enforced by park law enforcement staff. The park also conducts year-round refuse management education and techniques in an attempt to minimize human sources of food for predators and scavengers on beaches and shoreline habitats. However, even with regulations and enforcement procedures in place, the success of these measures depends largely on visitor compliance which, to date, has been very low. There is no

CHAPTER 3: AFFECTED ENVIRONMENT AND ENVIRONMENTAL CONSEQUENCES

indication that this will change in the future; therefore, predator populations will likely remain at the current artificially high levels due to the availability of this supplemental food source.

Most predator species can be hunted or trapped within the state. The Massachusetts Department of Fish and Game (MDFG) established legal seasons and bag and possession limits by species. Hunting is permitted in some areas of the national seashore and follows the Massachusetts state hunting regulations, with a few exceptions outlined in the Superintendent's Compendium. The national seashore is in the Massachusetts State Wildlife Management Zone 12 (MDFG 2014).

PREDATOR SPECIES IMPACTS ASSESSMENT

For this analysis, potential effects on predators within the national seashore and adjacent Cape Cod region are based on impacts to predator populations, not individuals. As explained in chapter 1, the NPS *Management Policies 2006* allows for the removal of invasive species and individuals of a native species that pose a threat to other resources. Therefore, the focus of this analysis on predators is on the impacts that the selective removal of individuals may have on the population of that predator as a whole. Impacts are assessed based on the current description of predator species presented above and in appendixes D and E.

Resource-specific context for assessing alternative effects to predator species and individuals includes:

Predators are evaluated using MDFG statewide and Wildlife Management Zone 12 population and life history information for each predator species identified in the existing environment discussion.

Predator species are regulated under state hunting and trapping laws, meaning that their population size and harvest/take is monitored by MDFG statewide by Wildlife Management Zones.

The viability of the species population from the selected removal of an individual predator.

IMPACTS OF ALTERNATIVE A: NO ACTION

Under alternative A, there would be no changes in current management actions with regard to predators on shorebirds. Therefore, alternative A would have no impacts on predators or predator populations.

Cumulative Impacts. Alternative A would have no impacts on predators; therefore, there are no cumulative impacts.

Conclusion. Alternative A would continue current management actions with regard to mammalian and avian predators that prey on shorebirds in the national seashore. There would be no changes; therefore, alternative A would have no impacts on predators or predator populations. Because alternative A would have no impacts, there would be no cumulative impacts.

IMPACTS OF ALTERNATIVE B: INCREASED PROTECTION AND FLEXIBLE MANAGEMENT PLUS ADDITIONAL MANAGEMENT OF PREDATOR IMPACTS (NPS PREFERRED ALTERNATIVE)

Under alternative B, management of predator impacts would include the current nonlethal methods and techniques described under alternative A with the addition of nonlethal electric fencing (mostly installed around portions of tern nesting colonies) to discourage larger mammals from entering nesting areas. Electric fencing would have no adverse impacts on predators beyond a mild shock that would surprise the animal and discourage it from entering the area. Where electric fencing is successful in deterring predation, it would deny individual predators a meal but with the availability of other food sources in the foraging area, particularly human-sourced refuse, this would have no noticeable impact on predators or predator populations. There may be a slight benefit to predators that are deterred by electric fencing and other nonlethal controls if these individuals are discourage

from foraging in shorebird habitat and are thus removed from areas in which lethal controls may be implemented.

Alternative B includes selective lethal removal of individual avian and mammalian predators, targeting individual animals foraging on sections of beach with historically high shorebird activities that are experiencing low to very low productivity due to predation with evaluation by national seashore shorebird staff occurring on an annual basis using an adaptive management process.

The number of predators that would be selectively removed each season would vary based on monitoring by national seashore staff but is expected to be very small numbers that would not result in more than a negligible change in current predator populations. The National Park Service, for example, may lethally remove some American crows annually within the national seashore from an estimated statewide population of up to 110,000 individuals (appendix E). Eastern coyotes may also be lethally removed annually within the national seashore from an estimated statewide population of 5,000 to 10,000 individuals (appendix E). Red foxes may also be removed from an estimated statewide population of up to 10,000 individuals (appendix E). The number of predators that would be lethally removed cannot be predicted at this time but is expected to be in the range of one to a few individuals. It is likely that the largest number of predators would be removed in the first season or two and would then decline in subsequent seasons for a period of time until new individual predators moved in. Overall, the number of predators lethally removed is expected to be on the order of 10s (total number per year capped at 50 total for the first two years), which would not have any noticeable adverse impacts on predator populations.

Cumulative Impacts. Actions outside the national seashore and within the surrounding region that would have an effect on predators include the *Monomoy National Wildlife Refuge Comprehensive Conservation Plan*, which would continue to allow for, and increase, lethal predator management. The refuge predator management program would have a negligible adverse effect on the predator species population. For example, in the past 10 years, the refuge has removed on average 14 coyotes per year (see appendix E); when compared to a state-wide estimated population of between 5,000 and 10,000, this represents approximately .003% of the state population. The impact of alternative B, in conjunction with the impacts of these other actions, would result in slight adverse cumulative impacts on predators over a long time period.

Conclusion. Alternative B would result in a slight reduction in the number of predators in the park due to lethal removal of individuals that are selectively preying on shorebird eggs and chicks and would contribute a slight adverse increment to cumulative impacts. Eastern coyotes and/or red fox and other mammals may be adversely affected by electric fencing installed to protect plover and tern nests that would potentially provide them with less forage; avoidance of these nesting areas may be slightly beneficial to these predators by making them less susceptible to lethal management. These adverse impacts would be considered negligible because predator populations in the national seashore and surrounding Cape Cod region would be expected to remain stable and viable.

IMPACTS OF ALTERNATIVE C: CURRENT MANAGEMENT ACTIONS PLUS ADDITIONAL MANAGEMENT OF PREDATOR IMPACTS

Under alternative C, the actions to manage predator impacts on shorebirds would be the same selective lethal removal of individuals plus nonlethal methods that were described under alternative B. Therefore, impacts to predator populations would be the same as those described under alternative B.

Cumulative Impacts. Cumulative impacts under alternative C would be the same as described under alternative B.

Conclusion. Overall, alternative C would result in the same impacts to predators as alternative B and would be considered negligible.

IMPACTS OF ALTERNATIVE D: MAXIMUM SHOREBIRD PROTECTION WITHOUT ADDITIONAL MANAGEMENT OF PREDATOR IMPACTS

Under alternative D, all historic shorebird use areas and other priority habitats including entire sections of beaches (i.e., from bluff toe to waterline) would be closed for all use during the shorebird season (from March 15 to October 15) except for the six sections of life-guarded beaches. Management of predator impacts on shorebirds would be through the same nonlethal methods described under alternative A, plus the use of piping plover exclosures and tern shelters and electric fencing as proposed under alternative B.

Closure of beaches to all use may potentially decrease the number of predators because of the reduction in human-provided food sources that currently subsidize predators. If predators are habituated to daily foraging for food left on beaches by visitors, some may abandon this behavior and move to areas where garbage (i.e., food scraps) is still available. There may be some decrease in predator numbers on the beach but they may simply shift their range to find new human sources of food and overall population trends remain stable on Cape Cod. It would depend on whether garbage on the beach outweighs garbage available elsewhere on the Cape.

Predators that continue to forage in beach habitats may potentially have less disturbance because there would be few or no people and pets around. This may help increase their survival because they can forage longer with no interference from human uses. But this reduced disturbance could be offset to some degree by the use of nonlethal methods of protecting shorebird nests such as exclosures and electric fencing that would prevent most predator access to eggs and chicks as a food source. This may reduce their available food or they may just shift to foraging on unprotected nests or look for other naturally sourced food items plus whatever human refuse is still available.

Alternative D may have slight adverse impacts on predator populations as a result of decreased availability of human-provided food sources; however, it is unlikely there would be any noticeable change in predator populations. Predators would shift their foraging areas and result in a corresponding shift in distribution of predators as they seek other alternative food sources or widen their search for natural food sources. In the case of predators that continue to forage on beaches, the closures and lack of humans and pets would benefit these predators because they would experience less disturbance while foraging and would be able to forage longer to compensate for reduced access to shorebird nests and reduced refuse on the beaches.

Cumulative Impacts. Actions outside the national seashore and within the surrounding region that would have an effect on predators include the *Monomoy National Wildlife Refuge Comprehensive Conservation Plan*, which would continue to allow for and increase lethal predator management. The refuge predator management program would have a negligible adverse effect on the predator species population. The incremental impacts of alternative B, in conjunction with the impacts of the other actions, would result in slight adverse cumulative impacts on predators over a long time period. The impact of alternative D, in conjunction with the impacts of these other actions, would result in both beneficial and adverse cumulative impacts on predators over a long time period. Alternative D would contribute a slight adverse increment because some predators would lose an available food source and would also contribute a slight beneficial increment because predators could continue to forage on beach habitat and have less disturbance; however, it is unlikely that these impacts would result in any noticeable change in predator populations.

Conclusion. Alternative D would result in both beneficial and adverse effects to individual predators and populations. Alternative D would result in slight beneficial effects to predators because American crows, Eastern coyotes, and red fox, for example, would have less disturbance by human presence. Alternative D would also result in slight adverse impacts because some predators would lose the opportunity to take advantage of human-provided food scraps left on beaches. Cumulative impacts on predators related to beach closures would be both adverse and beneficial due to loss of food sources but with decreased human disturbance. It is unlikely that any of these impacts would result in a noticeable change in the overall populations of predator species, which are expected to remain stable and viable.

PUBLIC USE AND VISITOR EXPERIENCE AFFECTED ENVIRONMENT

An estimated six million tourists visit Cape Cod each year with nearly two-thirds of all visitors arriving in the summer and early fall. On the Cape, there are approximately 560 miles of undeveloped coastline with over 100 named beaches, including the national seashore (http://www.capecodchamber.org/beaches; http://www.oncape.com/beaches).

The national seashore and surrounding communities provide exceptional leisure and active recreational opportunities at Cape Cod in terms of both variety and quality. From 2008 to 2014, the national seashore received from between 4.3 to 4.7 million visitors annually, including many repeat visits by full-time and seasonal residents of the Cape and nearby areas. Table 3 depicts the seasonal nature of these visits and the increased visitation during the shorebird nesting through migration seasons. Peak visitation occurs during July and August.

TABLE 3. NATIONAL SEASHORE VISITATION FIGURES (MONTHLY NUMBER OF VISITS) 2008–2014

	Year										
	2014	2013	2012	2011	2010	2009	2008				
January	110,260	122,736	124,095	104,608	108,585	95,271	160,536				
February	100,914	135,646	131,024	100,218	115,351	142,650	123,480				
March	154,928	184,199	230,858	168,271	172,554	176,443	154,176				
April	231,187	238,561	262,381	257,933	273,613	282,861	303,361				
May	346,841	345,486	329,107	323,490	319,446	347,258	359,078				
June	567,721	466,484	499,236	484,766	541,268	444,506	432,796				
July	837,591	832,670	881,328	865,639	873,731	810,164	872,651				
August	948,247	917,976	852,951	1,029,194	1,029,421	868,289	946,625				
September	504,970	583,050	493,044	453,354	567,099	540,604	530,581				
October	303,705	381,849	365,664	394,611	347,087	332,008	399,733				
November	196,787	197,304	166,124	171,559	205,181	182,395	190,245				
December	133,511	125,644	135,026	130,496	129,918	118,785	125,121				
TOTAL:	4,456,299	4,531,605	4,470,838	4,484,319	4,683,254	4,341,234	4,673,783				

Source: Irma.nps.gov

Most visitors to the national seashore live in the northeast; however, all 50 states, the District of Columbia, and Canada were represented in a visitor survey completed in 1994 (Manning 1994). Survey respondents engaged in more than 20 types of activities during their visits to the national seashore, the primary activities included: (1) viewing scenery, (2) sunbathing, (3) swimming in the ocean, (4) beachcombing, (5) hiking, and (6) driving scenic roads. According to the survey, most visitors were highly supportive of protecting the natural and historic resources of the national seashore, most approved of the current balance between public use and resource protection, and

most felt that natural and historic resources were being well preserved. Additionally, most visitors would support tighter controls on recreation use if necessary for resource protection.

Most visitors tend to be frequent, repeat visitors, and more than 85% of the local residents responding to the survey reported frequent visits to the national seashore. The pattern of use is mostly day use however evening programs have been popular and attendance requests often exceed the programs available. Frequent visitors generally have a consistent pattern of use, usually engaging in particular activities at favorite sites in the national seashore during the day and leaving in the afternoon or evening to overnight accommodations locally or in the nearby region. The most popular destinations in the Outer Cape region were beaches managed by the National Park Service, visitor centers, headquarters, the Marconi Station site, lighthouses, Nauset Beach, Fort Hill and trails, and the Atlantic white cedar swamp. According to the survey, most visitors did not consider the national seashore their primary destination on Cape Cod (GMP/EIS 1998).

Public use is highly seasonal, with 50% of the annual visitation occurring in June, July, and August and as little as 10% in the November to March period. Visitation during the spring and fall shoulder seasons is becoming more popular.

On-season summer visitation from about Memorial Day to Labor Day consists of a broad mix of regional, national, and some international visitors attracted by outdoor activities, principally swimming, sunbathing, and beachcombing. More passive outdoor activities, such as nature study, photography, picnicking, and camping at private or state campgrounds or on the beach are also popular. More than half of all visitors participate in some road and trail related activities including driving on scenic roads, hiking, and bicycling. The wider configuration of the Outer Beach and the presence of sportfish make summer the peak season for surf-fishing and ORV beach driving (GMP/EIS 1998).

Winter visitation (November through March) consists primarily of local and regional visitors. Even with frequently harsh weather, winter visitors continue to be attracted to the beaches to walk, beachcomb, and watch nor'easter storms. Most visitors favor scenic driving and hiking but when conditions permit cross-country skiing and bicycling are popular.

Shoulder seasons (April to May and September to October) are the most popular periods for many local and regional residents because of the combination of moderate weather and smaller crowds, although weekend attendance can sometimes match peak summer visitation levels. Visitors continue to favor road and trail activities such as scenic driving, hiking, and bicycling.

Interest in nature study and visiting park historic buildings has increased and more tour bus and educational groups contribute to an additional demand for services at the visitor centers. In warmer weather camping is popular at nearby private and state campgrounds. Hunting for small game, wild turkey, deer, and waterfowl attracts visitors to some areas of the national seashore where allowed (GMP/EIS 1998) under the regulations established and enforced by the Massachusetts Department of Fish and Game.

VISITOR ACCESS AND FACILITIES

There are two major highway routes to the Cape: I-495 across the Bourne Bridge and MA 3, across the Sagamore Bridge. US Route 6 (Mid-Cape Highway) is the main road for traversing the Cape and the primary access route for the national seashore. It has been estimated that more than 95% of visitors arrived by private car (GMP/EIS 1998). Although no recent surveys have been conducted, the Cape Cod Commission 2009 stated that vehicle use along US Route 6 remained relatively constant from 1998 to 2008 (Cape Cod Regional Transportation Plan for 2012–2035).

Roads and trails provide public access to national seashore resources and access largely determines the range of public activities and experiences; there is increasing demand for access to ocean beaches, kettle ponds, historic sites, and other public use attractions, which have limited on-site parking (GMP/EIS 1998). Most public use opportunities within the national seashore are easily accessible. Parking lots are close to attractions and most hikes are short and easy. Most visitors recreate together at the developed sites regardless of their level of ability, available time, or desire for challenge. In the summer, destinations are often crowded and sometimes experience overuse. At times, visitation meets or exceeds capacity at existing public use facilities particularly at parking lots of certain beaches, visitor centers, trails, and scenic viewing areas (GMP/EIS 1998).

Access to environmentally sensitive areas such as shoreline cliffs, kettle ponds, and dunes is often limited by NPS management efforts to protect these resources and concern for public safety. The presence of town-owned and privately owned property in the national seashore also leads to access restrictions. Sand roads are a traditional means of access linking many features in the national seashore, yet ownership and access rights along these corridors are often in dispute and the mixture of ownerships can confuse visitors. In developed areas in the national seashore and in town commercial areas access is limited by the capacity of local access roads and the availability of onsite parking (GMP/EIS 1998).

Parking lots for the six life-guarded beaches offer a total of 2,323 parking spaces. Other general-use parking lots are available throughout the national seashore for access to walking trails, bike trails, and natural areas. The parking lots are open 6:00 a.m. to midnight, daily, year-round and their capacity near the life-guarded beaches is provided in table 4. Additionally, the Cape has approximately 40 public beaches outside the national seashore, many of which offer parking (http://www.visit-massachusetts.com/capecod/beaches/).

TABLE 4. PARKING LOT CAPACITY NEAR SIX DESIGNATED SWIM BEACHES

Life-Guarded Beach	Vehicle Capacity
Coast Guard, Eastham	44
Little Creek (satellite parking for Coast Guard)	360
Nauset Light, Eastham	157
Marconi Beach, Wellfleet	528
Head of the Meadow, Truro	282
Herring Cove (North and South lots), Provincetown	590
Race Point, Provincetown	362
Total	2,323

RECREATION OPPORTUNITIES

The national seashore provides a diverse range of recreational opportunities including swimming, boating, kayaking, surfing, ORV use, biking, bird and other wildlife viewing, fishing, self-contained

vehicle camping, hiking, hunting, nature walks, horseback riding, and stargazing, many of which occur on the beaches.

Swimming

There are six designated swim beaches on the national seashore: (1) Coast Guard Beach (Eastham), (2) Nauset Light Beach, (3) Marconi Beach (Wellfleet), (4) Head of the Meadow Beach (Truro), (5) Race Point Beach (Provincetown); and (6) Herring Cove Beach (Provincetown); they are life-guarded from late June through the last week of August. The number of visits to these swim beaches from 2008 to 2014, inclusive is presented in table 5.

TABLE 5. VISITATION FIGURES AT LIFE-GUARDED BEACHES, 2008–2014

Year									
Beach	2014	2013	2012	2011	2010	2009	2008		
Head of the Meadow	265,412	244,941	225,800	186,160	240,668	245,784	211,554		
Coast Guard	445,059	342,654	308,802	446,532	534,519	430,581	433,683		
Marconi	286,608	240,954	267,198	270,717	289,416	256,638	257,313		
Nauset Light	593,349	614,100	623,973	589,935	547,596	568,032	690,594		
Race Point	432,420	488,337	339,114	363,392	465,964	347,908	323,884		
Herring Cove	796,894	848,630	876,020	853,295	816,022	650,022	815,352		
Total	2,819,742	2,779,616	2,640,907	2,710,031	2,894,185	2,498,965	2,732,380		

Derived from NPS 2010c and updates

Total annual number of visits at Cape Cod National Seashore

Boating and Boat Landing

With a large summer population and over 550 miles (885 km) of shoreline, boating around Cape Cod is a popular pastime. Boating conditions on the Cape range from the sheltered bays and the slightly more exposed areas of Cape Cod Bay and Nantucket Sound to the extremely exposed Atlantic Ocean. In recent years, the more remote beaches of the national seashore have become popular destinations for boaters creating natural resource impact concerns. On any given summer day it is not uncommon to see motor boats, kayaks, and canoes along some sections of shoreline where the passengers fish, swim, watch wildlife, barbecue, picnic, play sports, and sunbathe. Personal watercraft (e.g., Jet Skis, SeaDoos, etc.) are prohibited in the national seashore.

Boats may be trailered to and launched from any open section of the ORV corridor. In some areas the national seashore staff temporarily restricts visitors arriving by boat to access the shoreline used

for shorebird nesting, migrating, and staging areas to reduce human disturbance. The same access restrictions apply to private individuals and commercial service providers.

Surfing and Windsurfing

Surfing and windsurfing are permitted in waters outside of life-guarded beaches when lifeguards are not on duty (before 9:15 a.m. and after 5:15 p.m.). Area restrictions and beach access restrictions apply to both individual surfboarders and windsurfers and those who are clients of commercial services providers.

Wildlife Watching

In 2011, about 1.8 million US residents (16 years and older) participated in wildlife viewing activities in Massachusetts (USFWS 2011b). The Cape Cod landscape feature known as the "outstretched arm" makes it the first landing point on the north-south Atlantic Flyway for migrating birds and is the destination for some of the finest birding on the East Coast.

Besides bird-watching at the national seashore, visitors can also observe several species of butterflies and dragonflies, reptiles and amphibians, and marine mammals (e.g., seals, whales, etc.). From late spring through early fall harbor and gray seals haul-out have occurred on Coast Guard Beach in Eastham, Jeremy Point, Wellfleet, High Head, Head of the Meadow in Truro, and the Monomoy shoals in Chatham. The seal haul-outs attract visitors who participate in viewing, photography, and managed interaction (from a distance) with the large ocean mammals.¹

Off-Road Vehicle Access and Use

Off-road vehicle access is permitted at the national seashore along a designated beach corridor in Provincetown and Truro. ORV access is guided by rules developed through negotiated rule making (1998 Neg Regs) and the 2007 EA Options for Managing ORV Access (NPS 2007a) and its associated Finding of No Significant Impact (FONSI) (NPS 2007b). The national seashore works to minimize impacts of ORV use (including essential NPS vehicles) on beach habitat and wildlife, including shorebirds. ORVs are used to access the beach to fish, picnic, swim, view wildlife and scenery, and to gain access to portions of the outer beach. Permitted ORVs may be owned by private individuals or authorized commercial service providers and the same access restrictions apply to both groups.

The ORV-designated beach corridor from Provincetown to Truro (8.5 miles) is managed by the national seashore to accommodate these uses. The corridor is open from April 15 to November 15 and accessible 24 hours per day when conditions allow. Sections of beaches along the ORV corridor are closed to vehicles when they become too narrow to drive on. Some of the areas identified as vulnerable to erosion, exposure to storm surges, and sea level rise due to climate change by the 2010 working group include the ORV corridor (see figure 5).

In the off-season, as outlined in the 1998 Neg Regs, a limited access pass is available for individuals with an annual ORV pass "for the purposes of (1) getting to the town shellfish beds at Hatches

-

¹ Hauling-out is the behavior associated with pinnipeds (true seals, sea lions, fur seals and walruses), of temporarily leaving the water for sites on land or ice. Hauling-out is necessary in seals for mating and giving birth. Other benefits of hauling-out may include predator avoidance, thermal regulation, social activity, parasite reduction and rest (Wikipedia).

Harbor, (2) recovering personal property of flotsam and jetsam from the beach, (3) caretaker functions at the dune cottages or fishing."

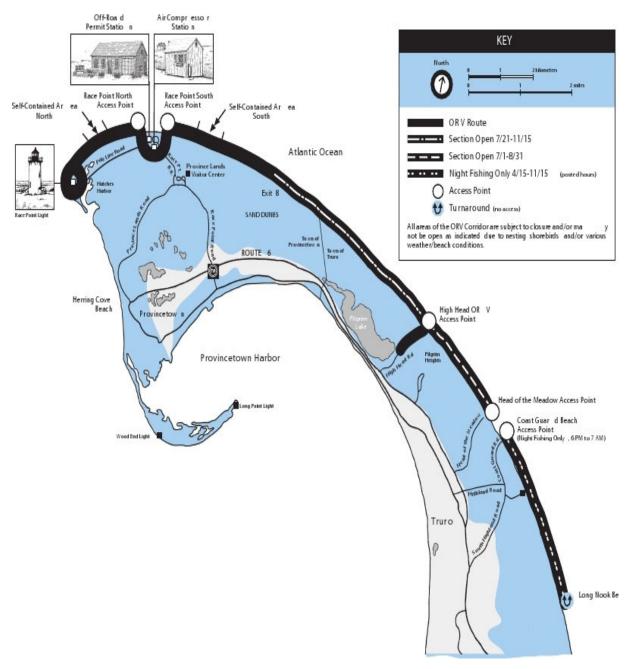
Overnight camping is allowed in designated areas of the ORV corridor on Race Point Beach. For overnight camping, users must have a SCV, either a motor home or truck with an attached camper shell, and permanently mounted separate holding tanks for black and gray water storage. Overnight camping is by permit only and limited to a maximum of 100 permitted vehicles on any given night, subject to variable beach conditions and temporary beach closures due to tides, nesting birds, or surface configuration (beaches are too narrow).

The ORV corridor is generally open to vehicles during the egg-laying and incubating phase of the shorebird nesting season in areas where the beach is wide enough for safe driving and there is an adequate protective buffer between the incubating shorebirds and vehicles. As chicks hatch, sections of the ORV corridor are closed to protect unfledged shorebird chicks. In addition, sections of the corridor may be temporarily closed or rerouted to protect staging and migrating terns, red knots, and other shorebirds in mixed flocks. The ORV access routes and seasonal restrictions are shown in figure 6. Figures 7a and 7b provide an overview of how much of the ORV corridor was available (the maximum amount of corridor miles legislated by the 1998 Neg Regs for ORV use) and open (the actual amount of ORV corridor miles that was open from April through September). The remaining ORV corridors were closed to vehicles due to resource or safety considerations during the 2013 and 2014 shorebird nesting season and into the fall migration season, respectively.

Pole Line Road and Inner Dune Route

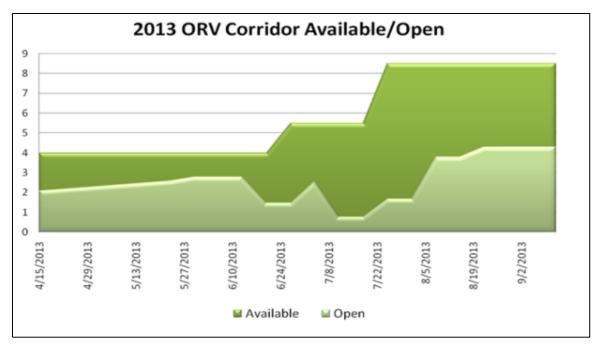
Pole Line Road is only open to provide access to the Race Point Light Station and Hatches Harbor when the primary access route is closed. The 1998 Neg Regs states Pole Line Road would only be open when the superintendent opens the route due to high tides, beach erosion, shorebird closure, or other circumstances that will, as a result, warrant public use of this accessway. The Race Point Light Station is operated by the Cape Cod chapter of the American Lighthouse Foundation and is at the end of Pole Line Road. The US Coast Guard owns the light of the Race Point Light Station, transportation to the lighthouse is by ORV, and public visitation is allowed from Memorial Day through Columbus Day annually. Guests with reservations may stay overnight in the Lighthouse Keeper's House or the Whistle House. The Pole Line Road is open to pedestrians. ORV access along Pole Line Road is managed under the 1998 Neg Regs.

The Inner Dune Route provides access to permitted owners and users of the dune shacks and is closed to the general public. The national seashore permits dune tours, including along the Inner Dune Route, through the commercial use authorization (CUA) program. Art's Dune Tours is the only authorized CUA holder at this time and follows prescribed recourse protection guidelines.



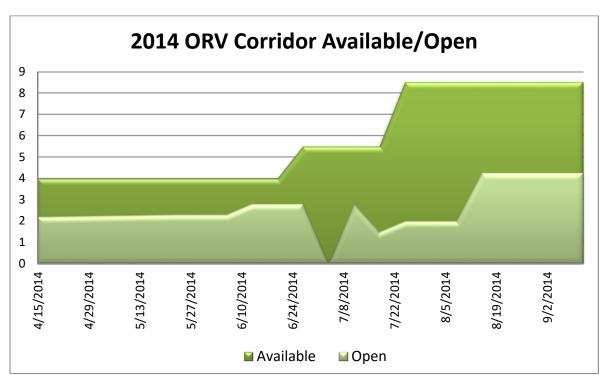
Source: 2015 Off-Road Vehicle Informational and Regulations brochure

FIGURE 6. ORV ROUTES AND SEASONAL RESTRICTIONS ON CAPE COD NATIONAL SEASHORE



Source: 2013 Cape Cod National Seashore Off-Road Vehicle Activity Report

FIGURE 7A. ORV CORRIDOR OPEN AND AVAILABLE MILES DURING THE 2013 NESTING SEASON AND INTO FALL MIGRATION



Source: 2014 Cape Cod National Seashore Off-Road Vehicle Activity Report

FIGURE 7B. ORV CORRIDOR OPEN AND AVAILABLE MILES DURING THE 2014 NESTING SEASON AND INTO FALL MIGRATION

Pets

Pets are allowed in the national seashore subject to certain restrictions. Pets must be on a leash of 6-foot (1.8-meter) or shorter in length at all times (36 CFR 2.15) to prevent them from disturbing or harming people and other pets, harassing wildlife, and for their own safety. Seasonal pet restrictions and the enforcement of leash laws at the national seashore minimizes disturbance to nesting and staging shorebirds and other wildlife. Specific details of where pets are allowed in the seashore are outlined in the national seashore Superintendent's Compendium.

There appears to be some increase in the number of pets in the national seashore, thought to be the result of fairly recent bans on dogs implemented by many of the towns during the summer. Pet restrictions at town parks and other natural areas are becoming stricter on the Cape with fewer areas open to dogs, especially in the summer months. Brewster, Chatham, Eastham, Orleans, and Wellfleet all have seasonal no-dog restrictions, some beginning as early as April 1 and some extending through Columbus Day. Provincetown allows leashed pets in specific areas, Truro allows dogs after 6:00 p.m. and before 9:00 a.m. With more Cape towns and nongovernment agencies restricting or banning dogs on beaches and parks, there are fewer places for people to walk or run their pets. Because the national seashore still allows pets, some people are now bringing their dogs to the national seashore, instead.

Aerial Recreational Activities

Aerial recreational activities such as hand-held kites, kiteboarding (also called kitesurfing), and remote control planes are conducted at the national seashore. Kiteboarding has increased in popularity over the years and involves using large kites (6 to 65 feet or more [1.8 to 19.8 meters or more]) to propel small surfboards with human riders across the water and into the air.

The current restrictions regarding aerial recreational activities at the national seashore include:

Hand-held kites and any other airborne devices (e.g., remote/radio control planes, para/hang gliding) are prohibited above and within 656 feet (200 meters) of posted shorebird use areas or life-guarded beaches.

Kiteboarding is prohibited from March 15 through October 15 on all open waters on ocean and bayside within the national seashore (2014 National Seashore Compendium). Two exceptions are a small section of beach owned by the Town of Wellfleet at Duck Harbor and a small section of beach at Eastham, with restrictions. Kite surfers must also stay clear of other recreational users, seals, and "Closed – Bird Use" area (See No Action Alternative, Aerial Recreation Activities).

Hang gliding and paragliding is prohibited per 36 CFR 2.17

Influence of Climate Change on Visitor Use

National seashore staff participated in an expert workgroup to identify areas on Cape Cod, including the national seashore, which are vulnerable to the anticipated impacts of climate change. Figure 5 depicts vulnerable areas.

In general, climate change, which is anticipated to affect temperature, precipitation, frequency and intensity of extreme events (storms and drought), and accelerated sea level rise, can accelerate

erosional processes causing beaches to erode and narrow. As beaches narrow, the lack of dry beach, especially at high tide, forces beachgoers and the highly mobile plover broods to come in close contact with one another, increasing the frequency and probability of human disturbance and the need for additional restrictions on visitors to prevent disturbance. The narrowing of beaches would also result in closures of sections of the ORV corridor. Seashore staff have observed beach narrowing at Coast Guard, Marconi, and Race Point Beaches, and more frequent closures of the ORV due to loss of beach in recent years. The narrowing of beaches and resulting closures would have negative impacts on visitor experience.

VISITOR USE AND EXPERIENCE IMPACTS ASSESSMENT

For the analysis, potential effects of the shorebird management alternatives on visitors within the national seashore and adjacent Cape Cod region are assessed based on the current description of visitor use experience presented above. Resource-specific context for assessing impacts of alternatives to visitor use and experience includes:

current and future generations of visitors may continue to experience and enjoy the recreational, scenic, solitude, and wildness values of the national seashore

the national seashore provides appropriate recreational uses including, swimming, boating, ORV use, SCV camping, fishing, pedestrian access, and aerial activities

IMPACTS OF ALTERNATIVE A: NO ACTION

Under alternative A, there would be no changes in existing restrictions and closures on facilities, visitor access, roads, and trails for the protection of shorebirds. Visitors would continue to modify plans and specific locations to accommodate temporary closures and detours and additional restrictions during peak visitation months. No changes in visitor use and experience would be expected under alternative A; therefore, alternative A would have no impacts on visitor use and experience.

Cumulative Impacts. Alternative A would result in no impacts on visitor use and experience, and therefore, there would be no cumulative impacts on visitor use and experience.

Conclusion. Alternative A would have no impacts, and no cumulative impacts, on visitor use and experience because there would be no change in existing restrictions and closures on visitor uses for the protection of shorebirds. Visitors would continue to enjoy the same level of access, beach recreational activities, and ability to experience the natural and scenic qualities of the national seashore as they do now.

IMPACTS OF ALTERNATIVE B: INCREASED PROTECTION AND FLEXIBLE MANAGEMENT PLUS ADDITIONAL MANAGEMENT OF PREDATOR IMPACTS(NPS PREFERRED ALTERNATIVE)

Alternative B provides a balance between maintaining recreational opportunities for visitors and increasing these opportunities in some areas while maintaining protection for shorebirds and expanding protection in other areas. Some high visitor use areas would be flexibly managed (underprotected) for a limited number of piping plovers to provide consistent visitor use and access as possible. Parking lots in the national seashore would remain open regardless of shorebird activity allowing for access to popular areas and beaches. Area closures and activity restrictions would be

expanded to more areas in the park outside the high visitor use areas and lengthened by two weeks in most cases to increase protection for staging and migratory shorebirds. In addition, with lethal selective predator removal, first nesting attempts may be more successful due to reduced predation on eggs and chicks, leading to fewer re-nesting attempts, which would shorten the nesting season and allow some vehicle and visitor restrictions to be lifted sooner.

Visitors that come to use the life-guarded beaches would see either no change or would see benefits because the beaches and associated parking lots would be open on a reliable schedule, there may be additional beach areas open due to flexible management and possible lifting of beach restrictions earlier in the season due to more successful first nesting attempts by special status shorebird species.

Although increasing access for visitors is not the first priority, Crane's Beach in Ipswich, Massachusetts, also documented a secondary benefit to selective predator removals. Because first nesting attempts were more successful, there was less need for re-nesting. Less total monitoring effort was required and chicks fledged earlier in the season than in prior years, giving them more time to improve their body condition and practice their flying skills before migrating south in August/September. Because the plover "season" was shorter, vehicle and other visitor use restrictions could be lifted earlier. Beach managers found the value of these secondary benefits to be substantial; staff were able to accomplish additional tasks and beach managers and enforcement rangers benefited from earlier vehicle access, improving public safety and protection of natural resources through greater ranger presence and enforcement (Brady and Inglefinger 2008).

ORV users would also see either no change or some benefits under alternative B. Vehicles would be allowed access in the designated ORV corridor during the egg-laying and incubating phase of the nesting season, provided that beach configuration allows for travel. Compared to existing conditions, more areas of unoccupied suitable shorebird habitat that are wide enough to protect shorebirds and accommodate ORVs could remain open for driving lanes under alternative B. Management of Pole Line Road (if opened) and Inner Dune Route could provide ORV and/or special use access unless piping plover nests are established on or in proximity to the road. Flexible management could be used on these two access roads and other ORV corridors to allow ORV use, if needed. Vehicle restrictions may also be shortened due to more successful first nesting attempts by special status shorebird species. Drive-through areas may be established past nesting shorebirds on narrow sections of beach when possible to allow continued ORV use although more restrictive than under current management. There would be no change in SCV areas.

Visitors that are likely to experience adverse impacts under alternative B are those who tend to be more specific in their use of the national seashore such as boaters who plan trips that include landing on seashore beaches; visitors who plan trips specifically for viewing wildlife and may spend the majority of their time hiking for this purpose or viewing from a greater distance; and visitors who use the seashore for aerial activities, particularly kiteboarding. These impacts would be greatest during the summer months and less during the off-peak seasons. For these users, the restrictions and closures under alternative B would mean they would have to change their plans; i.e., go to another location on the Cape where the activity is not restricted or banned; visit the national seashore at a different time of year when there are few or no restrictions in place; or engage in their activity to the extent possible within the limits imposed by the management actions. Although, for boaters, restrictions would be lessened on a portion of the tip of Coast Guard Spit, Eastham, which would remain open for boat landing at all times unless future information indicates total closure warranted or to protect nesting piping plovers.

Boaters may potentially have fewer restrictions on beach landing during the nesting season due to less shorebird protection on a section of beach, but greater restrictions in areas used by staging and

migratory shorebirds during mid-summer and fall. Boat landing restrictions in areas of staging and migratory shorebirds would be more restrictive under alternative B for boaters than the current restrictions. As under alternative A, boat closures would be established on some beaches and tidal flats for roseate terns, red knots, and other staging and migrating shorebirds as the flocks begin to arrive. These sections could be closed to boat access from July 15 through October 15. In addition, sections of bay, ocean beaches, and tidal creeks may be temporarily closed to boats/kayaks between July 15 through October 15 to protect concentrations of staging and migratory shorebirds using the beach habitat. Most boat closures would be temporary, boaters would need to monitor closures when planning their outings and some boaters may not be able to visit a specific location at specific times.

All historically important staging and feeding areas would be closed for migratory birds restricting recreational beach use (pedestrian, boaters, and pets) in these areas during the migratory season. Restrictions related to pets would be greater and for longer periods of time under alternative B than under current management. Visitors may be able to access certain areas but only without their pets, which may decrease visitor enjoyment for those who like to walk their dogs along the beach at certain times of the spring/summer. Sections of beach would re-open to pets when the post-breeding adult shorebirds and fledged chicks have migrated. There would be no change at beaches that currently allow pets and do not have breeding or concentrations of migrating or staging shorebirds.

There would be no change in aerial activities and existing restrictions.

Cumulative Impacts. Actions outside the national seashore and within the surrounding region that would also have an effect on visitor use and experience on Cape Cod include ORV ban in Eastham, ORV use in Orleans, and additional recreational restrictions at the Monomoy National Wildlife Refuge. The ORV ban and additional restrictions at Monomoy would have an adverse impact on recreationalists, while the town of Orleans would allow consistent ORV access resulting in a beneficial effect. The impact of alternative B in conjunction with the impacts of these actions would result in both beneficial and adverse cumulative impacts on visitors and would occur over a long time period. Alternative B would contribute negligible adverse and beneficial increments to the overall cumulative impact due to increased and decreased restrictions in different areas.

Conclusion. Under alternative B, there would be adverse impacts on visitor use and experience caused by the increased restrictions, closures, and activity bans in some areas during certain times of the year. There would also be beneficial effects due to potential shortening of restrictions in the late summer months and reducing restrictions on some uses in specific areas, especially the high visitation areas. Visitors that come to use the life-guarded beaches would see either no change or would see benefits because the beaches and associated parking lots would be open on a reliable schedule. There may be additional beach area open due to possible lifting of beach restrictions earlier in the season. Alternative B would have adverse effects on visitors who tend to be more specific in their use of the national seashore such as boaters, dog walkers, wildlife watchers, and aerial recreationalists. Alternative B would contribute imperceptible beneficial and adverse increments to the overall cumulative impact. In the context of visitor enjoyment of the national seashore and providing appropriate recreational uses, the impacts of alternative B would be considered minor because while some visitors will notice more restrictions and other visitors may benefit from new or reduced restrictions, overall, the majority of visitors would continue to use and experience the national seashore and have a variety of recreational opportunities.

IMPACTS OF ALTERNATIVE C: CURRENT MANAGEMENT ACTIONS PLUS ADDITIONAL MANAGEMENT OF PREDATORS

Under alternative C, visitor access, life-guarded beaches, boat landings, ORV uses and access, and pets would remain the same as under alternative A. Differences would occur in wildlife watching and

timing of restrictions. By using selective lethal predator management, first nesting attempts may be more successful due to reduced predation on eggs and chicks resulting in a shorter shorebird nesting/fledging season. Restrictions placed on ORV and other visitor uses for breeding and nesting shorebirds could be lifted earlier in the summer season.

Visitors who enjoy bird-watching would see an increase in shorebird numbers but increased enforcement of some areas may limit access at times during the shorebird breeding, nesting, staging, and migration periods.

Kiteboarding would be prohibited throughout the seashore. Some visitors would not be able to enjoy this aerial activity while other visitors may enjoy their national seashore experience without these visual and auditory intrusions.

Cumulative Impacts. Actions outside the national seashore and within the surrounding region that would also have an effect on visitor use and experiences include ORV ban in Eastham, ORV use in Orleans, and additional recreational restrictions at Monomoy National Wildlife Refuge. The ORV ban and additional restrictions at Monomoy would have an adverse impact on recreationalists, while the town of Orleans would allow consistent ORV access resulting in a beneficial effect. The impact of alternative C in conjunction with the impacts of these actions result in both beneficial and adverse cumulative impacts on visitors over a long time period. Alternative C would contribute imperceptible increments to the overall cumulative impact because visitor use and experience are not anticipated to vary greatly from current conditions.

Conclusion. Alternative C would not substantially change visitor use and experience in the national seashore. There would be adverse impacts to some visitors as a result of prohibiting aerial activities and increased enforcement of shorebird protection measures that may limit access for bird and wildlife viewing. There would also be some beneficial effects on other visitors that do not want the visual and auditory intrusions of aerial activities, and there may be beneficial impacts if certain restrictions can be lifted earlier in the season due to increased nesting success from selective predator removals. The national seashore anticipates that there would be no new impacts to visitors during the off-peak season or to visitors not using the beach and shoreline resources. Alternative C would contribute imperceptible beneficial and adverse increments to the overall cumulative impacts. In the context of visitor enjoyment of the national seashore and providing appropriate recreational uses, the impacts of alternative C would be considered minor because while some visitors will notice more restrictions and other visitors may benefit from new or reduced restrictions. Overall, the majority of visitors would continue to use and experience the national seashore in the same way that they have in the past.

IMPACTS OF ALTERNATIVE D: MAXIMUM SHOREBIRD PROTECTION WITHOUT ADDITIONAL MANAGEMENT OF PREDATORS

Alternative D would result in adverse impacts to the largest number of visitors during the shorebird season. If visitors want to have a beach experience, they would do so only at one of the life-guarded beaches. Although the majority of visitors recreate at the life-guarded beaches, these beaches would experience more crowding due to the closure of other beach areas. Applying flexible management to piping plovers nesting on life-guarded beaches will prevent those sections of beach from being closed to visitor access due to nesting birds and maximize the available space for beachgoers. Crowding would diminish the enjoyment of some beachgoers when visiting the life-guarded beaches because there would be little room to spread out and have personal space. Since most of the national seashore would be closed to visitors in alternative D, parking lots would fill up earlier in the day at the life-guarded beaches and more often during the peak visitation season because these would be the only areas in the national seashore open to the public.

Access to other more secluded areas would be prohibited thus, restricting pedestrians, boat landing, wildlife watching, ORV use, pet access, and aerial activities. Visitors would be limited to areas of beach and shoreline where they could recreate within the national seashore and would further have to modify plans and specific location selection to accommodate additional closures and restrictions during peak visitation months. The Pole Line Road and Inner Dune Route would be closed for general and commercial ORV use. Impacts would be direct and indirect and adverse to the greatest number of visitors. Some visitors may choose to visit other locations on Cape Cod, or not to visit Cape Cod at all. Other visitors may appreciate their national seashore experience more without vehicles driving on beaches. There would be no new impacts during the off-peak season (October 16–March 14).

Impacts to visitor use and experience resulting from the implementation of alternative D would be greater than the other three alternatives; recreational activities would be supported only in highly specific and concentrated areas of the national seashore during the peak visitation period and throughout the national seashore during the off-peak visitation period. In the context of visitor enjoyment of the national seashore and providing appropriate recreational uses, the impacts of alternative D would likely be substantial because the restrictions would be imposed during peak visitation, which means a large number of visitors would experience crowding on the limited beach that is open or would have to change their plans when visiting the park if all parking lots to the lifeguarded beaches were full or if they wanted to recreate on nonlife-guarded sections of the park, which would be closed under this alternative. The park would make efforts to reduce adverse impacts through public information to help visitors plan their visits around restrictions and be prepared for potentially crowded conditions at high visitation areas.

Cumulative Impacts. Actions outside the national seashore and within the surrounding region that would have an effect on visitor use and experiences include the ORV ban in Eastham, ORV use in Orleans, and additional recreational restrictions at the Monomoy National Wildlife Refuge. The ORV ban and additional restrictions at Monomoy would have an adverse impact on recreationalists, while the town of Orleans would allow consistent ORV access resulting in a beneficial effect. The impact of alternative D, in conjunction with the impacts of these actions, would result in adverse cumulative impacts on visitors over a long time period. Alternative D would contribute noticeable adverse increments to the overall cumulative impact because visitor use and experience would be reduced in most areas of the national seashore and crowding of these areas would occur.

Conclusion. Impacts to visitor use and experience resulting from the implementation of alternative D would be greater than the other three alternatives; recreational activities would be supported only in specific areas of the national seashore during the peak visitation period and throughout the national seashore during the off-peak visitation period. Alternative D would also contribute a

noticeable adverse increment to adverse cumulative impacts. In the context of visitor enjoyment of the national seashore and providing appropriate recreational uses, the impacts of alternative D would likely be substantial because the restrictions would be imposed during peak visitation, which means that a large number of visitors would experience crowding or would have to change their plans when visiting the park. The park would make efforts to reduce adverse impacts through public information to help visitors plan their visits around restrictions and be prepared for potentially crowded conditions at high visitation areas.

SOCIOECONOMICS AFFECTED ENVIRONMENT

Tourism, including that associated with the national seashore, generates tremendous economic value in Cape Cod and the surrounding region. Between 2008 and 2014, the national seashore received approximately 4.5 million visits per year, including residents and repeat visitors. A 2013 NPS report estimated that the more than 4.4 million visitors in 2012 spent over \$179 million within the national seashore and in nearby communities. That spending supported approximately 2,170 jobs in the area (Cullinane et al. 2014). Table 3 depicts the seasonal nature of these visits and increased visitation during the shorebird nesting season, with July and August receiving the highest visitation.

The national seashore is entirely within Barnstable County for which the 2010 US Census reported a resident population of 215,888 people. The 2010 census showed a decrease in the population size of most towns in Barnstable County as compared to their respective populations in 2000. The towns of Bourne, Mashpee, and Sandwich experienced population gains during that decade, with Mashpee registering the largest gains. Of the six large communities of the Outer Cape (Chatham, Orleans, Eastham, Wellfleet, Truro, and Provincetown), the population in Wellfleet basically stayed the same and the other five towns saw a decrease (table 6).

TABLE 6. US CENSUS DATA FOR BARNSTABLE COUNTY, MA 2000-2010

City or Town	2000	2010	% Change
Barnstable	47,821	45,193	-5.5
Bourne	18,721	19,754	5.5
Brewster	10,094	9,820	-2.7
Chatham	6,625	6,125	-7.6
Dennis	15,973	14,207	-11.1
Eastham	5,453	4,956	-9.1
Falmouth	32,660	31,531	-3.5
Harwich	12,386	12,243	-1.2
Mashpee	12,946	14,006	8.2
Orleans	6,341	5,890	-7.1
Provincetown	3,431	2,942	-14.3
Sandwich	20,136	20,675	2.7
Truro	2,087	2,003	-4.0
Wellfleet	2,749	2,750	0.0
Yarmouth	24,807	23,793	-4.1

Source: Massachusetts Office of the Secretary of the Commonwealth Census Liaison, 2012

94

-

According to the US Census Bureau, 2005–2009 American Community Survey, Barnstable County has a median household income of \$60,069, with an unemployment rate of 3.5%. The median household incomes of the larger Outer Cape Cod communities were presented as follows: (1) Chatham (\$64,824); (2) Orleans (\$55,919); (3) Eastham (\$55,675); (4) Wellfleet (\$63,042); (5) Truro (\$57,057); and (6) Provincetown (\$43,958).

A breakdown of the Cape Cod economic base identifies tourism as the largest segment representing 43% of the economy. Economic activity supported by retirement income represents the next-largest segment (15.3% of the economy), which, when combined with tourism represents two-thirds of the jobs in Barnstable County (Cape Cod Chamber of Commerce 2012). The economic concentration in tourism is underscored by data for Barnstable County from the 2012 County Business Patterns, which reported more than 2,800 establishments in the local retail trade, arts, entertainment, recreation, accommodation, and food service industries (US Census Bureau 2014b). Tourism's strong seasonality is also reflected in local employment patterns whereby more than 26,000 jobs were added in July and August 2014 as compared to January and February (see figure 8).



FIGURE 8. NUMBER OF EMPLOYED PERSONS, BY MONTH, 2014

Another indicator of the popularity of Cape Cod for seasonal residency and tourism is the size and utilization of the local housing stock. The 2010 Census reported 160,281 housing units in Barnstable County. Of the total, 95,755 units (59.7%) were either owner- or renter-occupied. However, nearly 57,000 other units were held for seasonal, recreational, or occasional use (US Census Bureau 2014a).

The Massachusetts Office of Labor and Workforce Development (2012 a, b) project short- and long-term employment increases in the arts, entertainment, and recreation industries as well as the accommodations and food services industries for Cape Cod and nearby islands.

Visitors to Cape Cod typically: (1) enjoy wildlife viewing, cultural resources, fishing, hunting, camping, hiking, ORV use, swimming and/or sunbathing; (2) require overnight accommodations at local hotels, campgrounds, or rental properties; (3) eat in local restaurants; and (4) require supplies and services for vehicles and recreational units, all of which are provided by local merchants. In

2011, about 1.8 million US residents (16 years and older) participated in wildlife viewing activities in Massachusetts, spending approximately \$1.3 billion on wildlife watching activities (including triprelated expenditures, equipment, and other related expenses) (USFWS 2011).

TOURS/CONCESSIONS/PERMITS

As described in the "Public Use" and "Visitor Experience" sections, the national seashore issued on average 4,854 ORV and SCV permits per year. A portion of the proceeds from these permits fund professional staff, including shorebird staff at the national seashore.

The national seashore has three concession contracts:

Nauset Knolls Motor Lodge in East Orleans has 12 guest rooms overlooking Nauset Beach on the Atlantic Ocean, within the Cape Cod National Seashore. In 2015 it served 2,468 people.

Far Land On the Beach Restaurant at Herring Cove Beach in Provincetown was established in 2013 and provides sandwiches, ice cream, and live music during the summer months to visitors. They served approximately 27,809 people in 2015.

Highland Lights Link Golf Course in Truro is a nine-hole golf course and considered the oldest links course in America, established in 1892. It is listed in the National Register of Historic Places.

There are two major commercial use permits issued at the national seashore. Art's Dune Tours, based in Provincetown, drives visitors onto the beach in 18 oversand (4x4) ORVs providing narrative tours through the national seashore (Truro and Provincetown). On average, there are 36 trips per day during the summer season, accommodating approximately 12,000 clients annually. Each trip travels along existing sand roads, along the inner dune routes to Exit 8, and then along sections of Race Point South. Each trip is about 45 minutes in duration. The national seashore is the exclusive destination for the tour.

Flyer's Boat Rentals, also_based in Provincetown, provides boat shuttle service to and from Long Point, Provincetown. Service is provided five to six days per week (weather permitting) shuttling approximately 1,900 visitors per year. The average trip is 7 hours long and the national seashore is the exclusive destination.

The following commercial use authorizations are permitted at beaches and marshes in the national seashore. These providers (underlined) and their associated activities generally occur from June through August:

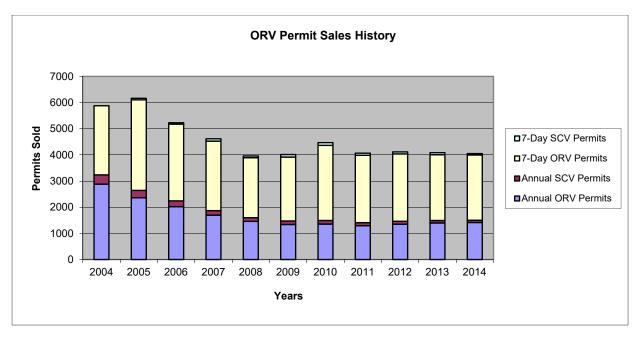
- 1. **Sugar Surf** (based out of Wellfleet) provides surf instruction for individuals aged six and up. They served approximately 500 visitors at the seashore last year.
- 2. **Sickday** (based out of Wellfleet) provides surf and stand-up paddleboard instruction. They served up to 350 visitors per season, six days a week during the summer, each visitor spending 2 to 9 hours a day at the national seashore.
- 3. **Sacred Surf School** (based out of Wellfleet) provides surf and stand-up paddleboard instruction. There are no data for the number of individual visitors they served last year.
- 4. **Fun Seekers** (based out of Wellfleet) provides surf instruction. Last year they served 400 visitors, operating 90 days in the national seashore, each spending 2 to 4 hours a day.

- 5. **Cape Side Surf School** (based out of Wellfleet) provides surf and stand-up paddleboard instruction. Last year they served 75 people during the summer season.
- 6. **Goose Hummock** (based out of Orleans) provides nature-guided tours for kayaking, fly fishing, and guided field trips. Kayak tours are conducted on Nauset Marsh and Pleasant Bay, fly fishing on Nauset Marsh, and field trips are led along Nauset Marsh Trail and Fort Hill Trail. Last year, they served 175 visitors; who spend 3 to 4 hours in the national seashore four to six days a week.
- 7. **Great Marsh Kayak Tours** (based out of Mashpee) provide educational-based kayak tours on Salt Pond and Nauset Marsh. Last year they served 250 visitors and made 25 trips to the national seashore.
- 8. **Cape Kayaking** (based out of Dennis) provides kayak tours, beach walks, bird-watching, seal watching, and shell fishing techniques within the boundaries of the national seashore. They served 250 visitors and made trips to the national seashore three days a week for four weeks for a total of 200 hours.
- 9. **P-Town Parties** (based out of Provincetown) provides clambakes on the beach; the national seashore issues these activities through special use permits. They served 633 visitors.

ORV Permit Sales

Figure 9 shows the permitting sales history for ORVs and SCVs within the national seashore from 2000–2014. Compared to the stormy weather in 2012 there were no major weather events that affected ORV use during the 2013 season. Total permit sales revenue increased by \$1,550 or by 0.4% in 2013 when compared to 2012. Total permit sales have declined 34% from a high of 6,164 permits in 2005 to 4,082 permits in 2013. However, total permit sales have been somewhat consistent over the five-year period from 2010–2014, ranging from approximately 4,000–4,500 total permits sold.

There were multiple weather events that affected ORV use during the 2014 season. The spring high tides caused two total vehicle closures of the ORV corridor and tropical storm Arthur closed the corridor over the July 4th weekend. Total permit sales revenue decreased by 0.8% when compared to 2013 sales; however, seasonal ORV permits increased 1.21% from 1,397 in 2013 to 1,414 for the 2014 season. The weekly ORV permits were down 0.75% from 2,514 in 2013 to 2,495 in 2014. Seasonal SCV permit sales decreased in 2014 from 95 issued in 2013 to 88 issued in 2014. Weekly SCV permit sales continued to decline by 31.57% in 2014 with 52 permits issued for 2014 compared with 76 for 2013. When compared to 2013, sales in 2014 overall sales declined only slightly. Portions of the North District national seashore staff, including portions of the Natural Resource Management Division shorebird staff are funded by the sale of ORV permits each year.



Source: 214 Cape Cod National Seashore Off-Road Vehicle Activity Report

FIGURE 9. ORV PERMIT SALES HISTORY 2004–2014

Influence of Climate Change on Socioeconomics

As stated earlier, climate change, which is anticipated to affect temperature, precipitation, frequency and intensity of extreme events (storms and drought), and accelerated sea level rise, can accelerate erosional processes causing beaches to erode and narrow. As beaches narrow, the lack of dry beach, especially at high tide, forces beachgoers and the highly mobile plover broods to come in close contact with one another, increasing the frequency and probability of human disturbance. The increased disturbance may result in the need for additional restrictions on recreational activities to prevent disturbance. The narrowing of beaches can also result in closures of sections of the ORV corridor. Seashore staff have observed beach narrowing at Coast Guard, Marconi, and Race Point Beaches, and more frequent closures of the ORV due to loss of beach in recent years. The narrowing of beaches and resulting closures would have a negative impact on local businesses providing recreational equipment and services, as well as reducing sales of ORV permits decreasing seashore funding.

Methodology

Social impacts typically include effects on population growth, housing, and community facilities and services. Economic impacts are often expressed in terms of the number and types of jobs supported by the national seashore, national seashore spending, visitor use at the national seashore, and the associated changes in the surrounding community in the form of visitor spending.

Resource-specific context for assessing impacts of alternatives to socioeconomics includes:

The effect of changes in the level of visitor use at the national seashore, which contributes to visitor spending in the surrounding communities.

The effect of changes in national seashore staffing and spending to operate the national seashore.

IMPACTS OF ALTERNATIVE A: NO ACTION

Under alternative A, shorebirds at the national seashore would continue to be managed under the current standard operating procedures (1994 rev. 2012). There would be no changes in existing access and use restrictions on visitors, commercial services, or park operations and spending. Therefore, alternative A would not result in any changes to the current socioeconomic scenario.

Cumulative Impacts. Alternative A would have no impacts on socioeconomics; therefore, there are no cumulative impacts.

Conclusion. Overall, alternative A would result in no change to socioeconomics. There would be no cumulative impacts.

IMPACTS OF ALTERNATIVE B: INCREASED PROTECTION AND FLEXIBLE MANAGEMENT PLUS ADDITIONAL MANAGEMENT OF PREDATOR IMPACTS (NPS PREFERRED ALTERNATIVE

Alternative B provides a balance between maintaining recreational opportunities for visitors and increasing these opportunities in some areas while maintaining protection for shorebirds and expanding protection in other areas. Area closures and activity restrictions would be expanded to more areas in the park outside of high visitor use areas and lengthened by two weeks in most cases to increase protection for staging and migratory shorebirds. In addition, with selective predator removals, first nesting attempts may be more successful due to reduced predation on eggs and chicks, leading to fewer re-nesting attempts, which would shorten the nesting season and allow vehicle and visitor restrictions to be lifted sooner. This balancing of recreational opportunities would allow local businesses that rely on tourism and recreational use to have more consistency and predictability in business forecasting and planning.

Under a commercial use authorization, Art's Dune Tours would continue to have access to the ORV corridor with temporary closures of ORV routes during the summer season due to tides, beach configuration, and nesting and staging/migrating birds resulting in no change to current conditions. If shorebirds have successful first nesting attempts and chicks fledge earlier in the season, restrictions on the ORV corridor may be lifted sooner in the late summer season, which would result in beneficial effects to the tour operator later in the season.

Flyer's Boat Rentals would experience periodic boat landing closures at Long's Point. Closures under alternative B may be more frequent than under existing conditions and therefore, more adverse if tours and rentals are canceled. As they currently do, the tourist-related businesses on the Cape would continue to need to keep apprised of temporary beach and ORV route closures and adjust tours and destinations accordingly.

Other businesses with permitted commercial use authorizations would continue to experience periodic closures of some beaches to boaters and surfers. With 550 miles of shoreline along the Cape, outside the national seashore, and numerous marshes, ponds, and rivers, these businesses would be able to operate in many areas outside the national seashore. Sections of Nauset Marsh Channel and mud/sand flats may be closed (with rerouting options) more frequently under this alternative, resulting in the need for businesses to plan for using alternative routes or finding other destinations.

Visitors recreating and wildlife watching at the national seashore would continue to benefit the local economies through consumption of goods and services, equipment rentals, and other expenditures associated with recreational opportunities within the national seashore. Alternative B may result in changes in consumer spending. Some visitors may change plans and visit other destination on the Cape due to additional restrictions. The national seashore could see an increase of visitor during the late summer if restrictions are lifted earlier resulting in more local spending.

National seashore management and staff would coordinate with wildlife specialists from the USDA APHIS-Wildlife Service to implement lethal predator management removal providing special status shorebird species protection. Most of the contracted funding would be spent locally but it would not result in an economic increase or decrease.

Cumulative Impacts. Actions outside the national seashore and within the surrounding region would have an effect on socioeconomics include an ORV ban in Eastham, ORV use in Orleans, and additional recreational restrictions at the Monomoy National Wildlife Refuge. The ORV ban and additional restrictions at Monomoy would have an adverse impact on socioeconomics due to potential reduction in visitor spending and rentals, while the town of Orleans would allow for consistent ORV access resulting in a beneficial effect. The impact of alternative B, in conjunction with the impacts of these actions, would result in both beneficial and adverse cumulative impacts on socioeconomics and would occur over a long time period. Alternative B would contribute imperceptible adverse and beneficial increments to the overall cumulative impact because the number of visitors and visitor spending is not expected to change from current conditions.

Conclusion. Under alternative B, adverse impacts would continue to occur during periodic beach and ORV corridor vehicle closures because some visitors may avoid visiting the Cape. Some visitors may opt to visit other destinations on the Cape due to restrictions or visit at different times of the year; however, businesses would continue to support visitors that visit the Cape, which would result in no change to the local economy. Businesses that rely on tourism and recreation would benefit from more predictable restrictions and closures, and therefore plan accordingly. Beneficial impacts to socioeconomics would result from more consistent use of life-guarded beaches, a likely decrease in the length of the shorebird breeding and nesting protection season, and an increase in the number of recreational users having access to some beaches and vehicle access along the ORV corridor during late summer. Alternative B would contribute imperceptible beneficial and adverse increments to the overall cumulative impact. The effects of alternative B could result in increased spending by visitors in local communities and at the national seashore during the late summer season. Overall, alternative B would not generally change existing socioeconomic conditions. However, lifting restrictions earlier in the season could result in increased recreational user days and correspondingly increased spending by recreationists in local communities and at the national seashore. This would be slightly more beneficial than alternative A.

IMPACTS OF ALTERNATIVE C: CURRENT MANAGEMENT ACTIONS PLUS ADDITIONAL MANAGEMENT OF PREDATOR IMPACTS

Under alternative C, current management actions would remain in place with the addition of lethal selective predator management and total ban on kitesurfing. This means that socioeconomic conditions would generally remain the same. There is potential for additional beneficial impacts under alternative C because of possible lifting of beach and ORV corridor vehicle restrictions earlier in the season due to more successful first nesting attempts by special status shorebird species. This may extend the beach-going season and tour operators to resume business earlier, meaning fewer visitors may change their plans or they may extend their visit, resulting in additional spending. ORV permit sales would not be expected to change due to shorebird management; permit sales revenue

would continue to fund a portion of seashore staff. Businesses that support or benefit from kitesurfing activities could see a small adverse impact from the year round ban.

Cumulative Impacts. Actions outside the national seashore and within the surrounding region would have an effect on socioeconomics include an ORV ban in Eastham, ORV use in Orleans, and additional recreational restrictions at Monomoy National Wildlife Refuge. The ORV ban and additional restrictions at Monomoy would have an adverse impact on socioeconomics due to potential reduction in visitor spending and rentals, while the town of Orleans would allow for consistent ORV access resulting in a beneficial effect. The impact of alternative C, in conjunction with the impacts of these actions, would result in both beneficial and adverse cumulative impacts on socioeconomics and would be over a long time period, with alternative C contributing a slight beneficial and possibly a slight adverse increment to the overall cumulative impacts.

Conclusion. Overall, alternative C would not generally change existing socioeconomic conditions. However, the use of lethal selective predator management may allow shorebird breeding and nesting restrictions to be lifted earlier in the season, therefore, resulting in a slightly greater, direct beneficial effect than alternative A. Alternative C would contribute an imperceptible beneficial increment to the overall cumulative impact. Alternative C would also contribute an imperceptible adverse increment due to total ban on kitesurfing. The effects of alternative C could result in an increase in recreational user days and correspondingly increased spending by recreationists in local communities and at the national seashore. This would contribute a minor beneficial effect to the local economy. Lethal predator management activities would contribute negligibly to the local economy through increased national seashore spending.

IMPACTS OF ALTERNATIVE D: MAXIMUM SHOREBIRD PROTECTION WITHOUT ADDITIONAL MANAGEMENT OF PREDATOR IMPACTS

Under alternative D, all historic shorebird use areas and other priority habitats including entire sections of beaches (i.e., from bluff toe to waterline), would be closed except for the six life-guarded beaches.

Under alternative D, most, if not all of the ORV corridor and boat landing sites would be closed from March 15 until October 15. Art's Dune Tours would have minimal opportunities to offer ORV tours of the front beach during the peak visitation period in the national seashore. Pole Line Road, when open, would not be available for commercial use. Flyer's Boat Rentals would also experience landing closures at Long's Point. These closures would require changes to where ORVs and boaters can access and could result in some loss of business during the peak visitation period. Restrictions on the ORV corridor and boating may be lifted sooner in the late summer season if first nesting attempts are successful.

Businesses with permitted commercial use authorizations would likely be operating at a minimum in the national seashore. With 500 miles of shoreline along the Cape outside the national seashore and numerous marshes, ponds, and rivers, some businesses would be able to operate in many areas outside the national seashore.

Local economies may experience a reduction in consumption of goods and services, equipment rentals, and other expenditures associated with beach closures and diminished recreational and wildlife watching opportunities in the national seashore. The tourist-related businesses on the outer Cape could experience decreases in sales due to beach restrictions and temporary closures during the peak visitation period. Some visitors may opt to visit other locations outside the national seashore with fewer restrictions on activities, or choose not to vacation on Cape Cod.

Alternative D may reduce NPS support to the local economy because of changes in spending. Less staff time would be allocated to monitoring nesting and staging shorebirds, patrolling and interacting with visitors, implementing high-tide closures and detours. Symbolic fencing would still be installed, but there would be less need for daily adjusting of the fenceline and buffers due to complete closures of areas. This alternative may result in less seasonal staff being hired. Less funds would be allocated to purchasing supplies. The national seashore would lose revenue generated by ORV permit sales; however, this reduction would be offset by the reduced need for seasonal staff.

Cumulative Impacts. Actions outside the national seashore and within the surrounding region would have an effect on socioeconomics including the ORV ban in Eastham, ORV use in Orleans, and additional recreational restrictions at Monomoy National Wildlife Refuge. The ORV ban and additional restrictions at Monomoy would have an adverse impact on socioeconomics due to potential reductions in visitor spending and rentals, while the town of Orleans would allow consistent ORV access resulting in a beneficial effect. The impact of alternative D, in conjunction with the impacts of these actions, would result in adverse cumulative impacts on socioeconomics and would be over a long time period. Alternative D would contribute noticeable adverse increments to the overall cumulative impact because visitor and park spending would likely decrease from current conditions.

Conclusion. Alternative D would result in adverse impacts to socioeconomics. Art's Dune Tours may find it difficult to continue operations within the national seashore. Visitors might contribute less to the local economy due to temporary beach closures and diminished recreational opportunities. While some visitors may shift to other activities, including concession-based activities, other visitors may avoid the Cape altogether. The current NPS workforce and supply purchases would be slightly reduced resulting in direct and indirect adverse socioeconomic impacts to local economies. Alternative D would also contribute to overall adverse cumulative impacts due to reduced visitor/recreation/wildlife watching days. Impacts to the local economy resulting from the implementation of alternative D would be greater than the other three alternatives; recreational activities would be supported only in specific areas of the national seashore during the peak visitation period, resulting in less visitor spending. Although the effects of reduced national seashore staffing and expenditures would be minor, the changes to visitor spending would have a noticeable adverse effect to the local economy.

Chapter 4: Consultation and Coordination

CHAPTER 4: CONSULTATION AND COORDINATION

SCOPING

INTERNAL SCOPING

Scoping is a process to identify the resources that may be affected by a project proposal and to explore possible alternative ways of achieving the proposal while minimizing adverse impacts. Internal scoping was conducted by an interdisciplinary team of professionals from Cape Cod National Seashore. Interdisciplinary team members met numerous times, beginning in the spring of 2011, to discuss the purpose and need for the project; various alternatives; potential environmental impacts; past, present, and reasonably foreseeable projects that may have cumulative effects; and best management practices. The team also gathered background information and discussed public outreach for the project.

EXTERNAL SCOPING

External scoping was initiated with the distribution of a scoping letter to inform the public of the proposal to protect shorebirds, to generate input on the preparation of this environmental assessment. A scoping meeting was held on May 26, 2011, and comments were received during the scoping period from May 26, 2011, through August 5, 2011. Scoping letters were mailed to various federal and state agencies and other interested parties on the national seashore mailing list. A press release was also sent to local news organizations. In addition, the scoping letter was posted on the NPS Planning, Environment, and Public Comment (PEPC) website.

During the scoping period, the National Park Service received 47 pieces of correspondence from the general public and organizations.

AGENCY CONSULTATION

Consultation under Section 7 of the Endangered Species Act – On January 15,2010, in accordance with the requirements of Section 7(a) of the Endangered Species Act of 1973, Cape Cod National Seashore initiated a formal consultation on the potential impacts of implementing flexible management options for federally listed piping plovers (*Charadrius melodus*) nesting on or near high-volume beach access points. In a letter dated May 11, 2010, the US Fish and Wildlife Service issued a biological opinion, including an incidental take permit for the 2010–2011 nesting seasons. In a letter dated April 13, 2012, the national seashore requested an extension to this biological opinion to cover the 2013–2014 nesting seasons and again on January 26, 2014, to cover the 2015–2020 nesting seasons, which was granted. Consultation with the US Fish and Wildlife Service under section 7 has been ongoing through development of the shorebird management plan and this plan and environmental assessment incorporates their information and recommendations.

Section 106 of the National Historic Preservation Act – In accordance with section 106 of the National Historic Preservation Act, the National Park Service will provide the Massachusetts SHPO an opportunity to comment on the effects of this project with regard to historic properties. The National Park Service submitted an informational scoping letter to the SHPO on June 3, 2011.

Federal Consistency Review under the Coastal Zone Management Act – The Coastal Zone Management Act of 1972 gives states the authority to review federal projects to ensure they meet state standards articulated in their coastal zone management plans through a process called federal

consistency review. Federal consistency review is required for most projects that: (1) are in or can reasonably be expected to affect a use or resource of the Massachusetts coastal zone, and/or (2) require federal licenses or permits, receive certain federal funds, are a direct action of a federal agency, or are part of outer continental shelf plans for exploration, development, and production.

The current list of NPS activities that have been determined by Massachusetts to have reasonably foreseeable effects on coastal uses or resources and therefore may be subject to federal consistency review by the Massachusetts Office of Coastal Zone Management (2011) without further approval from the National Oceanic and Atmospheric Administration or other federal agency includes: "location, design, construction, or disposal of facilities; real property acquisition or disposal." Listed USDI license or permit activities include: "Outer Continental Shelf Lands Act Section 5(e) granting rights-of-way for oil and gas pipelines in the Outer Continental Shelf and Endangered Species Act section 10 permits." None of these activities are a part of this proposed management plan and therefore no further consultation is required.

Chapter 5: Appendixes, References, Glossary, and Preparers

CHAPTER 5: APPENDIXES, REFERENCES, GLOSSARY, AND PREPARERS

APPENDIX A: USFWS CORRESPONDENCE

MAY 2010: USFWS BIOLOGICAL OPINION TO NATIONAL SEASHORE RE: FLEXIBLE MANAGEMENT

CHAPTER 5: APPENDIXES, REFERENCES, GLOSSARY, AND PREPARERS



United States Department of the Interior



FISH AND WILDLIFE SERVICE

New England Field Office 70 Commercial Street, Suite 300 Concord, NH 03301-5087 http://www.fws.gov/newengland

May 11, 2010

Mr. George F. Price, Jr. Superintendent Cape Cod National Seashore 99 Marconi Site Road Wellfleet, MA 02667

Dear Mr. Price:

This responds to your January 15, 2010 request for formal section 7 consultation in regard to the flexible management of federally-listed threatened piping plovers (Charadrius melodus) at two beaches on Cape Cod National Seashore (Seashore) in Massachusetts. This document represents the U.S. Fish and Wildlife Service's (Service) Biological Opinion (BO) on the effects of the action on the piping plover in accordance with section 7 of the Endangered Species Act of 1973, as amended (16 U.S.C. 1531 et seq.) (ESA). The BO is based on information provided in your January 15, 2010 project proposal and amendments to the proposal, electronic correspondence and telephone calls between Seashore and New England Field Office (NEFO) staff.

I. CONSULTATION HISTORY

October 26, 2009 – Meeting among Seashore, Service regional, and NEFO staff to review 2009 plover breeding season issues, including limited pedestrian visitation at Marconi Beach as a result of the unusually narrow beach and one nesting pair near the staircase entry. Management options for the 2010 season were also discussed.

November 11, 2009 - Telephone call between the Seashore and NEFO to discuss management options.

December 12, 2009 - Telephone call between the Seashore and NEFO outlining section 7 consultation procedures and requirements to initiate formal consultation.

December 21, 2009 - Telephone call between the Seashore and NEFO reviewing flexible management options.

January 15, 2010 - Letter to NEFO from the Seashore requesting initiation of formal section 7 consultation.

2

February 2, 2010 - Electronic correspondence from the Seashore to NEFO providing a revised project description.

March 18, 2010 - Letter to NEFO from the Seashore amending the project description to include selective predator management.

April 2, 2010 - Electronic correspondence from NEFO to the Seashore providing the draft BO for review and comment.

April 8, 2010 — Electronic correspondence from the Seashore to NEFO submitting an overview of Cape Cod National Seashore Selective Predator Management Program 2010.

April 14, 2010 - Electronic correspondence from the Seashore to NEFO providing comments on the draft BO.

April 26 - 28, 2010 - Electronic correspondence and telephone conversations between the Seashore and NEFO regarding the Seashore's decision not to implement selective predator management in 2010. The Seashore will prepare a comprehensive shorebird management plan including a review of selective predator management as a possible tool to enhance shorebird productivity in the future.

II. BIOLOGICAL OPINION

This BO addresses the effects of all activities associated with the Seashore's proposed management of pedestrian access in occupied piping plover breeding habitat at one to two beaches in the context of the Seashore's ongoing intensive piping plover conservation program.

DESCRIPTION OF THE PROPOSED ACTION

The Seashore, a unit of the National Park Service located on outer Cape Cod in Massachusetts, is comprised of 44,600 acres of marine, estuarine, freshwater, and terrestrial ecosystems (http://www.nps.gov/Seashore/naturescience/index.htm). Nearly five million people visit the Seashore annually. The beaches, sand spits and tidal flats of the Seashore are used by breeding piping plovers and recreational visitors, requiring intensive management to maintain and promote piping plover recovery while allowing concurrent recreational use.

Two of the most frequently visited beaches, Marconi and Coast Guard Beaches, provide suitable nesting habitat for piping plovers, although much of Marconi Beach is not considered to be prime ("A-ranked") nesting habitat (MADFW 1996). Historically these beaches have been wide enough to permit pedestrian passage past piping plover nests. In 2009, Marconi Beach eroded to a width of approximately 20 to 60 meters from mean high tide to the base of the dune scarp. That summer, a piping plover nest was located immediately south of the sole pedestrian access point. The Seashore erected a buffer around the nest as recommended by the Service's Guidelines for managing recreational activities in piping plover breeding habitat on the U.S. Atlantic Coast to

3

avoid take under Section 9 of the Endangered Species Act (Guidelines) (USFWS 1994) to protect the nesting pair from disturbance by pedestrians. The symbolically-fenced (stake and twine) buffer prevented use of the recreational beach adjacent to the stairway and, at high tide, prevented pedestrian passage to the beach south of the closure. Up to three staff members were required to monitor the plovers and guide visitors to open parts of the beach.

Marconi Beach receives approximately 10,000 to 13,000 visitors per week during the summer season. If piping plovers were to nest simultaneously on either side of the access point when the beach is narrow, a total closure could result in a significant loss of visitor use of the beach and economic impacts to the surrounding community. The action proposed by the Seashore consists of limited flexible management to allow visitation of Marconi Beach, Coast Guard Beach or other life-guarded pedestrian beaches in the event piping plovers nest near access points, and when strict adherence to the Guidelines would otherwise require beach closures.

The flexible management actions proposed by the Seashore will be implemented at no more than two pedestrian beaches if they meet the following criteria: 1) high pedestrian visitation similar to Marconi or Coast Guard Beaches; and 2) severe erosion. The eroded beach must be so narrow that pedestrian access is restricted to low tide if the Service's recommended buffer of a 50-meter radius around a nest were to be implemented. Moreover, should it be determined that two beaches need pedestrian access past suitable plover nesting habitat, no more than 250 meters at one beach and 150 meters at a second beach will be managed using the proposed actions for a maximum of 400 meters of beach park-wide. The Seashore estimates that the proposed management may affect one to three pairs of plovers during the years that it is implemented. It is anticipated that within the 250-meter section of unfenced beach, no more than two plover pairs would be affected, and within the 150-meter section of unfenced beach, one plover pair would be affected. The Seashore will monitor the flexible management area daily to assess whether additional pairs are attempting to establish territories. If the Seashore observes a fourth pair attempting to establish a territory within the flexible management area, one pair will be managed according to the Guidelines.

The Seashore will continue to manage piping plovers on pedestrian and recreational vehicle beaches according to past practices and consistent with the Guidelines, with the exception of the placement of symbolic fencing of up to 400 meters of beach. Specifically, the Guidelines require that:

- On portions of beaches that receive heavy human use, areas where territorial plovers are
 observed should be symbolically fenced to prevent disruption of territorial displays and
 courtship.
- On beaches where pedestrians...or other recreational users are present in numbers that
 could harm or disturb incubating plovers, their eggs, or chicks, areas of at least 50-meter
 radius around nests above the high tide line should be delineated with warning signs and
 symbolic fencing.
- In cases where the nest is located less than 50 meters above the high tide line, fencing should be situated at the high tide line.
- Fencing around nests should be expanded in cases where the standard 50-meter radius is inadequate to protect incubating adults or unfledged chicks from harm or disturbance.

4

The Seashore proposes specific management actions that will permit pedestrian passage past piping plover nests on no more than 400 meters of extremely narrow beaches in contrast to Service recommendations for fencing piping plover habitat. These new actions include:

- No installation of symbolic fencing at up to 250 meters of suitable nesting habitat adjacent to a pedestrian access point regardless of plover presence and/or breeding behavior (including nest scraping or courtship behavior).
- 2. No installation of predator exclosures (wire cages placed around nests, a key management tool in the early years of the recovery program) irrespective of documented predator presence should plovers establish a nest in the unfenced area and it is deemed likely that the adults could be harmed by flying into the exclosure if startled.
- 3. Installation of a lateral buffer of at least 40 meters on either side of the nest found within areas proposed for flexible management and a smaller buffer between the nest and high tide line. The reduced buffer will allow a pedestrian corridor between the nest and high tide line, but provide only a minimal buffer between the nest and pedestrians.
- 4. A reduced buffer for broods from nests hatched within the flexible management area as a travel corridor and refuge for chicks; however, a pedestrian corridor will be maintained between the mean high tide line and the symbolically-fenced buffer.
- Daily monitoring of the flexible management area to assess the number of piping plovers attempting to establish territories or nests.

The proposed flexible management will be implemented as needed in 2010 and 2011 while the Seashore prepares and finalizes a Comprehensive Shorebird Management Plan (S. Hall, Cape Cod National Seashore, pers. comm. April 28, 2010). The Comprehensive Shorebird Management Plan will identify and address the need for future flexible management, as well as additional conservation measures that might be used to offset losses from potential flexible management actions. Conservation measures that are not included in the proposed flexible management could include the use of selective predator management to enhance piping plover and other shorebird productivity, as well as mitigation actions not identified in this proposal.

Conservation measures

Long-standing beneficial monitoring and management actions implemented by Seashore staff include but are not limited to the following (management is described on pages 2-4 of the Project Proposal):

- Suitable piping plover nesting habitat and an ORV travel corridor are symbolically fenced with stakes and twine and posted with "area closed" signs in early April. The travel corridor is carefully monitored and relocated as needed in order to avoid disturbing breeding plovers (NPS 2007).
- Nests are located and approximate hatch dates determined through intensive monitoring.
- Predator exclosures are erected around nests unless risks are deemed to outweigh benefits, and checked daily.
- All nests are checked daily to determine sufficiency of buffers and need to install or remove predator exclosures.

5

- Broods are monitored daily; broods near ORV corridors are often monitored twice a day.
- Productivity is documented and annually reported to the Massachusetts Division of Fisheries and Wildlife.
- Seashore staff conducts piping plover outreach to visitors through personal encounters, presentations and informational signage, and patrols beaches to ensure compliance with Seashore regulations.
- The Seashore maintains an extensive volunteer program to assist in plover and other shorebird conservation activities.

STATUS OF THE SPECIES

Piping plovers are small, sand-colored shorebirds approximately seven inches long (18 cm) with a wing span of approximately 15 inches (38 cm). The piping plover was listed as threatened in its Atlantic Coast breeding range under provisions of the ESA on January 10, 1986. The Atlantic Coast population breeds on coastal beaches from Newfoundland to North Carolina (and occasionally in South Carolina), and winters along the Atlantic Coast from North Carolina southward, along the Gulf Coast, and in the Caribbean. In 1996, the Service approved a revised recovery plan for the Atlantic Coast piping plover population (USFWS 1996). No critical habitat, as defined by the ESA, has been designated for the breeding habitat of the Atlantic Coast population.

The following is a summary of general life history drawn from the revised Atlantic Coast piping plover recovery plan (USFWS 1996) and the Piping Plover 5-Year Review: Summary and Evaluation (USFWS 2009b), unless otherwise stated.

Breeding

Piping plovers begin returning to their Atlantic Coast nesting beaches in early March. By early April, males begin to establish and defend territories and court females. Piping plovers are generally monogamous within a given year, but usually shift mates between years, and only occasionally between nesting attempts in a given year. Plovers are known to breed at one year of age, but the rate at which this occurs is unknown.

Piping plovers nest above the high tide line on coastal beaches, sand flats at the ends of sand spits and barrier islands, gently sloping foredunes, blowout areas behind primary dunes, sparsely vegetated dunes, and overwash areas cut into or between dunes. Clutch size is generally four eggs, and eggs are usually incubated for 27-30 days before hatching. Incubation is shared equally by both sexes. As a rule, piping plovers fledge only a single brood per season, but may re-nest several times if previous nests are lost.

6

Piping plovers are territorial nesters, defending both nesting and brood rearing territories from conspecifics (Wilcox 1959; Cairns 1977). Observed nesting densities are highly variable. Wilcox (1959) reported that nests of adjacent pairs are usually spaced 200 feet or more apart and are seldom closer than 100 feet. Although nesting density is partly a function of available birds (USFWS 1996), nesting densities also vary with habitat quality. Provisional density objectives for Massachusetts piping plover habitat described in a 1996 Conservation Plan (MADFW 1996) ranged from 24 pairs per mile for "A+"-ranked habitat to two pairs per mile for lower quality "C"-ranked habitat. Elias-Gerken (1994) noted contrasting densities of pairs within her study area on New York's central barrier islands; in 1992, she located 2.1 pairs per kilometer on Westhampton Island and 1.8 pairs per kilometers on Jones Island, compared with 0.2 pair per kilometers on Fire Island.

Upon hatching, flightless piping plover chicks may walk hundreds of meters from the nest site during their first week of life (Table 1 in USFWS 1996). Adults lead the chicks to and from feeding areas, shelter them from harsh weather, and protect young from perceived predators. Jones (1997) studied home ranges of piping plovers at the Cape Cod National Seashore in Massachusetts and observed that most broods moved an average of 500 meters (~1,600 ft.) from their nests after hatching and before fledging. Two plover families with chicks within 16 to 21 days old were found to forage up to 1,000 meters (~3,300 ft) from their nests. Plover broods have also been observed to move up to 1,600 meters (~1 mile) from their nest and back in one day, and have moved maximum distances of more than 4,000 meters (~2.5 miles) before fledging (Jones 1997).

Chicks remain together with one or both parents until they fledge (are able to fly) at 25 to 35 days of age. Depending on the date of hatching, unfledged chicks may be present on beaches from late May through late August, although most have fledged by the end of July.

Adult piping plovers generally demonstrate nest site fidelity, returning to the same breeding beach or a nearby beach in consecutive years, while fidelity of first-time Atlantic Coast breeders to natal sites is low. In New York, Wilcox (1959) recaptured 39% of the 744 adult plovers that he banded in prior years (many were recaptured during several successive seasons and all but three of them were re-trapped in the same nesting area), but recaptured only 4.7% of 979 plovers that he banded as chicks. He also observed that males exhibited greater fidelity to previous nest sites than females. Strauss (1990) observed individuals that returned to nest in his Massachusetts study area for up to six successive years, but mean distance between natal and breeding sites was 25.3 kilometers (n=6, range 9-40 kilometers). Also in Massachusetts, 13 of 16 birds banded on one site were resighted the following season, with 11 nesting on the same beach (MacIvor et al. 1987). Of 92 adults banded on Assateague Island, Maryland, and resighted the following year, 91 were seen on the same site, as were eight of 12 first-year birds (Loegering 1992).

Piping plovers rarely move great distances from one nest site to another after a nest failure. In a four-year study on outer Cape Cod, MacIvor (1990) documented only three adult plovers among 101 uniquely identifiable color-banded breeding pairs that changed beaches between re-nest

Conspecifics are other members of the same species; in this case, other piping plovers.

7

attempts in the same year. Distances from first nest site to re-nest site ranged from 8 to 23 miles (13 to 37 kilometers). Review of detailed breeding records for an estimated 501 pairs of piping plovers breeding in Massachusetts in 1999 by Melvin and Mostello (2000) included at least 14 pairs suspected of re-nesting at new territories on the same beach or at more than one site.

Plover foods consist of invertebrates such as marine worms, fly larvae, beetles, crustaceans, and mollusks. Feeding areas include intertidal portions of ocean beaches, overwash areas, mudflats, sand flats, wrack lines, and shorelines of coastal ponds, lagoons or salt marshes. Feeding activities of both adults and chicks occur during all hours of the day and night.

Factors affecting piping plovers

Loss and degradation of habitat due to development and shoreline stabilization have been major contributors to the species' decline. Beaches throughout the plover's range are affected by federal and non-federal actions, including inlet management, beach nourishment, dune construction, and dune stabilization. For example, throughout much of the New York-New Jersey recovery unit, periodic beach nourishment has interfered with natural coastal processes by precluding formation of newly-forming inlets, overwash zones, and accreting beach habitats that would create or revitalize piping plover nesting and foraging habitats (USFWS 2009b).

Continued efforts to conserve high quality habitats are warranted, but overall threats from recent or proposed projects are low in the New England recovery unit (USFWS 2009b). Since completion of the 1996 revised recovery plan, only one formal section 7 consultation has been conducted for a project involving habitat modification or degradation in New England (USFWS 2008). Informal consultations with the U.S. Army Corps of Engineers have resulted in project modifications to avoid direct and indirect adverse effects (including indirect effects from project-induced beach recreation) of beach nourishment or inlet dredging. Projects with the potential to degrade habitat have been proposed from time to time, but few have been implemented (USFWS 2009b). Although effects from past habitat loss and modification have diminished the piping plover's habitat base in New England, many high quality habitats remain, and piping plovers breed productively on a wide range of microhabitats (Jones 1997).

Disturbance by humans and pets often reduces the functional suitability of habitat and causes direct and indirect mortality of eggs and chicks. Recreational use of piping plover beaches includes pedestrian and vehicular activities. Unmanaged pedestrian and non-motorized recreational activities can be a source of both direct mortality and harassment of piping plovers. Pedestrians may disrupt plovers during territory establishment, courting, egg-laying and chick rearing. Intense pedestrian use of plover beaches may also prevent chicks from foraging, separate chicks from adults, and increase chicks' vulnerability to predation.

Most vehicle use in the vicinity of piping plovers in the New England recovery unit and elsewhere is managed in accordance with the Guidelines, although there are annual incidences of illegal beach driving. Vehicles can crush eggs (Wilcox 1959; Tull 1984; Burger 1987; Patterson et al. 1991; Shaffer and Laporte 1992) as well as adults and chicks. Plover nests and eggs are particularly difficult to detect during the six-to-seven-day egg-laying phase prior to initiation of full-time incubation, and are therefore vulnerable to destruction if nesting habitat is not protected

8

with symbolic fencing and signage. However, the mobility of newly-hatched chicks does not lessen the susceptibility to destruction by vehicles. For example, in Massachusetts and New York, biologists documented 14 incidents in which 18 chicks and two adults were killed by vehicles between 1989 and 1993 (Melvin et al. 1994). Goldin (1993) compiled records of 34 chick mortalities (30 on the Atlantic Coast and four on the Northern Great Plains) due to vehicles. Biologists that monitor and manage piping plovers believe that many more chicks are killed by vehicles than are found and reported (Melvin et al. 1994).

Vehicles also significantly degrade piping plover habitat or disrupt normal behavior patterns. They may harm or harass plovers by crushing wrack into the sand and making it unavailable as cover or a foraging substrate (Hoopes et al. 1992; Goldin 1993), by creating ruts that can trap or impede movements of chicks (Jacobs 1988, in litt.), and by preventing plovers from using habitat that is otherwise suitable (MacIvor 1990; Strauss 1990; Hoopes et al. 1992; Goldin 1993; Hoopes 1994). Vehicles that drive too close to the toe of the dune may destroy "open vegetation" that may also furnish important piping plover habitat (Elias-Gerken 1994).

As described in the revised recovery plan, beach-raking machines remove the plovers' wrackline foraging habitat and pose mortality risks due to crushing or sweeping up eggs and chicks. Several recent studies (Elias et al. 2000, Cohen et al. 2009) have confirmed the importance of wrack as a foraging habitat. Jones (1997) suggested presence of wrack as a primary factor explaining breeding success of piping plovers without bayside access at the Cape Cod National Seashore. Jones (1997) also cited the potential for beach-cleaning operations to degrade habitat, since piping plovers often place their nests near cobble, wrack, or other natural debris. Indiscriminant use of beach-raking machines is a continuing threat to Atlantic Coast piping plovers.

Noncompliant pet owners who allow their dogs off leash have the potential to flush piping plovers, and these flushing events may be more prolonged than those associated with pedestrians or pedestrians with leashed dogs. Unleashed dogs may chase plovers, destroy nests, and kill chicks.

Predation has been identified as a major factor limiting piping plover reproductive success at many Atlantic Coast sites and substantial evidence shows that human activities are affecting types, numbers, and activity patterns of predators, thereby exacerbating natural predation. Predators of piping plover eggs and chicks include foxes, skunks, raccoons, rats, opossums, crows, gulls, grackles, hawks and falcons, domestic dogs and cats, and ghost crabs (USFWS 1996). As with other limiting factors, the nature and severity of predation is highly site-specific. Boettcher et al. (2007) identified predation as "the primary threat facing plovers in Virginia." Review of egg losses from natural and artificial nests at Breezy Point, New York, found that gulls, crows, and rats were major predators (Lauro and Tanacredi 2002).

Free-roaming domestic and feral cats, particularly those associated with human-subsidized feral cat colonies, appear to be an increasing threat to piping plovers and other beach-nesting birds. Examples of sites where feral cats have been identified as substantial threats to piping plovers since 2006 include Seabrook, New Hampshire; Brookhaven and Southampton, New York; Cape May City and the Borough of Stone Harbor, New Jersey; Cape Hatteras and Cape Lookout

9

National Seashores, North Carolina (USFWS 2009b). Service biologists, state wildlife agencies, and conservation groups such as the American Bird Conservancy and National Audubon Society are working with local authorities and feral cat advocates to prevent and remove free-roaming cats in proximity to piping plover breeding areas.

Although predator numbers are undiminished or increasing, effectiveness of predator exclosures to protect piping plover nests has declined. Episodes of systematic harassment of incubating piping plovers (primarily by foxes, coyotes, and crows) and depredation at exclosures, elevated rates of nest abandonment, and incidents of adult mortalities associated with exclosed nests on the Atlantic Coast (Mostello and Melvin 2002; Melvin and Mostello 2003, 2007; USFWS 1996) and elsewhere (Murphy et al. 2003) have caused managers to use exclosures more selectively. Cohen et al. (2009) found that exclosures improved nest survival, but not overall reproductive output on Westhampton Island, New York study sites, a result that has been echoed by studies of other plover species and of piping plovers in their Northern Great Plains breeding range (Neuman et al. 2004).

As effectiveness of exclosures has declined, managers have increased selective predator removal activities at many sites throughout the U.S. Atlantic Coast range (e.g., USDA 2006; NPS 2007; Cohen et al. 2009). Most predator removal efforts have focused on mammalian predators, but gulls and crows have been targeted at some sites (e.g., USFWS 2007; Brady and Ingelfinger 2008; USDA 2006). Boettcher et al. (2007) state that predator management is "one of the most important and expensive avian conservation measures being implemented on Virginia's barrier islands." Cohen et al. (2009) found that the number of chicks fledged per pair at Westhampton, New York increased with the annual number of cats and foxes trapped. Mean productivity at Maine sites where predator management was conducted was approximately double the productivity at sites without predator management in both 2007 and 2008 (USDA 2006). Productivity of piping plovers at Plymouth Beach, Massachusetts averaged 1.67 fledged chicks per pair during three years when foxes were removed, compared with 0.86 chick per pair during the preceding seven years (USWFS 2009a). Following selective crow removal at Crane Beach in Ipswich, Massachusetts in 2008, piping plover productivity was the highest since 1999 and exceeded 1.25 fledglings per pair for first time since 2002 (Brady and Ingelfinger 2008).

Since the 1986 listing, major oil spills affecting Atlantic Coast piping plovers have included the World Prodigy (RI - 1989), B.T. Nautilus (NY and NJ - 1990), North Cape (RI - 1996), and Anitra (NJ - 1996). Implementation of piping plover restoration plans using funds collected from the responsible party has been completed or is in progress for all of these spills.

In April 2003, the Bouchard No. 120 (B-120) fuel barge apparently struck bottom in Buzzards Bay, Massachusetts and released approximately 98,000 gallons of No. 6 fuel oil. Within 24 hours, an oil slick approximately 10 miles long and two miles wide was observed in the Bay. The spill continued to spread, affecting approximately 90 miles of shoreline in and beyond Buzzards Bay. Approximately 26 extant or historic piping plover beaches were located within the area affected by the B-120 oil spill. Of these 26 beaches, piping plovers were documented to have nested at 13 sites in 2003, of which 12 were oiled and subjected to clean-up activities. Over 60 oiled plovers were documented and up to 55 pairs of plovers could have been affected by the oil

10

and response activities. A natural resources damage assessment is underway that will quantify the injury (oil spill-induced mortality and lost productivity).

A detailed discussion of threats to Atlantic Coast piping plovers, including contaminants, wind turbines, effects of climate change and sea level rise and the reliability of effort and expenditures for conservation measures is found in the Piping Plover (*Charadrius melodus*) 5-Year Review: Summary and Evaluation (USFWS 2009b).

Rangewide Status and Recovery Objective

To facilitate an even distribution of the population, the Atlantic Coast piping plover recovery plan established four recovery units (Atlantic Canada, New England, New York-New Jersey, and Southern) and assigned a portion of the population target to each. These units are large enough that their overall carrying capacity should be buffered from changes due to natural habitat formation processes at individual nesting sites, while still assuring a geographically well-distributed population. Information indicates that most Atlantic Coast piping plovers nest within their natal region and that intensive regional protection efforts contribute to increases in regional piping plover numbers (USFWS 1996, 2009b).

Since listing under the ESA, the Atlantic Coast population has increased roughly 231%, from approximately 790 pairs to a preliminary estimate of 1,831 pairs in 2009 (USFWS 2010), while the United States portion of the population has almost tripled, from approximately 550 pairs to a preliminary estimate of 1,579 pairs. Even discounting apparent increases in New York, New Jersey, and North Carolina between 1986 and 1989, which likely were due in part to increased census effort, the population nearly doubled between 1989 and 2007. Population increases since 1989 have been highest in New England, followed by New York-New Jersey. Most growth in the Southern (DE-MD-VA-NC) recovery unit occurred between 2003 and 2005, while the Atlantic Canada population fluctuates from year to year with increases often quickly eroded in subsequent years (USFWS 2010).

While the observed population growth in recent decades is encouraging, periodic rapid declines in populations at the level of the individual recovery unit raise concerns about the long-term risk of extirpation faced by the Atlantic Coast population. For example, the Atlantic Canada population declined by 21% in just three years (2002-2005), and the southern half of the Southern recovery unit population declined by 68% in seven years (1995 - 2001). Pressure on Atlantic Coast beach habitat from development, human disturbance, and predation is widespread and unrelenting. The recovery of the Atlantic Coast piping plover population is occurring in the context of extremely intensive annual management that is implemented on almost all plover beaches, in both the United States and Atlantic Canada (USFWS 1996; RENEW 2003, 2004; Hecht and Melvin 2009).

The revised recovery plan for the Atlantic Coast piping plover (USFWS 1996) identified a recovery objective for delisting the species, as well as five criteria for meeting the recovery objective. The overall objective is to ensure the long-term viability of the Atlantic Coast plover population in the wild. Delisting of the Atlantic Coast piping plover population may be considered when the following criteria have been met:

H

- increase and maintain for five years a total of 2,000 breeding pairs, distributed among four recovery units;
- verify the adequacy of a 2,000-pair population of piping plovers to maintain heterozygosity and allelic diversity over the long term;
- achieve a five-year average productivity of 1.5 fledged chicks per pair in each of the recovery units;
- institute long-term agreements to ensure protection and management are sufficient to maintain the population targets and average productivity in each recovery unit; and
- ensure long-term maintenance of wintering habitat, sufficient in quantity, quality, and distribution to maintain survival rates for a 2,000-pair population.

The New England recovery unit target is a minimum of 625 pairs. In 2009, there were approximately 735 nesting pairs of piping plovers in New England with an average productivity of 1.04 chicks per pair (USFWS 2010). Although the New England recovery unit population has exceeded (or been within two pairs of) the abundance goal since 1998, the average productivity is below the 1.5 chicks/pair threshold needed to maintain a secure population. Inclement weather and increased predation on both adults and young are the primary contributing factors that have been identified as limiting productivity in recent years.

The importance of productivity in driving Atlantic Coast piping plover population increases over the last 20 years notwithstanding, demographic models for piping plovers indicate that even small declines in adult and juvenile survival rates will cause substantial increases in extinction risk (Melvin and Gibbs 1994; Wemmer et al. 2001; Larson et al. 2002; Calvert et al. 2006). Elevated mortality of adults or post-fledglings has the potential to quickly undermine the progress toward recovery achieved at breeding sites. Calvert et al. (2006) found lower return rates of juvenile (first-year) birds to the breeding grounds in Canada than was documented for populations breeding in Massachusetts (Melvin and Gibbs 1994), Maryland (Loegering 1992), and Virginia (Cross 1996) in the late 1980s and early 1990s. This is consistent with low positive and negative growth in the Atlantic Canada population despite very high productivity (relative to other breeding populations) and extremely low rates of dispersal to the United States (Calvert et al. 2006). Thus, maximizing productivity does not ensure population increases; management must focus simultaneously on all sources of stress on the population.

Ten non-jeopardy formal biological opinions have been written for projects within the New England recovery unit since 1997. Most of the consultations were with the U.S. Coast Guard for marine event permits for fireworks events in coastal areas of Connecticut and Massachusetts (Table 1). These activities occur once a year and require follow-up reporting to assess take. Due to permit conditions incorporated in marine event permits issued by the U.S. Coast Guard, no plover egg or chick losses have been documented during the fireworks events. One consultation was written for the Army Corps of Engineers for maintenance dredging and disposal of dredged material on plover habitat and ultimately resulted in improved management and long-term benefits to the population utilizing the nourished beach. The B-120 oil spill consultation was based on spill response measures undertaken by the U.S. Coast Guard that resulted in the incidental take of eight eggs due to abandonment. The consultation identified measures to avoid adverse effects from oil spill response activities, thereby providing future protection to piping

12

plovers under similar circumstances. One intra-service section 7 formal consultation with a National Wildlife Refuge managing piping plovers in Rhode Island recognized potential take of piping plovers or their chicks while limited numbers of vehicles were individually escorted when passing up to four broods.

Table 1. Previous biological opinions completed for piping plovers in New England.

Year	Project	Incidental 7	Project		
	Project	Amount/Extent of Take	Documented		
1997- 1998	Fireworks (Connecticut)	4 pairs of plovers and their broods/harassment	No mortality or loss of productivity	Yes	
1997	Fireworks (Massachusetts)	2 pairs of plovers/harassment	No mortality or loss of productivity	Yes	
1999	Beach nourishment/dredging (Maine)	2 pairs no productivity/harassment and mortality of young for the life of the project	1 pair 2002, no young, 1 pair 2003, 1 young	Yes, effects are ongoing	
2000	Fireworks (Massachusetts)	1 egg /mortality 4 broods/harassment	No mortality or loss of productivity		
2003	Fireworks (Connecticut)	2 pairs of plovers/harassment	No plovers present during event	Yes	
2004	B-120 Oil Spill Response – post spill consultation	8 eggs lost to abandonment	Additional unquantifiable take due to harassment	Yes	
2005 - 2007	Fireworks (Massachusetts)	1 egg lost to temporary abandonment, harassment of chicks younger than 10 days, up to 2 broods	No loss of eggs or chicks documented	Yes	
2008	Cape Wind Energy Facility (Massachusetts)	10 piping plovers over the 20-year life of the project	No loss, project not yet implemented	No	
2009	Quonochontaug Beach Management (Rhode Island)	2 chicks per year that may be harmed, harassed or killed by ORV use in occupied chick habitat	No mortality observed	On-going	
2009	Fireworks (Connecticut)	Harassment of 1 adult pair of plovers and mortality of one to four chicks if less than three days of age at time of fireworks.	No plovers present during event (nest abandoned prior)	Yes	

ENVIRONMENTAL BASELINE

The Cape Cod National Seashore monitors and manages piping plovers on 24 beaches located within the Seashore's approximately 40 miles of shoreline from Eastham to Provincetown, Massachusetts, approximately 30 miles of which may be suitable piping plover habitat of varying quality (MADFW 1996). The Seashore is divided into two districts: North District includes all beaches in Provincetown and Truro, South District includes all beaches in Eastham and

13

Wellfleet. Some North District beaches allow off-road vehicle use as well as pedestrian use, while South District beaches are only used by pedestrians.

The Seashore manages piping plovers according to state and federal guidelines (MADFW 1993; USFWS 1994; details on pages 2–4 of the Project Proposal) in order to avoid adverse effects of disturbance from recreational activities occurring on the beaches. Labor-intensive plover management is implemented to achieve the maximum recreational benefits while adhering to state and federal plover management guidelines. The Seashore annually posts and symbolically fences approximately seven miles of suitable habitat historically known to have concentrations of breeding piping plovers, and maintains the fencing to preclude human disturbance until nesting is complete and birds leave the area. In the more remote areas, habitat is symbolically fenced as territorial pairs or piping plover nests are located during routine monitoring activities. Since 2004, portions of Jeremy Point and Coast Guard Beach (Eastham) were completely closed to pedestrian access (to the waterline) to protect nesting plovers and their broods. Portions of Great Island and Marconi Beaches are also periodically closed to all pedestrian access (pages 13 and 14, Project Proposal).

Additionally, the Seashore implements nonlethal predator management through the use of predator exclosures to reduce nest loss in situations where nest predation has been identified. Predator exclosures are closely monitored to minimize risks to adult piping plovers from predators keying in on the exclosures. The Seashore also has an established environmental education program on plover and other shorebird conservation for visitors and residents, and maintains a volunteer program to assist in plover and other shorebird conservation activities (e.g., 350 volunteer hours in 2009 (M. Hake, National Park Service, pers. comm., April 13, 2010).

Largely due to the Seashore's intensive management program, the piping plover population increased from 18 nesting pairs in 1985 to 87 pairs in 2009. Currently, pairs nesting at the Seashore account for approximately 15% of all Massachusetts breeding plovers (page 2, Project Proposal) and, based on preliminary estimates, 5% of the rangewide population (USFWS 2010). Productivity is variable and often dependent on factors not limited by management, including weather, beach erosion and to some extent, predation. Documented productivity rose from 0.3 in 1986 to a high of 2.6 fledged chicks per pair in 1991. For at least fifteen years, the Seashore's five-year average productivity has met, exceeded or been slightly below the federal recovery goal of a five-year average productivity of 1.5 fledged chicks/pair (Figure 1, Project Proposal).

Productivity at most Seashore beaches declined significantly in 2009 due to a combination of late-season storms washing out nests and chicks, and avian and mammalian predation (Table 2). Bound Brook and Duck Harbor Beaches fledged one-third as many chicks in 2009 as in 2008, partly due to American crow predation (G. Price, National Park Service, correspondence, March 19, 2010).

Although the overall number of piping plover breeding pairs at the Seashore was similar between 2008 and 2009, the erosion of Coast Guard Beach may have caused piping plovers to shift to other beaches. The plovers that remained at Coast Guard Beach, primarily located at the southern end of the spit (considered to be prime nesting habitat), had the highest productivity of all

14

Seashore beaches (1.71 chicks/pair). Marconi and Marconi Station Beaches (treated as one beach), located immediately to the north of Coast Guard Beach, increased from four pairs in 2008 to nine pairs in 2009, although productivity was poor (0.33 chick/pair). Head of the Meadow and High Head Beaches combined also increased by five pairs in 2009. Productivity was low at these beaches, primarily due to beach erosion degrading the nesting habitat, overwash of nests and predation.

Table 2. Piping plover breeding success at Cape Cod National Seashore beaches, 2007-2009.

Site	2007		2008		2009				
	No. Pairs	Chicks Fledged	Productivity ²	No. Pairs	Chicks Fledged per site	Productivity ¹	No. Pairs	Chicks Fledged	Productivity ²
Coast Guard	15	31	2.07	17	19	1.12	7	12	1.71
Nauset Light	0	0	0.00	0	0	0.00	0	0	0.00
Marconi Beach and Station	-4	2	0.50	5	14	2.80	9	3	0.33
LeCount	1	1	1.00	1	0	0.00	2	1	0.50
White Crest	0	0	0.00	1	0	0.00	0	0	0.00
Cahoon Hollow	0	0	0.00	0	0	0.00	1	0	0.00
Newcomb Hollow	0	0	0.00	1	0	0.00	1	D	0.00
Bound Brook/Duck Harbor ³	6	19	3.17	9	21	2.33	9	7	0.78
Great Island/Jeremy Point	9	14	1.56	10	23	2.3	7	4	0.57
Wood End/Long Pt ⁴	9	20	2.22	11	8	0.73	9	6	0.67
Race Point North	13	23	1,77	11	30	2.73	13	9	0.70
Race Point South	12	18	1.5	13	33	2.54	11	8	0.72
High Head/Head of the Meadow	10	13	1.3	6	10	1.67	15	5	0.33
Ballston Beach	2	3	1.5	1	0	0.00	3	5	0.67
TOTAL	81	144	1.78	86	158	1.84	67	60	0.70

Action Area

The action area, considered to be the area of direct and indirect effects, incorporates five "protected" beaches, i.e., beaches with lifeguard stations, and includes all piping plover suitable habitat within and adjacent to these beaches. The five protected beaches are: Coast Guard and Nauset Light Beaches in Eastham, Marconi Beach in Wellfleet, Head of the Meadow Beach in Truro, and Race Point and Herring Cove Beaches in Provincetown. The area of direct effects is limited to sections of one or two of the protected beaches at pedestrian access points with a

Proposed pilot predator management location.

Total number of chicks fledged/total number of nesting pairs.

Herring Cove Beach piping plover monitoring results included in Wood End/Long Point beaches results.

15

maximum of up to 250 meters of beach at one site (measured from the access point), and a parkwide total of up to 400 meters.

Effects of the Action

In evaluating the effects of the federal action under consideration in this consultation, 50 CFR 402.2 and 402.14(g)(3) requires the Service to evaluate the direct and indirect effects of the action on the species.

Adverse effects

Direct effects - Direct adverse effects of the proposed action to piping plovers may result from the disruption of breeding behavior as piping plovers attempt to establish territories or nests within the unfenced areas adjacent to pedestrian access points. Pedestrians traveling through the unfenced habitat are likely to prevent piping plovers from establishing territories, disrupt courting behavior, trample nest scrapes and generally discourage plovers from successfully nesting within the unfenced areas. The Service expects that plovers would be displaced from that habitat, and most likely would promptly reinitiate courtship on nearby sections of fenced beach. Should a nest be found within the unfenced area, the Seashore will minimally symbolically fence the area in order to prevent the nest from being destroyed. Pairs selecting nest sites in unfenced sections of beach may be especially disturbance-tolerant; however, the minimal buffer between concentrated pedestrian access points and nesting plovers may cause incubating plovers to leave their nests, subjecting the eggs to fluctuating temperatures or predation and ultimately nest failure. Nevertheless, the symbolically-fenced area will minimize the potential for loss of eggs and/or chicks by ensuring a limited area is provided as a refuge from pedestrians. No direct injury or death of eggs or chicks is anticipated.

Exclosures erected to protect eggs from predators will be used within the flexible management areas if Seashore biologists determined that neither adult is likely to be at risk of running or flying into the wire mesh when startled by nearby pedestrians. Without exclosures, there could be an increase in nest predation potentially reducing productivity if the pair does not successfully re-nest within fenced habitat nearby.

The Service concurs with the Seashore's estimate that no more than three pairs of piping plovers are likely to nest along the affected sections of beach if they were fully fenced. Because these sections are (by definition) relatively narrow sections of beach without blowouts, overwash, or adjacent bayside habitat, reasonable maximum expected nesting densities would be eight pairs per 1.6 kilometers (1 mile) [those associated with "B" ranked habitats as described in the Conservation Plan for Piping Plovers in Massachusetts (MADFW 1996)] with more than 200 meters per territory. Under a worst-case scenario, the Service projects that up to three pairs of piping plovers could be displaced or disturbed due to reduced buffers. However, it is most likely that the proposed flexible management will affect one to two pairs based on the less than optimal habitat and the short duration of implementation (two years).

16

In the context of abundant (approximately 11 kilometers) symbolically-fenced habitat elsewhere on these and nearby beaches on the Seashore and the additional kilometers of habitat closely monitored in order to erect additional fencing as needed, displaced breeding piping plovers are highly likely to nest elsewhere, albeit somewhat later in the season. Piping plovers are known to re-nest either within their original territory, establish new territories nearby, or rarely, move to another beach. Territory reestablishment and re-initiation of courting behavior would require additional energy similar to what occurs when nests are lost to flooding or predation. Later nesting plovers may have reduced productivity.

Indirect Effects - Indirect effects are defined as effects not immediately caused by the proposed action, but still reasonably certain to occur (50 CFR 402.02). Indirect adverse effects could occur if plovers displaced from areas not symbolically fenced attempt to establish nests in territories of other pairs, resulting in agonistic behaviors that disrupt territory establishment, courtship or incubation. However, these effects are unlikely to occur, in light of the extensive amount of highly suitable fenced nesting habitat available within the vicinity of the potential impact area and nearby Seashore beaches.

Interrelated and interdependent effects – The effects of the action under consultation are analyzed together with the effects of other activities that are interrelated to, or interdependent with, that action. An interrelated activity is an activity that is part of the proposed action and depends on the proposed action for justification. An interdependent activity is an activity that has no independent utility apart from the action under consultation. The Service does not anticipate any interrelated or interdependent effects.

Cumulative Effects

Cumulative effects include the effects of future state, local or private actions that are reasonably certain to occur in the action area considered in this BO. Future federal actions that are unrelated to the proposed action are not considered in this section because they require separate consultation pursuant to section 7 of the ESA. The Service is not aware of any future state, local or private actions that could occur within the action area that would not be subject to a section 7 review. Therefore, cumulative effects, as defined in the ESA, are not expected to occur within the action area and will not be addressed further in this BO.

CONCLUSION

After reviewing the current status of the Atlantic Coast piping plover in the New England recovery unit, as well as throughout the rest of its range, the environmental baseline for the action area, the effects of the proposed management actions and the cumulative effects, it is the Service's opinion that the flexible management proposed for a total of 400 meters of suitable piping plover habitat within the Seashore is not likely to jeopardize the continued existence of the Atlantic Coast piping plover population or the New England recovery unit. No critical habitat has been designated in New England for this species; therefore, none will be affected.

17

The proposed flexible management is most likely to affect one to two (and no more than three) pairs of nesting piping plovers per year of implementation. Piping plover adults may be harassed and experience delayed nesting; however, no adults are anticipated to suffer direct or indirect mortality or be precluded from nesting as a result of the flexible management. Delayed nesting or disturbance to pairs nesting in the areas with reduced buffers near access points could result in a reduced rate of successful hatching and fledging, slightly affecting the productivity of piping plovers within the flexible management area.

The scale and context of the proposed action, affecting a maximum of 400 meters within a management unit that routinely has 11 kilometers of symbolically-fenced habitat, as well as containing additional areas of very intensively managed habitat, is a critical component of this evaluation. A reduction in productivity under a worst case scenario of up to three of 85 otherwise well-protected pairs at the Seashore in a recovery unit with 735 pairs (New England recovery unit, preliminary 2009 abundance estimate) is not anticipated to significantly affect overall annual productivity for the Seashore or the New England recovery unit. However, we note that any further reductions in protections would be cause for increasingly cautious evaluation. Further reductions at the Seashore of protected nesting habitat beyond what has been proposed would quickly accelerate more serious adverse effects, including effects on productivity and abundance of breeding pairs.

Additional factors incorporated into our analysis of whether the proposed flexible management would jeopardize the continued existence of piping plovers include conservation measures to reduce the extent of take—specifically, symbolic fencing erected around unanticipated nests within the flexible management area, outreach to minimize pedestrian disturbance to nesting plovers, and maintenance of a refuge area for chicks within the flexible management area. Furthermore, project effects will occur in the context of a recovery unit that has been at or near its target for recovery since 1998 and within a management unit (the Seashore) where piping plover abundance has increased from 18 pairs in 1985 to 87 pairs in 2009.

III. INCIDENTAL TAKE STATEMENT

Section 9 of the ESA and federal regulations pursuant to section 4(d) of the ESA prohibit the take of threatened or endangered species respectively, without a special exemption. Take is defined as to harass, harm, pursue, hunt, shoot, wound, kill, trap, capture or collect, or attempt to engage in any such conduct. Harm is defined by the Service as an act that actually kills or injures wildlife, and is further defined as significant habitat modification or degradation that results in death or injury to listed species by significantly impairing behavioral patterns such as breeding, feeding, or sheltering. Harass is defined by the Service as intentional or negligent actions that create the likelihood of injury to listed species to such an extent as to significantly disrupt normal behavior patterns which include, but are not limited to, breeding, feeding or sheltering. Incidental take is defined as take that is incidental to, and not the purpose of, the carrying out of an otherwise lawful activity conducted by the federal agency or the applicant. Under the terms of section 7(b)(4) and section 7(o)(2), taking that is incidental to and not intended as part of the agency action is not considered a prohibited taking, provided that such taking is in compliance with the terms and conditions of this Incidental Take Statement.

18

The Service anticipates that incidental take of the federally-threatened piping plover is likely to occur as a result of the loss or degradation of up to 400 meters of suitable nesting habitat in 2010 and 2011 when erosion would restrict pedestrian access at one or two selected beaches. Foregoing the use of symbolic fencing of up to 400 meters could cause one to two (and no more than three) pairs of breeding piping plovers to delay territory and/or nest establishment, potentially resulting in a slight but unquantifiable reduction in productivity for those plovers.

Disturbance to plovers nesting in a reduced buffer could result in a reduced rate of egg hatching success. The Service anticipates a slight reduction in egg hatching success for up to two pairs of plovers within the reduced buffer area.

The Service anticipates that one to two unexclosed nests could be predated within the flexible management area and cause affected pairs to re-nest. Since exclosures should only be used at sites with documented predation of nests and may not always be advisable, this take may not occur either year that flexible management is implemented. The Service anticipates a slight reduction of productivity for one to two pairs of plovers due to lack of exclosing a nest for those years when nest predation is a documented cause of reduced productivity.

Displacement, pedestrian disturbance and/or lack of exclosures for pairs nesting within reduced buffers are mutually exclusive. The worst case scenario for the proposed flexible management will result in reduced productivity for no more than three pairs of plovers. The Service anticipates that it is more likely that one to two pairs of piping plovers will be affected each year that the proposed management is implemented with a likely reduction in productivity of one fledged chick over the two-year period as a result of re-nesting due to disturbance or nest loss to predators.

Reasonable and Prudent Measures

Reasonable and prudent measures are measures considered necessary or appropriate to minimize the amount or extent of anticipated incidental take of the species. Reasonable and prudent measures, along with the terms and conditions that implement them, cannot alter the basic design, location, scope, duration, or limit of the action, and may involve only minor changes.

Pursuant to section 7(b)(4) of the ESA, the Service believes there are no reasonable and prudent measures necessary and appropriate to minimize take because all such measures (e.g., fencing for any pairs establishing nests in unfenced areas, changes in protocols for using exclosures) were explored during informal consultation and have been incorporated into the project description.

Terms and Conditions

Terms and conditions include, but are not limited to, monitoring and reporting requirements that are tailored to the nature of the action and the particular needs of the species involved. With the exception of the proposed flexible management, the Seashore implements the Guidelines for managing piping plovers at recreational beaches. No further terms and conditions are required other than reporting observed mortality or harm or harassment to piping plovers from pedestrian passage too close to nests or broods.

19

Reporting and Monitoring Requirements

The Seashore must provide a report to NEFO of the piping plover nesting activities and conservation measures implemented within the flexible management area at the termination of the plover breeding season and copies of the site forms annually submitted to the Massachusetts Division of Fisheries and Wildlife. The contact for these reporting requirements is as follows:

Thomas R. Chapman, Supervisor New England Field Office U.S. Fish and Wildlife Service 70 Commercial St., Suite 300 Concord, NH 03301 (603) 223-2541

CONSERVATION RECOMMENDATIONS

Section 7(a) (1) of the ESA directs federal agencies to use their authorities to further the purposes of the ESA by carrying out conservation programs for the benefit of endangered and threatened species. The following conservation recommendation is a discretionary agency activity to minimize or avoid adverse effects of a proposed action on listed species or proposed critical habitat, to help implement recovery plans, or to develop information.

Predator management: The Service recommends that predator management be a component of the Seashore's future Comprehensive Shorebird Management Plan. Selective predator removal would offset the potential reduction in productivity of flexible management should the Seashore propose such management in the Comprehensive Shorebird Management Plan.

Predation on beach nesting piping plovers has been a significant factor for reduced productivity at a number of New England beaches. The recent use of targeted predator management at sites that had been experiencing heavy predation losses has increased average productivity at a number of piping plover beaches. For example, predator management implemented at a beach in Ipswich, Massachusetts selectively targeted American crows known to forage within piping plover nesting habitat. Following two years of targeted American crow removal, Ingelfinger (2010) reported two consecutive years of productivity exceeding 1.25 chicks/pair for the first time since 1999. Predator management at Plymouth Beach, Massachusetts significantly increased productivity from zero chicks fledged the year prior to the implementation of predator management to 25 chicks the following year (USDA 2006; Melvin 2007). Based on ten years of data collected on causes of nest and chick loss, the Seashore documented that American crows were the primary predator of piping plover nests (page 3, Project Proposal), although mammalian and other avian predators have also affected productivity.

The Service conservatively estimates that in areas where selective predator removal is implemented, the long-term average productivity could increase by 20%. Although it is difficult to predict the increase attributed to predator management on an annual basis due to confounding factors such as severe weather and high tides causing nest and/or chick loss (USDA 2006;

20

Ingelfinger 2010), recent predator management programs in New England that have been implemented for two to three years indicate average productivity is generally higher than prepredator management productivity. Significant increases in productivity have been consistently documented for one or more years following predator management at beaches in Maine, Massachusetts and New Hampshire that had been experiencing heavy predation (see Factors affecting piping plovers section herein, page 7).

Reinitiation Notice

This concludes formal consultation on the federal action outlined in the January 15, 2010 request. As provided in 50 CFR 402.16, reinitiation of formal consultation is required where discretionary federal agency involvement or control over the action has been maintained (or is authorized by law) and if 1) the amount or extent of incidental take is exceeded; 2) new information reveals effects of the agency action that may affect listed species or critical habitat in a manner or to an extent not considered in this BO; 3) the agency action is subsequently modified in a manner that causes an effect to the listed species or critical habitat that was not considered in this BO; or 4) a new species is listed or critical habitat designated that may be affected by the action. In instances where the amount or extent of incidental take is exceeded, all activities that are causing such take must cease until such time as any necessary consultation is completed in order to avoid violation of section 9 of the ESA.

Sincerely yours,

Thomas R. Chapman

Supervisor

New England Field Office

21

CC: Reading file
Mary Hake, Cape Cod National Seashore
Scott Melvin, MADFW
Anne Hecht/RO

Glenn Smith/RO

David Brownlie, Monomoy National Wildlife Refuge Stephanie Koch, Eastern Massachusetts National Wildlife Refuge Complex SvonOettingen:5-11-10:603-223-2541

ES:

LITERATURE CITED

- Boettcher, R., T. Penn, R.R. Cross, K.T. Terwilliger and R.A. Beck. 2007. An overview of the status and distribution of piping plovers in Virginia. Waterbirds 30 (special publication 1):138-151.
- Brady, J. and F. Ingelfinger. 2008. Piping plover research and management program at Crane Beach, 2008 report. The Trustees of Reservations, Ipswich, Massachusetts.
- Burger, J. 1987. New Jersey endangered beach-nesting bird project: 1986 research. Unpublished report. New Jersey Department of Environmental Protection, Trenton, New Jersey. 37 pp.
- Cairns, W.E. 1977. Breeding biology of Piping Plovers in southern Nova Scotia. M.S. Thesis. Dalhousie University, Halifax, Nova Scotia. 115 pp.
- Calvert, A.M., D.L. Amirault, F. Shaffer, R. Elliot, A. Hanson, J. McKnight and P.D. Taylor. 2006. Population assessment of an endangered shorebird: the piping plover (Charadrius melodus melodus) in eastern Canada. Avian Conservation and Ecology 1(3): 4. Accessed on April 30, 2008 at http://www.ace-eco.org/
- Cohen, J.B., L.M. Houghton and J.D. Fraser. 2009. Nesting density and reproductive success of piping plovers in response to storm- and human-created habitat changes. Wildlife Monographs, No. 173.
- Cross, R.R. 1996. Breeding ecology, success, and population management of the piping plover at Chincoteague National Wildlife Refuge, Virginia. M.S. Thesis. College of William and Mary, Virginia.
- Elias, S.P., J.D. Fraser and P.A. Buckley. 2000. Piping plover brood foraging ecology on New York barrier island ecology. Journal of Wildlife Management 64: 346–354.
- Elias-Gerken, S.P. 1994. Piping plover habitat suitability on central Long Island, New York barrier islands. M.S. Thesis. Virginia Polytechnic Institute and State University, Blacksburg, Virginia.
- Goldin, M.R. 1993. Effects of human disturbance and off-road vehicles on piping plover reproductive success and behavior at Breezy Point, Gateway National Recreation Area, New York. M.S. Thesis. University of Massachusetts, Amherst, Massachusetts. 128 pp.
- Hecht, A. and S.M. Melvin. 2009. Expenditures and effort associated with recovery of breeding Atlantic Coast piping plovers. Journal of Wildlife Management 73:1099-1107.
- Hoopes, E.M. 1994. Breeding ecology of piping plovers nesting at Cape Cod National Seashore 1994. National Park Service, South Wellfleet, Massachusetts.

2

- Hoopes, E.M., C.R. Griffin and S.M. Melvin. 1992. Relationships between human recreation and piping plover foraging ecology and chick survival. Unpublished report. University of Massachusetts, Amherst, Massachusetts.
- Ingelfinger, F. 2010. Efficacy of toxicants to reduce crow predation of piping plover eggs and chicks at Crane Beach, Ipswich, Massachusetts; Summary of 2009 management activity. The Trustees of Reservations, Ipswich, Massachusetts. 11 pp.
- Jones, K. 1997. Piping plover habitat selection, home range, and reproductive success at Cape Cod National Seashore, Massachusetts. National Park Service Technical Report NPS/NESO-RNR/NRTR/97-03. 96 pp.
- Larson, M.A., M.R. Ryan and R.K. Murphy. 2002. Population viability of piping plovers: effects of predator exclosures. Journal of Wildlife Management 66:361-371.
- Lauro, B. and J. Tanacredi. 2002. An examination of predatory pressures on piping plovers nesting at Breezy Point, New York. Waterbirds 25: 401-409.
- Loegering, J.P. 1992. Piping plover breeding biology, foraging ecology and behavior on Assateague Island National Seashore, Maryland. M.S. Thesis. Virginia Polytechnic Institute and State University, Blacksburg, Virginia. 247 pp.
- MacIvor, L.H. 1990. Population dynamics, breeding ecology, and management of Piping Plovers on Outer Cape Cod, Massachusetts. M.S. Thesis. University of Massachusetts, Amherst, Massachusetts. 100 pp.
- MacIvor, L.H., C.R. Griffin and S.M. Melvin. 1987. Management, habitat selection, and population dynamics of piping plovers on outer Cape Cod Massachusetts; 1985-1987. Submitted to National Park Service, Cape Cod National Seashore, South Wellfleet, Massachusetts.
- Massachusetts Division of Fisheries and Wildlife. 1993. Guidelines for managing recreational use of beaches to protect piping plovers, terns and their habitats in Massachusetts. Natural Heritage and Endangered Species Program. Westborough, MA. 14 pp.
- Massachusetts Division of Fisheries and Wildlife. [MADFW] 1996. Conservation plan for piping plovers in Massachusetts. Submitted to U.S. Fish and Wildlife Service. Westborough, Massachusetts. 35 pp. and appendices.
- Melvin, S.M. 2007. Summary of 2006 Massachusetts piping plover census data. Report. Massachusetts Division of Fisheries and Wildlife. Rte. 135, Westborough, MA 01581.
- Melvin, S.M. and J.P. Gibbs. 1994. Appendix E: Population viability analysis in U.S. Fish and Wildlife Service. 1996. Piping plover (Charadrius melodus), Atlantic Coast population, revised recovery plan. Hadley, Massachusetts.

3

- Melvin, S.M., A. Hecht and C.R. Griffin. 1994. Piping plover mortalities caused by off-road vehicles on Atlantic Coast beaches. Wildlife Society Bulletin 22:409-414.
- Melvin, S.M. and C.S. Mostello. 2000. Summary of 1999 Massachusetts piping plover census data. Report. Massachusetts Division of Fisheries and Wildlife. Rte. 135, Westborough, MA 01581.
- Melvin, S.M. and C.S. Mostello. 2003. Summary of 2002 Massachusetts piping plover census data. Report. Massachusetts Division of Fisheries and Wildlife. Rte. 135, Westborough, MA 01581. 21 pp.
- Melvin, S.M. and C.S. Mostello. 2007. Summary of 2003 Massachusetts piping plover census data. Report. Massachusetts Division of Fisheries and Wildlife. Rte. 135, Westborough, MA 01581. 21 pp.
- Mostello, C.S. and S.M. Melvin. 2002. Summary of 2001 Massachusetts piping plover census data. Massachusetts Division of Fisheries and Wildlife, Westborough, Massachusetts.
- Murphy, R.K., I.M.G. Michaud, D.R.C. Prescott, J.S. Ivan, B.J. Anderson and M.L. French-Pombier. 2003. Predation on adult piping plovers at predator exclosure cages. Waterbirds 26:150-155.
- [NPS] National Park Service. 2007. Shorebird monitoring and management at Cape Cod National Seashore. Cape Cod National Seashore, Wellfleet, Massachusetts. 48 pp.
- Neuman, K.K., G.W. Page, L.E. Stenzel, J.C. Warriner and J.S. Warriner. 2004. Effect of mammalian predator management on snowy plover breeding success. Waterbirds. 27:257-263.
- Patterson, M.E., J.D. Fraser and J.W. Roggenbuck. 1991. Factors affecting piping plover productivity on Assateague Island. Journal of Wildlife Management 55(3):525-531.
- Price, G. 2010. Superintendent, National Park Service. Correspondence. March 19, 2010.
- RENEW. 2003. Recovery of nationally endangered wildlife. Report #3. Canada. 55 pp.
- RENEW. 2004. Recovery of nationally endangered wildlife. Report #4. Canada. 30 pp.
- Shaffer, F. and P. Laporte. 1992. Rapport synthese des recherches relatives au pluvier siffleur (Charadrius melodus) effectuees aux Iles-de-la-Madeleine de 1987 a 1991. Association Quebecoise des Groupes d'Ornithologues et Service Canadien de la Faune. 78 pp.
- Strauss, E. 1990. Reproductive success, life history patterns, and behavioral variation in a population of Piping Plovers subjected to human disturbance (1982-1989). Ph.D. dissertation. Tufts University, Medford, Massachusetts.

- Park 1983
- Tull, C.E. 1984. A study of nesting piping plovers of Kouchibouguac National Park 1983. Unpublished report. Parks Canada, Kouchibouguac National Park, Kouchibouguac, New Brunswick. 85 pp.
- [USDA] U.S. Department of Agriculture. 2006. Management of predators on Plymouth Long Beach, Plymouth, Massachusetts to benefit breeding coastal waterbirds: January 2006-July 2006 summary report. Prepared by USDA, APHIS Wildlife Services, Amherst, MA 01002. 5 pp.
- [USFWS] U.S. Fish and Wildlife Service. 1994. Guidelines for managing recreational activities in piping plover breeding habitat on the U.S. Atlantic Coast to avoid take under Section 9 of the Endangered Species Act. Hadley, Massachusetts.
- [USFWS] U.S. Fish and Wildlife Service. 1996. Piping plover (Charadrius melodus), Atlantic Coast population, revised recovery plan. Hadley, Massachusetts.
- [USFWS] U.S. Fish and Wildlife Service. 2007. Chincoteague National Wildlife Refuge, 2007 annual piping plover and beach nesting bird report. Chincoteague, Virginia.
- [USFWS] U.S. Fish and Wildlife Service. 2008. Biological opinion for the Cape Wind Energy Project, Nantucket, Massachusetts. New England Field Office, Concord, New Hampshire.
- [USFWS] U.S. Fish and Wildlife Service. 2009a. Piping plover (Charadrius melodus): Spotlight species action plan for the threatened Atlantic Coast and Northern Great Plains populations. Endangered Species Program, Northeast Region, U.S. Fish and Wildlife Service. Hadley, MA. 20 pp.
- [USFWS] U.S. Fish and Wildlife Service. 2009b. Piping Plover (Charadrius melodus) 5-Year Review: Summary and Evaluation. Northeast Region, Hadley, Massachusetts and the Midwest Region's East Lansing Field Office, Michigan. 95 pp.
- [USFWS] U.S. Fish and Wildlife Service. 2010. Preliminary 2009 Atlantic Coast Piping Plover Abundance and Productivity Estimates Sudbury, Massachusetts. 1 p. http://www.fws.gov/northeast/pipingplover/
- Wemmer, L. C., U. Ozesmi and F. J. Cuthbert. 2001. A habitat-based population model for the Great Lakes population of the piping plover (Charadrius melodus). Biological Conservation 99:169-181.
- Wilcox, L. 1959. A twenty year banding study of the piping plover. Auk. 76:129-152.

CHAPTER 5: APPENDIXES, REFERENCES, GLOSSARY, AND PREPARERS

APPENDIX B: OTHER RELEVANT CORRESPONDENCE

- 1. Letter to State Historic Preservation Office
- 2. Letter to Tribal Historic Preservation Officer, Wampanoag Tribe of Gay Head-Aqinnah
- 3. Letter to the Mashpee Wampanoag Tribe Council

CHAPTER 5: APPENDIXES, REFERENCES, GLOSSARY, AND PREPARERS



United States Department of the Interior

NATIONAL PARK SERVICE Cape Cod National Seashore 99 Marconi Site Road Wellfleet, MA 02667 508.771.2144 508.349.9052 Fax

IN REPLY REFER TO:

June 3, 2011

Ms. Brona Simon State Historic Preservation Officer Massachusetts Historical Commission 220 Morrissey Blvd. Boston, MA 02215

Re: Environmental Assessment for Shorebird Management Plan

Dear Ms Simon:

Under the terms of the National Environmental Policy Act (NEPA) and Section 106 of the National Historic Preservation Act, the National Park Service (NPS) at Cape Cod National Seashore (CCNS) is preparing an Environmental Assessment/Assessment of Effect (EA/AoE) for the development of a Shorebird Management Plan. We will send you a copy of the EA/AoE once it becomes available.

CCNS beaches and inter-tidal zone provide significant nesting and staging habitat for the piping plover (Charadrius melodus) and roseate tern (Stera dougallii). Both are federally listed under the 1973 Endangered Species Act. In addition, CCNS protects other state and federally listed species of special and/or conservation concern including the least tern (Sterna antillarum), common tern (Sterna hirundo), and the American oystercatcher (Haematopus palliatus). As a result, CCNS needs to prepare a comprehensive shorebird management plan. CCNS's most recent standard operating procedures (SOP) for shorebird management were prepared in 1994. However, conditions have changed over the years and the plan must provide sufficient details and direction for dealing with the present complexities and challenges of managing nesting and staging shorebirds and visitor use in habitats used by these birds. The EA/AoE will assess the effects of the proposed plan on cultural resources within an area of potential effect that will be defined in the project.

A public scoping meeting was held at CCNS May 26, 2011. The public comment period runs through July 29, 2011, and a decision/final plan issued is expected in spring 2012. If you have any questions regarding the project, please contact Bill Burke, Cultural Resources Program Manager, at bill burke@nps.gov or (508) 255-3421, ext 14.

Sincerely

George E. Price, Jr. Superintendent

cc Mashpee Wampanoag Tribe Wampanoag Tribe of Gay Head-Aquinnah



United States Department of the Interior

NATIONAL PARK SERVICE Cape Cod National Seashore 99 Marconi Site Road Wellfleet, MA 02667 508.771.2144 508.349.9052 Fax

IN REPLY REFER TO:

June 3, 2011

Bettina Washington Tribal Historic Preservation Officer Wampanoag Tribe of Gay Head - Aquinnah 20 Black Brook Road Aquinnah, MA 02534-1546

Re: Environmental Assessment for Shorebird Management Plan

Dear Ms. Washington:

Under the terms of the National Environmental Policy Act (NEPA) and Section 106 of the National Historic Preservation Act, the National Park Service (NPS) at Cape Cod National Seashore (CCNS) is preparing an Environmental Assessment/Assessment of Effect (EA/AoE) for the development of a Shorebird Management Plan. We will send you a copy of the EA/AoE once it becomes available.

CCNS beaches and inter-tidal zone provide significant nesting and staging habitat for the piping plover (Charadrius melodus) and roseate tern (Stera dougallii). Both are federally listed under the 1973 Endangered Species Act. In addition, CCNS protects other state and federally listed species of special and/or conservation concern including the least tern (Sterna antillarum), common tern (Sterna hirundo), and the American oystercatcher (Haematopus palliatus). As a result, CCNS needs to prepare a comprehensive shorebird management plan. CCNS's most recent standard operating procedures (SOP) for shorebird management were prepared in 1994. However, conditions have changed over the years and the plan must provide sufficient details and direction for dealing with the present complexities and challenges of managing nesting and staging shorebirds and visitor use in habitats used by these birds. The EA/AoE will assess the effects of the proposed plan on cultural resources within an area of potential effect that will be defined in the project.

A public scoping meeting was held at CCNS May 26, 2011. The public comment period runs through July 29, 2011, and a decision/final plan issued is expected in spring 2012. If you have any questions regarding the project, please contact Bill Burke, Cultural Resources Program Manager, at bill_burke@nps.gov or (508) 255-3421, ext 14.

Sincerely

George E. Price, Jr. Superintendent

cc Mashpee Wampanoag Tribe
Massachusetts Historical Commission



United States Department of the Interior

NATIONAL PARK SERVICE Cape Cod National Seashore 99 Marconi Site Road Wellfleet, MA 02667 508.771.2144 508.349.9052 Fax

IN REPLY REFER TO:

June 3, 2011

Mashpee Wampanoag Tribal Council P.O. Box 1048 Mashpee, MA 02649

Re: Environmental Assessment for Shorebird Management Plan

Dear Mashpee Wampanoag Tribal Council:

Under the terms of the National Environmental Policy Act (NEPA) and Section 106 of the National Historic Preservation Act, the National Park Service (NPS) at Cape Cod National Seashore (CCNS) is preparing an Environmental Assessment/Assessment of Effect (EA/AoE) for the development of a Shorebird Management Plan. We will send you a copy of the EA/AoE once it becomes available.

CCNS beaches and inter-tidal zone provide significant nesting and staging habitat for the piping plover (Charadrius melodus) and roseate tern (Stera dougallii). Both are federally listed under the 1973 Endangered Species Act. In addition, CCNS protects other state and federally listed species of special and/or conservation concern including the least tern (Sterna antillarum), common tern (Sterna hirundo), and the American oystercatcher (Haematopus palliatus). As a result, CCNS needs to prepare a comprehensive shorebird management plan. CCNS's most recent standard operating procedures (SOP) for shorebird management were prepared in 1994. However, conditions have changed over the years and the plan must provide sufficient details and direction for dealing with the present complexities and challenges of managing nesting and staging shorebirds and visitor use in habitats used by these birds. The EA/AoE will assess the effects of the proposed plan on cultural resources within an area of potential effect that will be defined in the project.

A public scoping meeting was held at CCNS May 26, 2011. The public comment period runs through July 29, 2011, and a decision/final plan issued is expected in spring 2012. If you have any questions regarding the project, please contact Bill Burke, Cultural Resources Program Manager, at bill_burke@nps.gov or (508) 255-3421, ext 14.

Sincerely,

George E. Price, Jr. Superintendent

cc Wampanoag Tribe of Gay Head - Aquinnah Massachusetts Historical Commission

APPENDIX C: SPECIAL STATUS SPECIES BACKGROUND AND THREATS

CHAPTER 5: APPENDIXES, REFERENCES, GLOSSARY, AND PREPARERS

FEDERALLY LISTED THREATENED AND ENDANGERED SPECIES

PIPING PLOVER

Piping plovers are small, sand-colored shorebirds (17–18 cm long, 43–63 g in weight), endemic to North America (Elliot-Smith and Haig 2004). Piping plovers arrive on their breeding grounds in mid-March, more than a month prior to nest initiation. During this period, the birds initiate courtship, select territory, and forage in preparation for the breeding season. Plovers spend from days to weeks in pair-bonding rituals and mating prior to initiating an actual nest. Nest scrapes may first be observed in late March, with the egg laying beginning in late April. A clutch of four eggs (USFWS 2007c, 2009a) are laid over about a week. Egg laying will occur through the end of June. Incubation by both parents lasts approximately 28 days. Pairs will re-nest if their nest is destroyed, but renesting after chicks hatch is rare (Elliott-Smith and Haig 2004). Piping plovers generally fledge only a single brood per season.

Plover chicks are precocial and leave the nest site within hours of hatching, accompanied by the adults. During the week after hatching, broods may move hundreds of meters away from the nest (USFWS 1996). Human disturbance can cause unfledged chicks to move unnecessarily (Strauss 1990; Burger 1991; Hoopes et al. 1992; Loegering 1992; Goldin 1993), out of preferred habitats, decreasing their time for feeding, and causing energy to be wasted (as cited in USFWS 1996). Most chicks fledge at about 25–35 days (USFWS 1996), although some develop much slower and can take up to 45 days. In general, most chicks have fledged by mid-August.

Piping plovers nest on sand, gravel, or cobble on open or sparsely vegetated beaches, barrier islands or sand spits, backshore, dune blowouts, and overwash fans (Elliot-Smith and Haig 2004) and occasionally in dense beachgrass at national seashore. On wide beaches, plovers may nest higher up on the beach to reduce the risk of flooding; however, nests placed closer to vegetated dunes may be at a greater risk for predation (Burger 1987). As presented in the recovery plan (USFWS 1996) an increasingly growing body of literature continues to support the importance of wide, flat, sparsely-vegetated beach habitats for the recovery of piping plovers with abundant moist substrates in conjunction with spits, washover areas, blowouts, ephemeral pools, unstabilized and recently closed inlets, and sparsely vegetated dunes (USFWS 2009a). This is generally true for the plovers found on national seashore beaches; where they nest on sections of the ocean and bayside beaches. The majority of nests are found on the berm and foredunes, but they may also nest on blowout areas behind primary dunes, and washover areas. Nests may be found in areas with little or no vegetation although, often, piping plovers will nest under stands of American beachgrass (Ammophila breviligulata) or other vegetation. Occasionally, nests are laid in the interdune or on the side of a bluff as much as 30 meters above the mean sea level. As winter storms reconfigure the beaches each year, the distribution of nests changes among the habitats.

Piping plovers feed on marine, freshwater, benthic, and terrestrial invertebrates (Elliot-Smith and Haig 2004) such as marine worms, crustaceans, beetles, fly larvae, or mollusks (USFWS 1996, 2009a). Plovers forage in intertidal zone washovers, mudflats, sandflats, wrack lines, and shorelines of coastal beaches, ponds, lagoons, salt marshes (Gibbs 1986; Coutu et al. 1990; Hoopes et al. 1992; Loegering 1992; Goldin 1993 as cited In USFWS 1996). Foraging adults prefer low-wave energy moist substrate habitats, as mudflats and sandflats, opposed to higher energy intertidal habitats during the early part of the breeding season (before egg laying) (Fraser et al. 2005, Cohen et al. 2010). The most important feeding habitat for adults and chicks includes the intertidal zone and wrack (Goldin et al. 1990; Hoopes et al. 1992). Chicks primarily feed on moist sand flats or other moist substrates (Kuklinski et al. 1996; Cohen et al. 2009). Plover adults forage both day and night (Burger 1994a) and throughout the tidal cycle (Goldin 1993; Hoopes 1993). Chicks feed by day as they are brooded at night (Wolcott and Wolcott 1999).

Table C-1 and figure C-1 are an overview of piping plover nesting at national seashore from 1985 to 2014.

				ng Pairs, Annual t the National Sea	Net Productivity, ashore, 1985–2014
Year	Number of pairs	5-year average pairs	Number fledged	Annual productivity	5-year weighted average productivity
1985	18		13	0.70	
1986	16		5	0.30	
1987	15		6	0.40	
1988	13		12	0.90	
1989	15	15.40	21	1.40	0.74
1990	15	14.80	39	2.60	1.12
1991	28	17.20	74	2.64	1.77
1992	43	22.80	101	2.35	2.17
1993	60	32.20	124	2.07	2.23
1994	72	43.60	178	2.47	2.37
1995	83	57.20	147	1.77	2.18
1996	77	67.00	68	0.88	1.84
1997	67	71.80	104	1.55	1.73
1998	61	72.00	111	1.82	1.69
1999	72	72.00	123	1.71	1.54
2000	64	68.20	73	1.14	1.40
2001	76	68.00	155	2.04	1.66
2002	97	74.00	88	0.91	1.49
2003	84	78.60	130	1.55	1.45
2004	85.5	81.30	124	1.45	1.40
2005	77	83.90	87	1.13	1.39
2006	74	83.50	122	1.65	1.32
2007	82	80.50	146	1.78	1.51
2008	85	80.70	157	1.85	1.58
2009	83	80.20	60	0.72	1.43
2010	85	81.80	136	1.60	1.52
2011	82	83.40	90	1.10	1.41
2012	99	86.80	30	0.30	1.09
2013	85	86.80	46	0.54	0.83
2014	68.0	83.80	52.0	0.76	0.84

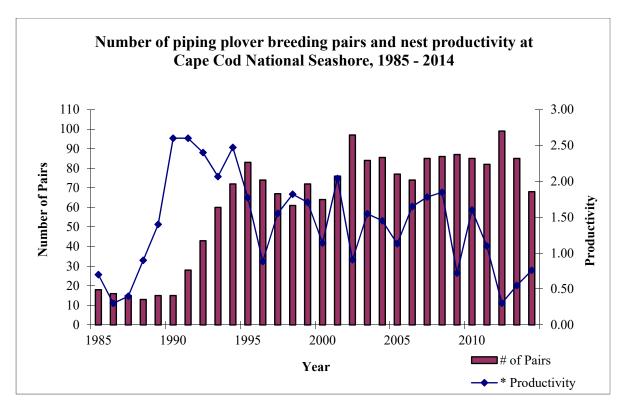


Figure C-1. Number of Piping Plover Breeding Pairs and Nest Productivity on Cape Cod National Seashore, 1985–2014

There has been an increase in the number of pairs from 18 pairs in 1985 to a high of 99 pairs in 2012. Overall productivity at the seashore in 2014 was 0.76 chicks/pair, which is comparable to what it was when plover management began in 1985. Annual plover productivity at the seashore increased dramatically in the initial years of the plover management program but has been trending downward more recently, with 25-year lows of 0.30 chicks fledged/pair in 2012 and 0.54 chicks fledged/year in 2013. Since 2000, the seashore has only met the USFWS recovery goals only four times in the last 15 years. However, because annual productivity can be so variable, a preferable measure of productivity is the five-year weighted average of annual productivity. This measure reduces the effect of annual variability and combines the results for five years into a single weighted average. For the Atlantic Coast population of piping plovers, viability models estimate that a five-year average annual productivity of 1.5 chicks fledged/pair/year is needed to maintain the relatively small recovery goal population of 2,000 pairs with minimal extinction risk (USFWS 1996, 2009). For the five-year period ending with 2014, the average productivity for piping plover at the national seashore was 0.84 chicks fledged/pair/year, which is the second lowest it has been at the seashore since 1989 (with 2013 being the lowest). Since 2000, the five-year annual productivity has narrowly reached the recovery goal four times in the past 15 years (table C-1). When viewed over a 20-year period (1995-2014), the five-year weighted average annual productivity has declined significantly by 0.0426 chicks/pair/year (p < 0.0001, $F_{1,18} = 36.14$, $r^2 = 0.6675$) (figure C-1). Productivity is in great decline and the national seashore is no longer achieving the USFWS recovery goal of a five year average annual productivity of 1.5 fledged chicks/pair/year. The number of nesting pairs within the national seashore has not drastically changed in recent years (68 to 99 pairs from 2001–2014); however, productivity is in great decline (trending downward with 25-year lows of 0.30 chicks fledged/pair in 2012 and 0.76 chicks fledged/pair in 2014) and the USFWS recovery goal of a fiveyear average annual productivity of 1.5 fledged chicks/pair/year.

Tables C-2 and C-3 show the numbers of breeding pairs, fledglings, and productivity of piping plovers at 26 known nesting sites at national seashore over the last decade, 2004–2014. In tables C-2 and C-3, cells where data are not available in earlier years, is likely a factor of sites being clumped into one site and then later split into more individual sites (as described in the legend). From 2004 to 2014, a total of 1,049 chicks fledged from national seashore with an average annual productivity of 1.13 chicks fledged/pair (table C-3). This value is slightly higher than the five-year weighted annual productivity for 2014 calculated at 0.84 chicks fledged/pair (table C-1). Herring Cove/Wood End/Long Point, Race Point North, Race Point South, Coast Guard (Eastham), and High Head had the greatest total number of pairs ranging from 80–100 pairs (table C-2). These sites also generally had the highest productivity and produced the greatest number of fledglings. Number of chicks fledged from 2004–2014 at these most productive sites ranged from 81 (High Head) to 146 fledges (Coast Guard, Eastham) and the 10-year productivity ranged from 0.92 chicks fledged/pair (High Head) to 1.50 chicks fledged/pair (Coast Guard, Eastham) (table C-3). Other sites such as Longnook, Ballston, Marconi Station, White Crest, Bound Brook, Duck Harbor and Great Island also had good productivity although there were fewer pairs (tables C-2 and C-3). For the 10-year period of 2005 through 2014, the sites meeting or exceeding the New England Recovery Unit stationary population productivity requirement of at least 1.21 chicks fledged/pair/annually (Hecht and Melvin 2009) were Race Point South, Longnook, Ballston Beach, Coast Guard (Eastham), Cahoon Hollow, and Bound Brook; three sites recorded 1.19 chicks fledged/pair/annually from 2005 through 2014, they are Herring Cove/Wood End/Long Point, Race Point North, and Great Island (tables C-2 and C-3).

Table C-2. Number of Piping Plover Breeding Pairs By Site, Cape Cod National Seashore, 2004–2014

	2004	2005	2006	2007	2008	2009	2010	2011	2012	2013	2014	Total Pairs
Herring Cove/Wood End/Long Pt.	7	9	5	10	11	9	7	12	14	9	9	102.0
Hatches Harbor	3	4	3	3	1	2	1	2	1	1	0	21.0
Race Point North	12	11	14	13	11	9	9	8	7	6	7	107.0
Old Harbor ¹	0	0	0	0	0	2	2	2	1	1	0	8.0
Race Point South²	16	17	11	12	13	3	5	5	3	1	4	90.0
Exit 9 ³	0	0	0	0	0	7	8	6	4	4	0	29.0
Armstrong⁴	0	0	0	0	0	1	0	0	5	5	5	16.0
High Head⁵	10	6	8	10	6	10	9	9	7	5	3	83.0
Dead Forest ⁶	0	0	0	0	0	1	0	0	0	0	0	1.0
Head of the Meadow ⁷	0	0	0	0	0	3	4	4	6	5	1	23.0
Coast Guard (Truro)	0	0	0	0	0	1	1	1	3	2	3	11.0
Longnook	0	0	0	0	0	0	0	1	2	2	1	6.0
Ballston Beach	3	3	3	3	1	3	5	6	9	8	8	52.0
Coast Guard (Eastham)	10	10	14	15	17	7	8	4	5	4	4	98.0
Nauset Light	1	0	1	0	0	0	0	0	0	0	1	3.0
Marconi Beach	0	1	1	1	2	5	6	5	10	10	7	48.0

Table C-2. Number of Piping Plover Breeding Pairs By Site, Cape Cod National Seashore, 2004–2014

	2004	2005	2006	2007	2008	2009	2010	2011	2012	2013	2014	Total Pairs
Marconi Station	4	2	2	3	3	4	0	0	0	0	0	18.0
LeCount Hollow	2	1	1	1	1	2	1	0	0	0	1	10.0
White Crest	1	1	0	0	1	0	1	0	1	1	2	8.0
Cahoon Hollow	3	1	0	0	0	1	0	1	2	0	0	8.0
Newcomb Hollow	1	1	1	0	1	1	2	0	3	2	3	15.0
Bound Brook	1	1	1	4	2	2	2	1	0	0	1	15.0
Duck Harbor	1	2	2	2	7	7	5	2	2	2	2	34.0
Great Island	8	6	3	4	4	1	2	4	8	8	3	51.0
Jeremy Point	5.5	5	6	5	6	6	7	8	6	7	2	63.5
New Island	0	0	1	2	0	0	0	1	0	2	1	7.0
Total Pairs	85.5	77	74	85	86	87	85	82	99	85	68	927.5

Note:

¹For years where numbers were not reported, pairs may have been included in Race Point South

²May include pairs that nested at High Head, Armstrong, Exit 9, Tasha's Area, or Mission Bell ³For years where numbers were not reported, pairs may have been included in Race Point South

⁴For years where numbers were not reported, pairs may have been included in Race Point South or High Head

⁵May include pairs that nested at Armstrong or Head of the Meadow

⁶For years where numbers were not reported, pairs may have been included in Head of the Meadow

⁷May include pairs that nested at Dead Forest

Table C-3. Numbers of Piping Plover Fledged and Productivity Rate By Site, Cape Cod National Seashore, 2004–2014

	2004	2005	2006	2007	2008	2009	2010	2011	2012	2013	2014	Total
Herring Cove/Wood	7	12	11	23	8	6	18	25	3	6	1	120
End/Long Point	(1.00)	(1.30)	(2.20)	(2.30)	(0.73)	(0.67)	(2.57)	(2.80)	(0.21)	(0.66)	(0.11)	(1.18)
llatabaa Illamban	0	0	0	0	0	3	4	3	0	0	0	10
Hatches Harbor	(0.00)	(0.00)	(0.00)	(0.00)	(0.00)	(1.50)	(4.00)	(1.50)	(0.00)	(0.00)	(0.00)	(0.48)
Daga Daint Nanth	23	13	18	23	30	3	17	6	0	1	2	136
Race Point North	(1.92)	(1.18)	(1.30)	(1.77)	(2.73)	(0.33)	(1.89)	(0.75)	(0.00)	(0.17)	(0.29)	(1.27)
Old Harbor¹	0	0	0	0	0	3	3	1	0	0	0	7
Jiu marbor	(0.00)	(0.00)	(0.00)	(0.00)	(0.00)	(1.50)	(1.50)	(0.50)	(0.00)	(0.00)	(0.00)	(0.88)
Race Point South ²	22	18	11	16	33	2	1	10	0	0	5	118
Race Point South	(1.38)	(1.06)	(1.00)	(1.33)	(2.54)	(0.67)	(0.20)	(2.00)	(0.00)	(0.00)	(1.25)	(1.31)
Exit 9³	0	0	0	0	0	6	22	3	0	0	0	31
EXIL 9	(0.00)	(0.00)	(0.00)	(0.00)	(0.00)	(0.86)	(2.75)	(0.50)	(0.00)	(0.00)	(0.00)	(1.07)
Armstrong⁴	0	0	0	0	0	0	0	0	0	6	5	11
Armstrong	(0.00)	(0.00)	(0.00)	(0.00)	(0.00)	(0.00)	(0.00)	(0.00)	(0.00)	(1.20)	(1.00)	(0.69)
High Head⁵	14	2	11	12	10	4	18	5	0	4	1	81
nigii neau	(1.40)	(0.33)	(1.40)	(1.20)	(1.67)	(0.40)	(2.00)	(0.56)	(0.00)	(0.80)	(0.33)	(0.98)
Dead Forest ⁶	0	0	0	0	0	0	0	0	0	0	0	0
Deau Forest	(0.00)	(0.00)	(0.00)	(0.00)	(0.00)	(0.00)	(0.00)	(0.00)	(0.00)	(0.00)	(0.00)	(0.00)
Head of the Meadow ⁷	0	0	0	0	0	1	7	3	0	0	0	11
read of the Meadow	(0.00)	(0.00)	(0.00)	(0.00)	(0.00)	(0.33)	(1.75)	(0.75)	(0.00)	(0.00)	(0.00)	(0.48)
Coast Guard (Truro)	0	0	0	0	0	0	1	1	0	3	1	6
Soast Guaru (Truro)	(0.00)	(0.00)	(0.00)	(0.00)	(0.00)	(0.00)	(1.00)	(1.00)	(0.00)	(1.50)	(0.33)	(0.55)
Longnook	0	0	0	0	0	0	0	4	0	2	3	9
Longhook	(0.00)	(0.00)	(0.00)	(0.00)	(0.00)	(0.00)	(0.00)	(4.00)	(0.00)	(1.00)	(3.00)	(1.50)
Ballston Beach	2	2	7	2	0	5	13	16	1	11	5	64
	(0.50)	(0.67)	(2.30)	(0.67)	(0.00)	(0.67)	(2.60)	(2.67)	(0.11)	(1.38)	(0.63)	(1.23)
Coast Guard	14	23	29	31	19	12	2	0	5	3	8	146
(Eastham)	(1.40)	(2.30)	(2.07)	(2.07)	(1.12)	(1.71)	(0.25)	(0.00)	(1.00)	(0.75)	(2.00)	(1.49)
Nausot Light	0	0	2	0	0	0	0	0	0	0	0	2
Nauset Light	(0.00)	(0.00)	(2.00)	(0.00)	(0.00)	(0.00)	(0.00)	(0.00)	(0.00)	(0.00)	(0.00)	(0.67)
Marconi Beach			2	0	7	3	5	8	4	8	12	50
wiai Colli Deacii		(1.00)	(2.00)	(0.00)	(3.50)	(0.60)	(0.83)	(1.60)	(0.40)	(0.80)	(1.71)	(1.04)
Marconi Station	5	2	4	2	7	0	0	0	0	0	0	20
viai coili Station	(1.25)	(1.00)	(2.00)	(0.67)	(2.33)	(0.00)	(0.00)	(0.00)	(0.00)	(0.00)	N/A	(1.11)
oCount Hallow	2	2	2	1	0	1	0	0	0	0	0	8
LeCount Hollow	(2.00)	(2.00)	(2.00)	(1.00)	(0.00)	(0.50)	(0.00)	(0.00)	(0.00)	(0.00)	(0.00)	(0.80)

Table C-3. Numbers of Piping Plover Fledged and Productivity Rate By Site, Cape Cod National Seashore, 2004–2014

(The top number in each box represents the number of fledges produced while the bottom number represent the productivity [chicks fledged/pair])												
	2004	2005	2006	2007	2008	2009	2010	2011	2012	2013	2014	Total
White Crest	5 (5.00)	0 (0.00)	0 (0.00)	0 (0.00)	0 (0.00)	0 (0.00)	1 (1.00)	0 (0.00)	2 (2.00)	0 (0.00)	0 (0.00)	8 (1.00)
Cahoon Hollow	7 (2.3)	0 (0.00)	0 (0.00)	0 (0.00)	0 (0.00)	0 (0.00)	0 (0.00)	0 (0.00)	0 (0.00)	0 (0.00)	0 N/A	7 (0.88)
Newcomb Hollow	0 (0.00)	0 (0.00)	0 (0.00)	0 (0.00)	0 (0.00)	0 (0.00)	3 (1.50)	0 (0.00)	4 (1.33)	0 (0.00)	0 (0.00)	7 (0.47)
Bound Brook	4 (4.00)	0 (0.00)	4 (4.00)	13 (3.25)	5 (2.50)	0 (0.00)	3 (1.50)	0 (0.00)	0 (0.00)	0 (0.00)	0 (0.00)	29 (1.93)
Duck Harbor	4 (4.00)	2 (1.00)	5 (2.50)	6 (3.00)	16 (2.29)	7 (1.00)	0 (0.00)	0 (0.00)	0 (0.00)	0 (0.00)	1 (0.50)	41 (1.21)
Great Island	15 (1.90)	6 (1.00)	9 (3.00)	6 (1.50)	10 (2.50)	0 (0.00)	(1.00)	3 (0.75)	5 (0.63)	(0.25)	8 (2.67)	66 (0.13)
Jeremy Point	0 (0.00)	4 (0.80)	4 (0.67)	8 (1.60)	13 (2.17)	4 (0.67)	17 (2.43)	2 (0.25)	6 (1.00)	0 (0.00)	0 (0.00)	58 (0.91)
New Island	0 (0.00)	0 (0.00)	3 (3.00)	0 (0.00)	0 (0.00)	0 (0.00)	0 (0.00)	0 (0.00)	0 (0.00)	0 (0.00)	0 (0.00)	3 (0.43)
Total No. of Chicks Fledged (Productivity [chicks fledged/pair])	124 (1.45)	87 (1.13)	122 (1.65)	143 (1.68)	158 (1.84)	60 (0.70)	137 (1.61)	90 (1.10)	30 (0.30)	46 (0.54)	52 (0.76)	1,049 (1.13)

Note:

(a) In 2002 and 2003, the number of chicks fledged and productivity for Bound Brook and Duck Harbor were reported as one site. Therefore in 2002, in this table, the number of fledges (9) and productivity (2.25 chicks fledged/pair) was split equally into each site; therefore, fledged equaled 4.5 and productivity equaled 1.125 chicks fledged/pair at each site. In 2003, the number of chicks fledged (4) and productivity (1.00 chicks fledged/pair) was again split equally between the two sites; therefore fledged chicks equaled 2 and productivity equaled 0.50 chicks fledged/pair at each site.

(b) In 2002, fledges ad productivity for Nauset and Marconi were reported as one site, with no distinction between Marconi Beach and Marconi Station. For this table, the number of chicks fledged (2) and productivity (0.29 chicks fledged/pair) were reported as Nauset Light.

(c) In 2002, the number of chicks fledged (6) and productivity (0.32 chicks fledged/pair) for Great Island and Jeremy Point was reported as one site. For this table, the number of chicks fledged and productivity were split equally for 3 chicks fledged and with productivity of 0.16 chicks fledged/pair at each site.

¹For years where numbers were not reported, pairs may have been included in Race Point South

²May include pairs that nested at High Head, Armstrong, Exit 9, Tasha's Area, or Mission Bell

³For years where numbers were not reported, pairs may have been included in Race Point South

⁴For years where numbers were not reported, pairs may have been included in Race Point South or High Head

⁵May include pairs that nested at Armstrong

⁶For years where numbers were not reported, pairs may have been included in Head of the Meadow

⁷May include pairs that nested at Dead Forest

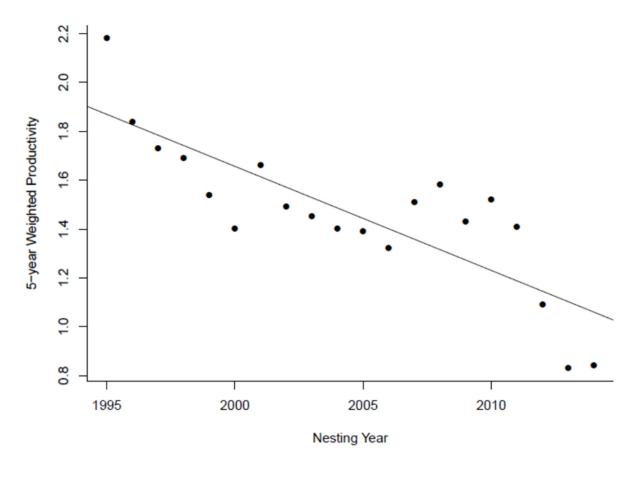


Figure C-2. Piping plover (*Charadrius melodus*) five-year productivity regression, Cape Cod National Seashore, 1995-2014 (y = - 0.0426*x + 86.8899)

ROSEATE TERN

Roseate terns are medium sized terns (33–41 cm in length, 95–130 g in weight) and are colonial waterbirds (MADFW 2007a). They feed over shallow shoals, sandbars, inlets or schools of predatory fish to benefit from the smaller prey that comes to the surface. Roseates feed on small fish (sand lance makes up 70% of their diet) and crustaceans, at times up to 30 km from the breeding colony (MADFW 2007a). The Northwest Atlantic population of roseate terns nests with common terns, forming subcolonies within larger common tern colonies (MADFW 2007a). Between 1999 and 2001, the national seashore supported three to four nesting pairs on New Island, Orleans, MA. Roseates first nested at New Island in 1999 when close to 2,200 pairs of common terns nested on this small island. In 2001, when common terns failed to use New Island as a nesting site, so did the roseate terns.

Birds depart from breeding colonies in mid-July and August and concentrate in "staging areas" around Cape Cod and the Islands before departing for the wintering grounds in South America in September (MADFW 2007a). During staging, roseate terns will display large within-season and between-year differences in the types of coastal habitats they use (USFWS 2010) as they will use marshes, intertidal mudflats, and adjacent beach habitats (Trull et al. 1999; USFWS 2010).

In spite of intensive management efforts at major colony sites and lack of a known major change in either adult survival or productivity, roseate terns have declined more than 25% in the last 10 years and the population is estimated to be ~3,100 pairs, down from its peak in 2000 of ~4,300 pairs (USFWS 2010). This information suggests a decrease in the post-fledging to first-breeding survival, overwinter survival, and/or recruitment of young adults into the breeding population. The postbreeding dispersal period, just prior to fall migration, is an especially sensitive time for many species of terns because parental care can continue well into fall migration, and even after arrival at their wintering areas (Ashmole and Tovar 1968; Feare 2002; Nisbet 1976). At fledging, young terns usually have not achieved adult mass, and several studies have demonstrated that post-fledging parental care given prior to departure from their breeding colony sites provides for an increase in mass and later post-fledging survival probability (Feare 2002; Steinen and Brenninkmeijer 2002; Schauroth and Becker 2008). During the post-breeding dispersal period, young terns start to transition to independence, learning skills needed to fish independently, and increasing body condition and strength of flight muscles needed for the 7,000 km migration to South America. Much of the presumed recent reduction in post-fledging to first-breeding survival likely results from events that take place during this period (Spendelow et al. 2002).

Thousands of migrating shorebirds, including roseate terns, congregate on the mudflats and beaches of Nauset Marsh/Coast Guard Beach in Eastham, Jeremy Point, Race Point North and Race Point South, and Hatches Harbor to feed and rest from mid-July through October. At the time, Trull et al. (1999) proposed that at least half of the entire Northwest Atlantic population was concentrated around Cape Cod and were vulnerable to disturbance by human pedestrians (11 of 20 sites), dogs (6 of 20), beach vehicles (6 of 20), or aircraft (2 of 20). Since 2007, J. Spendelow (unpublished data), Blake (2010), and Jedrey et al. 2010; and Massachusetts Audubon Society (unpublished data) furthered Trull et al. (1999) work with intensive observations throughout the same area. Among 54 sites visited on a regular basis in one or more years, 12 sites supported >1,000 terns, with a high percentage of roseate terns on a regular basis (figure 2 in chapter 3). These sites had a total area of only 12 km² at low tide and there was regular disturbance by human pedestrians, dogs, motor vehicles and/or aircraft. Observations of a single flock at Wood End estimated 7,500 individual roseate terns were present (63% of birds in Northwest Atlantic population of breeding adults and fledglings [best estimate by Massachusetts Audubon and J. Spendelow based on data provided in NHESP 2011 report]). Observations of two other single flocks at national seashore sites between 2007 and 2011 estimated more than 6,000 roseate terns were present (Massachusetts Audubon unpublished data). In addition, from roseate tern banding data, resightings of banded

chicks from the Country Island, Nova Scotia breeding site showed that 93% of all fledglings migrate from that site to national seashore (Jedrey et al. 2010).

Observations indicate that different sites are used by large groups of terns during different years, and that there is great variation in site use within seasons. Massachusetts Audubon has been conducting intensive surveys of roseate terns since 2007 (table C-4). In 2008 and 2009, researchers from Massachusetts Audubon, Antioch University New England, and the US Geological Survey reaffirmed the importance of national seashore beaches for terns during fall migration. These studies indicate that more than 90% of the entire Northwest Atlantic breeding population of roseate terns and their fledglings use national seashore beaches from mid-July through October (J. Spendelow and E. Jedrey, pers. comm. 2011).

From July through mid-September, 2,000 to over 20,000 terns were counted at Hatches Harbor, Race Point, Coast Guard/Nauset Marsh, Wood End and South Beach/Monomoy (table C-4). Roseate and common terns were the most abundant species observed. On August I, 2009, a total of 2,500 terns were observed at Hatches Harbor, with an estimated 30% of the flock being roseate terns. From resighting data, it is evident that individual fledglings and adults use national seashore beaches for over 40 days within a season (E. Jedrey, pers. comm. 2011). Approximately 25,000 common and roseate terns were recorded at Coast Guard Beach (Eastham) in 2008 (table C-4). In 2011, at Wood End, 10,000 roseate and common terns were observed on September 18 and 1,000 roseate and common terns were observed on October 9 (E. Jedrey, pers. comm. 2011).

Table C-4. Largest Flocks of Tern Species Recorded By Massachusetts Audubon During Individual Observation Periods within Cape Cod National Seashore, 2007–2009

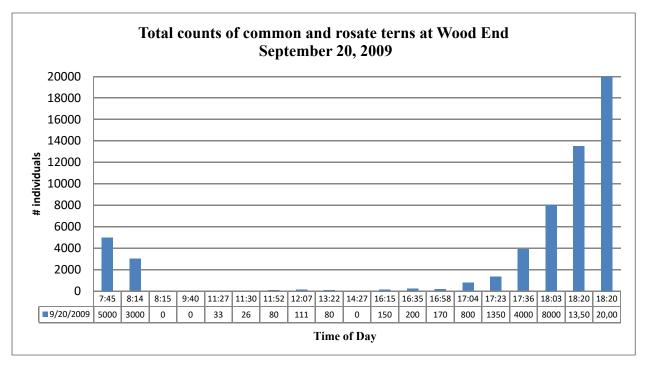
	Year	
2007	2008	2009
1,200 (5%)	25,000 (30%)	19,000 (30%)
1,120 (15%)	13,500 (10%–20%)	12,000 (up to 50%)
820 (7%)	13,500 (>10%)	12,000 (10-30%)
650 (1.5%)	12,000 (no estimate)	5,500 (26%)
465 (15%)	11,000 (>11%)	5,250 (3.3%)
350 (75%)	10,000 (no estimate)	5,000 (no estimate)
	8,000 (25%–39%)	4,500 (12%)
	8,000 (5%–10%)	4,500 (7%)
	8,000 (no estimate)	4,500 (no estimate)
	7,500 (no estimate)	4,000 (50%)

Parentheses = percent roseate tern estimate of tern flock

(Total numbers of birds are noted with percent roseate tern for each flock. Flock counts result from the following effort made during Massachusetts Audubon's roseate tern resighting study: 2007—12 hours of observation over 6 days; 2008—497.5 hours over 121 days; 2009—507.5 hours over 108 days [Massachusetts Audubon unpublished data])

The USGS (J. Spendelow) and Massachusetts Audubon (E. Jedrey) made counts of common and roseate terns on Wood End/Long Point for approximately two days in September 2009 for 11 hours (continuous) each day. The area counted was approximately 1 km² total. On both days, 30% roseate terns were estimated in the highest counts for the flocks (11,500 on September 19; 20,000, on

September 20) were observed. Estimates of the total number of roseate terns were 3,450 on September 19 and 6,000 individuals on September 20. In 2009, the best overall estimate for the breeding population and newly fledged chicks was approximately 12,000 individuals (6,000 and 6,000, respectively). Thus, on these two dates, 29% and 50% of the entire breeding population plus newly fledged chicks were observed at Wood End. The data collected by Massachusetts Audubon demonstrate that use of a site can vary four orders of magnitude (0–19,000 birds) within a 12-hour observation period that may have management implications (figure C-3).



(Source: Figure provided by Massachusetts Audubon unpublished data 2012)

Figure C-3. Comparison of Total Counts of Terns Over the Course of 11 Hours on September 20, 2009, at Wood End, Provincetown, Massachusetts

The national seashore has also conducted surveys of roseates over the last few years (table C-5), although surveys in earlier years were much less intensive. From 2010–2014, between mid-July and the end of September, shorebird staff at national seashore and visiting researchers observed thousands of terns (predominately common and roseate) from Coast Guard in Eastham/Nauset Marsh north to Hatches Harbor including: Marconi Beach, Jeremy Point, Head of the Meadow, High Head, Race Point South (including Armstrong and Exit 9), Race Point North, and Wood End/Long Point (table C-5). In mixed-species flocks observed during this time period, where individual species were tallied, up to 35% of terns were roseate terns and a considerable number of them were banded. In 2014, the highest percentage of roseate terns (within mixed flocks).in the North District was observed at Hatches Harbor and Race Point North, and in the South District at Nauset Marsh and Jeremy Point. Of note in 2010, was a dramatic decrease in the number of staging terns on Race Point North after the beach was reopened to vehicles. In addition to collecting data on flock size, composition, and movement, Seashore staff documented disturbances to staging and migrating shorebirds from dogs, pedestrians, oversand vehicles, and boats.

It is not known whether adult and/or juvenile terns that are displaced from one site to another due to disturbance events are incurring a cost that will reduce their fitness for migration and successful

overwintering. A more detailed, national seashore funded, three-year study on the importance of national seashore to staging roseate terns begin in 2014. This study will further investigate the geographic and temporal variation in use of staging sites by roseate terns within the park, quantify the rates and types of disturbances that staging terns face at national seashore, and document any effects that disturbances might have on roseate tern behavior. Data collected will have significant and immediate management implications, including recommendations regarding appropriate size of buffer zones and timing of recreational and pet restrictions on staging areas at the national seashore.

Table C-5. Number of Immature and Post-Breeding Roseate Terns Observed During Cape Cod National Seashore Staff Surveys, 2002–2014

Year	Immature and Post-Breeding Adults	Notes
2002	N/A	N/A
2003	75	Mid-August, mudflats of Nauset Marsh
2004	120/200	Early August mudflats of Nauset Marsh/Race Point South
2005	50	Early August mudflats of Nauset Marsh
2006	100/10-50	Mid to late August, mid-July, mudflats of Nauset Marsh/ late July through August, Jeremy Point
2007	100/10-50/5-20	Mid to late August, mudflats of Nauset Marsh/ late July through August, Jeremy Point/late July through August, mixed flocks, Race Point North and Hatches Harbor
2008	N/A	See Massachusetts Audubon Survey (table C-4)
2009	N/A	See Massachusetts Audubon Survey (table C-4)
2010	14,000/1,000/2,000	Over a 12-day period from August to September, Truro and Provincetown and Head of the Meadow to Long Point (mixed terns, over 50% at Hatches Harbor)/ Jeremy Point on September 1 (roseate and common terns) / Coast Guard Beach in Eastham on September 2 (roseate and common terns)
2011	5,000, 3,500, 450/800 and 1,000/3,000	(Mixed common and roseate terns) Nauset Marsh and Coast Guard in Eastham on September 14, 19, and 30/Jeremy Point on September 14 and 30/ Hatches Harbor on October 3
2012	3,500, 2,000, 675/400/85	(Mixed common and roseate terns) Hatches Harbor, Wood End, High Head on September 4/Race Point North on October 12/Race Point North October 22
2013	3,500/1,500/7,500/6,000/5,000- 7,000/600/345	(Mixed common and roseate terns) Race Point South (Armstrong) on August 19/Hatches Harbor on August 27/High Head on August 21/Race Point North on August 25/Coast Guard in Eastham and Nauset Marsh on July 31, August 5, and August 21/ Marconi Beach on August 22/ Jeremy Point on August 30

Table C-5. Number of Immature and Post-Breeding Roseate Terns Observed During Cape Cod National Seashore Staff Surveys, 2002–2014

Year	Immature and Post-Breeding Adults	Notes
2014	1,000/600- 3,000/1000/1,000/550/300/600/ 10,000-12,000/500/4,000	(Mixed common and roseate terns) Hatches Harbor on July 6 and September 16/Race Point North on July 31, August 17, September 17 and October 15/ Marconi Station on August 5/Cahoon Hollow and Newcomb Hollow August 6/Ballston Beach on August 11/Jeremy Point August 21/North Beach Chatham on August 30/Coast Guard, Eastham on September 6/Nauset Marsh on September 8

N/A = Information that is not currently available

In 2014, from the beginning of July through mid-October in 2014, researchers and park staff conducted surveys of staging terns and shorebirds throughout the park. Hundreds of terns (predominately common and roseate) were observed at Race Point South (Armstrong and Exit 9 area) and Jeremy Point throughout the post-breeding season, and thousands were observed at Hatches Harbor, Race Point North, Head of the Meadow, Coast Guard in Eastham/Nauset Marsh, Marconi Beach, and North Beach in Chatham. Notable counts include: 1,000 at Hatches Harbor on July 6; 2,000–3,000 at Race Point North on July 31 and August 17; 1,000 at Marconi Station on August 5; 4,000 in Nauset Marsh on September 8; and 10,000–12,000 at North Beach, Chatham on August 30. In addition to collecting data on flock size, composition, and movement, Seashore staff and researchers documented disturbances to staging and migrating shorebirds from dogs, pedestrians, oversand vehicles, and boats.

RED KNOT

There are five subspecies of red knots currently recognized (*Calidris canutus canutus*, *C.c rufa*, *C.c. islandica*, *C.c. rogersi*, *C.c. roselaari*), with two of these subspecies (*C.c. rufa and C.c. roselaari*) found in the United States during migration and in the winter (Harrington 2001). The rufa subspecies of red knot is a shorebird that breeds in the Canadian Arctic and is known to migrate through national seashore, coastal Massachusetts and the entire eastern seaboard of the United States during the spring and fall (Harrington 2001). In 2005, in response to an 80% decline in red knot populations over the past 10 years, conservation groups filed an emergency petition asking the USFWS to list the red knot as an endangered species under the Endangered Species Act. The US Fish and Wildlife Service announced that the red knot was a candidate species for listing in 2006. The red knot was listed as a threatened species under the Endangered Species Act in December of 2014, with habitat designation currently being propose and evaluated by the US Fish and Wildlife Service.

Red knots are among the largest of the small sandpipers at about 9 inches in length and are known for their 9,300-mile migration from the Canadian Arctic to the Tierra del Fuego region of Chile and Argentina in South America, making it one of the longest-distance migrants (USFWS 2005). Red knots feed primarily on horseshoe crab (*Limulus polyphemus*) eggs during their spring migration north, stopping at the Delaware Bay (Tsipoura and Burger 1999; Baker et al. 2004), but they also feed on mollusks, crustaceans, marine worms, small snails, amphipods, and polychaete worms found in the intertidal zone and wrackline (Zwarts and Blomert 1992; Dekinga and Piersma 1993; Gonzalez et al. 1996; Harrington et al. 1986; Prater 1972; Piersma et al. 1993).

Red knot breeding habitat is the tundra and wetlands of the Canadian Arctic (Cramp and Simmons 1983; Harrington 1996, 2001). Wintering habitat consists of intertidal areas, typically along open coastlines and large bays, in Argentina, Chile and Brazil (Harrington 1996, 2001). The Atlantic coast of the United States provides migratory habitat for the red knots as they travel the immense distance between their breeding and wintering grounds. The coastal habitats at the mouths of bays and estuaries are the preferred migratory habitat, as they provide sandy beaches for foraging (Harrington 1996, 2001). Although these habitats are generally high wave energy (Harrington et al. 1986; Vooren and Chiaradia 1990; Blanco et al. 1992), red knots also use tidal flats in more low energy, sheltered bays or lagoons (Harrington et al. 1986; Harrington 1996, 2001; Tsipoura and Burger 1999). In the northeast United States (New Jersey to Maine), important red knot staging occurs mainly along New Jersey, New York, and Massachusetts coastlines. In Massachusetts, red knots use sandy beaches and tidal mudflats during fall migration near Scituate, Duxbury and Plymouth Beach, and along the shoreline of Cape Cod south to Monomoy (Niles et al. 2010).

The two main areas on Cape Cod that have been most important during fall migration in recent years are North Pleasant Bay (encompassing beach and flats from Sampson Island down to the south end of North Beach Island) and South Pleasant Bay (encompassing beach and flats of South Beach and Monomoy Refuge), including sections of beach within national seashore boundaries. The national seashore provides essential staging and foraging habitat for red knots, which can be found in the greatest numbers during fall migration (mid-July through October), using sandy ocean beaches and tidal mudflats to feed and rest. When red knots are observed, data on location, flock size, composition, and movement, are recorded. Table C-6 is a sampling of observations from Stephanie Koch, wildlife biologist, USFWS, Eastern Massachusetts NWR Complex, MA.

High Count	Month	Year	Locations
500+	July	2008	South Beach
500	July/August	2008	North Beach, Tern Island, flats
1000	August	2009	South Beach
700	Early August	2010	North Pleasant Bay
400	Mid-August	2010	North Pleasant Bay
350	Late October	2010	South Pleasant Bay

Table C-6. Counts of Red Knots on Cape Cod, 2008-2010

Historically, the greatest concentrations of red knots within the national seashore have been observed at Coast Guard Beach in Eastham and in Nauset Marsh, although from 2012–2014, hundreds have been seen along the ocean beach in Truro (Armstrong area) and Provincetown (table C-7). On August 3, 2000, 360 red knots were observed on Coast Guard Brach in Eastham (Hadden 2001). A flock of between 100 and 120 were regularly observed at Coast Guard Beach in 2014 (table C-7). In 2014, as part of a long term study to identify important migration stop-over sites throughout Cape Cod and on their wintering grounds, scientists from the US Fish and Wildlife Service captured five red knots, 11 sanderlings, three black-bellied plovers, one short-billed dowitcher, and one semipalmated sandpiper at the southern tip of Coast Guard Beach in Eastham on September 22, and affixed tracking devices to all five red knots.

Table C-7. Counts of Red Knots at Cape Cod National Seashore, 2012-2014

High Count	Date	Location
100-200	8/14/2012-8/22/2012	Armstrong (part of Race Point South)
326	8/18/2013	Nauset Marsh and Pleasant Bay
295	8/19/2013	Nauset Marsh and Pleasant Bay
175	8/21/2013	Nauset Marsh and Pleasant Bay
116	8/22/2013	Nauset Marsh and Pleasant Bay
200	8/22/2013	Between Armstrong (part of Race Point South) and Head of the Meadow
50	8/25/2013	Nauset Marsh and Pleasant Bay
185	9/6/2013	Nauset Marsh
140	9/15/2013	Nauset Marsh
5-25-19	7/31/2014-8/19/2014-8/21/2014	Armstrong (part of Race Point South)
111-49	8/16/2014-9/13/2014	Coast Guard Eastham
8-59	7/29/2014-8/17/2014	High Head
36	9/9/2014	Race Point Lifeguarded Beach
25-36	8/25/2014-8/26/2014	Race Point North
39	9/13/2014	Race Point South

Red knots are vulnerable to degradation of resources that they depend on during each phase of their life cycle. Vulnerabilities defined by Morrison et al. (2004) include: a tendency to concentrate in a limited number of locations during migration and on the wintering grounds so that deleterious changes can impact a large proportion of the population at once, a limited reproductive output in conjunction with a long lifespan resulting in slow recovery from population declines, a migration schedule closely timed to seasonally abundant food resources (such as horseshoe crab eggs) limiting flexibility in migration routes or schedule, and lastly the use of coastal habitats that are affected by a variety of human activities. Threats to red knots at national seashore can be caused by natural and human-made factors, including habitat degradation, predation, contaminants and human disturbances including: walking through resting/feeding areas, sunbathing/picnicking, leashed/unleashed pets, vehicles, fishing, boats/kayaks, aerial activities (hand-held kites, kite surfing, and remote control planes).

CHAPTER 5: APPENDIXES, REFERENCES, GLOSSARY, AND PREPARERS

STATE LISTED SPECIES AND OTHER SPECIES OF CONCERN

LEAST TERN

Least terns are the smallest of all the North American terns (23 cm in length, 40–62 g in weight) and are colonial waterbirds (MADFW 2008c). Least terns arrive to the breeding grounds the first week of May. They begin forming small colonies in late May and are often within existing piping plover nesting areas. Colonies can range from a few pairs to 2,000 pairs, but are usually greater than 25 pairs (MADFW 2008c). Least terns often band together to drive away potential predators, including humans, by diving and defecating on intruders.

Eggs are commonly laid in clutches of two from mid to late May with most birds on eggs by mid-June. However, egg-laying can occur through mid-August. Both the male and female will incubate (but not equally) the nest for 21–23 days (MADFW 2008c). The chicks are semi-precocial. One to two days after hatching chicks may roam up to 200 m from the nest site, but can move up to one km if disturbed (MADFW 2008c). Generally least terns will produce one brood per season. If eggs or chicks are lost early in the season, least terns renest up to three times (MADFW 2008c).

The chicks are fed small fish (approximately two fish/hour) by the adults through fledging. The chicks fledge in about three weeks. After the young have fledged, adults and young from several nests associate with each other (nurseries) for feeding, loafing, and roosting. Fledglings follow parents to feeding areas, where they are fed by parents as long as eight weeks after fledging and eventually begin to forage for themselves. Young birds disperse from colony sites about three weeks after fledging (MADFW 2008c). Before migrating in late August and early September, adults with fledglings may remain within the coastal breeding habitat for six to eight weeks.

Nesting habitat for least terns consists of bare sandy areas or areas sparsely vegetated above the spring high tide line. They forage over flats and in shallow nearshore waters on an array of invertebrates and slim-bodied fish within 15 cm of the water's surface (Carreker 1985; Thompson et al. 1997).

In 2014, least terns returned to the lower Cape, including national seashore beaches, during the second week of May. The first least tern was observed on May 10 at Coast Guard, Eastham. Egg laying began on May 30, with most least terns on eggs by early June. Renesting attempts continued through the beginning of August in 2014. Approximately 39 pairs had nests during the "A" count and 77 pairs had nests during the "B" count. There were a total of 11 nesting colonies from Eastham to Provincetown (table C-9).

Colony sizes fluctuated throughout the 2014 season but most were relatively small with fewer than 30 pairs. Wood End/Long Point supported the largest colony during the census windows with 29 nesting pairs. To be consistent between districts and to minimize double counting pairs that may have moved after losing a nest, dates around 6/9 for the A count and dates around 7/7 for the B count were chosen. Armstrong had a high count of 36 nesting pairs on 7/18 but this count was not included in table C-9 because it was taken outside of the defined census windows. Most colonies were depredated and multiple nesting attempts occurred throughout the season. On July 13–14, wind driven high tides overwashed the entire Wood End/Long Point colony and 22 nests were lost. There were smaller nesting colonies at Coast Guard, Eastham, Marconi Beach, Great Island, Jeremy Point, Ballston Beach, Head of the Meadow, Race Point South (including: Old Harbor and Armstrong), and Race Point North; these beaches supported a range of 1 to 29 nesting pairs. The first least tern chicks hatched on June 28, 2014, at Wood End and the last chicks hatched on August 21, 2014, at Armstrong. Least terns are considered fledged when they are observed in sustained flight for at least 15 meters. Of the 77 pairs of nesting least terns, only seven chicks

fledged (0.09 chicks/pair) from national seashore beaches in 2014: Coast Guard, Eastham (1), Great Island (2), Head of the Meadow (1), Old Harbor (1), Race Point North (1), and Wood End/Long Point (1).

In the mid-1970s to 1980s, the population of nesting least terns at national seashore generally ranged from 200–600 pairs. Over the past 10 years (2005–2014) at the national seashore, the least tern population has fluctuated between a high of 268 pairs in 2011 and a low of 77 pairs in 2014. In 2014, the population of nesting least terns within the national seashore declined by nearly half compared to 2013 (77 and 136, respectively). Because least terns are relatively long-lived, the effect of poor productivity on population status is delayed. Thus, annual reproductive success is just as critical an indicator of least tern's population stability, as annual numbers of individuals counted (Thompson et al 1997).

Table C-8 reflects the NPS best estimate of the least tern nesting and productivity at the national seashore from 2002 to 2014, while table C-9 represents A and B least tern counts. Least tern colonies ideally are visited multiple times during the A-count window, and maximum estimates are reported. The "B-count" (or "post-peak" count) is conducted after June 20. A B-count for least terns is not necessary unless there is a significant change in numbers from the A-count, or a site that was not used during the A-period window was used after June 20. Because least terns frequently shift among sites in response to disturbance, B-counts do not contribute to the overall census numbers (to avoid double-counting the same birds); however, the B-count does document use of the site (Mostello 2010).

Table C-8. Total Number of Nesting Pairs and Productivity of Least Terns at Cape Cod National Seashore, 2002–2014

Year	Number of Nesting Pairs	Number of Chicks Fledged	Estimated Productivity (chicks fledged/pair)	Primary Cause of Loss			
2002	316	1 chick from 153 pairs in SD	Relatively productive in ND	Coyote, skunk and gulls			
2003	371	≥22	0.059	Overwash, Canid, Skunk			
2004	270	24	0.089	Overwash, Canid, Skunk			
2005	162	5 chicks from 49 pairs in ND	good in the SD	Overwash and Canid			
2006	112	6-11	0.05 – 0.10 (estimated)	Canid			
2007	86	35-45	0.45 (estimated)	Overwash and Canid			
2008	136	-	Less than 1 chick/pair	Overwash and Coyotes			
2009	236	25	0.11	Overwash and Coyotes			
2010	226	26	0.12	Coyotes			
2011	268	99	0.37	Coyotes			
2012	257	66	0.26	Coyotes			
2013	138	2	0.01	Coyotes			
2014	77	7	0.09	Overwash and Coyotes			

Note: In other years, predators have also included crows, gulls, opossum, raccoon, red fox and black-crowned night herons (see in 2003). Where canid was listed, it was likely coyote. (ND = North District, SD = South District).

Table C-9. Number of Least Terns Breeding Pairs By Site, Cape Cod National Seashore, 2002–2014

	2002	2003	2004	2005	2006	2007	2008	2009	2010	2011	2012	2013	2014
Herring Cove/Wood End/Long Pt.	84	41	7 (10)	32	2 (0)	6 (-)	4 (11)	15 (5)	5 (22)	19 (56)	14 (36)	1 (1)	3 (29)
Hatches Harbor											0 (0)	0 (0)	
Mission Bell ¹			11 (11)		3 (7)	24 (0)	10 (14)	Na		5 (2)	0 (5)	6 (0)	
Tasha's Area ²/Armstrong ⁶			12 (12)		0 (-)	0 (-)	0 (-)	Na		0 (1)	0 (1)	0 (3)	0 (11)
Race Point North (also referred to as Race Point Light Area)	35	44	6 (11)	11	3 (-)	6 (-)	12 (42)	25 (26)	16 (16)	41 (40) (d)	15 (29)	29 (18)	5 (17)
Old Harbor (also referred to as Race Point Coast Guard Station) ³			0 (6)		3 (8)	36 (-)	0 (-)	Na				1 (0)	8 (1)
Race Point South ⁴	28	21		14			0 (5)	41 (28)	7 (28)	8 (13)	2 (7)	0 (0)	
Exit 9 ⁵									7 (34)	6 (8)	0 (4)	0 (0)	
High Head ⁷	16	19	0 (5)	4	0 (-)	0 (-)	18 (5)	19 (32)	3 (17)		0 (0)	0 (5)	0 (0)
Head of the Meadow					0 (-)	0 (-)	0 (-)	1 (13)	88 (19)	3 (8)	12 (50)	29 (0)	0 (3)
Ballston Beach	0		0 (10)	0	1 (12)	0 (-)	0 (-)	7 (-)		0 (10)	0 (13)	0 (4)	7 (5)
Coast Guard (Eastham)	13	110	73 (64)	260	50 (16)	12 (6)	12 (-)	69 (-)	10 (22)	11 (30)	34 (34)	46 (38)	1 (6)
Nauset Light/Marconi	16 (a)			0									
Marconi Beach		8		0	0 (-)	0 (-)	0 (4)	1 (19)	1 (36)	13 (23)	34 (15)	8 (21)	2 (4)
Marconi Station/LeCount Hollow			48 (33)	19 (c)	0 (-)	12 (19)	13 (-)	33 (-)			0 (0)	0 (0)	
Cahoon Hollow			44 (18)	20	0 (-)	0 (-)	0 (-)	0 (-)			0 (0)	0 (0)	
Duck Harbor				0							0 (0)	0 (0)	
Great Island/Jeremy Point	124	128	36 (-)	20(b)	24 (-)	14 (20)	32 (20)	32 (24)	32 (32)(b)	0 (5)/24 (72)	40 (63)	2 (20)/16 (1)	13 (1)

CHAPTER 5: APPENDIXES, REFERENCES, GLOSSARY, AND PREPARERS

	2002	2003	2004	2005	2006	2007	2008	2009	2010	2011	2012	2013	2014
New Island	0			0	0 (5)	0 (-)	0 (-)	0 (-)			0 (0)	0 (0)	
Total Pairs	316	371	237 (A) 180 (B)	380	86 (A) 48 (B)	110 (A) 45 (B)	101 (A) 101 (B)	243 (A) 147 (B)	169 (A) 226 (B)	130 (A) 268 (B)	151 (A) 257 (B)	138 (A) 111 (B)	39 (A) 77 (B)

Note: (-) indicates no B count

Na = information that is not currently available

¹For years where numbers were not reported, pairs may have been included in Race Point South

² For years where numbers were not reported, pairs may have been included in Race Point South

³For years where numbers were not reported, pairs may have been included in Race Point South

⁴May include pairs that nested at Armstrong/Tasha's Area, Old Harbor, Exit 9, or High Head

⁵ For years where numbers were not reported, pairs may have been included in Race Point South

⁶ For years where numbers were not reported, pairs may have been included in Race Point South or High Head

⁷May include pairs that nested at Armstrong

⁽a) In 2002, Nauset and Marconi were reported as one site, with no distinction between Marconi Beach and Marconi Station

⁽b) In 2005 and 2010, this data was reported only as "Jeremy Point"

⁽c) In 2005, 10 pairs were recorded for Marconi Station and 9 pairs for LeCount Hollow

⁽d) Includes Old Harbor

Least tern productivity throughout the national seashore has varied over the past 10 years, but has generally been poor, with less than one chick fledged/pair. The low productivity of least terns is due to intense predation on eggs and chicks, mainly by coyotes. In addition, the narrowing of beaches and increased frequency of late spring/summer storms make nesting areas more vulnerable to wash-overs.

Field observations in 2014 suggest that most tern colonies at the national seashore were visited almost daily by coyotes, most often resulting in a loss of nests or chicks. Coyotes seem to be attracted to tern colonies due to the concentration and abundance of eggs and can develop a search pattern that is highly effective in locating ground nesting bird nests in open habitat. Coyotes may also be attracted to the scent of garbage, food waste and food storage, and food cooking associated with human recreation near tern colonies. Fish remains left on the beach by fishermen during the nesting season may also attract coyotes to these beaches. While predator sign at a nest bowl can indicate the cause of nest loss, it is more difficult to identify predators of least tern chicks once they hatch, but it is likely that the same species (mainly coyotes) preying on eggs are also preying on chicks.

The colonial nesting strategy used by terns as a means of protecting nesting areas by adult members of the colony is called "mobbing," which is a collective defense effort (Blodget and Melvin 1996). Adults react as a group to any perceived threat that comes close to the colony and use mobbing behavior (dive bombing and defecating on intruders) to deter the potential predator. This behavior is a common indicator used by shorebird biologists to identity tern nesting activity, including territorial and mating behavior that occurs before the eggs are laid and is used to identify the colony until the chicks are fledged.

However, the colonial nesting strategy is ineffective with very small colonies, because an insufficient number of adults are available to mob and deter the predator. The typical size of a single colony of colonial nesting seabirds such as terns can range from the thousands to tens of thousands of individuals. The colony sizes of nesting least terns at the national seashore have decreased over the years and continuous disturbance by predators fragments and disperses existing colonies, further hindering the ability of the colony to defend itself. In addition, a high predation rate, which drives down colony size, makes the birds even more vulnerable to further predation, and likely a major contributor to the plummeting reproductive success of least terns at the national seashore.

AMERICAN OYSTERCATCHER

American oystercatchers are large shorebirds (41–46 cm in length, 396–680 g in weight) (NPS 2010a) that reside on coastal islands and salt marshes throughout the year (Schulte et al. 2010; Nol et al. 2000). American oystercatchers return to their breeding ground by the end of March to nest. Three eggs (rarely two or four eggs) are laid by late April, early May in a shallow scrape and are incubated by both adults for about 24–28 days. American oystercatchers may re-nest if eggs or nestlings are lost early in the season. Chicks remain in the nest for 1–2 days and then move with adults within their nesting territory or into nearby foraging areas which can be 50 to 200 meters (approximately 150 to 600 feet) away, depending on the habitat. Chicks are precocial and typically take 35 days to fledge (Nol and Humphrey 1994). At national seashore, fledging has extended to up to 45 days. Most of the local breeding American oystercatchers begin to migrate away from the nesting grounds by mid to late August. On Monomoy Island, Massachusetts, American oystercatcher numbers in staging flocks peak in late August and early September (Schulte and Brown 2003).

American oystercatchers nest on flat, sandy or rocky beaches above the high tide line, with sparse to no vegetation. American oystercatchers will also build nests on marsh islands, and dredge spoil islands (NoI and Humphrey 1994; McGowan et al. 2005). At national seashore nests have

historically been located on distal tips of narrow barrier spits (Jeremy Point and the southern end of Coast Guard Beach in Eastham) and on New Island, Orleans. American oystercatchers feed on marine invertebrates (bivalves, mollusks, marine worms) from sand or rocky beaches, salt marshes, or intertidal mud flats (NoI and Humphrey 1994). Because of their specialized diet, adult American oystercatchers must open shellfish and feed their young almost entirely until 60 days old (Palmer, 1967; NoI and Humphrey 1994).

At national seashore, from 2002 through 2014, American oystercatcher pairs have ranged from two to five nesting pairs at Jeremy Point, Coast Guard Beach (Eastham), and New Island, Orleans with productivity of 0.34 chicks fledged/pair (table C-10). American oystercatchers were first recorded nesting on national seashore beaches in 2002, with two pairs at Jeremy Point and one pair at Coast Guard Beach (Eastham). All three pairs were unsuccessful in fledging any chicks. From 2003 through 2005, the number decreased to two pairs, both at Jeremy Point, but most eggs were lost to predation or overwash. In 2006, the number of nesting pairs doubled to four, including one nest at New Island, Orleans. Productivity improved, with one chick fledging from Jeremy Point and one from New Island. The number of nesting pairs increased to five pairs in 2007 and 2008; and with productivity of 0.6 and 1.0 chicks fledged/pair, respectively. From 2009 to 2014 there have been two to three pairs, although not all pairs laid nests.

Other American oystercatchers nest and roost on national seashore property on South Beach, within the town of Chatham, but is cooperatively managed by Chatham. South Beach and has been identified as an important breeding area for 7–10 pairs of American oystercatchers. Nauset Marsh in Eastham is an important staging area for American oystercatchers. In 2009, sightings of 22 and 20 staging American oystercatchers were documented by the National Park Service in the Nauset Marsh Complex (B. Walsh, pers. comm. 2009). The west side of South Beach in combination with the island of Monomoy National Wildlife Refuge has been identified as one of the largest staging areas in the Northeast for American oystercatchers where up to 215 birds use the site (Schulte et al. 2010).

COMMON TERN

Common terns are medium sized terns (38 cm in length, 110–145 g in weight) and the most familiar and widespread tern of North America. These colonial waterbirds return to the breeding grounds in early May and begin forming small colonies in late May. Common terns nest in colonies of a few birds to thousands of pairs. It often breeds in colonies with roseate and Arctic terns, black skimmers (*Rynchops niger*), but seldom with least terns (MADFW 2007b).

Nests are composed of two to three eggs that are laid by mid to late May/early June with most birds on nests by mid-June. Nests are incubated by both sexes for approximately 23 days. If nests are lost, birds will renest through mid-August (MADFW 2007b). The semi-precocial chicks are present by the first week in July. The young generally fledge in 22 to 29 days. Chicks are dependent on the adults for food and will continue to be fed by their parents until dispersal from the breeding site. Starting in mid-July through mid-August, common terns begin congregating in large groups in "staging areas" around Cape Cod to forage before their southern migration. The parents and young will stay together through staging (MADFW 2007b). Flocks of common terns will linger along national seashore until mid-October.

Common terns nest on sand or gravel islands and beaches with scattered vegetation. Common terns feed on small fish (primarily sand lance), crustaceans, and insects by diving into the water (MADFW 2007b). During staging, common terns will feed at inlets and likely offshore and rest on undisturbed beaches and sand flats near tidal inlets.

Table C-10. Number of Breeding Pairs and Annual Productivity of American Oystercatchers at Cape Cod National Seashore, 2002–2014

Year	No. of Pairs	No. of Nests	No. of Nests Hatched	Chicks Fledged	Productivity (chicks fledged/pair)	Cause of Nest or Chick loss
2002	3	3	1	0	0	Unknown Predator (2 nests); Unknown (chick loss)
2003	2	3	0	0	0	Unknown predator (2 nests); Canid <i>spp.</i> (1 nest)
2004	2	3	1	0	0	Overwash (1 nest); Unknown predator (1 nest, and chick loss)
2005	2	5	0	0	0	Overwash (3 nests); Sanded over (1 nest); Infertile (1 nest)
2006	4	4	4	2	0.5	Unknown (chick loss)
2007	5	7	3	3	0.6	Overwash (1 nest); Unknown predator (3 nests); Unknown (chick loss)
2008	5	6	5	5	1.0	Unknown predator (1 nest); Crow (1 nest); Unknown (chick loss)
2009	2	1	1	0	0	Unknown predator (chick loss)
2010	2	5	1	0	0	Coyote (4 nests); Unknown (chick loss)
2011	2	5	2	0	0	Coyote (3 nests and chick loss); Unknown (chick loss)
2012	3	6	2	0	0	Coyote (4 nests); Unknown (chick loss)
2013	3	10	0	0	0	Coyote (4 nests); Overwash (4 nests); Unknown (2 nests)
2014	2	4	2	0	0	Coyote (3 nests); Unknown (chick loss)
Total	37	62	22	10	0.27	

In 1999, 2,176 pairs of common terns nested on New Island, but numbers sharply declined by over 50% in both 2000 and 2001 (1,078 and 495, pairs, respectively) and productivity was low due to intense egg predation from coyotes, gulls, crows, and skunks. Ants have also predated on chicks as they emerge from their eggs. In 2002, it was the first year in over 20 years that no common terns nested on New Island, but 112 pairs did nest on Coast Guard Beach in Eastham, which was likely the birds relocating from New Island. Unfortunately all those nests were also predated by gull, skunk, and perhaps coyote. In 2008, one pair nested on New Island and nine pairs nested in 2009. All nests were lost to predation. More recently, a few common terns were observed circling New Island in 2010, but no birds nested. In 2011, three pairs of common terns nested unsuccessfully on New Island and one pair nested within a least tern colony on the southern tip of Jeremy Point. In 2012–2013, one or two pairs nested unsuccessfully on New Island each year. In 2014, no pairs nested on New Island, or anywhere else in the national seashore.

Although the number of nesting common terns on the national seashore has declined in recent years, the national seashore continues to provide essential staging habitat for these birds during fall migration (table C-5). In late summer, thousands of migrating shorebirds, including common terns, congregate on the mudflats and beaches throughout the park including Nauset Marsh/Coast Guard Beach in Eastham, Jeremy Point, Race Point North, Race Point South and Hatches Harbor to feed and rest. These areas are some of the most important staging and roosting areas for terns and other shorebirds on Cape Cod (Trull et al. 1999; Hadden 2001). In 2008 and 2009, researchers from Massachusetts Audubon, Antioch University New England, and the US Geological Survey reaffirmed the importance of national seashore beaches for terns during fall migration. From July through mid-September, 2,000 to over 20,000 terns (refer to table C-4) were counted at Hatches Harbor, Race Point, Nauset Marsh/Coast Guard in Eastham, and South Beach/Monomoy Beaches with common and roseate terns as the most abundant species observed. The national seashore has also conducted surveys for common terns, although previous years were not as intensive (table C-5). In 2010, from late August through early September, surveys of staging terns and shorebirds were conducted by national seashore shorebird staff on the beaches of Truro and Provincetown, from Head of the Meadow to Long Point. Over 14,000 terns were estimated in these areas over the 12day period, and over half of these were observed in Hatches Harbor. Although five species of terns were identified, the majority were common and roseate terns (table C-5). There was a dramatic decrease in the number of staging terns on Race Point North after the beach was reopened to vehicles. In the South District, beginning in the middle of July, hundreds of mixed-species (common and roseate) terns were regularly seen congregating on the tidal flats at Coast Guard Beach in Eastham, Marconi Beach, and Jeremy Point (table C-5). From the beginning of July through mid-October in 2014, researchers conducted surveys of staging terns and shorebirds throughout the park. Hundreds of terns (predominately common and roseate) were observed at Armstrong, Exit 9, Race Point South and Jeremy Point throughout the post-breeding season, and thousands were observed at Hatches Harbor, Race Point North, Head of the Meadow, Coast Guard in Eastham/Nauset Marsh, Marconi Beach, and North Beach in Chatham (table C-5). The highest percentage of roseate terns (within mixed flocks) in the North District was observed at Hatches Harbor and Race Point North, and in the South District at Nauset Marsh and Jeremy Point.

ARCTIC TERN

Arctic terns are medium sized terns (40 cm in length) and colonial waterbirds known for their circumpolar migration. Arctic terns return to their breeding grounds in mid-May and lay one to two eggs in or by June. Arctic terns form colonies from several to tens of thousands of pairs and are found with common and least terns. Birds incubate their eggs for approximately 21 days and the semi-precocial chicks fledge in 21–24 days, usually by early August. Chicks are dependent on the adults for food (MADFW 2008b). The Arctic tern is very defensive in the colony and dive bomb intruders. Arctic terns nest on rocky islands and beaches and feed on small fish, crustaceans, and

insects (Hatch 2002). If the nest is lost, Arctic terns do not renest. Arctic terns feed by diving into the water and feed primary on small fish (sand lance), crustaceans, and invertebrates (MADFW 2008b).

A few Arctic terns historically nested at the national seashore. Three pairs nested on New Island in Orleans from the late 1970s to 2001 (Trull pers. comm. 2009). More recently, one pair nested on Coast Guard Beach in Eastham from 2003 to 2005. Since then, no Arctic terns have nested at the national seashore. All nests at the national seashore were lost to predation (skunk, coyote, gull) and not a single fledgling has been observed.

CHAPTER 5: APPENDIXES, REFERENCES, GLOSSARY, AND PREPARERS

THREATS TO SHOREBIRDS

Threats to the federally and state listed species and species of concern (as previously discussed in this chapter) can be caused by natural and human-made factors including loss of habitat/ habitat degradation, flooding, predation, contaminants, human disturbance from pets, vehicles, and recreational activities (MADFW 2007a, 2007b, 2008a, 2008b). Emerging threats also include alternative energy development and climate change. As discussed in the Piping Plover Recovery Plan (USFWS 1996) and in the Piping Plover Five-Year Review (USFWS 2009a), threats to piping plovers include loss of habitat, flooding by tides or storms, disturbance due to humans, vehicles, and pets, predation, contaminants, wind turbines and climate change (Patterson et al. 1991; Melvin et al. 1994; Watts and Bradshaw 1995; Loegering et al. 1995; Murphy et al. 2003; Cohen et al. 2009; Zonick 2000; Zdravkovic and Durkin 2011; Koch and Paton 2013). Competition with other species, such as displacement by gulls can affect tern species (Kress 1983; MADFW 2007a,b; USFWS 1998, 2010). As discussed in the Roseate Tern Five-Year Review (USFWS 2010) erosion, habitat degradation, climate change, changes in coastal morphology, human disturbance, predation, contaminants, and wind turbines are current threats to Northwest Atlantic roseate terns. Recreational activities affecting shorebirds include pedestrian and vehicular activities (Hoopes et al. 1992; Goldin 1993), kites (Hoopes et al. 1992), boats (Burger 1998), increasing predators, which is thought to be largely linked to human activity (USFWS 1996; McGowan and Simon 2006), and leashed and unleashed pets (Hoopes et al. 1992). As discussed in Cohen et al. 2010 for American oystercatchers, known nest failures (< 49% of nesting attempts) are caused by mammalian predation (60%), flooding (25%), avian predation (5%), abandonment (5%, possibly another cause), humans (3%), vehicles (< 2%), and ghost crabs (< 2%) (Simons et al. 2004). Migrating red knots are also threatened by a decline in the availability of horseshoe crab eggs, particularly in Delaware Bay horseshoe crabs have been harvested for bait for the conch and eel fisheries and biomedical use (Niles et al. 2010).

Several natural and human-made factors pose threats national seashore beach-dependent species. Natural factors can include habitat loss from storms, flooding, and erosion, and predation. Human related factors include disturbance from pets, vehicles, and recreation as well as unbalanced levels of predation. The ocean beach and bayside habitats used by nesting and roosting shorebirds at national seashore are highly desired for human recreation. Unless properly managed, these activities can disturb and displace shorebirds and negatively affect their breeding and migratory success, survival rates, population size, and long term viability.

PETS

Shorebirds are extremely vulnerable to disturbance and predation by pets, even when leashed. Pets, especially dogs, chase, harass and kill nesting shorebirds, break or eat their eggs and chicks as well as disturb roosting, feeding, and staging shorebirds (Hoopes 1993; Lord et al. 2001; Weston and Elgar 2007). A study conducted on Cape Cod found that piping plovers were disturbed by pets at an average of 46 meters (151 feet) versus disturbance from humans at an average of 23 meters (75 feet). Plovers reacted to pets by moving farther away from pets than humans, 57 meters (187 feet) vs. 25 meters (82 feet) respectively (USFWS 1996). American oystercatchers are more often found in areas not disturbed by domestic dogs and cats (Nol and Humphrey 1994). Dogs may keep adults from incubating their eggs or brooding chicks, exposing them to extreme temperatures or weather and predators. Pet activity also reduces shorebird abundance (Burger 1981) and those birds that remain must spend more energy on vigilance and escape at the expense of foraging and rest (Pfister et al. 1992; Burger 1993, 1994b).

Despite this prohibition, since at least 2002, dogs off-leash continues to be a chronic issue at the national seashore during breeding, feeding and migration season. In 2003, a total of 295 dogs offleash were observed with 234 dogs in the South District and 61 dogs in the North District. In 2004, (332 dogs), 2005 (331 dogs), 2006 (307 dogs), 2007 (245 dogs), 2008 (279 dogs), 2009 (506 dogs), 2010, (446 dogs), 2011 (401 dogs) and in 2012, a total of 543 dogs were recorded off-leash. More recently, in 2013, a total of 490 dogs were observed off leash on the national seashore (239 in the South District and 251 in the North District); unleashed dogs were encountered most frequently at Newcomb Hollow (68), Coast Guard in Truro, (40), Lecount Hollow (37), and Hatches Harbor (35). In 2014, a total of 97 written warnings for pet violations were issued (47 in South District, and 49 in North District) and 61 violation notices (54 in South District, and 8 in North District) were issued. Shorebird monitoring staff recorded a total of 597 dogs off leash on national seashore beaches from April 16 through September 8 (303 in the South District and 294 in the North District). Unleashed dogs were encountered most frequently at Newcomb Hollow (64), Coast Guard in Truro, (48), Lecount Hollow (64), and Herring Cove/Wood End (74) (table 1). Dogs were also observed by shorebird staff on multiple occasions within areas seasonally closed to pets at Coast Guard in Eastham, Jeremy Point, and Hatches Harbor.

OFF-ROAD VEHICLES

Off-road vehicles (ORVs) can crush plover eggs and chicks. Unless managed, ORVs can degrade piping plover habitat (Wheeler 1979) or disrupt the birds' normal behavior patterns (Zonick 2000). They may harm or harass plovers by crushing wrack into the sand and making it unavailable as cover or a foraging substrate (Godfrey et al. 1978; Hoopes et al. 1992; Goldin 1993), by creating ruts that can trap or hinder movements of chicks (Jacobs 1988), and by preventing plovers from using habitat that is otherwise suitable (MacIvor 1990; Strauss 1990; Hoopes et al. 1992; Goldin 1993; Hoopes 1994). ORVs can cause a decrease in brood foraging behavior (Hoopes 1993; Burger 1994b). Similar impacts have also been noted for other beach dependent species such as terns (Blodget and Melvin 1996) and American oystercatchers (McGowan 2004). Vehicles that drive too close to the toe of the dune may destroy 'open vegetation' that may also furnish important piping plover habitat (Elias-Gerken 1994). Repeated shorebird disturbance by vehicles can dramatically affect the long term use of areas as staging or resting areas. Zonick (2000) found that the density ORVs negatively correlated with abundance of roosting piping plovers on the ocean beach. The potential threat from ORVs is particularly significant, because vehicles extend impacts to remote stretches of beach where human disturbance would otherwise be very slight.

Forgues (2010) examined ORV effects to migrating shorebirds at Assateague Island National Seashore in Maryland and Virginia (it should be noted that ORVs here tend to access the beach, drive a short distance, and park with recreation occurring around the parked vehicle). Generally, the ORV effects varied by species and by season where some species exhibited season-long sensitivity and others were more sensitive in the fall season. Whimbrels maintained an approximately 250-foot distance from approaching ORVs. The number of species and abundance of the five shorebird species researched declined with higher ORV presence along with the size and number of roosting areas; there was an increase in available food, however due to the decreased foraging at these sites. On undisturbed beaches where shorebird foraging was concentrated, the available forage was depleted. Migrating shorebirds spent less time foraging and were excluded from prime food sources when ORVs/recreationists were present which likely results in reduced energetic and demographic consequences to migrating shorebird fitness (Forgues 2010). Shorebird behavior also changed in areas with ORV use in that less time was spent foraging and more time was spent resting and shorebirds avoided areas where ORVs were present. Forgues (2010) concluded that shorebirds may be able to tolerate ORVs if the use levels are not highly concentrated; however because shorebird species vary in sensitivity to disturbance, some species may be affected by low levels of ORV use, as well.

HUMAN DISTURBANCE

The presence of humans disrupts shorebirds during territory establishment, courting, and egg-laying (Erwin et al. 1981). Human activity prevents plover chicks from foraging, separate chicks from adults, increase chicks' vulnerability to predation, and cause thermal stress (Weston and Elgar 2007; Burger 1991; USFWS 2009a). Young plover chicks are reactive to human disturbance and observations of chicks running away from humans are common. Additionally, when humans are present in feeding areas, chicks are often forced to feed in suboptimal habitat. Burger (1994b) found that time devoted to vigilance (when they are not searching for food) is positively related to the number of people near them, and the overall human use of that habitat. Burger also suggests that in habitat with fewer people, plovers spend 90% of their foraging time actively searching for prey and feeding, whereas on beaches with many people they may spend less than 50% of their foraging time in direct feeding behaviors. On narrow beaches with high human visitation, the lack of dry beach, especially at high tide, forces the beachgoer and nesting birds to come in close contact with each other, increasing the frequency and probability of human disturbance or the chance of accidentally stepping on a young chick.

Colonial nesting birds are particularly susceptible to human disturbance during courtship and territorial establishment because of high nest density; when one bird is disturbed enough to respond, others often follow (Rodgers and Smith 1995). Stationary human activity such as picnicking, sunbathing or camping too close to nesting terns keep the birds agitated and away from their nests (Blodget and Melvin 1996). In addition to interfering with behaviors that defend the colony from predation, persistent human disturbance can also cause colony abandonment.

As discussed in Cohen et al. 2010 and NPS 2010a, in areas of high disturbance by humans and vehicles, lower nest survival and greater loss of chicks has occurred for nesting American oystercatchers (McGowan 2004; Sabine 2005). American oystercatchers need large, undisturbed beach areas for successful nesting, which frequently exposes them to human disturbance (disturbance from pedestrians, vehicles, and unleashed pets) and can cause the abandonment of nest habitat as well as direct loss of eggs and chicks (Meyers 2005). American oystercatchers will react to perceived threats approximately 200 meters to 300 meters from their nests or young, and disturbance within 150 meters can reduce incubation of eggs and foraging for young (Verboven et al. 2001; Sabine 2005). These studies indicate American oystercatchers require a buffer distance of up to 200 meters (656 feet) from their nesting areas (Cohen et al. 2010).

Post-breeding terns at tern staging areas may be impacted by a variety of human-related activities such as beach walking, dog walking, kiteboarding, clamming, and boating, among others (Massachusetts Audubon 2008; NPS pers. obs.). Disturbance as a result of these activities may cause birds to take flight, and may affect energetics, feeding of young, cohesion of family groups, survival of young, and ability of sites to support staging terns (MADFW 2011).

In 2008, the Massachusetts Audubon conducted 618.5 hours of observation and observed 308 disturbance events to common and roseate tern flocks including dogs, humans, kiteboards, boat, helicopters and planes, boats (including kayaks), vehicles, observer, wildlife/habitat-related and questionable. Overall rates of disturbance ranged from 0.10–0.89 disturbances/hour with known causes. The highest rate of disturbance was recorded at Hatches Harbor (0.89 disturbances/hour); other sites with high levels of disturbance included Nauset Marsh, Black Beach/Sippewisset Marsh, and Coast Guard Beach in Eastham. The lowest levels of disturbance were observed at Minimoy Island and Jeremy Point, both of which were 0.10 disturbance/hour (Massachusetts Audubon 2008 unpublished data). In 2009, during tern counts, researchers from Massachusetts Audubon and the USGS recorded a variety of disturbances negatively impacting shorebirds, including roseate and common terns. During 32 days of observation, disturbances were recorded on 14 days (43%); of these disturbance days, seven of them (50%) included at least one disturbance caused by a leashed

or unleashed dog. When the flocks of terns were disturbed by dogs, part or all of the flock vacated the area and did not return during the observation period. On nice weather days and weekends, 50 cars or more (maximum count of 100 vehicles counted on August 4, 2009) were observed on the outer beach at Hatches Harbor at national seashore. The majority of human and dog disturbance occurred in and around the bayside intertidal flats after vehicles began to arrive on the beach. In addition, this area was a popular spot for dog owners to play fetch with their unleashed dogs (E. Jedrey, pers. comm. 2009). The new threat of human disturbance at fall staging sites deserves further investigation. It is not known whether flocks of terns that are temporarily displaced from one site to another due to disturbance, incur an energetic cost that will reduce their fitness for migration and successful over wintering (USFWS 2010).

Koch and Paton (2013) determined flight initiation distances for 11 species of foraging migratory shorebirds at Monomoy National Wildlife Refuge relative to pedestrian traffic and shell fishing. Both species and age of birds affected the flight initiation distance; juveniles had a shorter distance than adults, allowing pedestrians to approach more closely. Of the species recorded, sandpipers exhibited shorter flight initiation distances (approximately 80 feet) and American oystercatchers longer distances (approximately 160 feet). The shorebirds tended to run prior to flying, from approximately 20 feet up to 110 feet. Koch and Paton (2013) recommended buffers from pedestrians and those shell-fishing for staging/migrating shorebirds of 200–320 feet for the smaller shorebirds including least sandpipers and 370–610 feet for the larger red knots and American oystercatchers; for flocks of mixed species the larger buffer was recommended. Shellfish harvesters raking clams on mudflats where shorebirds actively foraged had positive effects to the American oystercatcher density; some shorebirds actively foraged in sediments recently exposed by those shell-fishing (Koch and Paton 2013).

In 2014, within the national seashore, footprints left by beach-goers inside the closed and posted shorebird nesting area at Coast Guard Beach in Eastham were recorded in proximity to a newly hatched least tern chick (figure C-4). Similarly, in figure C-5, a visitor to Marconi Beach was observed walking inside the closed and posted shorebird nesting area of a least tern colony and stepped within 1.0 meter of a nest with eggs.



Figure C-4. Newly-hatched least tern chick (circled) amidst bare footprints from beach-goers inside the closed, posted shorebird nesting area at a colony site at Coast Guard Beach in Eastham,

Cape Cod National Seashore, 2014.



Figure C-5. Footprints from a visitor who was observed walking inside the closed, posted shorebird nesting area at a least tern colony at Marconi Beach, Cape Cod National Seashore, 2014. The visitor came within one meter of stepping on a least tern nest (circled).

AERIAL RECREATIONAL ACTIVITIES

Aerial recreational activities such as remote control planes, kite flying and kiteboarding/kitesurfing and para/hang gliding are types of disturbance that can negatively impact shorebirds. When kites are flown in or near nesting habitat, plovers exhibit the same behaviors as when avian predators are present (Hoopes et al. 1992). The use and launching of these different types of kites can cause birds to shift or abandon breeding territories, flush incubating birds off nests, cause nest abandonment, disturb feeding adults or chicks, or physically harm eggs or unfledged chicks. Kiteboarding/kitesurfing can have a direct conflict with ecological functions and disturbs and displaces birds (Beauchamp 2009). Smith (2004) notes that kite surfers are a major source of bird disturbance and that kite surfers disturb the near shore areas where terns and other birds feed on shoals and sand eels. Kite boarding/surfing has been identified as an emerging threat for piping plovers (USFWS 2009a), but impact other shorebirds in a similar manner. In addition, at national seashore, paragliders flying above least tern nesting areas cause terns to take flight, exposing eggs and chicks to predators and adverse weather conditions (Hake, pers. comm. 2014).

In experiments on birds with different aerial disturbances, it was found that escape flight reactions are the natural response to all flying objects. Remote-controlled model aircraft resulted in a marked frightening effect on almost all groups of birds (Kempf and Hüppop 1998). It is above all, the irregular changes of volume and frequency that play an important part in the disturbance effect. Like kites, theses low flying objects are likely mistaken for avian predators. Impacts to nesting birds can include nest abandonment and disruptions in feeding in both adults and chicks and increase vulnerability to predators.

BOATING

Boat landings on the beach can cause disturbance to feeding plovers and other shorebirds (USFWS 1996). Boats have been known to cause disturbance to staging terns (Trull et al. 1999). Rodgers and Schwikert (2002) found buffer zones to minimize disturbance for foraging and resting from both personal watercrafts and outboard-powered vessels ranged from 100 meters for plovers and sandpipers, 140 meters for terns and gulls, and 180 meters for wading birds.

The distal tips of barrier spits have long been important sites for piping plovers and colonial nesting shorebirds. Their physical features and sparse vegetation provide high quality nesting and roosting habitat. Even more importantly, the distant ends of peninsulas provide a high degree of protection from land based predators, and because they are often distant from centers of human activity, have traditionally provided beach nesting birds with some of the least disturbed sites available. Historically, the southern tips of Coast Guard, Eastham and Jeremy Point, and the eastern tip of Wood End and Long Point have received little visitation because they were difficult to get to, requiring individuals to hike several miles in the sand. These narrow peninsulas provide important nesting and foraging habitat for piping plovers and other shorebirds. The remoteness of these areas ensured a rare sanctuary free of most human disturbances and a "wild" beach experience for adventuresome visitors.

In addition, these distal barrier spits, sand flats and tidal creeks have long been important staging/resting areas at national seashore. In recent years, these once remote sections in the park have become a popular destination for boaters. Now, on any given day in the summer and fall, it is not uncommon to see motor boats, kayaks and canoes in these areas disturbing and displacing staging/migrating shorebirds.

APPENDIX D: PREDATOR MANAGEMENT REVIEW

CHAPTER 5: APPENDIXES, REFERENCES, GLOSSARY, AND PREPARERS

PREDATOR MANAGEMENT REVIEW

In selecting any wildlife management tool or method such as nonlethal or lethal techniques, consideration must be given to the predator species responsible and the frequency, extent, and magnitude of damage (USDA 2003). Methods chosen would depend on the number of individuals of a given wildlife species involved with the associated damage or threat, historic density of nesting shorebirds that have been highly impacted by predation, and the efficacy of methods employed. In order to reduce predation losses to accomplish Atlantic Coast recovery objectives (USFWS 2009a), the national seashore has identified a variety of tools from which they may choose the most appropriate method of addressing site-specific predation threats as conditions and predator populations and species change over time.

Nest exclosures have been used to protect piping plover nests at the national seashore with great success throughout most of the 1990s and early 2000s. However, the national seashore suspended exclosure use in 2012 and 2013 due to observations indicating that exclosures may increase instances of nest abandonment, hatchling predation, and the risk of adult mortality. There were also growing concerns of predators "keying into" exclosures, using them as a visual cue to locate and depredate adults and chicks as they leave the safety of the exclosure. These observations and concerns, which were common to managing nesting piping plovers across their range, were further reinforced by population models indicating that annual adult survival was the main factor influencing overall population growth. Thus, the impact of exclosure use on plover demographics was thought to be negative by the logic that even minor changes in annual adult survival may outweigh the gains in productivity resulting from exclosure use. By the end of the last decade, exclosure use was suspended at many sites across the US Atlantic population breeding range, and temporarily banned in Canada, with the new USFWS guidance that exclosures should not be used except in situations where there is an extremely compelling reason to deploy them.

In response to this dilemma of whether or not to exclose, a working group of academics and wildlife managers was formed in 2012 with the aim of developing a structured decision framework to determine the effect of exclosures on plover population growth in light of an array of conditions that would presumably vary from year to year, from site to site, and even from nest to nest. The group compiled historical data on nest success, exclosure use, and adult mortality from several Atlantic piping plover populations across the East Coast, including from the national seashore. They used an age-structured matrix projection model to estimate population growth in the presence and absence of exclosure use. This model was more sensitive and refined than the previously described demographic models, in part because it used data specific to exclosure use or absence from specific sites rather than averaging reproductive output across entire regions where exclosure use was variable. Preliminary results from this effort indicate that the complete absence of exclosure use was actually more harmful to overall population growth than the slight uptick in adult mortality that often resulted from exclosure use. The model showed that the gains in nest success were great enough to offset the decrease in adult survival in terms of population growth.

In 2012 and 2013, no exclosures were used at the national seashore. Reasons for this decision were based on past and present observations and conditions including: (1) although exclosures can greatly increase nest survival, their benefits were outweighed by the increased frequency of predators keying into them, causing nest abandonment and an increased risk of adult mortality; (2) when predators keyed into an exclosure and the exclosure was removed (due to concerns of adult plover mortality), the nest was usually lost to predation soon after removal, and (3) it was not advantageous to put the adult birds at risk to protect the eggs only to have the chicks predated once they left the safety of the exclosures.

In light of these recent findings, the national seashore decided to cautiously resume the use of exclosures in 2014 as part of its own investigation into the effects of exclosure use. The national seashore's choice to discontinue exclosure use in 2012 and 2013 has provided valuable nest success and adult mortality data in the complete absence of exclosure use. This data is being used in conjunction with the exclosure use data, setting the framework for the very robust "before-after control-impact" study design at the national seashore to evaluate the positive and negative effects of exclosure use on piping plover recruitment. A final report on our findings and recommendations should be completed in 2017.

The national seashore is currently participating in a larger exclosure modeling study with participants from sites along the Atlantic Coast led by State University of New York (SUNY) College of Environmental Science and Forestry. The study evaluates the effects of exclosures on piping plover nest survival at various sites and abandonment of the pairs when exclosures are installed around the nests. The results will be used to develop ways to help predict site-specific effects of management actions including the use of exclosures and its effect on population growth rate.

Selective, lethal removal of predators, one option considered, can greatly reduce mortality rates among piping plovers (Brady and Ingelfinger 2008; M. Pforr, pers. comm. 2010), terns (Butchko and Small 1992; Guillemette and Brousseau 2001), and American oystercatchers (Martin et al. 2010). By being selective, it is usually not necessary to remove or kill large numbers of predators, rather only the individuals causing the predation. The USFWS conservatively estimates that in areas where selective predator removal is implemented, the long-term average productivity of special status shorebird species could increase by 20% (USFWS 2010). The national seashore could also continue using nonlethal predator exclosures (as described in the no-action alternative) as an option to protect nesting plover adults and eggs from a variety of predators, but predator exclosures do not work for terns or American oystercatchers and have inherent risks. Therefore, the only practical way to reduce impacts of predation on special status species of nesting shorebirds would be local removal of individual predators that prey on adults, eggs, and chicks to help contribute to increased productivity levels.

Species currently considered for removal include the American crow and Eastern coyote. Other potential predators considered for removal may include red fox, Virginia opossum, striped skunk, feral cats, and/or gull species if they become more problematic in the future (see appendix J of the Monomoy National Wildlife Refuge 2014 Draft Comprehensive Conservation Plan and Environmental Impact Statement, "Predator and Competitor Management Plan for MNWR"). An approach the national seashore could take under the preferred alternative would be to combine use of exclosures (consistent with the no-action alternative) with selective predator removal, targeting individual animals observed keving into specific nesting areas and exclosures. This approach would provide the greatest degree of protection to nests, while reducing risks to adults and chicks associated with exclosures. The 1996 USFWS Piping Plover Recovery Plan (USFWS 1996) identifies depredation as "a major limiting factor in the recovery of the species, and recommends that the local land managers utilize an integrated approach to predator management that considers the full range of management techniques, including removal of predators where warranted and feasible." The Piping Plover Five-Year Review (USFWS 2009a) supports effective integrated predator management and the development of agreements to ensure long-term protection and management that would maintain population targets and productivity.

Predator management can include a variety of nonlethal and lethal methods (including the use of exclosures, electric fencing, trapping with euthanasia, shooting, and avicides) to alleviate excessive predation on threatened and endangered species and other species of concern and has been implemented or contracted on lands by state and federal agencies (e.g., MADFW, USFWS, NPS) and nongovernmental organizations (e.g., Duxbury Beach Reservation Inc., The Trustees of Reservations (TTOR), and The Nature Conservancy in Rhode Island).

Even though exclosures can protect nests, they have limited value due to limited utility against some predator species and do not protect other beach nesting birds, mobile piping plover chicks, or adults. Crane Beach in Ipswich, Massachusetts (TTOR), has used electric fencing (since 2002) to deter the mammalian predator Eastern coyote from foraging on piping plovers and least terns (B. DeGasperis, TTOR, pers. comm. 2012) with mixed results.

With the limitations of exclosures, electric fencing, and other nonlethal management tools, wildlife managers have increased selective predator removal activities at many sites along the Atlantic Coast to alleviate predator damage on plovers, terns, and American oystercatchers (B. Clifford, pers. comm. 2012; Cohen et al. 2009; NPS 2007c; USDA 2003, 2004, 2005, 2006, 2008, 2009a, b, 2010a,b, 2011a,c). However, several studies have also shown that the use of electric fences or predator removal programs in conjunction with nest exclosures leads to increased overall reproductive success (Lauro and Tanacredi 2002; Ivan and Murphy 2005).

The USDA APHIS-Wildlife Service manages wildlife that cause damages to private property, agricultural crops, and natural resources using a variety of nonlethal and lethal control methods. Integrated predator management for both mammal and avian predators has been implemented for several years in most coastal national park areas in the northeast that support nesting shorebirds. These programs are credited with significantly increasing piping plover nest success and chick survival.

Similar USDA environmental assessments and projects to alleviate predation on threatened and endangered species and species of concern have occurred in Massachusetts (USDA 2006, 2010a, 2011a) and other states, including Maine, New Hampshire, New Jersey, and Virginia (B. Clifford, pers. comm. 2012; USDA 2003, 2004, 2005, 2007, 2008, 2009a,b, 2010b, 2011b, 2011c). In addition, similar programs have been implemented on the NPS units of: Cape Hatteras National Seashore (North Carolina), Assateague Island National Seashore (Maryland), Cape Lookout National Seashore (North Carolina), and Gateway National Recreation Area (Sandy Hook, New Jersey and Breezy Point Unit, New York) (USDA 2003, 2004, 2005, 2009b, 2011c). The USDA APHIS-Wildlife Service would likely be selected to provide wildlife damage management assistance to carry out predator management activities at the national seashore. Reductions in the predator population(s) would be conducted using approved (discussed in alternative B) nonlethal and lethal techniques for wildlife damage management as described and evaluated by the US Department of Agriculture in Massachusetts for mammals, crows (USDA 2011a), and gulls (USDA 2010a), and specifically for the protection of beach nesting birds as described and evaluated in USDA (2011a).

Although it is difficult to predict the increase attributed to predator management on an annual basis due to confounding factors such as severe weather and high tides causing nest and/or chick loss (USDA 2006; Ingelfinger 2009b), predator management programs in New England that have been implemented for several years indicate average productivity is generally higher when selective predator management is implemented.

After red fox removal in Plymouth, Massachusetts, there was an increase in the number of shorebirds using the site (e.g., common terns increased from 13 pairs in 2005 to 641 in 2006) (USDA 2011a). Piping plover productivity increased at this site averaging 1.67 chicks fledged/pair during the three years of predator management compared with 0.86 chicks fledged/pair during the seven years prior to the program (Streeter 2009). In 2010, the USDA APHIS-Wildlife Service removed one Eastern coyote from Plymouth where a large colony of tern species, laughing gulls (*Larus atricilla*), and 19 pairs of piping plovers occurred. A necropsy was performed and 3.4 pounds (1.54 kilograms) of tern chicks were in the stomach contents. This total weight could equate to 50–100 chicks if using an estimated weight of 0.5 to 1.0 ounce (14.2 to 28.4 grams) per chick that were

predated on a single night by a single Eastern coyote and illustrates how devastating predation on these shorebird species can be (USDA 2011a).

In 2013, Biodiversity Works on Martha's Vineyard was awarded funding from USFWS for piping plover restoration for targeted predator management at Dogfish Bar and Cedar Tree Neck. In 2013, a total of 14 striped skunks and 9 American crows were captured and euthanized before the plover nesting season. A feral cat was trapped and taken to an off-island shelter. Predator removal was attributed to higher productivity of nesting shorebirds in 2013 compared to 2011 and 2012 when there was no predator removal (table D-1) (Baldwin and Johnson 2013).

TABLE D-1. PIPING PLOVER PRODUCTIVITY ON DOGFISH BAR AND CEDAR TREE NECK, MARTHA'S VINEYARD, MA, 2011–2013

		Dogfish Bar	Cedar Tree Neck						
Year	Pairs	Chicks Fledged	Productivity	Pairs	Productivity				
2011	6	1	0.17	1	0	0			
2012	7	5	0.71	2	2	1.0			
*2013	5	12	2.4	2	3	1.5			

^{*}Predator management program in effect

In Maine, the USDA APHIS-Wildlife Service conducted a predator management program from 2007–2013 on some beaches to address both mammalian and avian predators of piping plovers and least terns (table D-2). Productivity was higher for all years on sites that implemented selective predator management and in some years doubled productivity (A. Vashon, APHIS, unpublished data 2014).

Butchko and Small (1992) conducted mammalian and avian predator removal in California to benefit the endangered California least tern. Coyotes, raccoons, skunks, ground squirrels, ravens, crows, American kestrels (*Falco sparverius*), and loggerhead shrikes (*Lanius ludovicianus*) were preying on least tern nests and fledglings. Because other exclusion methods were unable to reduce predation to allow satisfactory productivity, predator removal was implemented. Prior to predator removal, there were 0.27 chicks fledged per breeding pair of least terns in 1987. After predator removal was initiated the number of chicks fledged ranged from 1.48 to 1.66 per pair in 1988. The number of chicks fledged increased in the early 1990s to the highest recorded number of chicks fledged (Butchko and Small 1992). A metapopulation model for the California least tern was developed to predict the persistence of the least tern population and the effects of various management actions (Akcakaya et al. 2003). The model demonstrated that the reduction of predation did increase substantially the viability of the population under the assumption of low vital rates (e.g., survival and fecundity) (USDA 2011a).

Predator management has also occurred on Rhode Island NWR Complex beaches and was effective in reducing the amount of predation of piping plover nests and eggs, with a reported increase in fledglings (Shaffer 2011); however, the long-term effects of predator management on productivity remain to be seen.

Table D-2. Piping Plover Productivity With and Without Predator Removal in Maine 2007–2014

	With Predator	Removal		Without Preda	tor Removal	
	Sites	Pairs	Chicks Fledged Per Pair	Sites	Pairs	Chicks Fledged Per Pair
2007	4	15	1.53	12	20	0.70
2008	3	12	2.25	8	13	1.15
2009	2	14	2.43	8	13	0.92
2010	7	21	1.48	4	9	2.00
2011	5	18	2.33	9	15	1.86
2012	4	19	1.79	11	23	1.30
2013	4	18	2.28	12	26	1.69
2014	5	20	2.50	13	30	1.57
		•			•	-
Average		137	2.06		149	1.40

Gulls and crows have been removed at sites in Massachusetts and elsewhere (Brady and Ingelfinger 2008; Iaquinto et al. 2012; Ingelfinger 2009a, b; Brady 2010; Denoncour and DeGasperis 2011; Gareau 2010, 2011; Shaffer 2010, 2011; Thompson and Ingelfinger 2009; USFWS 2007b; USDA 2006, 2008, 2009b, 2010a, b). In 2008, at TTOR between mid-April and early June, from 18–36 crows were removed. Crow activity declined immediately and remained low during the rest of the season. Piping plover productivity was the highest since 1999 at 1.50 chicks fledged/pair and exceeded 1.25 chicks fledged/pair for first time since 2002 (Ingelfinger 2009a). In 2009, during the same time period (mid-April and early June), from 10–20 crows were removed (Ingelfinger 2009b) and the overall productivity was 1.28 chicks fledged/pair (Thompson and Ingelfinger 2009). In 2009, Ingelfinger (2009b) noted that after two years of the predator control program, the effort was an economical, effective, and publically tolerated approach to increasing piping plover productivity.

Between 2008 and 2010, there was a 45% increase in the number of nesting pairs of piping plovers, from 22 pairs in 2008 to 32 pairs in 2010 (Brady 2010). In 2011, 35 pairs of piping plovers nested for a 9.3% increase from the 32 pairs that nested in 2010. TTOR attributed successful nesting seasons to their comprehensive predator management program that included broad use of electric fencing, the rapid deployment of exclosures, and the targeted removal of crows (Brady and Ingelfinger 2008; Denoncour and DeGasperis 2011). In 2012, TTOR continued the crow control program at Crane Beach by entering into a cooperative agreement with USDA APHIS-Wildlife Service, to provide the methodology used in 2008–2010. Due to low crow presence on the beach overall in 2013, USDA APHIS-Wildlife Service did not implement any crow removal (T. Cozine, pers. comm. 2014).

In 1996, USDA APHIS Wildlife Service conducted a herring gull and great black-backed gull colony reduction project at the request of Monomony National Wildlife Refuge (MNWR). The removal of the gulls resulted in an expansion of common and roseate tern nesting on South Monomoy Island (USDA 2010a). In 2010, at Duxbury Beach, the USDA APHIS Wildlife Service selectively removed crows resulting in a fourfold increase in productivity from 2009 (M. Pforr, pers. comm. 2010). Between four and six crows were removed which resulted in only one plover nest lost to a crow and 8 of the 11 first nest attempts went on to hatch (Gareau 2010). In 2011, the early season crow removal program was undertaken again and considered very successful. A group of 10–14 crows that were regularly seen near plover habitat was reduced to 2 crows. Because there was evidence that Eastern coyote or fox were responsible for the loss of piping plover nests, four Eastern coyotes were removed by mid-June. Again in 2013, the Duxbury USDA APHIS Wildlife Service managed

mammalian and avian predators for the protection of piping plovers and least terns. Although nighttime surveys were conducted and some Eastern coyote tracks were observed, only American crow management was required (USDA 2013).

Both Crane Beach and Duxbury Beach documented a secondary benefit to selective predator management. Because first nesting attempts were more successful, there was less re-nesting. Less monitoring effort was required as chicks fledged earlier in the season than in prior years. Because the plover nesting season was shorter, vehicle and other visitor use restrictions were lifted earlier in the beach season. They found the value of these secondary benefits to be significant; staff were able to accomplish additional tasks and beach managers and enforcement rangers benefited from earlier vehicle access, improving public safety and protection of natural resources through greater ranger presence and enforcement (Brady and Ingelfinger 2008).

Parker River National Wildlife Refuge, on Plum Island in Newburyport, Massachusetts, manages nesting piping plovers on approximately 6 miles of Refuge beach. The refuge contracted with USDA-APHIS from 2008 to 2010 to conduct three years of selective predator management. Following these three years of predator management, predation reached an all-time low, with zero nests being depredated and chick survival climbing to 75%. In 2011–2012, when the refuge discontinued predator management, the probability of nest depredation increased and chick survival decreased (figure D-1) (Pau 2014).

Predator management is an integral part of piping plover recovery efforts on adjacent lands to the national seashore at Monomoy National Wildlife Refuge (K. Iaquinto, USFWS, pers. comm. 2015). Avian predators (e.g., large gull species, black-crowned night-heron) and mammalian predators (e.g., Eastern coyote, Virginia opossum, striped skunk, and raccoon) have been documented as responsible for nest loss for plovers, terns (as previously discussed), and American oystercatchers. After implementing predator management on South Monomoy Island, census results from the past several years showed continued minimal nesting by gulls in this area and in some years, no lethal removal of gulls or their eggs was needed (Iaquinto et al. 2012). Eastern coyotes continue to be an issue for Monomoy National Wildlife Refuge. Table D-3 illustrates the coyote sightings and removals on the refuge, which continues to implement predator management when needed to prevent the expansion of herring gull, great black-backed gull, and laughing gull nest colonies on South Monomoy Island and to alleviate nest loss from mammalian predators (USDA 2010a; Iaquinto et al. 2012).

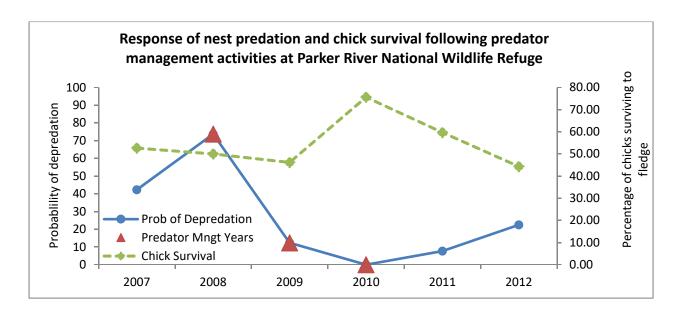


Figure D-1. A correlation between predator management and piping plover productivity at Parker River National Wildlife Refuge, Newburyport, MA. Solid line is the probability of an unexclosed nest being depredated, based on Mayfield calculations (Mayfield 1975); and the dashed line is the percentage of chicks surviving from hatching to fledgling (from Pau 2014).

TABLE D-3. EASTERN COYOTE REMOVALS ON MONOMOY NATIONAL WILDLIFE REFUGE, CHATHAM, MA, 1996–2014

Year	Records of Sightings and Removal
1996	0 coyote removed
1997	0 coyote removed; tracks and scat observed
1998	1 coyote removed (female); other adults, pups, and abandoned dens were observed; piping plover nests lost and evidence of coyote entering tern colony
1999	1 coyote removed (female)
2000	10 coyotes removed (2 adults males; 8 pups (4 males, 4 females)
2001	13 coyotes removed (1 adult (female), 12 pups (unknown sex))
2002	10 coyotes removed (10 pups (unknown sex))
2003	6 coyotes removed (2 adult males, 4 adult females)
2004	20 coyotes removed (17 adults (6 males, 11 females; 3 pups (unknown sex)); tracks observed on Minimoy Island
2005	5 coyotes removed (4 adult males, 1 adult female)
2006	9 coyotes removed (6 adult males, 2 adult females, 1 adult unknown sex)
2007	19 coyotes removed (15 adults (10 males, 5 females); 4 pups (3 males, 1 female))
2008	19 coyotes removed (12 adult males, 7 adult females)
2009	30 coyotes removed (26 adults (16 males, 1 female, 1 adult unknown sex); 4 pups (all male))
2010	19 coyotes removed (12 adults (6 males, 5 females, 1 adult unknown sex); 7 pups (3 males, 4 females))
2011	13 coyotes removed (11 adults – 7 males, 3 females, 1 unknown sex); 2 pups (both male)
2012	14 coyotes removed (5 adult males, 2 adult females), and 7 pups (4 males, 3 females). Tracks were recorded in all areas of the refuge, and adults were frequently seen on North Monomoy Island and South Monomoy
2013	9 coyotes removed 4 adults (3 males, 1 female) and 5 pups (2 males, 3 females).
2014	6 coyotes removed (6 adults)
Total	143 Coyotes Removed

Source: K. Laquinto pers. comm. 2014 and 2015

CHAPTER 5: APPENDIXES, REFERENCES, GLOSSARY, AND PREPARERS

APPENDIX E: PREDATOR SPECIES BACKGROUND

CHAPTER 5: APPENDIXES, REFERENCES, GLOSSARY, AND PREPARERS

PREDATOR SPECIES BACKGROUND

INTRODUCTION

Mammalian and avian predation has been identified as a crucial contributor or primary cause in the decline of plovers, terns, and black skimmers (*Rhynchops niger*) throughout their breeding range (Patterson et al. 1991; Kain 1996; USFWS 1996 and 2009a; Erwin et al. 2001; Boettcher 2002 and 2003; Mabee and Estelle 2000). American crows have been identified as significant piping plover predators in Massachusetts (Brady 2010; Brady and Ingelfinger 2008; Denoncour and DeGasperis 2011; Gareau 2010, 2011; Ingelfinger 2009 a, b; USDA 2006), Maine (USDA 2007, 2008, 2009a, 2011b), and Assateague Island National Seashore in Maryland (NPS 2001c). As discussed in the Piping Plover Five-Year Review (USFWS 2009a), predation was found to be the main threat to piping plovers in Virginia (Boettcher et al. 2007) and avian predators (gulls and crows) were identified as major predators of piping plover eggs from actual and artificial nests at Gateway National Recreation Area in New York (Lauro and Tanacredi 2002).

Both avian and mammalian predators contributed to losses of least terns on Virginia barrier islands (Beck et al. 1990). Along the Virginia barrier islands, increases in the range of red fox and raccoons were observed with concurrent declines of terns and black skimmers (Erwin et al. 2001). Terns have abandoned former nest sites due to direct predation or nest site competition with increased numbers of gulls (Kress 1983; USFWS 1998, 2010). Terrestrial predators reduced hatching success of least terns in Massachusetts (Rimmer and Deblinger 1992) and contributed to colony failure of large mainland least tern colonies in New Jersey (Burger 1984). In Massachusetts, shorebirds are negatively impacted by predators such as Eastern coyotes and Virginia opossum and by invasive species such as feral cats and Norway rats. Predation by gray fox, raccoons, fisher, weasels, mink, striped skunks, bobcat, fish crows, and American crows have also negatively affected shorebirds at their breeding sites (USDA 2011a).

Predation has been determined to be a major cause of nest failure in every breeding study of American oystercatchers (Davis 1999; Davis et al. 2001; McGowan 2004; McGowan et al. 2005; Nol 1989; Novick 1996; Sabine et al. 2005; Schulte and Brown 2003; Wilke and Watts 2004 as cited In Schulte et al. 2010). Predators including raccoon, red fox, Eastern coyote, feral cats, bobcat, American mink, herring gull, great black-backed gull, laughing gull, American crow, fish crow, and ghost crab (*Ocypode quadrata*) were confirmed in Georgia, North Carolina, Virginia, and Massachusetts. Predation was also a major cause of mortality of American oystercatcher hatchlings (Lauro and Burger 1989) as well as in other oystercatcher species (Heg and van der Velde 2001; Hazlitt 2002). Mammal predation was responsible for more than half of nest failures of American oystercatchers in North Carolina (McGowan et al. 2005).

At the national seashore from 2005 through 2014, the leading causes of all piping plover nest loss to predation has been American crow (42% of all nests lost to predation), "unknown" predator (unable to identify species) (27%), and Eastern coyote (23%). Many of the nests lost to "unknown" predators were instances where wind and rain prevented predator identification via tracks in the sand; it is likely that "unknown" predators are the same species as known predators. In 2014, 70% of plover nest loss was due to predation, with 22% due to "unknown" predators, 16% due to Eastern coyotes, and 33% of the loss due to American crows. Predation can also increase the duration of the shorebird nesting season and cause additional energy expenditure, as shorebirds will often re-nest several times if nests are lost. In 2013, national seashore staff recorded one female piping plover that re-nested four times on Coast Guard Beach in Eastham. MacIvor (1990) documented one female piping plover that re-nested five times on Cape Cod.

Predators are a major cause of nest loss to terns at the national seashore, where in most years predator pressure is so intense that very few nests hatch, causing continuous re-nesting attempts. In 2013, two least tern chick fledged from 136 nesting pairs from 11 colonies (0.01 chicks/pair); 2014 was not much better with 7 least tern chicks fledging from 77 nesting pairs from 11 colonies (0.09 chicks/pair).

Predator tracks, predominately Eastern coyote and American crow, were observed daily throughout tern colonies with some tracks leading up to known nests.

Predators that use the habitats of the national seashore seasonally or year-around are diverse and include species of mammals and birds (NPSpecies Database 2014) as summarized below. Predator species discussed in detail in this appendix include those capable of capturing or feeding on shorebird eggs, chicks/fledglings, and adults. Direct observation and tracking indicates that the predominant predators of nesting shorebirds in the national seashore are currently the American crow, Eastern coyote, and red fox. Although no population estimates are available for these species within and near the national seashore, field observations and data collected through tracking (up to shorebird nests) suggest that local predator populations are robust and growing.

EASTERN COYOTE

Field observations at the national seashore suggest that in the early 1990s, Eastern coyote predation on nesting shorebirds was relatively low (K. Jones, pers. comm. 2009). Their impacts to nesting shorebirds rose in the late 1990s through 2003. From 2005–2014, the percentage of total piping plover nest losses due to predation, attributed to coyotes, ranged from 0% in 2006 to 40% in 2012 (table E-2) More recently, coyotes were the leading cause of nest predation in 2012 and 2013 (41 nests and 31 nests respectively; table E-2).

Eastern coyotes have likely caused the abandonment of several exclosed nests and are responsible for several adult shorebird mortalities over the years. Exclosed nests have been lost to coyotes digging under or jumping into exclosures to take eggs and chicks. Coyotes are suspected of depredating tern colonies as they seem to be attracted to the concentrations and abundance of the eggs and chicks. In most years, field observations suggested that colonies were visited daily by coyotes, most often resulting in loss of nests or chicks. Individual coyotes and/or their tracks are regularly seen throughout most (if not all), of the tern colonies at the national seashore each season. In 2013, tracks indicated that Eastern coyotes were responsible for the loss of 29 least tern nests in a 24-hour period at Head of the Meadow between June 11 and June 12.

American oystercatchers were first recorded nesting at the national seashore in 2002; since then, two to five pairs have nested each year in the South District. During these years, most nests/chicks were lost to predation (predominately Eastern coyote) or overwash. From 2006–2008, productivity was better, but still low with an average of 0.53 chicks fledged/nesting pair and from 2009 through 2014, productivity has been zero. In recent years, coyote predation has been the main cause of nest loss. Eastern coyote tracks are observed daily within oystercatcher nesting areas, with some tracks leading directly to nests.

At the Monomoy National Wildlife Refuge, preliminary data suggests that in 2014, one piping plover nest and three broods of piping plovers were lost to coyote (K. laquinto pers. comm. 2015). In 2013, Eastern coyotes accounted for the known loss of four piping plover nests at the refuge while eight piping plover nests were lost to coyotes in 2012 and 10 piping plover nests were lost to coyotes in 2011. In 2006, the stomach content of one Eastern coyote on the refuge contained 69 common tern chicks in one night of feeding; in 2009 two coyote stomachs together contained 75 common tern chicks from the Monomoy National Wildlife Refuge. In 2011, the USDA APHIS Wildlife Service

removed one coyote from a nesting shorebird and gull colony in Plymouth, Massachusetts. A necropsy was performed and 3.4 pounds of tern chicks were in the stomach of the coyote. This would equal 50–100 chicks if using an estimated weight of 0.5 to 1.0 ounce per chick that was predated on a single night by a single coyote and demonstrates how devastating predation on these nesting species can be (USDA 2011a).

Individual coyotes (or small groups), can develop a search pattern that is highly effective in locating ground nesting birds in open habitat and allow them to easily key into exclosed nests. Coyotes may be attracted to the smells of garbage, food storage, and food cooking associated with human recreation. The increased number of fish remains left on the beach by fishermen during the nesting season may also encourage coyote use of these beaches, keying into exclosed nests.

Coyotes are believed to be increasing throughout their population ranges in the United States (Gese et al. 2008). Eastern coyotes are well established statewide, with the exception of Martha's Vineyard and Nantucket. In the 1930s and 1940s coyotes are thought to have reached northern New England and moved southward (Way 2001) until the 1950s, where coyotes moved into the central and western parts of Massachusetts (USDA 2011a). By the 1970s, coyotes expanded into the eastern areas of the state and Cape Cod most likely by swimming the canal and/or crossing directly over the two bridges that connect Cape Cod to the mainland (Way 2001). Coyotes then arrived on the outer Cape by the late 1980s (Trull 2002). The USDA (2011a) suggested that the statewide population could range from nearly 2,000 coyotes to a high of nearly 4,000 coyotes if coyotes occupy 50% of the land area by using density estimates from Knowlton (1972).

Knowlton (1972) claimed 0.5 to 1.0 coyotes/miles² could be applicable to coyote densities across much of their range. A coyote researcher of eastern Massachusetts estimates 200–250 coyotes are likely present on the Cape and number less than 1 coyote/mi² and 5,000 coyotes maximum statewide based on territory sizes (inclusive of transients (J. Way, Eastern Coyote Research, pers. comm. 2012). The Massachusetts Division of Fish and Wildlife most recently estimated that the coyote population (summer) is approximately 10,000 coyotes statewide, based on reported coyote densities in rural and suburban areas and extrapolated over the state (L. Conlee, pers. comm. 2014). Population trends for Massachusetts provided by Monomoy National Wildlife Refuge (2004) indicate an increasing trend in the coyote population. Although no population estimates are available for coyotes at the national seashore, field observations suggest that the population is robust and growing. Over the past several years, coyotes were regularly observed on beaches in the middle of the day and coyote tracks were commonly observed in the sand in both districts.

Most of the mammalian species, including Eastern coyotes, evaluated by the USDA APHIS Wildlife Service for the losses of nest predation, can be killed in Massachusetts during annual hunting and trapping seasons; their daily/seasonal bag and possession is an unlimited number of each species, which would suggest that coyotes are not at risk of overharvesting. The number of coyotes reported by the Massachusetts Division of Fish and Wildlife as harvested and taken by USDA APHIS Wildlife Service from 2006 through 2013 is shown in table E-1. It is voluntary to report the take of coyotes to Massachusetts Division of Fish and Wildlife, so numbers reported represent a minimum number of coyotes harvested. Coyotes can also be taken to alleviate damage and threats of damage; however, this number is currently unknown (USDA 2011a).

Year	Harvest Take ^{1,2}	WS Take ³	Total		
2006	242	6	248		
2007	532	11	541		
2008	513	13	526		
2009	599	32	631		
2010	489	31	520		
2011	449	27	476		
2012	470	24	494		
2013	N/A	14	N/A		
2014	N/A	18	N/A		
Total	3,294	176	3,436		

¹ Harvest take includes coyotes reported is determined by pelt tagging and these numbers include animals taken through trapping, hunting, and salvaged (during the season).

N/A = information that is not currently available.

Source: USDA 2011a; data also provided by L. Conlee pers. comm. 2014 and T. Cozine, USDA APHIS WS, pers. comm. 2014)

Annual harvest in the Southeast District of Monomoy National Wildlife Refuge (Wildlife Management Zones 12, 13, and 14) ranged from 115 to 203 since the 2007/2008 season (compared to 470 to 599 harvested annually statewide). Monomoy National Wildlife Refuge (2013) lethally removes all Eastern coyotes from April through August during the shorebird nesting season; from 1998–2012, 189 Eastern coyotes (adults and pups) were lethally removed from the Monomoy National Wildlife Refuge. The maximum number of Eastern coyotes removed annually from the refuge was 30 individuals during 2009.

AMERICAN CROW

Two species of crow breed in Massachusetts, the American crow and the fish crow (*Corvus ossifragus*). The American crow is common to abundant and uses urban and rural forested areas, fields and pastures, and coastal beaches as habitat. As discussed in USDA (2011a), crows are present year-around in Massachusetts (Robbins and Blom 1996) with an estimated statewide population of 110,000 crows based on the North American Bird Breeding Survey (BBS) data (Rich et al. 2004). The fish crow is an uncommon but increasing species in Massachusetts, where it is near the northernmost part of its range; it is nearly identical to the American crow, but is smaller and has a distinct call. Crows flock to roost sites each evening and the American crow in particular is well-known for forming large communal roosts with many to hundreds of individuals present in the nonbreeding season.

Crows are opportunistic and adaptable feeders and over the past several years, their population appears to have increased along the national seashore beaches. In 2013, on two occasions at Head of the Meadow, shorebird staff observed a crow flying into the least tern colony, taking eggs from known nests. At the national seashore, from 2005–2014, the leading cause of piping plover nest loss to predation has been from American crow (table E-2). Data suggest that the impacts of American

²Reported by season; for example, the 2006 entry covers the hunting and trapping season that began in 2006 and ended in 2007 since the season often carry over from one calendar year to another with seasons general beginning in the fall and ending in the later winter.

³WS take is reported by federal fiscal year.

crows on piping plover nests (and chicks) are increasing. Direct observations of crows at the nest site eating piping plover eggs have been observed by national seashore staff. It is hypothesized that anthropogenic (human-related) factors have increased population levels of crows, causing increased mortality to piping plover and other special status species nests, chicks, and adults. From 2005–2014, American crows accounted for the greatest percentage of total piping plover nests lost to predation, 42% (table E-2).

TABLE E-2. SUMMARY OF PIPING PLOVER (CHARADRIUS MELODUS) NEST LOSS, AND CAUSE OF NEST LOSS, AT CAPE COD NATIONAL SEASHORE FROM 2005-2014.

						Number Nests Lost to					Percentage Depredated Nests Lost to						
Year	# of		# Successful Nests	# Unsuccessful	Overwash/Sanding Over	Abandonme nt1	Non- viable	Unknown	Other	Predation	Crows	Coyote	Gulls	Skunk	Fox	Unknown Predator	
2005	77	118	48	70	33	11	1	0	4	21	24%	29%	10%	0%	0%	38%	
2006	74	96	70	26	8	4	0	3	0	11	82%	0%	0%	0%	0%	18%	
2007	82	113	66	47	24	12	0	2	0	9	44%	22%	0%	0%	0%	33%	
2008	86	109	70	39	8	8	1	1	0	21	43%	5%	5%	19%	0%	29%	
2009	83	108	54	54	16	9	1	2	1	25	68%	4%	4%	0%	0%	24%	
2010	85	115	68	47	3	2	1	3	0	38	74%	5%	0%	0%	0%	21%	
2011	82	110	61	49	8	9	1	2	0	29	83%	10%	0%	0%	0%	7%	
2012	99	212	27	185	55	9	0	13	5	103	34%	40%	0%	0%	5%	21%	
2013	85	173	30	143	28	7	0	2	2	103	23%	30%	0%	0%	5%	40%	
2014	68	121	38	83	16	5	0	4	0	58	33%	16%	0%	0%	10%	22%	
TOTAL	821	1275	532	743	199	76	5	32	12	418	42%	23%	1%	1%	4%	27%	

¹Includes nests abandoned due to adult mortality

Field observations at the national seashore suggest that the majority of plover nests lost to American crows are due to a few individuals keying into the nesting areas. Their tracks blanket the sand and it is common for active nests prior to egg-laying to have crow tracks right up to them, suggesting that crows ate the egg(s) before the nests were found by shorebird staff. On May 10, on the southern tip of Coast Guard in Eastham 30–40 crows were observed foraging on the upper beach, some inside the symbolic fencing (figure E-1).

Crows also key into piping plover predator exclosures, perching on top or walking around the base of the exclosures, causing nest abandonment and possible adult mortality (figure E-2). They have also been observed depredating the newly hatched chicks as they leave the safety of the exclosure (figure E-3).

In addition to the national seashore, crows have been identified as significant piping plover predators at many other sites (e.g., L. Johnson per. comm. 2015; Brady and Ingelfinger 2008; USDA 2008; Lauro and Tanacredi 2002; NPS 2001c; Kruse et al. 2001; Maxson and Haws 2000). Even from a distance of 460 feet (140 meters) away, incubating piping plovers can be disturbed by American crows (Maxson 2000). Crows also contribute to loss of chicks and nests of American oystercatchers and least terns at the national seashore (NPS 2012; NPS 2013).



FIGURE E-1. CROWS FORAGING IN SHOREBIRD NESTING AREA INSIDE SYMBOLIC FENCING AT COAST GUARD BEACH IN EASTHAM ON MAY 10, 2014.

The Monomoy National Wildlife Refuge (2013) documented one piping plover nest lost to American crows in 2012. In 2013, a pair of American crows nested in shrubs and hatched chicks outside the main tern nesting site of Monomoy National Wildlife Refuge and three additional adult crows were observed flying, perching, and walking on islands. Through July, 22 piping plover nests (12 confirmed and 10 possible) were lost to these individual crows. Also in 2013, four adults and four chicks of American crow were removed from South Monomoy Island under a depredation order; the shrubs used for nesting were planned for removal in 2014.

American crows are widely distributed, exceedingly abundant across North America (Johnson 1994; Verbeek and Caffrey 2002) and have increased in the 20th century (BirdLife International 2009, Sauer et al. 2008). Crow roosts may number as many as a half-million birds in the United States (Verbeek and Caffrey 2002). The breeding biology of crows was studied on Cape Cod (1983–1987) and it was determined that family groups consisted of 2–10 crows that defended their territory year-round (Chamberlain-Auger et al. 1990). Within home ranges of breeding crows, egg predation was found to be higher on bird nests, than on nests placed outside of the home ranges at random locations (Sullivan and Dinsmore 1990). As discussed in USDA (2011a), crows are present year-round in Massachusetts (Robbins and Blom 1996) with an estimated statewide population of 110,000 crows based on the North American Bird Breeding Survey (BBS) data (Rich et al. 2004). Crow populations in Massachusetts are believed to be increasing as data (1996–2007) from the BBS indicate an annual rate increase of 1.2% (Sauer et al. 2008) and data collected during the NAS Christmas Bird Count has also shown a general increasing trend since 1966 (NAS 2010).



FIGURE E-2. AN AMERICAN CROW PERCHED ON A PIPING PLOVER NEST EXCLOSURE



FIGURE E-3. SAME AMERICAN CROW AS IN FIGURE E-1, NOW WITH A PIPING PLOVER CHICK IN ITS BILL (THAT IT TOOK AS THE NEWLY HATCHED CHICK LEFT THE SAFETY OF THE NEST EXCLOSURE)

Although crows are considered a migratory bird and protected by the MBTA, the MBTA does allow for the lethal take of crows (and some other migratory bird species) listed in 50 CFR 10.13 under depredation permits or depredation orders. Crows are also allowed to be lethally taken during migratory bird hunting seasons as established under guidelines developed by the US Fish and Wildlife Service and implemented by the Massachusetts Division of Fish and Wildlife. The US Department of Agriculture has the authority to conduct migratory bird damage management from permits issued by the US Fish and Wildlife Service under 50 CFR 21.41. For crows, "take" can also occur under the depredation order for blackbirds, cowbirds, grackles, crows, and magpies (50 CFR 21.43) established by the US Fish and Wildlife Service. However, the number of crows lethally removed to alleviate damage or threats of damage annually in Massachusetts is currently unknown. An unlimited number of crows can be taken during the hunting season in Massachusetts.

In fiscal year (FY) 2006–2010, USDA APHIS Wildlife Service controlled 64,394 crows in Massachusetts to manage damage or reduce threats; however, only 705 crows were taken lethally and the remainder were addressed with nonlethal techniques (e.g., deterrents/repellents). In FY 2009, 235 crows were lethally taken and in FY 2010, 302 crows were taken while 34,384 crows and 19,762 crows were controlled using nonlethal methods, respectively (USDA 2011a). In FY 2011, 21 crows were lethally removed for threatened and endangered species management. In total, for FY 2011, 374 crows were lethally taken during all USDA APHIS Wildlife Service projects in the state (T. Cozine, pers. comm. 2012). In FY 2012 and FY 2013, 38 and 100 crows (respectively) were lethally removed in Massachusetts for threatened and endangered species management (T. Cozine, pers. comm 2014). The USDA APHIS Wildlife Service has analyzed the annual lethal take of up to 200 American crows and up to 50 fish crows to alleviate nest predation and annual lethal take of up to 500 American crows to alleviate threats to aviation and human health and safety at and around airports throughout the Commonwealth of Massachusetts (T. Cozine, per. comm. 2014).

As discussed by the US Department of Agriculture (2011a), based on the estimated Massachusetts population size of 110,000 crows, the lethal take of 200 American crows to alleviate nest predation represents only 0.2%. The take of crows under the depredation order by other entities is believed to be a small contributor to the cumulative take of crows annually (USDA 2011a). The number of American crows observed during Massachusetts BBS and CBC surveys are showing increasing trends (NAS 2010; Sauer et al. 2008), and have likely remained at least stable despite the take of crows by the USDA APHIS Wildlife Service and other entities under the depredation order or permits (USDA 2011a).

RED FOX

Red fox have been identified as a predator of piping plovers and terns. The red fox population in Massachusetts is likely a nonnative species of European origin. These nonnative red fox are generalist predators that are capable of obtaining high densities in the human-altered landscape. Red fox have been shown to be significant nest predators for a wide variety of ground-nesting bird species including piping plovers, least terns, and American oystercatchers (Johnson and Sargeant 1977; Minsky 1980; Howe 1982; Lauro and Burger 1989; Sovada et al. 1995; Tapper et al. 1996; Neuman et al. 2004). Modeling by Seymour et al. (2004) using red fox movement data from northern England indicated that risk of fox predation on ground nesting bird species in long, linear habitats increased with narrowing habitat width, and was sensitive to changes in habitat width of even a few meters.

Red fox are considered stable throughout their range in the United States (Macdonald and Reynolds 2008) and occur statewide in Massachusetts except for Martha's Vineyard and Nantucket (USDS 2011a). There are no current population estimates for red fox in Massachusetts, but populations of red fox are considered stable in the state (L. Conlee, pers. comm. 2014). Red fox are classified as a

furbearer species for which established regulated hunting and trapping seasons and management program exists (MDFG 2014).

An unlimited number of red fox can be taken in Massachusetts during the annual hunting and trapping seasons which suggests the species is not at risk of overharvesting. The number of red fox reported by the Massachusetts Division of Fish and Wildlife as harvested and as take by the USDA APHIS Wildlife Service from 2006 through 2013 is shown in table E-2. It's elusive nature makes it difficult to determine population estimates. Any estimates extrapolated for populations in other areas should be used with caution (Voigt and Macdonald 1984), as other factors (e.g., competition from other canids [coyotes]) may influence distribution (Voigt and Earle 1983). In the 1980s, the statewide maximum supportable (preharvest) estimate for red fox in Maine was 4.05 fox/mi² of fox habitat for a statewide (preharvest) red fox population estimated at 74,162 fox (Caron 1986). The US Department of Agriculture (2011a) estimated that based on an assumption that red fox occupy 50% of the land area, and the density of red fox is 2.6 fox/mile² (equivalent to 1 fox/km²) the statewide population could be estimated at 10,200 red fox.

TABLE E-2. KNOWN TAKE OF RED FOX IN MASSACHUSETTS, 2006-2014

Year	Harvest Take ^{1,2}	WS Take ³	Total
2006	46	10	56
2007	48	6	54
2008	31	14	45
2009	53	14	67
2010	55	20	75
2011	42	13	55
2012	48	14	62
2013	N/A	13	N/A
2014	N/A	3	N/A
Total	323	107	414

¹Harvest take includes red fox reported as determined by pelt tagging and these numbers include animals taken through trapping, hunting, and salvaged (during the season)

N/A = information that is not currently available

Source: USDA 2011a; data provided by L. Conlee pers. comm. 2014 and T. Cozine, USDA APHIS WS, pers. comm. 2014

Red fox are not currently significant predators of shorebirds within the national seashore however shorebird nests lost to red fox has increased since 2012. From 2006–2013, the Massachusetts annual harvest of red fox ranged between 31 to 55 (includes salvage = road kill) or 323 total for the eight year period; USDA-APHIS harvested an additional 107 red fox in Massachusetts from 2006–2014.

²Reported by season; for example, the 2006 entry covers the hunting and trapping season that began in 2006 and ended in 2007 since the season often carry over from one calendar year to another with seasons general beginning in the fall and ending in the later winter

³WS take is reported by federal fiscal year

RACCOON

Raccoon have been identified as a predator of piping plovers and terns. Raccoons can be found throughout Massachusetts and adapted to rural, suburban, and urban areas but often in greater densities in urban than rural environments (USDA 2011a). The statewide population of raccoons is currently unknown, but the population is considered stable (L. Conlee, pers. comm. 2014). An unlimited number of raccoons can be taken in Massachusetts during the annual hunting and trapping seasons (except for a daily limit of three raccoons), which suggests the species is not at risk of overharvesting. The number of raccoon reported by the Massachusetts Division of Fish and Wildlife as harvested and as take by the USDA APHIS Wildlife Service from 2006 through 2013 is shown in table E-3. In the 1980s, Maine estimated a statewide raccoon population of 120,700 raccoons which was 74% of the maximum supportable population of 162,400 raccoons based on habitat quality and quantity (Connolly 1986). In more rural agricultural land, estimates of 1 raccoon/7.8 hectares (19.3 acres) have been found (Slate 1980) compared to 100 raccoons/mile² (equivalent to 1 raccoon/6.4 acres) where food sources are plentiful especially in coastal and wetland habitats (Kern 2002). Estimates of 9 to 45 raccoons/mile² in other states are common with fall population estimates of 98 to 101 raccoons/mile² in some counties (Illinois Department of Natural Resources 2006). As discussed in USDA (2011a), Riley et al. (1998) summarized rural raccoon densities based on published literature which ranged from approximately two raccoons to 650 raccoons/mile² in rural habitats with an average of 10 to 80 raccoons/mile2. The US Department of Agriculture (2011a) estimated the statewide population of raccoons (as provided by Riley et al. [1998]), assuming that raccoons inhabit 50% of the land, to obtain a statewide population estimate from 7,900 raccoons to over 2.5 million raccoons.

TABLE E-3. KNOWN TAKE OF RACCOON IN MASSACHUSETTS, 2006-2014

Year	Harvest Take ^{1,2}	WS Take³	Total
2006	234	7	241
2007	344	0	344
2008	239	5	244
2009	186	0	186
2010	237	1	238
2011	287	2	289
2012	77	3	80
2013	N/A	7	N/A
2014	N/A	3	N/A
Total	1,604	28	1,622

¹Harvest take includes raccoon reported as estimated through voluntary trapper surveys (there is no estimate for those harvest by hunting)

Source: USDA 2011a and data provided by L. Conlee pers. comm. 2014 and T. Cozine, USDA APHIS WS, pers. comm. 2014

Within Monomoy National Wildlife Refuge, raccoons were observed via tracks in 2010–2012. Since 2000, at MNWR, one raccoon has been lethally removed (MNWR 2013). From 2006–

²Reported by season; for example, the 2006 entry covers the hunting and trapping season that began in 2006 and ended in 2007 since the season often carry over from one calendar year to another with seasons general beginning in the fall and ending in the later winter

³WS take is reported by federal fiscal year Na = information that is not currently available

2013, the Massachusetts annual harvest of raccoons ranged between 77 to 344 (totals include salvage = road kill) or 1,604 total for the eight-year period; USDA-APHIS harvested an additional 28 raccoons in Massachusetts from 2006–2013 (MDFG 2014 and MNWR 2013).

STRIPED SKUNK

Striped skunks have been identified as a predator of piping plovers and terns. Striped skunks can be found in a variety of habitats across Massachusetts except for the Elizabeth Islands and Nantucket (USDA 2011a). Population estimates for striped skunks in Massachusetts are currently not available, but the population is thought to be stable (L. Conlee, pers. comm. 2014). An unlimited number of striped skunks can be taken in Massachusetts during the annual hunting and trapping seasons, which suggests the species is not at risk of overharvesting. The number of striped skunks reported by the Massachusetts Division of Fish and Wildlife as harvested and as take by the USDA APHIS Wildlife Service from 2006 through 2013 is shown in table E-4. Take reported by either organization is low (<25/year). Density estimates for striped skunk populations have ranged from 0.7 to 18.5 skunks/km², but most were 1.8 to 4.8 skunks /km² (Allen and Shapton 1942; Bailey 1971; Bennitt and Nagel 1937; Burt 1946; Jones 1939; Stout and Sonenshine 1974; Verts 1967 as cited in Reid and Helgen 2008). A population estimate by the US Department of Agriculture (2011a) determined if skunks occupy 50% of the land area of Massachusetts at 1 skunk/77 acres, the statewide population could be estimated at nearly 32,500 skunks based on the land area estimated at 7,838 square miles.

TABLE E-4. KNOWN TAKE OF STRIPED SKUNK IN MASSACHUSETTS, 2006-2014

Year	Harvest Take ^{1,2}	WS Take³	Total
2006	8	0	8
2007	25	7	32
2008	23	1	24
2009	16	4	20
2010	12	10	22
2011	15	3	18
2012	0	7	Na
2013	N/A	10	N/A
2014	N/A	9	N/A
Total	99	51	141

¹Harvest take includes striped skunks reported as estimated through voluntary trapper surveys (there is no estimate for those harvest by hunting)

N/A = information that is not currently available

Source: USDA 2011a and data provided by L. Conlee pers. comm. 2014 and T. Cozine, USDA APHIS WS, pers. comm. 2014

Within Monomoy National Wildlife Refuge striped skunks were observed from 2000–2011. Two striped skunks were lethally removed since 2000 at MNWR (MNWR 2013). From 2006–2013, the Massachusetts annual harvest of striped skunks ranged between 0–25 (totals include salvage = road

²Reported by season; for example, the 2006 entry covers the hunting and trapping season that began in 2006 and ended in 2007 since the season often carry over from one calendar year to another with seasons general beginning in the fall and ending in the later winter

³WS take is reported by federal fiscal year

kill) or 99 total for the eight-year period; USDA-APHIS harvested an additional 51 striped skunks in Massachusetts from 2006–2014 (MDFG 2014 and MNWR 2013).

VIRGINIA OPOSSUM

Virginia opossum have been identified as a predator of piping plovers and terns. Opossum are common throughout Massachusetts, except in Dukes and Nantucket Counties (USDA 2011a). Population estimates for opossum in Massachusetts are not available, but the population is thought to be stable (Conlee, pers. comm. 2014). An unlimited number of opossums can be taken in Massachusetts during the annual hunting and trapping seasons, which suggests the species is not at risk of overharvesting. The number of opossum reported by the Massachusetts Division of Fish and Wildlife as harvested and as take by the USDA APHIS Wildlife Service from 2006 through 2013 is shown in table E-5. Opossums are widespread and increasing (Cuarón et al. 2008). The US Department of Agriculture (2011a) population estimate was derived based on information for opossum using the range found by Seidensticker et al. (1987) that estimated 1.3 opossum/mile² to 20.2 opossum/mile². Assuming that only 50% of the land area of Massachusetts is inhabited by opossum, the statewide population would range from 5,100 opossum to 79,200 opossum. Most likely opossum inhabit more than 50% of the land as they are adapted to urban environments as well (USDA 2011a).

TABLE E-5. KNOWN TAKE OF OPOSSUM IN MASSACHUSETTS, 2006–2014

Year	Harvest Take ^{1,2}	WS Take ³	Total
2006	25	0	25
2007	79	0	79
2008	38	0	38
2009	30	4	34
2010	74	0	74
2011	43	1	44
2012	N/A	1	N/A
2013	N/A	1	N/A
2014	N/A	0	N/A
Total	289	7	294

¹Harvest take includes opossum reported as estimated through voluntary trapper surveys (there is no estimate for those harvest by hunting)

Source: USDA 2011a and data provided by L. Conlee pers. comm. 2014 and T. Cozine, USDA APHIS WS, pers. comm. 2014

Within MNWR Virginia opossum were observed from 2007–2012 with documented predation of shorebirds by the opossum occurring in 2008 and 2009. Since 2000, 10 Virginia opossums have been lethally removed (MNWR 2013). From 2006–2013, the Massachusetts annual harvest of Virginia opossums ranged between 25 to 79 (totals include salvage = road kill) or 289 total for the

²Reported by season; for example, the 2006 entry covers the hunting and trapping season that began in 2006 and ended in 2007 since the season often carry over from one calendar year to another with seasons general beginning in the fall and ending in the later winter

³WS take is reported by federal fiscal year

N/A = information that is not currently available

eight-year period; USDA-APHIS harvested an additional seven Virginia opossums in Massachusetts from 2006–2014 (MDFG 2014 and MNWR 2013).

GULLS

Gulls (*Larus* spp.) are opportunistic feeders, exploiting virtually any food source available. At sea, they forage on small fish and along the coast they forage on mollusks, crustaceans, invertebrates, insects, shorebird eggs and chicks, other smaller birds, and human food scraps. Open landfills and outflow from sewage treatment plants were once primary food sources for gulls, but most of these facilities are now capped and closed. The disposed byproducts of the commercial fishing industry (both from boats and processing plants) and freshly plowed farm fields exposing invertebrates provide additional forage for gulls. Gulls can feed on special status shorebird species with the potential to cause negative population impacts to those species (USDA 2010a).

Gulls have been identified as a predator of piping plovers and terns. The USDA APHIS Wildlife Service program in Massachusetts receives requests for assistance to resolve or prevent damage occurring to agricultural resources, natural resources, and property, including threats to human safety, for gulls, including herring gulls (*Larus argentatus*), ring-billed gulls (*Larus delawarensis*), great black-backed gulls (*Larus marinus*), and laughing gulls (*Larus atricilla*).

Although gulls are considered a migratory bird and protected by the MBTA, the MBTA does allow for the lethal take of gulls (and some other migratory bird species) listed in 50 CFR 10.13 under depredation permits or depredation orders. The US Department of Agriculture has the authority to conduct migratory bird damage management from permits issued by the USFWS under 50 CFR 21.41. A separate environmental assessment was developed by the USDA APHIS Wildlife Service for gull management activities and should be referred to for extensive information on population modeling and estimates for several gull species (USDA 2010a).

Herring gull and great black-backed gull populations in Massachusetts are declining (MNWR 2013). The herring gull, which is generally considered abundant in the state, now number less than 10,000 breeding pairs and is apparently one of the fastest declining species of breeding birds in the state (Melvin 2010). The decline of nesting herring gull and great black-backed gull in the MNWR is attributed, in part to Eastern coyote predation. Many MNWR gull colonies occur on islands historically occupied by several tern species. The gulls have forced terns to use less desirable nesting sites on the mainland, seriously affecting breeding success for the tern species. Herring gulls are daytime predators of common terns; great black-backed gulls are both a day and nighttime predator of common terns, and both species use habitat preferred by common terns (MNWR 2013).

In 1996, USDA APHIS Wildlife Service conducted a herring gull and great black-backed gull colony reduction project at the request of Monomoy National Wildlife Refuge and removal of the gulls resulted in an expansion of common and roseate tern nesting on South Monomoy Island (USDA 2010a). Since 1998, MNWR selectively removed by shooting, 21 herring gulls and 110 great black-backed gulls at a rate of 0–7 and 0–37 individuals per year, respectively. In 1980 (and again in May 1996), avicide was used to lethally remove herring and great black-backed gulls from a common tern nesting area. Current MNWR flexible gull management includes destruction of nests in/near tern/plover nesting colonies and shooting predatory individual gulls of either species. The laughing gull population in Massachusetts is increasing (MNWR 2013) and they have rapidly increased in nesting population at MNWR in the early 2000s resulting in direct competition with common and roseate terns. Laughing gulls nest in dense vegetation and prey on common tern chicks and eggs most years at Monomoy National Wildlife Refuge; they also harass and steal fish from adult terns reducing the amount of food fed to chicks (successful from 32% to 57% of observed fish-stealing attempts). In 2004, a prescribed burn was conducted in Monomoy National Wildlife

Refuge to reduce dense shrub vegetation cover and increase available common tern nesting habitat; between 2005–2009, 300–1,600 laughing gull nests and eggs (not chicks) were destroyed annually to maintain a lower population (from 1,000–1,100 nesting pairs) in MNWR (2013). The Monomoy National Wildlife Refuge continues to implement predator management when needed to prevent the expansion of herring gull, great black-backed gull, and laughing gull nest colonies on South Monomoy Island.

The ring-billed gull population is generally increasing (NatureServe 2014) and it is considered a nonbreeder in Massachusetts. They commonly occur within the national seashore and likely are predators of shorebird eggs and chicks as are the other species of gulls.

OTHER PREDATORS

Other predators may emerge in the national seashore dynamic ecosystem that cannot be predicted, but would be treated through integrated predator management adaptively. Bird species that have been noted as predators on adjacent Monomoy National Wildlife Refuge are included in this group as summarized below.

Northern Harrier, Common Grackle, Falcons, and Owls

The northern harrier (*Circus cyaneus*) is a Massachusetts state threatened species. In 2004–2005, a two year field study on the breeding ecology of Northern harriers was conducted at the national seashore. The key findings of that study (Bowen 2006) documented 10 nesting pairs of harriers in 2004, likely the largest breeding population found on the mainland of Massachusetts and of conservation significance. In 2005, five breeding pairs were documented. Some of the primary nesting areas for the harrier at the national seashore includes the upper salt marsh/backdune habitats at Hatches Harbor and the marshes of Bound Brook Island. At the national seashore, one unexclosed piping plover nest was predated by Northern harrier in 2005 and they have been observed on several occasions perched on piping plover predator exclosures. Northern harriers also nest within Monomoy National Wildlife Refuge and are suspected of killing adult piping plovers in and near predator exclosures (in 2001–03 - most of the 15 known plover mortalities at exclosed nests; 2002 – 1 adult plover; 2004 – 1 adult female plover; 2004 – 2 adult plovers). From 1998–2012 northern harriers predated 67 common tern chicks and 45 common tern adults within Monomoy National Wildlife Refuge (2013). However, the MNWR staff does not manage northern harriers, rather presence and depredation data are recorded when observed.

Common grackles are ubiquitous and the population is considered stable in Massachusetts. They are a common species in the national seashore and at Monomoy National Wildlife Refuge, nesting primarily in freshwater wetlands. Common grackles are omnivorous ground-foragers of seeds, insects, aquatic animals, small mammals, shorebird eggs and chicks, and carrion including fish, wildlife, and marine mammal carcasses. Individuals of the species can learn to target piping plover nests that are surrounded by predator exclosures and they were documented taking piping plover eggs and chicks in Monomoy National Wildlife Refuge in 2012 (three lost piping plover nests) and 2013 (six piping plover nests were predated by common grackles, up to July 26) (MNWR 2013).

In general, for falcon species, both the merlin and American kestrel populations are strongly declining in Massachusetts, while the peregrine falcon population is increasing; all three species occur within the national seashore and in Monomoy National Wildlife Refuge. The refuge (2013) does not manage falcon species; however, presence and shorebird depredation data are recorded when observed. In 2004, MNWR staff observed a peregrine falcon killing one adult piping plover.

The great horned owl population is likely increasing in Massachusetts as a widespread but uncommon raptor. They have been observed in both the national seashore and Monomoy National Wildlife Refuge and have been documented nesting intermittently since 2000 (MNWR 2013). Since 1999, great horned owls have been documented in the MNWR common tern colony during 17 nights causing nocturnal nest/colony abandonment and killing 15–20 adult terns and several chicks. In 2000, they caused nocturnal nest/colony abandonment every night from May 11–June 14 and in 2001, caused nocturnal nest/colony abandonment in May/June, resulting in many dead tern chicks (MNWR 2013). Use of triangular signs prevented great horned owl perching on Monomoy National Wildlife Refuge; however, they also hunt from the ground. MNWR personnel are prepared to lethally manage great horned owls preying in the common tern colony at night but to date, no individuals have been lethally removed.

CHAPTER 5: APPENDIXES, REFERENCES, GLOSSARY, AND PREPARERS

APPENDIX F: MAPS OF HATCHES HARBOR SHOWING PET RESTRICTION AND SIGNAGE AND BUOY LOCATIONS FOR STAGING/MIGRATING SHOREBIRDS FOR ALTERNATIVES A, B, AND C, AND EXAMPLES OF UPPER AND LOWER BEACH CLOSURES

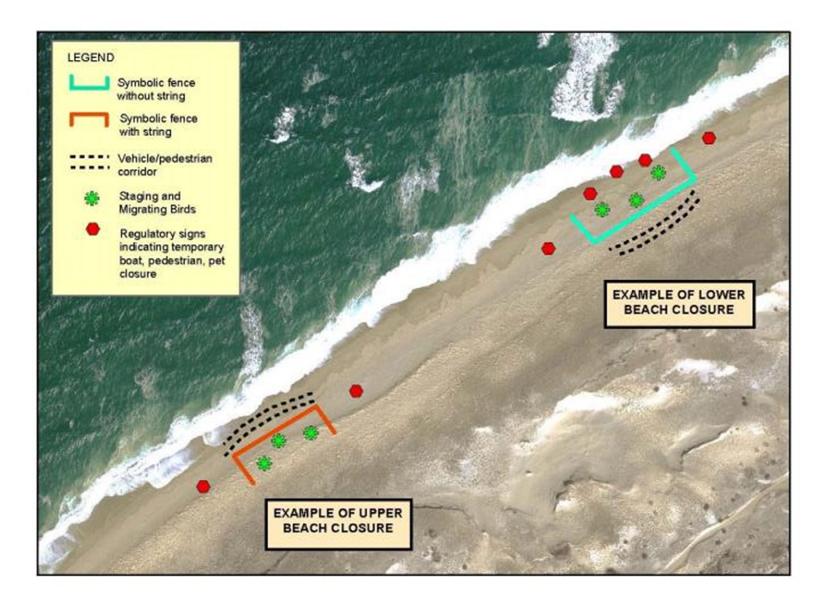
CHAPTER 5: APPENDIXES, REFERENCES, GLOSSARY, AND PREPARERS



Hatches Harbor for Alternatives A and C



Hatches Harbor for Alternative B



Examples of Upper and Lower Beach Closures

APPENDIX G: SUMMARY OF ALTERNATIVES

CHAPTER 5: APPENDIXES, REFERENCES, GLOSSARY, AND PREPARERS

215

SUMMARY OF ALTERNATIVES

TABLE G-1. COMPARISON OF ALTERNATIVES MATRIX

Alternative Elements	Alternative A (no action)	Alternative B (NPS preferred alternative)	Alternative C	Alternative D
Symbolic	Piping Plovers			
Fencing and Buffers	around concentrations of staging/n	would be symbolically fenced by April 1 nigratory shorebirds and all areas whe sts are present with the exceptions not	re plovers are observed exhibiting	g courtship and territorial behavior
	disturbance. Five- or 6-foot (1.5–2)	y and protect shorebird nesting and/or .0-meter) wooden posts would be used to delineate habitat. Plastic and wood st.	l and placed approximately 40–50)-feet (12–15-meters) apart,
Symbolic Fencing of Life- Guarded Beaches	Symbolic fencing would not initially be installed on four life-guarded sections of beaches: Coast Guard Beach in Eastham, Marconi Beach, Nauset Light, and Herring Cove, equaling a total length of no more than 0.75 mile. These beaches would be closely monitored. Symbolic fence may be installed if/when a concentration of piping plover tracks and/or territorial or courtship behavior is observed; or these sections of beach would be considered for flexible management. The amount of fencing and timing varies from year to year, but approximately 27 miles (44 km) of beach that is suitable shorebird habitat in the national seashore is being symbolically fenced each year.	Symbolic fencing would not be installed on portions or all of the national seashore's six lifeguarded beaches: Coast Guard Beach in Eastham, Nauset Light, Marconi Beach, Head of the Meadow, Race Point, and Herring Cove. The beaches and nominal approximate lengths that would not be symbolically fenced are as follows: Coast Guard (Eastham): 1,634 feet (498 meters) of life-guarded beach. Nauset Light: 1,319 feet (402 meters) of life-guarded beach. Marconi Beach: 1,319 feet (402 meters) of life-guarded beach. Head of the Meadow: 285 feet (87 meters) of the life-guarded lower beach (roughly the lower 2/3). If in the future the area of use by nesting shorebirds shifts laterally,	Same as alternative A.	Same as alternative B.

TABLE G-1. COMPARISON OF ALTERNATIVES MATRIX

Alternative Elements	Alternative A (no action)	Alternative B (NPS preferred alternative)	Alternative C	Alternative D
		north or south, away from the life- guarded beach area, Head of the Meadow life-guarded beach would be considered for additional lengths of not symbolically fenced life-guarded beach.		
		Herring Cove: 1,204 feet (367 meters) of life-guarded beach. Race Point: 1,204 feet (367 meters) of the life-guarded lower beach (roughly the lower third of the beach) would not be symbolically fenced to provide shorebird protection. If in the future the Race Point life-guarded beach seasonally narrows, similar to the configuration of Marconi or Nauset Light Beaches, this entire life-guarded beach would also be considered to remain unfenced to provide continued public access. The total length of all life-guarded beaches that would not initially be symbolically fenced would be 6,965 feet (1.3 miles or 2.1 kilometers).		
Symbolic	ORV Corridor	,		
Fencing in ORV Corridors	An oversand route is closed at any time that tides, nesting birds, or surface configuration prevent vehicle travel within the designated corridor (Neg Regs). Therefore, placement of symbolic fencing to protect nesting shorebirds may temporarily close sections of the ORV corridor during the nesting			

TABLE G-1. COMPARISON OF ALTERNATIVES MATRIX

Alternative Elements	Alternative A (no action)	Alternative B (NPS preferred alternative)	Alternative C	Alternative D
	season.			
	Management of ORV access along the corridor (including Pole Line Road) will continue to be based on the 1998 Neg Regs, and the USCG/ALF Race Point Lighthouse Essential Vehicle Management Plan.			
	Vehicles would be allowed access in the designated ORV corridor during the egg laying and incubating phase of the nesting season provided that the beach is wide enough to adequately provide a protective buffer between the incubating shorebird and the passing vehicles.	Same as alternative A.	Same as alternative A.	All beaches (upper and lower beaches to the water) with historic shorebird use and suitable habitat would be closed to ORV access from March 15–October 15.
Symbolic	Piping Plovers			
Fencing in ORV Corridors	Areas open to ORVs would continue to be managed in accordance with the procedures in the "Motor Vehicle Management" section of the 1994 USFWS Piping Plover Guidelines that outlines dates and criteria for the protection of nesting plovers in areas open to ORVs including the installation of symbolic fencing, vehicle restrictions, and monitoring efforts needed for different vehicle access scenarios. Areas of the ORV corridor not opened to ORVs would be managed in accordance with the procedures in the "Management of Non-	Same as alternative A.	Same as alternative A.	All beaches (upper and lower beaches to the water) with historic shorebird use and suitable habitat would be closed to ORV access from March 15–October 15.

TABLE G-1. COMPARISON OF ALTERNATIVES MATRIX

Alternative Elements	Alternative A (no action)	Alternative B (NPS preferred alternative)	Alternative C	Alternative D
	Motorized Recreational Uses" section of the 1994 USFWS Piping Plover Guidelines until they re-open to vehicles.			
	symbolically fenced. On beaches the	n beaches outside the ORV corridor that are not symbolically fenced, symbolically fenced, symbolically behavior and	olic fencing and signs would be ins	talled around all areas where
	To provide vehicle access past nests on narrow beaches, "drive through only" corridors may be established if the incubating birds remain on the nest when the vehicle passes by and the vehicle corridor is in compliance with the 1998 Neg Regs. Vehicles would be prohibited from stopping in these designated areas and must drive no faster than 5 mph through these areas. If the beach with nesting shorebirds is too narrow to drive on, it would be closed to vehicular traffic.	To provide vehicle access past these nests, "drive through only" corridors may be established if: (1) the nest or territorial /courting behavior (including nests prior to egg laying) is at least 82 feet (25 meters) from the drive-through corridor, (2) the birds are tolerant of this reduced buffer, (3) the beach topography allows adequate visibility for vehicles to see birds that are in or approaching/ crossing the driving lane, and (4) vehicles drive 5 mph or less through this area. Vehicles would be prohibited from stopping in these designated areas. If the section of beach with the nesting shorebird is too narrow to drive on, it would be closed to vehicular traffic.	Same as alternative A.	All beaches (upper and lower beaches to the water) with historic shorebird use and suitable habitat would be closed to ORV access from March 15—October 15.
Symbolic	ORV Corridor			
Fencing in ORV Corridors	An oversand route is closed at any time that tides, nesting birds, or surface configuration prevent vehicle travel within the designated corridor (Neg Regs). Therefore, placement of symbolic fencing to protect nesting shorebirds may temporarily close sections of the ORV corridor during the nesting season.			
		the corridor (including Pole Line Road Essential Vehicle Management Plan.	d) will continue to be based on the	1998 Neg Regs, and the
	Vehicles would be allowed access in the designated ORV	Same as alternative A.	Same as alternative A.	All beaches (upper and lower beaches to the water) with

TABLE G-1. COMPARISON OF ALTERNATIVES MATRIX

Alternative Elements	Alternative A (no action)	Alternative B (NPS preferred alternative)	Alternative C	Alternative D
	corridor during the egg laying and incubating phase of the nesting season provided that the beach is wide enough to adequately provide a protective buffer between the incubating shorebird and the passing vehicles.			historic shorebird use and suitable habitat would be closed to ORV access from March 15– October 15.
	Piping Plovers			
	Areas open to ORVs would continue to be managed in accordance with the procedures in the "Motor Vehicle Management" section of the 1994 USFWS Piping Plover Guidelines, which outlines dates and criteria for the protection of nesting plovers in areas open to ORVs including the installation of symbolic fencing, vehicle restrictions, and monitoring efforts needed for different vehicle access scenarios. Areas of the ORV Corridor not opened to ORVs would be managed in accordance with the procedures in the "Management of Non-Motorized Recreational Uses" section of the 1994 USFWS Piping Plover Guidelines until they re-open to vehicles.	Same as alternative A.	Same as alternative A.	All beaches (upper and lower beaches to the water) with historic shorebird use and suitable habitat would be closed to ORV access from March 15–October 15.
Symbolic Fencing in ORV Corridors	Some portions of suitable habitat o symbolically fenced. On beaches the	n beaches outside the ORV corridor the corridor the corridor the corridor the corridor that are not symbolically fenced, symbol territorial and courtship behavior and the corridorial an	lic fencing and signs would be ins	talled around all areas where
	To provide vehicle access past nests on narrow beaches, "drive through only" corridors may be	To provide vehicle access past these nests, "drive through only" corridors may be established if: (1)	Same as alternative A.	All beaches (upper and lower beaches to the water) with historic shorebird use and

TABLE G-1. COMPARISON OF ALTERNATIVES MATRIX

Alternative Elements	Alternative A (no action)	Alternative B (NPS preferred alternative)	Alternative C	Alternative D
	established if the incubating birds remain on the nest when the vehicle passes by and the vehicle corridor is in compliance with the 1998 Neg Regs. Vehicles would be prohibited from stopping in these designated areas and must drive no faster than 5 mph through these areas. If the beach with nesting shorebirds is too narrow to drive on, it would be closed to vehicular traffic.	the nest or territorial/courting behavior (including nests prior to egg laying) is at least 82 feet (25 meters) from the drive-through corridor, (2) the birds are tolerant of this reduced buffer, (3) the beach topography allows adequate visibility for vehicles to see birds that are in or approaching/crossing the driving lane, and (4) vehicles drive 5 mph or less through this area. Vehicles would be prohibited from stopping in these designated areas. If the section of beach with the nesting shorebird is too narrow to drive on, it would be closed to vehicular traffic.		suitable habitat would be closed to ORV access from March 15–October 15.
	The Neg Regs allow for two designated SCV areas with a maximum combined capacity of 100 vehicles. Presently and in the past, SCV area(s) have been located at Race Point North and/or Race Point South to the extent possible. The locations of the SCV areas are based on bird nesting activity and geography including beach surface configuration and tidal conditions to allow for both SCV parking and protection of shorebird nesting habitat.	Same as alternative A.	Same as alternative A.	All beaches (upper and lower beaches to the water) with historic shorebird use and suitable habitat would be closed to ORV access from March 15–October 15.
Symbolic Fencing in ORV Corridors	As eggs in nests hatch, sections of beach within the ORV corridor would be closed to protect flightless chicks. These vehicle closures extend 0.2 mile (322	Same as alternative A.	Same as alternative A.	All beaches (upper and lower beaches to the water) with historic shorebird use and suitable habitat would be closed to ORV access from March 15–

TABLE G-1. COMPARISON OF ALTERNATIVES MATRIX

Alternative Elements	Alternative A (no action)	Alternative B (NPS preferred alternative)	Alternative C	Alternative D
	meters) on each side of the broods. Actual closure limits for each brood are adjusted and may be expanded based on beach morphology, brood behavior, or other conditions as appropriate to ensure the chicks are protected.			October 15.
	Least Terns			
	Management of ORV corridor with nesting least terns would be based on the 1998 Neg Regs, and the 1993 State Guidelines. The 1993 State Guidelines recommend providing a 150-foot (46-meter) radius buffer around nests above the high tide line. Fencing around nests would be evaluated and adjusted depending on the behavior of individual birds.	Management of ORV access would continue to be based on the 1998 Neg Regs. Within the context of the 1998 Neg Regs, every least tern nest would be protected using symbolic fencing. National seashore will follow the 1993 MADFW Guidelines where possible, but protective buffers may vary depending on the management scenario.	Same as alternative A.	All beaches (upper and lower beaches to the water) with historic shorebird use and suitable habitat would be closed to ORV access from March 15–October 15.
	As eggs in nests hatch, sections of the ORV corridor would be closed to protect the flightless least tern chicks until they fledge. These vehicle closures extend at least 300 feet (91 meters) from each side of the brood; however, actual closure limits for each brood would be adjusted based on beach morphology, brood behavior, or other conditions, as appropriate.	Same as alternative A.	Same as alternative A.	All beaches (upper and lower beaches to the water) with historic shorebird use and suitable habitat would be closed to ORV access from March 15–October 15.
Symbolic Fencing in ORV Corridors	In addition, rearing or nursery areas used by unfledged or recently fledged tern chicks would be delineated with posts,	Same as alternative A.	Same as alternative A.	All beaches (upper and lower beaches to the water) with historic shorebird use and suitable habitat would be closed

TABLE G-1. COMPARISON OF ALTERNATIVES MATRIX

Alternative Elements	Alternative A (no action)	Alternative B (NPS preferred alternative)	Alternative C	Alternative D
	warning signs, or symbolic fencing. All access by vehicles into posted tern nursery areas should be prohibited while unfledged or recently fledged tern chicks are present in these areas, until it is determined that use of nursery areas by young terns has ended (i.e., young terns are no longer being fed by adult terns). Nursery areas are not always at nest sites.			to ORV access from March 15– October 15.
	American Oystercatcher			
	Areas open to ORV access would I		<u>†</u>	<u>†</u>
	American oystercatchers would be evaluated on-site and management decisions would be made on a case-by-case basis. Symbolic fencing and buffers would be placed around nests to reduce harm or minimize disturbance to incubating adults, eggs, or unfledged chicks.	Every American oystercatcher nest would be protected using symbolic fencing but protective buffers may vary depending on the management scenario. Symbolic fencing and buffers would be placed around nests to reduce harm or minimize disturbance to incubating adults, eggs, or unfledged chicks.	Same as alternative A.	All beaches (upper and lower beaches to the water) with historic shorebird use and suitable habitat would be closed to ORV access from March 15–October 15.
	As eggs in nests hatch, sections of beach within the ORV corridor would be closed to protect the flightless chicks. These vehicle closures generally extend 656 feet (200 meters) from each side of the brood; however, actual closure limits for each brood would be adjusted based on beach morphology, brood behavior, or other conditions, as appropriate.	Same as alternative A.	Same as alternative A.	All beaches (upper and lower beaches to the water) with historic shorebird use and suitable habitat would be closed to ORV access from March 15–October 15.
	Staging/Migratory Birds			

TABLE G-1. COMPARISON OF ALTERNATIVES MATRIX

Alternative Elements	Alternative A (no action)	Alternative B (NPS preferred alternative)	Alternative C	Alternative D
	In addition, staging and migratory shorebirds sometimes congregate on sections of upper (dry) beach to rest, especially at high tide. To reduce disturbance, symbolic fencing/signs may be installed around these flocks or remain on beaches after shorebird nesting is complete. Areas along the corridor where this has occurred include, for example, Hatches Harbor, Race Point, and Exit 9 to High Head. On stretches of beach where more than 100 roseate terns or red knots or other staging/migrating shorebirds are observed, sections of the ORV corridor may be temporarily closed if suitable buffers to reduce disturbance cannot be established. All efforts would be made to provide ORV access around the birds, when possible.	Same as alternative A.	Same as alternative A.	All beaches (upper and lower beaches to the water) with historic shorebird use and suitable habitat would be closed to ORV access from March 15–October 15.
Symbolic	Pole Line Road and Inner Dune F	Route (for access to dune shacks)		
Fencing Pole Line Road and Inner Dune Route	The Pole Line Road and Inner Dune Route would not be considered for flexible management and would be managed in accordance with the Neg Regs. The route would not be open if plovers or terns are exhibiting territorial or nesting behavior in or adjacent to the route. If nesting activity is close to the Pole Line Road, a "drive through only" may be established	The Pole Line Road and Inner Dune Route would be managed in accordance with the Neg Regs. Although, sections of the Pole Line Road and Inner Dune Routes would be considered for flexible management and would not be symbolically fenced in the spring and would remain open as travel routes. If piping plover nests (including scrapes) are established on or in proximity to the Pole Line	Same as alternative A.	The Pole Line Road and Inner Dune Route would be managed in accordance with the Neg Regs. Unless sections of outer beach immediately accessible by these access routes are open to ORV use (i.e., not closed for shorebird protection as described in this alternative), the Pole Line Road and Inner Dune Route would be closed for general or commercial ORV use

TABLE G-1. COMPARISON OF ALTERNATIVES MATRIX

Alternative Elements	Alternative A (no action)	Alternative B (NPS preferred alternative)	Alternative C	Alternative D
	past the nesting activity if the birds are not disturbed (e.g., remain on the nest) when the vehicle passes. Vehicles would be prohibited from stopping in these designated areas and must drive no faster than 5 mph. The Pole Line Road would only be used by public vehicles when the superintendent opens the route due to high tides, beach erosion, shorebird closure or other circumstances that would, as a result, warrant public use of this access way. The Pole Line Road would only be used by public vehicles when the superintendent opens the route due to high tides, beach erosion, shorebird closure or other circumstances that would, as a result, warrant public use of this access way. If piping plover nests are established on or in proximity to the Inner Dune Route, an operational plan would be developed on a case-by-case basis.	Road and it is apparent, through observation, that the plover adults are likely to abandon a nesting attempt or would stop incubating eggs as vehicles passed, the road would be closed to vehicles and symbolic fencing would be erected. If piping plovers nest off the Pole Line Road, including in the cobblefield, the road would remain open as a 5 mph drive-through section with no pedestrian access until hatching. The Pole Line Road would only be used by public vehicles when the superintendent opens the route due to high tides, beach erosion, shorebird closure or other circumstances that would, as a result, warrant public use of this access way. If piping plover nests are established on or in proximity to the Inner Dune Route, an operational plan would be developed on a case-by-case basis.		but available for access to dune shacks and the race point lighthouse. If piping plover nests are established on or in proximity to the Inner Dune Route, an operational plan would be developed on a case-by-case basis. Same as alternative B.
Symbolic	Piping Plovers and Least Terns			
Fencing on Other Beaches	Some portions of suitable habitat on these beaches outside the ORV corridor and life-guarded beaches that receive relatively little pedestrian visitation would not initially be symbolically	Same as alternative A.	Same as alternative A.	During the shorebird season (from March 15 to October 15), all historic shorebird-use areas and other priority habitats, entire sections of beaches (i.e., from bluff toe to waterline), and

TABLE G-1. COMPARISON OF ALTERNATIVES MATRIX

Alternative Elements	Alternative A (no action)	Alternative B (NPS preferred alternative)	Alternative C	Alternative D
	fenced. On these beaches, symbolic fencing and signs would be installed around all areas when/where piping plovers are observed exhibiting territorial and courtship behavior and/or where scrapes (a type of bird nest that is a shallow depression in the sand) and nests are discovered.			access points where breeding, feeding, or sheltering activities are observed would be closed to visitor use, except at the six national seashore life-guarded beaches.
	Once nests are discovered, a 164-foot (50-meter) radius buffer would be installed around nests above the high tide line. Fencing around nests would be evaluated and might be expanded or reduced depending on the tolerance of the birds to disturbance. In cases where the nest is less than 164 feet (50 meters) above the high tide line, fencing would be placed at the high tide line and response of individual or more piping plover(s) to pedestrians would be monitored.			
	If the piping plover does show signs of disturbance, a primary fenceline would be placed along the high tide line. An additional secondary fenceline (with no string) would be installed and extend into the intertidal zone, providing the adequate buffer distance from the nest to prevent disturbance. This section of beach may need to be			

TABLE G-1. COMPARISON OF ALTERNATIVES MATRIX

Alternative Elements	Alternative A (no action)	Alternative B (NPS preferred alternative)	Alternative C	Alternative D
	temporarily closed to provide adequate protection.			
	Areas of suitable plover habitat that have been symbolically fenced would be carefully monitored as part of the national seashore normal monitoring program. If, on June 30, no eggs or chicks are present, symbolic fencing specific to plover protection would be removed starting on July 1. The rest of the symbolic fencing is removed in mid-to-late October once the majority of the special status migratory species have migrated south.	Same as alternative A.	Same as alternative A.	During the shorebird season (from March 15 to October 15), all historic shorebird-use areas and other priority habitats, entire sections of beaches (i.e., from bluff toe to waterline), and access points where breeding, feeding, or sheltering activities are observed would be closed to visitor use, except at the six national seashore life-guarded beaches.

TABLE G-1. COMPARISON OF ALTERNATIVES MATRIX

Alternative Elements	Alternative A (no action)	Alternative B (NPS preferred alternative)	Alternative C	Alternative D
Symbolic Fencing on Other Beaches	Symbolic fencing and signs would be installed around all suitable least tern nesting habitat, including tern habitat that overlaps the ORV corridor where least terns are observed exhibiting courtship behavior and/or where active scrapes and/or nests are present. The 1993 MADFW Guidelines recommend providing a 50-yard (46-meter) radius buffer around least tern nests above the high tide line. Fencing around nests would be evaluated and may be adjusted, smaller or larger depending on the behavior of individual birds (i.e., tolerance to disturbance). In cases where the nest is less than 50 yards (46 meters) above the high tide line, fencing would be placed at the high tide line and a shorebird biological technician would monitor the response of the terns to pedestrians.	Same as alternative A.	Same as alternative A.	During the shorebird season (from March 15 to October 15), all historic shorebird-use areas and other priority habitats, entire sections of beaches (i.e., from bluff toe to waterline), and access points where breeding, feeding, or sheltering activities are observed would be closed to visitor use, except at the six national seashore life-guarded beaches.
	Symbolic fencing would be installed providing an adequate buffer around nests to prevent harm or minimize disturbance to incubating adults, eggs, or unfledged chicks.	Same as alternative A.	Same as alternative A.	During the shorebird season (from March 15 to October 15), all historic shorebird-use-areas and other priority habitats, entire sections of beaches (i.e., from bluff toe to waterline), and access points where breeding, feeding, or sheltering activities are observed would be closed to visitor use, except at the six national seashore life-guarded beaches.

TABLE G-1. COMPARISON OF ALTERNATIVES MATRIX

Alternative Elements	Alternative A (no action)	Alternative B (NPS preferred alternative)	Alternative C	Alternative D
	Some portions of suitable habitat on beaches outside the ORV corridor that receive relatively little pedestrian visitation may not initially be symbolically fenced. On these beaches, symbolic fencing and signs would be installed around all areas where least terns are observed exhibiting territorial and courtship behavior and where active scrapes or nests are discovered. All least tern nests would be protected, even individual nests isolated from a larger colony.	Same as alternative A.	Same as alternative A.	During the shorebird season (from March 15 to October 15), all historic shorebird-use areas and other priority habitats, entire sections of beaches (i.e., from bluff toe to waterline), and access points where breeding, feeding, or sheltering activities are observed would be closed to visitor use, except at the six national seashore life-guarded beaches.
Symbolic Fencing on	American Oystercatcher			
Fencing on Other Beaches	American oystercatchers would be evaluated on-site and management decisions would be made on a case-by-case basis. In most cases, American oystercatchers nest within established and protected piping plover and least tern nesting areas.	Same as alternative A.	Same as alternative A.	During the shorebird season (from March 15 to October 15), all historic shorebird-use areas and other priority habitats, entire sections of beaches (i.e., from bluff toe to waterline), and access points where breeding, feeding, or sheltering activities are observed would be closed to visitor use, except at the six national seashore life-guarded beaches.
	Symbolic fencing and signs would be installed around all areas where American oystercatchers are observed exhibiting courtship behavior and/or where scrapes and/or nests are present. A buffer would be placed around nests to reduce harm or minimize disturbance to incubating adults,	Same as alternative A.	Same as alternative A.	During the shorebird season (from March 15 to October 15), all historic shorebird-use areas and other priority habitats, entire sections of beaches (i.e., from bluff toe to waterline), and access points where breeding, feeding, or sheltering activities are observed would be closed to visitor use, except at the six

TABLE G-1. COMPARISON OF ALTERNATIVES MATRIX

Alternative Elements	Alternative A (no action)	Alternative B (NPS preferred alternative)	Alternative C	Alternative D
	eggs, or unfledged chicks.			national seashore life-guarded beaches.
	On narrow sections of beach, symbolic fencing would be placed at the high tide line. Shorebird staff would monitor response of the birds to pedestrians. If the American oystercatcher show signs of disturbance, a primary fenceline would be placed along the high tide line and an additional secondary fenceline (with no string) might be installed and extend into the intertidal zone. This second line of fence may wash away at high tide and need regular replacing.	Same as alternative A.	Same as alternative A.	During the shorebird season (from March 15 to October 15), all historic shorebird-use areas and other priority habitats, entire sections of beaches (i.e., from bluff toe to waterline), and access points where breeding, feeding, or sheltering activities are observed would be closed to visitor use, except at the six national seashore life-guarded beaches.
Symbolic	Staging/Migrating Shorebirds			
Fencing on Other Beaches	Staging/migrating bird closures would be established for roseate terns, red knots, and other shorebirds along sections of beach throughout the national seashore. During staging and migration, these birds tend to concentrate on upper (dry) sections of beach at high tide when sand flats are inundated by water. To reduce disturbance to birds resting along the upper beach, symbolic fencing with string and "Area Closed – Bird Use Area" signs may be installed around these flocks or remain up on beaches after shorebird nesting is complete to protect arriving staging/migrating	Same as alternative A.	Same as alternative A.	During the shorebird season (from March 15 to October 15), all historic shorebird-use areas and other priority habitats, entire sections of beaches (i.e., from bluff toe to waterline), and access points where breeding, feeding, or sheltering activities are observed would be closed to visitor use, except at the six national seashore life-guarded beaches.

TABLE G-1. COMPARISON OF ALTERNATIVES MATRIX

Alternative Elements	Alternative A (no action)	Alternative B (NPS preferred alternative)	Alternative C	Alternative D
	shorebirds. Areas where this management strategy has occurred include Coast Guard in Eastham, Jeremy Point, Hatches Harbor, and Duck Harbor.			
	All suitable habitat on Hatches Harbor Spit would be symbolically fenced. Symbolic fencing may stay up to protect nesting, staging, and migratory shorebirds.	Same as alternative A.	Same as alternative A.	During the shorebird season (from March 15 to October 15), all historic shorebird-use areas and other priority habitats, entire sections of beaches (i.e., from bluff toe to waterline), and access points where breeding, feeding, or sheltering activities are observed would be closed to visitor use, except at the six national seashore life-guarded beaches.

TABLE G-1. COMPARISON OF ALTERNATIVES MATRIX

Alternative Elements	Alternative A (no action)	Alternative B (NPS preferred alternative)	Alternative C	Alternative D
Symbolic Fencing at Parking Lots	Parking lots in proximity to piping plover nesting areas (e.g., Head of the Meadow) would be monitored frequently for activity and may close if there is shorebird activity. If there is concern of unfledged chicks accessing a parking lot from the beachfront, silt fencing or other similar material would be installed around sections of the perimeter of the parking lot and across pedestrian walkways. A set of stairs would be positioned over the silt fencing, at the main southern pedestrian path to provide pedestrian access to the beach. Certain pedestrian pathways may be temporarily closed at times. If, after silt fencing, chicks are still observed in the parking lot, staff would be stationed in the lot each day until adults and chicks are no longer using the area and the lot may be temporarily closed. Parking lots would be kept clean of accumulated sand or standing water.	Parking lots would remain open regardless of shorebird activity. Parking lots in proximity to plover nesting areas (e.g., Head of the Meadow) would be monitored frequently for piping plover activity. If there is concern that piping plover chicks may access a parking area from the beach, silt fencing or other similar material would be installed around sections of the perimeter of the parking lot and along any pedestrian walkway before the chicks hatch or immediately after chicks are observed near or in the parking lot. If a flightless chick or brood is observed in a parking lot, the lot would be temporarily closed to vehicle activity until chicks were "herded" back to the beach by shorebird staff. If adult birds are observed in the lot, shorebird staff would approach the bird(s), causing them to fly away. If bird activity (adult or chicks) occurred in a parking lot, shorebird staff would closely monitor the lot during the nesting season. Parking lots would be kept clean of accumulated sand or standing water.	Same as alternative A.	Same as alternative B.
Flexible Management	where there are active nests before	st of not installing symbolic fencing aro e eggs are laid (scrapes) within a section. Symbolic fencing and signs would	on of a particular beach. If a nest i	s found within this area, the nest

TABLE G-1. COMPARISON OF ALTERNATIVES MATRIX

Alternative Elements	Alternative A (no action)	Alternative B (NPS preferred alternative)	Alternative C	Alternative D
		l in the 1994 USFWS Piping Plover Gu ned to provide a travel corridor for the		
Flexible Management	Up to two beaches in the national seashore can be flexibly managed, with a maximum of up to 820 feet (250 meters) of beach at one site (measured from pedestrian access point), and a seashore-wide total of up to 1,312 feet (400 meters) and regardless of the length of beach. A lateral buffer (parallel to the water) of 131 feet (40 meters) on each side of the nest would be installed, but the buffer would not extend far enough out toward the water to impede pedestrian access past the nesting area at high tide. If eggs within the nest hatch under these conditions, the lateral symbolic fencing would be maintained to provide a travel corridor for the chicks.	All life-guarded beaches in the national seashore could be flexibly managed. A lateral buffer (parallel to the water) of 33 feet (10 meters) on each side of the nest would be installed, but the buffer would not extend far enough out toward the water to impede pedestrian access past the nesting area at high tide. If eggs within the nest hatch under these conditions, the lateral symbolic fencing would be maintained to provide a travel corridor for the chicks.	Same as alternative A.	Same as alternative B.
	No more than three pairs of plovers total in a season would be flexibly managed.	No more than five pairs of plovers total in a season would be flexibly managed.	Same as alternative A.	Same as alternative B.
	No flexible management of parking lots under this alternative.	Same as alternative A.	Same as alternative A.	Same as alternative B.
	No flexible management of the Pole Line Road and Inner Dune Road under this alternative.	All ORV corridors, the Pole Line Road, and Inner Dune Route could be considered for flexible management at the discretion of park management, as long as the flexible management threshold	Same as alternative A.	Same as alternative B.

TABLE G-1. COMPARISON OF ALTERNATIVES MATRIX

Alternative Elements	Alternative A (no action)	Alternative B (NPS preferred alternative)	Alternative C	Alternative D
Use Restrictions	Fencing and buffers described abo	(five pairs) has not been exceeded. If piping plovers nest off the Pole Line Road, including in the cobble field, the road would remain open as a 5 mph drivethrough section with no pedestrian access until hatching. If, after eggs hatch, the road would be closed except for national seashore essential vehicles and vehicle escorts to the lighthouse in accordance with the USCG/ALF 2007 Race Point Lighthouse Essential Vehicle Management Plan.	breeding, feeding, or sheltering ha	abitat and activities and achieve
Use Restrictions	the purpose and need as defined in between nesting or staging/migrati	n this document (chapter 1). It is not along shorebirds and visitors. Therefore, so togols and objectives defined in the put	ways possible to provide a sufficie sections of beach may be tempora	nt buffer to prevent disturbance
Use Restriction -	Nesting Shorebirds and Staging	/Migratory Shorebirds		
Pedestrian	Where possible, detours would be established to allow visitor access around any closed sections of beach. Additional sections of beach may be temporarily closed if disturbance by visitors is observed.	Same as alternative A.	Same as alternative A.	During the shorebird season (from March 15 to October 15), all historic shorebird-use areas and other priority habitats, entire sections of beaches (i.e., from bluff toe to waterline), and access points where breeding, feeding, or sheltering activities are observed would be closed to visitor use, except at the six national seashore life-guarded beaches.

TABLE G-1. COMPARISON OF ALTERNATIVES MATRIX

Alternative Elements	Alternative A (no action)	Alternative B (NPS preferred alternative)	Alternative C	Alternative D		
Use Restriction -	Piping Plovers, Least Terns, and	Piping Plovers, Least Terns, and American Oystercatchers				
Pedestrian	Where beaches are narrow, it is not always possible to provide a sufficient buffer to prevent disturbance between pedestrians and breeding, feeding, and sheltering activities of the piping plover, least tern, and American oystercatcher. Sections of beach might be temporarily closed at times of high tide during the incubation phase of nesting. Pedestrians would be able to access the area at low tide when there is adequate exposed beach. Some sections of beach may need to be completely closed at all tides due to the impractical logistics of staffing and supplies needed for daily replacement of the secondary fenceline washed away at each high tide. Sections of beach may be temporarily closed if visitors (or their footprints) were observed several times a week inside the unstrung secondary fenceline or if there were concerns that day hikers who start at low tide may not be off the beach in time to safely pass the nesting area without disturbing the nesting birds. In all of these scenarios, section of beach may remain closed for an additional one to three days after hatching to protect the newly hatched chicks.	Same as alternative A.	Same as alternative A.	During the shorebird season (from March 15 to October 15), all historic shorebird-use areas and other priority habitats, entire sections of beaches (i.e., from bluff toe to waterline), and access points where breeding, feeding, or sheltering activities are observed would be closed to visitor use, except at the six national seashore life-guarded beaches.		

TABLE G-1. COMPARISON OF ALTERNATIVES MATRIX

Alternative Elements	Alternative A (no action)	Alternative B (NPS preferred alternative)	Alternative C	Alternative D
	In all cases, efforts would be made to provide pedestrian access. Examples of areas at the national seashore that have been closed to pedestrian access to protect least terns for the above reasons include: Jeremy Point, Great Island, and Coast Guard Beach in Eastham, Head of the Meadow, Duck Harbor, and Race Point.			
	Pedestrian walkways or access past areas of breeding, feeding, and sheltering may also be temporarily closed or rerouted if incubating piping plovers, least terns, and American oystercatchers are observed leaving their nests (once) when pedestrians walk by. These sections of beach may remain closed for an additional one to three days after hatching to protect the newly hatched chicks. The placement and design of informational/directional signs would be evaluated on a case-by-case basis.			
	Where possible, detours would be established to allow visitor access around any closed sections of beach.			
	On beaches with high visitation, national seashore staff and volunteers may be stationed at			

TABLE G-1. COMPARISON OF ALTERNATIVES MATRIX

Alternative Elements	Alternative A (no action)	Alternative B (NPS preferred alternative)	Alternative C	Alternative D
	closures to explain the closure and provide information on alternative routes.			
Use Restriction -	Staging/Migratory Birds			
Pedestrian	If greater than 100 staging/ migrating shorebirds would be regularly observed utilizing the beach habitat, sections of beach with historic concentrations of staging and migratory shorebirds, pedestrian access to tidal flats and distal tips could be restricted from July 15 through October 15.	For sections of beach with historic concentrations of staging and migratory shorebirds, pedestrian access to tidal flats and distal tips could be restricted from July 15 through October 15 including, for example: sections of Hatches Harbor / Herring Cove, southern tip of Coast Guard Beach in Eastham, Nauset Marsh and sections of Jeremy Point. For these historic concentration areas, the October 15 date for closures may be extended on a case-by-case basis in the event that large concentrations of staging shorebirds are still using areas after that date.	Same as alternative A.	All beaches (upper and lower beaches to the water) with historic shorebird use and suitable habitat would be closed to visitor access from March 15–October 15.
Use Restriction – Pedestrian	Hatches Harbor / Herring Cove – Interpretive signs would be installed on the marsh side of Hatches Harbor Spit to discourage beach goers from getting too close to staging birds (generally from July 15–October 15. In addition, at Hatches Harbor, interpretative signs were affixed to buoys mid- channel on the marsh side of the spit in hopes of deterring beach goers from crossing the channel and disturbing flocks of staging shorebirds on the exposed mudflats. Interpretative signs	Hatches Harbor / Herring Cove – portions would be closed to pedestrians from July to October 15. "Area Closed" signs would be installed throughout the marsh side of Hatches Harbor including the spit and mid-channel (on buoys) on the marsh side and along the northeast corner of Herring Cove to prohibiting beachgoers from getting too close to staging birds and migrating shorebirds resting and feeding on exposed tidal sand flats. These dates may be earlier or later to reflect when the birds arrive or depart on a given year.		

TABLE G-1. COMPARISON OF ALTERNATIVES MATRIX

Alternative Elements	Alternative A (no action)	Alternative B (NPS preferred alternative)	Alternative C	Alternative D
	were also placed throughout the marsh at Hatches Harbor / Herring Cove.			
	In other areas throughout the national seashore, when greater than 100 roseate terns, red knots, or mixed flocks of shorebirds have established a use area (i.e., regularly observed for five consecutive days), upper or lower beach protective measures would be implemented to reduce human disturbance.	Same as alternative A.	Same as alternative A.	During the shorebird season (from March 15 to October 15), all historic shorebird-use areas and other priority habitats, entire sections of beaches (i.e., from bluff toe to waterline), and access points where breeding, feeding, or sheltering activities are observed would be closed to visitor use, except at the six national seashore life-guarded beaches.
	Upper beach – symbolic fencing with string and "Area Closed – Bird Use Area" signs would be installed around flocks.	Same as alternative A.	Same as alternative A.	During the shorebird season (from March 15 to October 15), all historic shorebird-use areas and other priority habitats, entire sections of beaches (i.e., from bluff toe to waterline), and access points where breeding, feeding, or sheltering activities are observed would be closed to visitor use, except at the six national seashore life-guarded beaches.
	Lower beach (intertidal zone) – "Area Closed – Bird Use Area" signs (without string) would be installed guiding pedestrians along the upper beach, around the resting flocks. In all cases, efforts would be made to provide pedestrian access.	Same as alternative A.	Same as alternative A.	During the shorebird season (from March 15 to October 15), all historic shorebird-use areas and other priority habitats, entire sections of beaches (i.e., from bluff toe to waterline), and access points where breeding, feeding, or sheltering activities are observed would be closed to visitor use, except at the six national seashore life-guarded

TABLE G-1. COMPARISON OF ALTERNATIVES MATRIX

Alternative Elements	Alternative A (no action)	Alternative B (NPS preferred alternative)	Alternative C	Alternative D
				beaches.
Use Restrictions	Nesting Shorebirds and Staging	Migratory Shorebirds		
- Motorized and Nonmotorized Boat (including canoes and kayaks) Landing	Boat landing on the tip of Coast Guard Spit would be evaluated on a case-by-case basis. Sections closed to protect nesting piping plovers, if needed.	A portion of the tip of Coast Guard spit in Eastham would remain open for boat landing at all times, unless future information indicates total closure is warranted.	Same as alternative A.	All beaches (upper and lower beaches to the water) with historic shorebird use and suitable habitat would be closed to boater access from March 15–October 15.
	Piping Plovers and Least Terns			
	Narrow sections of beach that support nesting piping plovers would be temporarily closed to boat landing if the buffer to prevent disturbance, especially at high tide, cannot be attained.	Narrow sections of beach that support nesting piping plovers would be temporarily closed to boat landing if the buffer to prevent disturbance, especially at high tide, cannot be attained.	Same as alternative A.	All beaches (upper and lower beaches to the water) with historic shorebird use and suitable habitat would be closed to boater access from March 15–October 15.
	Other sections of narrow beach with nesting least terns would be evaluated on a case-by-case basis.	Narrow sections of beach <u>may</u> be temporarily closed for least terns to boat landings when least terns are nesting if the buffer to prevent disturbance, especially at high tide, cannot be attained.		
Use Restrictions	American Oystercatcher			
 Motorized and Nonmotorized Boat (including canoes and kayaks) Landing 	There may be temporary closures on narrow sections of the southern tip of Jeremy Point. Other sections of narrow beach with nesting oystercatchers would be evaluated on a caseby-case basis.	NPS may temporarily close narrow sections of beach to boat landings when American oystercatchers are nesting if the buffer to prevent disturbance, especially at high tide, cannot be attained.	Same as alternative A.	All beaches (upper and lower beaches to the water) with historic shorebird use and suitable habitat would be closed to boater access from March 15–October 15.
	Staging Migratory Birds			
	Sections of lower beach (intertidal) areas with greater than 100 staging/migrating shorebirds may be temporarily closed to boat landing.	Boat closures would be established on some beaches for roseate terns, red knots, and other shorebirds as the birds begin to arrive. This closure would protect	Same as alternative A.	All beaches (upper and lower beaches to the water) with historic shorebird use and suitable habitat would be closed to boater access from March

TABLE G-1. COMPARISON OF ALTERNATIVES MATRIX

Alternative Elements	Alternative A (no action)	Alternative B (NPS preferred alternative)	Alternative C	Alternative D
		historically important staging and feeding areas from boat/kayak/canoe disturbance and reduce displacement of the birds from the habitat. Areas that have been important staging/feeding areas for roseate terns and red knots in more than one of the past five years would be pre-closed to boat/kayak/ canoes from July 15 through October 15. A portion of the tip of Coast Guard Spit in Eastham would remain open for boat landing at all times, unless future information indicates total closure is warranted.		15–October 15.
	Hatches Harbor/Herring Cove – interpretative signs would be installed on the marsh side of Hatches Harbor Spit to discourage boaters from getting too close to staging birds. In addition, at Hatches Harbor, interpretive signs were affixed to buoys mid-channel on the marsh side of the spit in hopes of deterring boaters from landing on and disturbing flocks of staging shorebirds on the exposed mudflats. Interpretive signs would be also placed throughout the marsh at Hatches Harbor.	Hatches Harbor/Herring Cove – Tidal flats along the east side of Hatches Harbor, the northeast corner of Herring Cove would be closed to boat landing between July 15 and October 15. Signs would designate in the midchannel (on buoys) and between the spit and the marsh. Signs would be installed along the perimeter of these flats where needed, including along the northeast corner of Herring Cove. These dates may be earlier or later to reflect when the birds arrive or depart in a given year.	Same as alternative A.	All beaches (upper and lower beaches to the water) with historic shorebird use and suitable habitat would be closed to boater access from March 15–October 15.
	No specific management action in this alternative.	Some channels (tidal creeks) in Nauset Marsh, Eastham may be temporarily closed from July 15 through October 15 when there are greater than 100 staging/migrating shorebirds. These dates may be	Same as alternative A.	All beaches (upper and lower beaches to the water) with historic shorebird use and suitable habitat would be closed to boater access from March 15–October 15.

TABLE G-1. COMPARISON OF ALTERNATIVES MATRIX

Alternative Elements	Alternative A (no action)	Alternative B (NPS preferred alternative)	Alternative C	Alternative D
		earlier or later to reflect when the birds arrive or depart in a given year.		
	No specific management action in this alternative.	Other sections of bay and ocean beaches may be temporarily closed to boats/kayaks between July 15 through October 15 to protect staging and migratory shorebirds if greater than 100 roseate terns, red knots, or mixed flocks of shorebirds are regularly observed using the beach habitat. These dates may be earlier or later to reflect when the birds arrive or depart in a given year.	Same as alternative A.	All beaches (upper and lower beaches to the water) with historic shorebird use and suitable habitat would be closed to boater access from March 15–October 15.
Use Restrictions - Pets	Pets are required to be on a leash under current regulations (36 CFR	at all times at the national seashore (3 1.5 section 2.15 (b)).	6 CFR 2.15). Dogs used for huntir	ng would continue to be managed
	Coast Guard Beach (south of pedestrian access) / Nauset Marsh, Eastham, and Jeremy Point would be closed April 1— September 30 (for nesting shorebirds and staging/migratory shorebirds). Beaches that do not have nesting shorebirds or concentrations of staging/migratory shorebirds would remain open to leashed pets.	Coast Guard Beach (south of pedestrian access) / Nauset Marsh in Eastham, Jeremy Point, Hatches Harbor (including the marsh and spit), and sections of Herring Cove (northwest) would be closed to pets from April 1 through October 15 to protect courting, nesting, and staging/migrating shorebirds. These dates may be earlier or later to reflect when the birds arrive or depart in a given year. Beaches that do not have nesting shorebirds or concentrations of staging/migratory shorebirds would remain open to leashed pets.	Same as alternative A.	All beaches (upper and lower beaches to the water) with historic shorebird use and suitable habitat would be closed from to ORV access from March 15–October 15.

TABLE G-1. COMPARISON OF ALTERNATIVES MATRIX

Alternative Elements	Alternative A (no action)	Alternative B (NPS preferred alternative)	Alternative C	Alternative D	
Use Restrictions	Nesting Shorebirds				
- Pets	During the egg phase, pet closures would be posted approximately 200 feet (61 meters) from any nest with eggs or at the ends of any fencing that supports multiple nests.	Pet closures would be posted approximately 200 feet (61 meters) from any posted nesting area where courtship, territorial displays, or nesting, breeding, or feeding are regularly observed.	Same as alternative A.	All beaches (upper and lower beaches to the water) with historic shorebird use and suitable habitat would be closed to pet and visitor access from March 15–October 15.	
	The only exception to this proposed areas of beach open to pets.	d action may be along the ORV corrido	or where a dog inside a vehicle cal	n pass pet closures to access	
	When chicks are present, the extent of the closures would be based on a determination of the area used by the chicks with a 164- to 246-foot (50- to 75-meter) buffer applied to each side of that broods area of use until the chicks fledge.	When chicks are present, the extent of the closures would be based on a determination of the area used by the chicks with a 164- to 246-foot (50- to 75-meter) buffer applied to each side of that brood's area of use. These sections of beach would re-open to pets when the post-breeding adults and fledged chicks (including rearing or nursery areas used by unfledged or recently fledged tern chicks) are not seen for five consecutive days.	Same as alternative A.	All beaches (upper and lower beaches to the water) with historic shorebird use and suitable habitat would be closed to pet and visitor access from March 15–October 15.	
	Staging/Migratory Shorebirds				
	The marsh side of Hatches Harbor would be closed to pets until September 30 when there are greater than 100 migratory shorebirds.	Hatches Harbor (including the marsh and spit) and sections of Herring Cove (NW) would be closed to pets from July 15 through October 15.	Same as alternative A.	Same as alternative B.	
	Additional sections of bay and ocean beaches may be temporarily closed to pets as needed to protect staging and migratory shorebirds if greater than 100 shorebirds are regularly observed.	Additional sections of bay and ocean beaches would be temporarily closed to pets between July 15 through October 15 to protect staging and migratory shorebirds if greater than 100 roseate terns or red knots or other	Same as alternative A.	All beaches (upper and lower beaches to the water) with historic shorebird use and suitable habitat would be closed to pet and visitor access from March 15–October 15.	

TABLE G-1. COMPARISON OF ALTERNATIVES MATRIX

Alternative Elements	Alternative A (no action)	Alternative B (NPS preferred alternative)	Alternative C	Alternative D	
		shorebirds are regularly observed using the beach habitat. Areas would be monitored and closures may be lifted if no concentrations of staging birds are using the area for five consecutive days. The October 15 date for closures may be extended on a case-by-case basis in the event that large concentrations of staging/migrating shorebirds are still using national seashore areas after that date.			
Use Restrictions	Nesting Shorebirds and Staging/	Migratory Shorebirds			
- Aerial Recreational Activities	All aerial activities including, for example, hand-held kites, remote/radio-controlled planes, and para/hang gliding would be prohibited above and within 656 feet (200 meters) of posted shorebird use areas and on life-guarded beaches.				
Activities	Kiteboarding (also known as kite surfing) is prohibited from March 15 through October 15 on all open waters on ocean and bayside (2017 Cape Cod National Seashore Compendium within the Seashore other than at the following specific locations: • Eastham: A total of approximately 1 3/4 miles of beach between the north end of the lifeguarded section of Coast Guard Beach, and a point north of the lifeguarded section of Nauset Light Beach will be open to kite surfing. The designated kite surfing boundary area will be marked on land by a post on either end. The ocean boundary	Same as alternative A.	Same as alternative A, plus a total ban on kite boarding / surfing throughout the national seashore.	Same as alternative B.	

TABLE G-1. COMPARISON OF ALTERNATIVES MATRIX

Alternative Elements	Alternative A (no action)	Alternative B (NPS preferred alternative)	Alternative C	Alternative D
	around Nauset Light Beach lifeguarded section will be marked by a bright orange swim buoy. Land and water access for takeoff and landings is allowed both north of the lifeguarded area on Coast Guard Beach and at the north and south ends of Nauset Light Beach. Kite surfers must stay outside of, and may not launch from, the Nauset Light Beach lifeguarded area when lifeguards are on duty. The land boundary will be either end of the lifeguarded beach which is designated by large brown posts signed as "end of lifeguarded beach". • Wellfleet: The town of Wellfleet's Duck Harbor Beach on Cape Cod Bay is open to kite surfing all year long. This specifically applies to the corridor the width of the town owned property and extends		Alternative C	Alternative D
	off shore through the extent of the ¼ mile jurisdiction of Cape Cod National Seashore.			

TABLE G-1. COMPARISON OF ALTERNATIVES MATRIX

Alternative Elements	Alternative A (no action)	Alternative B (NPS preferred alternative)	Alternative C	Alternative D
	The following conditions also apply: • Kite surfers must stay clear of other recreational users and at least 150 feet from seals which are protected by the Marine Mammal Protection Act of 1972. • Kites for kite surfing are subject to the general prohibition of any airborne device above or within 200 meters of any section of beach designated by signs as a "Closed – Bird Use" area. This prohibition extends offshore as well as onshore. Hang gliding is prohibited per 36 CFR 2.17. Paragliding is prohibited per 36 CFR 2.17. Hand-held kites, remote- or radio-controlled planes, and similar small aerial devices are currently prohibited above and within 656 feet (200 meters) of posted shorebird use areas and on life-guarded beaches.			
Predator Management	Nonlethal methods (predator exclosures, tern shelters), refuse	Same as alternative A plus managing predator impacts by	Same as alternative B.	Same as alternative A.

TABLE G-1. COMPARISON OF ALTERNATIVES MATRIX

Alternative Elements	Alternative A (no action)	Alternative B (NPS preferred alternative)	Alternative C	Alternative D
	management, education would be used.	selective lethal removal of avian and mammal predators (targeting individual animals in documented priority shorebird sites with consistent history of low productivity due to predation and evaluated on a yearly basis) (Integrated Predator Management Plan) and possible use of electric fencing.		

REFERENCES

- Alberta Piping Plover Recovery Team
 - 2010 Alberta piping plover recovery plan, 2010–2020. Alberta Sustainable Resource Development, Fish and Wildlife Division, Alberta Species at Risk Recovery Plan No. 18. Edmonton, Alberta. 28 pp.
- Akcakaya, H. R., J. L. Atwood, D. Breininger, C. T. Collins, and B. Duncan 2003 Metapopulation dynamics of the California least tern. J. Wild. Manage. 67:829–842.
- Allen, D. L. and W. W. Shapton
 - 1942 An ecological study of winter dens, with special reference to the eastern skunk. Ecology 23: 59-68.
- Ashmole, N. P., and H. Tovar 1968 Prolonged parental care in royal terns and other birds. The Auk 85(1): 90–100.
- American Veterinary Medical Association (AVMA) 2007 AVMA guidelines on euthanasia. 39 pp.
- Bailey, T. N.
 - 1971 "Biology of striped skunks on a southwestern Lake Erie marsh." *American Midland Naturalist* 85: 196–207.
- Baker, A. J., P. M. González, T. Piersma, L. J. Niles, I. L. S. do Nascimento, P. W. Atkinson, N. A. Clark, C. D. T. Minton, M. K. Peck, and G. Aarts
 - 2004 Rapid population decline in red knot: fitness consequences of decreased refueling rates and late arrival in Delaware Bay. Proceedings of the Royal Society B 25:125–129.
- Baldwin, L. and L. Johnson
 - 2013 BiodiversityWorks 2013 Beach-Nesting Bird Monitoring & Protection Program. A Report to: The Edey Foundation & Daniels Wildlife Trust, November 2013. Edgartown, MA. 8 pp.
- Bauer, B. O. and D. J. Sherman
 - 1999 Coastal dune dynamics: problems and prospects *in* Goudie A.S, Livingstone I. and S. Stokes (eds) Aeolian environments, sediments and landforms. J. Wiley and Sons Ltd., London. pp. 71–104.
- Barber, C., A. Nowak, K. Tulk, and L. Thomas
 - 2010 Predator exclosures enhance reproductive success but increase adult mortality of piping plovers (*Charadrius melodus*). *Avian Conservation and Ecology* 5(2): 6. [online] URL: http://www.ace-eco.org/vol5/iss2/art6/http://dx.doi.org/10.5751/ACE-00419-050206
- Beauchamp, A. J.
 - Disturbance and bird movement during a spring tide and kite surfing period at
 Ruakaka Estuary 10-15 March 2009. New Zealand Department of Conservation.
 DOCDM-42746. Unpublished report, 16pp.

- Beck, R. A., J. W. Akers, J. W. Via, and B. Williams
 - 1990 "Status and distribution of the least tern in Virginia 1975–1988." *Virginia Journal of Science* 41: 404-418.
- Bennitt, R. and W. O. Nagel
 - 1937 A survey of the resident game and furbearers of Missouri. University. Missouri 12:1–215.
- Bertness, M. D.
 - 1999 The ecology of Atlantic shorelines. Sinauer Associates, Sunderland, MA.
- Bird Life International
 - 2009 Corvus brachyrhynchos. In: IUCN 2011. IUCN Red List of Threatened Species. Version 2011.2. www.iucnredlist.org (downloaded on February 22, 2012).
 - 2014 Species fact sheet: roseate tern *Sterna dougallii*. Accessed online at: http://www.birdlife.org/datazone/speciesfactsheet.php?id=3266.
- Blake, K.
 - 2010 Roseate (*Sterna dougallii*) and common tern (*Sterna hirundo*) use of staging sites during the post-breeding period in coastal Massachusetts. M.Sc. thesis, Antioch University, Keene, NH. 87 pp.
- Blanco, D. E,. H. R. Goñi, and G. D. Pugnali
 - The importance of Punta Rasa, Buenos Aires Province, in the migration of the Red Knot (*Calidris canutus*). El Hornero 13: 203–206.
- Blodget, B. G. and S. M. Melvin
 - 1996 Massachusetts tern and plover handbook: a manual for stewards. Massachusetts Division of Fisheries and Wildlife, Natural Heritage and Endangered Species Program. Westborough, MA.
- Boettcher, R.
 - 2002 Summary of piping plover breeding activity in Virginia. unpublished report. Virginia Department of Game and Inland Fisheries. Richmond, VA. 10 pp.
- Boettcher, R.
 - 2003 Summary of the Virginia plover survey and piping plover breeding season. 18th annual Virginia plover survey. unpublished report. Virginia Department of Game and Inland Fisheries. Richmond, VA. 5 pp.
- Boettcher, R., T. Penn, R. R. Cross, K. T. Terwilliger, and R. A. Beck
 - An overview of the status and distribution of piping plovers in Virginia. Waterbirds 30 (special publication 1): 138–151.
- Boretos, C. D.
 - 2008 Embryo dunes. report to Massachusetts DEP, DEP File No. SE57-2339. 4pp.
- Bowen S.
 - 2006 Final report on status and habitat use of breeding northern harriers at Cape Cod National Seashore. Report to National Park Service, Cape Cod National Seashore, Wellfleet, MA. 27pp.

- Brady, J.
 - 2010 American crow management using DRC 1339 toxicant at Crane Beach, Ipswich, Massachusetts 2008–2010 report. The Trustees of Reservation, Ipswich, MA. 7 pp.
- Brady, J. and F. Ingelfinger
 - 2008 Piping plover research and management program at Crane's Beach, Ipswich, Massachusetts 2008 report. The Trustees of Reservation, Ipswich, MA. 21 pp.
- Brault, S.
 - 2007 Population viability analysis for the New England population of the piping plover (*Charadrius melodus*). Report 5.3.2-4. Prepared for Cape Wind Associates, LLC, Boston, MA.
- Brown, J. M.
 - 1994 Species composition, migration chronology, and habitat use of waterbirds at Cape Cod National Seashore. M.S. Thesis. University of Rhode Island. 152 pp.
- Brown, M. B. and J. G. Jorgensen
 - 2008 2008 interior least tern and piping plover monitoring, research, management and outreach report for the Lower Platte River, Nebraska. Joint report of the Tern and Plover Conservation Partnership and the Nebraska Game and Parks Commission. 60 pp.
- Brown, S., C. Hickey, B. Harrington, and R. Gill, eds.
 - The U.S. Shorebird Conservation Plan, 2nd edition. Manomet Center for Conservation Sciences, Manomet, MA. 60 pp.
- Brown, S. C., S. Schulte, B. Harrington, B. Winn, J. Bart, and M. Howe
 - 2005 Population size and winter distribution of eastern American oystercatchers. *Journal of Wildlife Management*. 69: 1538–1545.
- Buchanan, S. W.
 - 2012 Ecology of the eastern hognose snake (*Heterodon platirhinos*) at Cape Cod National Seashore, Barnstable County, Massachusetts. MS Thesis, Montclair State University, Montclair, NJ. 113pp.
- Butchko, P. H. and M. A. Small
 - Developing a strategy of predator control for the protection of the California least tern: a case history. Vertebr. Pest Conf. Proc. 15:29–31.
- Burger, J.
 - 1981 The effects of human activity on birds at a coastal bay. *Biological Conservation* 21:231–241.
 - 1984 Colony stability in least terns. *The Condor* 86:61–67.
 - 1987 Physical and social determinants of nest site selection in piping plover in New Jersey. The Condor 98: 811–818.
 - Foraging behavior and the effect of human disturbance on the piping plover (*Charadrius melodus*). Journal of Coastal Research 7(1): 39-52.
 - 1993 "Shorebird Squeeze." Natural History 102: 8–14.

- 1994a Nocturnal foraging behavior of breeding piping plovers (*Charadrius melodus*) in New Jersey. Auk 111(3): 579–587.
- 1994b. The effect of human disturbance on foraging behavior and habitat use in piping plover (*Charadrius melodus*). Estuaries 17: 695–701.
- 1998 Effects of motorboats and personal watercraft on flight behavior over a colony of common terns. *The Condor* 100:528–534.
- Burt, William H.
 - 1946 The Mammals of Michigan. The University of Michigan Press, Ann Arbor, MI.
- Butcher, G. S., D. K. Niven, A. O. Panjabi, D. N. Pashley, and K. V. Rosenberg 2007 Watchlist: the 2007 watch list for United States birds. *American Birds* 61:18–25.
- Calvert, A. M., D. L. Amirault, F. Shaffer, R. Elliot, A. Hanson, J. McKnight, and P. D. Taylor
 2006 Population assessment of an endangered shorebird: the piping plover (*Charadrius melodus melodus*) in eastern Canada. *Avian Conservation and Ecology* 1(3):4. http://www.ace-eco.org/vol1/iss3/art4/ (accessed December 31, 2012).

Cape Cod Chamber of Commerce

Economic Development. http://www.ecapechamber.com/cape-cod-chamber-economic-development.asp (accessed January 5, 2012).

Cape Cod Commission

n.d. Cape Cod Commission Regional Transportation Plan. Available online at: http://www.capecodcommission.org/index.php?id=347&maincatid=76

Cape Cod National Seashore

- 1998 Cape Cod National Seashore General Management Plan. Wellfleet, MA.
- 2014 Cape Cod National Seashore Off-Road Vehicle Activity Report. Available at the park.
- 2017 Cape Cod National Seashore Superintendent's Compendium March 2017, CFR Title 36, Chapter 1 (https://www.nps.gov/caco/learn/management/upload/March-2017-Superintendent-s-Compendium-508.pdf)

Caron, M.

1986 "Red fox assessment." Maine Department of Inland Fisheries and Wildlife. Bangor, ME. 46 pp.

Carreker, R. G.

1985 "Habitat suitability index models: least tern." US Fish and Wildlife Service Biological Report 82(10.103). 29 pp.

Chamberlain-Auger, J. A., P. J. Auger, and E. G. Strauss

- 1990 "Breeding biology of American crows." Wilson Bulletin 102(4): 615–622.
- Clark, K. E., L. J. Niles, and Members of the Northern Atlantic Shorebird Habitat Working Group. 2000 Northern Atlantic regional shorebird plan. version 1.0. Woodbine, NJ. 28 pp.
- Cohen, J. B., L. M. Houghton, and J. D. Fraser

- Nesting density and reproductive success of piping plovers in response to storm- and human-created habitat changes. *Wildlife Monographs* 173:1–24.
- Cohen, J. B., R. M. Erwin, J. B. French Jr., J. L. Marion, and J. M. Meyers
 - 2010 A review and synthesis of the scientific information related to the biology and management of species of special concern at Cape Hatteras National Seashore, North Carolina: US Geological Survey Open-File Report 2009–1262. 100 pp.
- Cook, R. P.
 - 2005 Monitoring leads to enhanced protection of spadefoot toads at Cape Cod National Seashore. *Park Science* 23(2):10–11.
 - 2008 Amphibians and reptiles of Cape Cod National Seashore. 3 pp.
- Cook, R. P., M. Schult, A. Goodstine, and G. Radik
 - 2006 Monitoring of pond breeding amphibians at Cape Cod National Seashore, 2005. Technical Report, Long-term Coastal Ecosystem Monitoring Program, Cape Cod National Seashore. 47 pp.
- Cook, R. P., K. M. Boland, S. J. Kot, J. Borgmeyer, and M. Schult
 2007 Inventory of aquatic turtles at Cape Cod National Seashore with recommendations for long-term monitoring. Technical Report NPS/NER/NRTR-2007/091. National Park Service, Boston, MA. 88 pp.
- Connolly, J. M.
 - 1986 Raccoon assessment. Maine Department of Inland Fisheries and Wildlife. Bangor, ME. 47 pp.
- Coutu, S., J. Fraser, J. McConnaughey, and J. Loegering
 - Piping Plover distribution and reproductive success on Cape Hatteras National Seashore. Unpublished report. Cape Hatteras National Seashore, Manteo, NC. 67 pp.
- Cowardin L. M., V. Carter, F. C. Golet, and E. T. LaRoe
 - 1979 Classification of wetlands and deepwater habitats of the United States. Performed for US Department of the Interior, Fish and Wildlife Service, Office of Biological Services. Washington, D.C. 142 pp.
- Cramp, S. and K.E.L. Simmons (eds)

 1983 *The Birds of the Western Palearctic*, Vol. III. Oxford University Press, Oxford.
- Cuarón, A. D., L. Emmons, K. Helgen, F. Reid, D. Lew, B. Patterson, C. Delgado, and S. Solari 2008 Didelphis virginiana. <u>In</u>: IUCN 2011. IUCN Red List of Threatened Species. Version 2011.2. www.iucnredlist.org (downloaded on February 19, 2012).
- Cullinane Thomas, C., C. Huber, and L. Koontz
 - 2014 2012 National Park visitor spending effects: Economic contributions to local communities, states, and the nation. Natural Resource Report NPS/NRSS/EQD/NRR—2014/765. National Park Service, Fort Collins, CO.
- Cunningham, D. J., E. W. Schafer, and L. K. McConnell.
 - 1979 DRC-1339 and DRC-2698 residues in starlings: Preliminary evaluation of their effects on secondary hazard potential. Pp 31-35 in W. B. Jackson, S. S. Jackson,

and B. A. Jackson, eds. Proceedings Eighth Bird Control Seminar. October 30–November 1, 1979. Bowling Green State University, Bowling Green, Ohio

Davis, M. B.

1999 Reproductive success, status and viability of American oystercatcher (*Haematopus palliatus*). Unpublished M.Sc. thesis. North Carolina State University, Raleigh, NC.

Davis, M. B., T. R. Simons, M. J. Groom, J. L. Weaver, and J. R. Cordes

2001 "The breeding status of the American oystercatcher on the east coast of North America and breeding success in North Carolina." *Waterbirds* 24(2):195–202.

Decino, T. J., D. J. Cunningham, and E. W. Schafer.

1966 Toxicity of DRC-1339 to starlings. J. Wildl. Manage. 30:249-253.

Dekinga, A. and T. Piersma

1993 Reconstructing diet composition on the basis of faeces in a mollusc-eating wader, the knot Calidris canutus. Bird Study 40(2): 144–156.

Denoncour, J. and B. DeGasperis

2011 Piping plover research and management program at Crane's Beach, Ipswich, Massachusetts 2011 report. The Trustees of Reservation, Ipswich, MA. 23 pp.

Dettmers R., and K. V. Rosenberg

2000 Partners in flight bird conservation plan for the southern New England (physiographic area 09) version 1.0. Ithaca, NY. 52 pp.

Doherty, P. J.

2007 Factors affecting piping plover (*Charadrius melodus*) parental care behavior and hatching success on Long Island, New York. M.S. thesis, Hofstra University, NY.

Elias-Gerken, S. P.

Piping plover habitat suitability on central Long Island, New York barrier islands. M.S. Thesis. Virginia Polytechnic Institute and State University, Blacksburg, VA. 48 pp.

Elliott-Smith, E., and S. M. Haig

2004 Piping plover (Charadrius melodus), in Poole, A., ed., Birds of North America Online, Ithaca, New York: Cornell Lab of Ornithology. http://bna.birds.cornell.edu/bna/species/002.

Erwin, M. R.

Breeding habitat use by colonially nesting waterbirds in two mid-Atlantic US regions under different regimes of human disturbance. *Biological Conservation* 18:39–51.

Erwin R. M., J. Galli, and J. Burger

1981 Colony site dynamics and habitat use in Atlantic coast seabirds. *The Auk* 98:550–561.

Erwin, R. M., B. R. Truitt, and J. E. Jimenez

2001 Ground-nesting waterbirds and mammalian carnivores in the Virginia barrier island region: running out of options. *Journal of Coastal Research* 17:292–296.

- Executive Office of Energy and Environmental Affairs and the Adaptation Advisory Committee 2011 Massachusetts climate change adaption report. Boston, MA. 128 pp.
- Feare, C. J.
 - 2002 Influence of date and body mass at fledging on long-term survival of sooty terns *Sterna fuscata. Marine Ornithology* 30:46–47.
- Fierce, S. E.
 - 2010 Piping plover (*Charadrius melodus*) management and reproductive success on Duxbury Beach in Massachusetts: An analysis of historical data. Master of Environmental Management Project. Yale School of Forestry & Environmental Studies.
- Forgues, K.
 - The effects of off-road vehicles on migrating shorebirds at a barrier island in Maryland and Virginia. Thesis submitted to the Environmental and Life Sciences M.Sc. Program, Trent University, Petersborough, Ontario, Canada.
- Fraser, J. D., S. E. Keane, and P. A. Buckley
 - 2005 Prenesting use of intertidal habitats by piping plovers on South Monomoy Island, Massachusetts. *Journal of Wildlife Management* 69(4):1731–1736.
- Gareau, G.
 - 2010 Piping plover census form for Duxbury Beach, Duxbury, Massachusetts. Massachusetts Audubon Society. 6 pp.
 - 2011 Duxbury Beach, Duxbury, Massachusetts 2011 beach nesting bird summary report. Massachusetts Audubon Society. 46 pp.
- Garrison, T.
 - 1999 Oceanography: an invitation to marine science 3rd edition. p. 407.
- Gese, E. M., M. Bekoff, W. Andelt, L. Carbyn, and F. Knowlton
 - 2008 Canis latrans. <u>In</u>: IUCN 2011. IUCN Red List of Threatened Species. Version 2011.2. www.iucnredlist.org (downloaded on February 22, 2012).
- Gibbs, J. P.
 - 1986 Feeding ecology of nesting piping plovers in Maine. Unpublished report to Maine Chapter, The Nature Conservancy. Topsham, ME. 21 pp.
- Godfrey, P. J., S. P. Leatherman, and P. A. Buckley
 - 1978 Impact of off-road vehicles on coastal ecosystems. Pages 581–600 in American Society of Civil Engineers. Proceedings of the symposium on technical, environmental, socioeconomic, and regulatory aspects of coastal zone planning and management, San Francisco, CA, USA.
- Goldin, M. R.
 - 1993 Effects of human disturbance and off-road vehicles on piping plover reproductive success and behavior at Breezy Point, Gateway National Recreation Area, New York: Amherst, Massachusetts, University of Massachusetts, unpublished M.S. thesis. 106 pp.

- Goldin M., C. Griffin, and S. Melvin
 - 1990 Reproductive and foraging ecology, human disturbance, and management of piping plovers at Breezy Point, Gateway National Recreation Area, New York, 1989. Progress report. 58 pp.
- González, P. M., T. Piersma, and Y. Verkuil
 - Food, feeding, and refueling of red knots during northward migration at San Antonio Oeste, Río Negro, Argentina. *Journal of Field Ornithology* 67: 575–591.
- Guillemette M. and P. Brousseau
 - 2001 Does culling of predatory gulls enhance the productivity of breeding common terns? Journal of Applied Ecology 38: 1–8.
- Hadden, S. W.
 - 2001 Waterbird inventory and monitoring: report on protocol implementation and development at Cape Cod National Seashore. National Park Service, Cape Cod National Seashore, Wellfleet, MA. 66 pp.
- Harrington, B. A.
 - 1996 The flight of the red knot. W.W. Norton and Co., NY.
 - 2001 Red knot (*Calidris canutus*), the birds of North America online (A. Poole, Ed.). Ithaca: Cornell Lab of Ornithology; Retrieved from the Birds of North America Online: http://bna.birds.cornell.edu/bna/species/563 doi:10.2173/bna.563
- Harrington, B. A., P. T. Z. Antas, and F. Silva
 - 1986 Northward shorebird migration on the Atlantic Coast of southern Brazil. Vida Silvestre Neotropical 1(1): 45–54.
- Harrington, B. A., S. Loch, L. K. Niles, and K. Kalasz
 - 2010 Red Knots with Different Wintering Destinations: Differential Use of an Autumn Stopover Area. *Waterbirds*. 33:357–363.
- Hartlaub, H., N. Hobbs, P. Turner, and C. Wiitala
 - 2008 Management of the piping plover (*Charadrius melodus*) and the least tern (*Sterna antillarum*). 2008 Report. The Nature Conservancy, RI. 91 pp.
- Hatch, J. J.
 - 2002 Arctic tern (*Sterna paradisaea*). <u>In</u> *The Birds of North America*, No. 707 (A. Poole and F. Gill, eds.). The Birds of North America, Inc., Philadelphia, PA.
- Hazlitt, S. L.
 - 2002 Territory quality and reproductive success of black oystercatchers in British Columbia. *The Wilson Bulletin* 113(4): 404–409.
- Hecht, A. and S. M. Melvin
 - 2009 Population trends of Atlantic coast piping plovers, 1986–2006. Waterbirds 32: 64–72.

Hecht, A., K. Robinson, E. Osnas, J. Cohen, A. Tyre, D. Brinker, C. Davis, M. Hake, L. Johnson, E. King, A. Kocek, B. Maslo, S. Melvin, T. Pover, L Minich Zitske, D. C. Brewer, and F. Johnson

Balancing Demographic Benefits and Risks of Using Predator Exclosures on US Atlantic Coast Piping Plover Nests. A Case Study from the Structured Decision Making Workshop. December 10–13, 2013, National Conservation Training Center, Shepherdstown, WV. 32 pp.

http://training.fws.gov/courses/ALC/ALC3159/reports/final-reports/2014FR/Hecht-et-al-2014-Piping-Plover-Predator-Enclosures.pdf.

Heg, D. and M. van der Velde

2001 Effects of territory quality, food availability and sibling competition on the fledging success of oystercatchers (*Haematopus ostralegus*). *Behavioral Ecology Sociobiology* 49(2): 157–169.

Heyens, L. E.

2008 Charadrius melodus circumcinctus. Draft 2008 Ontario report by prairie piping plover recovery team for Ontario Ministry of Natural Resources, Kenora District. Unpublished document dated 1 October 2008.

Hoopes, E. M.

- 1993 Relationships between human recreation and piping plover foraging ecology and chick survival. University of Massachusetts, M.S. thesis. Amherst, MA, 106 pp.
- 1994 Breeding ecology of piping plovers nesting at Cape Cod National Seashore 1994. National Park Service, South Wellfleet, MA. 34 pp.

Hoopes, E. M., C. R. Griffin, and S. M. Melvin

1992 Relationships between human recreation and piping plover foraging ecology and chick survival. Unpublished report. University of Massachusetts, Amherst, MA. 77 pp.

Howe, M. A.

1982 Social organization in a nestling population of eastern willets (*Catoptrophorus semipalmatus*). *The Auk* 99:88–102.

laquinto, K., M. Avis, and M. Boarman

2012 Monomoy National Wildlife Refuge summary of field season activities in 2009. Monomoy National Wildlife Refuge, Chatham, MA. 99 pp.

Illinois Department of Natural Resources

Furbearer guide: raccoon. http://dnr.state.il.us/orc/wildlife/furbearers/raccoon.htm (accessed February 2012).

Ingelfinger, F.

2009a (February). Efficacy of toxicants to reduce crow predation of piping plover eggs and chicks at Crane Beach, Ipswhich, Massachusetts. The Trustees of Reservations, Ipswich, MA. 9 pp.

Ingelfinger, F.

2009b (December). Efficacy of toxicants to reduce crow predation of piping plover eggs and chicks at Crane Beach, Ipswhich, Massachusetts, summary of 2009 management activity. The Trustees of Reservations, Ipswich, MA. 11 pp.

Intergovernmental Panel on Climate Change (IPCC)

2007 Climate change 2007: the physical science basis. Contribution of working group I to the fourth assessment report of the intergovernmental panel on climate change [Solomon, S., D. Qin, M. Manning, Z. Chen, M. Marquis, K. B. Averyt, M. Tignor and H. L. Miller (eds.)], Cambridge University Press, Cambridge, United Kingdom and New York, NY, USA.

Ivan, J. S. and R. K. Murphy

2005 What preys on piping plover eggs and chicks? *Wildlife Society Bulletin* 33(1):113–119.

Jacobs, J.

1988 In Literature. Memorandum to Anne Hecht. Observations of piping plovers south of Indian River Inlet following US Army Corps of Engineers project. Biologist, US Fish and Wildlife Service, Annapolis, MD.

Jenks-Jay, N.

1982 (Winter). Chick shelters decrease avian predation in least tern colonies on Nantucket Island, MA. *Journal of Field Ornithology* 53 (1):58–60.

Jedrey, E., R. J. Harris, and E. A. Ray

2010 . Roseate terns-citizens of the world: the Canada to Cape Cod connection. *Bird Observer* 36:146–150.

Johnson, R. J.

American crows. in S. E. Hygnstrom, R. M. Timm and G. E. Larson, Eds. Prevention and control of wildlife damage. University of Nebraska Cooperative Extension Institute of Agriculture and Natural Resources, USDA APHIS Animal Damage Control, and Great Plains Agricultural Council Wildlife Committee, Lincoln, NE. pp. E33-E40.

Johnson, D. H. and A. B. Sargeant

1977 "Impact of red fox predation on the sex ratio of prairie mallards." US Fish and Wildlife Service, Wildlife Research Report 6. 56 pp.

Jones, H. W. Jr.

1939 Winter studies of skunks in Pennsylvania. Journal of Mammalogy 20:254–256.

Jones, A. and P. Vickery

1993 Report on Massachusetts grassland bird inventory – 1993. Center for Biological Diversity, Massachusetts Audubon Society, Lincoln, MA. 47 pp.

Kain, T.

1996 Plover paradise: barrier island nesting surveys. Virginia Journal of Science 47:152.

Kapitulik, N.

2011 Northeastern beach tiger beetle (*Cicindela dorsalis dorsalis*) monitoring of adults and larvae at Monomoy National Wildlife Refuge and South Beach. Report to the US Fish and Wildlife Service, New England Field Office. 10 pp.

Kearney, S. B. and R. P. Cook

2001 Status of grassland and heathlands birds at Cape Cod National Seashore. Technical Report NPS/BSO-RNR/NRTR/2002-3. National Park Service, Boston Support Office, Boston, MA.

Kempf, N. and O. Hüppop

"How aircraft affect birds in nature conservation and landscape design." *Nature and Landscaping* 30(I):17–28.

Kern, W. H. Jr.

2002 Raccoons. WEC-34. Florida Cooperative Extension Service, Institute of Food and Agricultural Sciences, University of Florida. 7 pp.

Knowlton, F. F.

1972 "Preliminary interpretations of coyote population mechanics with some management implications." *Journal of Wildlife Management* 36:369–383.

Kluft, J. M. and H. S. Ginsberg

2009 The effect of off-road vehicles on barrier beach invertebrates at Cape Cod and Fire Island National Seashores. Technical Report NPS/NER/NRTR—2009/138. National Park Service. Boston, MA. 54 pp.

Knittle, C. E., E. W. Schafer Jr., and K. A. Fagerstone.

1990 Status of compound DRC-1339 registration. Vertebr. Pest Conf. 14:311-313.

Koch, S. L., and P. W. C. Paton

2013 "Assessing Anthropogenic Disturbances to Develop Buffer Zones for Shorebirds." Journal of Wildlife Management; USDI: 10.1002/jwmg.631.

Kress, S. W.

1983 "The use of decoys, sound recordings, and gull control for re-establishing a tern colony in Maine." *Colonial Waterbirds* 6:185–196.

Kress, S. W. and C. S. Hall

2004 Tern management handbook - coastal northeastern United States and Atlantic Canada. US Department of the Interior, US Fish and Wildlife Service, Hadley, MA. 204 pp.

Kruger. T.

Zum Einfl uss von Kitesurfen auf Wasser- und Watvögel –eine Übersicht (Effects of Kitesurfing on Water- and Shorebirds – An Overview). Office of Water Management, Coastal- and Environmental Protection of Lower Saxony, Germany. Accessed online at: http://www.nlwkn.niedersachsen.de/naturschutz/veroeffentlichungen/zum-einfluss-von-kitesurfen-auf-wasser--und-watvoegel--eine-uebersicht-144577.html.

Kruse, C. D., K. F. Higgins, and B. A. VanderLee

2001 "Influence of predation on piping plover (*Charadrius melodus*) and least tern (*Sterna antillarum*), productivity along the Missouri River in South Dakota." *Canadian Field-Naturalist* 115:480–486.

Kuklinski, M. L, L. M. Houghton, and J. D. Fraser

1996 Piping plover breeding ecology on Cape Hatteras National Seashore with special reference to the effect of temperature on productivity. Department of Fisheries and Wildlife Sciences, Virginia Tech University, Blacksburg, VA. 71 pp.

- Kushlan, J. A., M. J. Steinkamp, K. C. Parsons, J. Capp, M. Acosta Cruz, M. Coulter, I. Davison, L. Discson, N. Edelson, R. Elliot, R. M. Erwin, S. Hatch, S. Kress, R. Milko, S. Miller, K. Mills, R. Paul, R. Phillips, J. E. Saliva, B. Sydeman, J. Rapp, J. Wheeler, and K. Wohl
 - 2002 "Waterbird conservation for the Americas: the North American waterbird conservation plan, version 1." *Waterbird Conservation for the Americas*, Washington, DC. 78 pp.
- Lariviere, S.
 - 2004 "Range expansion of raccoons in the Canadian prairies: review of hypotheses." *Wildlife Society Bulletin* 32: 955–963.
- Lauro, B. and J. Burger
 - 1989 "Nest-site selection of American oystercatchers (*Haematopus palliatus*) in salt marshes." *The Auk* 106:185–192.
- Lauro, B. and J. Tanacredi
 - 2002 "An examination of predatory pressures on piping plovers nesting at Breezy Point, New York." *Waterbirds* 25: 401–409.
- Loegering, J. P.
 - 1992 Piping plover breeding biology, foraging ecology and behavior on Assateague Island National Seashore, Maryland. M.S. thesis. Virginia Polytechnic Institute and State University, Blacksburg, VA.
- Loegering, J. P., J. D. Fraser, and L. L. Loegering
 1995 "Ghost crabs prey on piping plover chick." *Wilson Bulletin* 107(4):768–769.
- Lord, A., J. R. Waas, J. Innes and M. J. Whittingham
 - 2001 "Effects of human approaches to nests of northern New Zealand dotterels." *Biological Conservation* 98: 233–240.
- Mabee, T. J. and V. B. Estelle
 - 2000 "Assessing the effectiveness of predator exclosures for plovers." *Wilson Bulletin* 112(1): 14–20.
- Macdonald, D. W. and J. C. Reynolds
 - 2008 *Vulpes vulpes*. In: IUCN 2011. IUCN Red List of Threatened Species. Version 2011.2. www.iucnredlist.org (downloaded on February 22, 2012).
- MacIvor, L. H.
 - Population dynamics, breeding ecology, and management of piping plovers on outer Cape Cod, Massachusetts. M.S. thesis. University of Massachusetts, Amherst, MA. 100 pp.
- Manning, R. E.
 - 1994 Cape Cod National Seashore visitor and resident study. University of Vermont, Burlington, VT.
- Manomet Center for Conservation Sciences and Massachusetts Division of Fisheries and Wildlife 2010a Climate change and Massachusetts fish and wildlife: introduction and background. A report to the Commonwealth of Massachusetts. 19 pp.
 - 2010b Climate change and Massachusetts fish and wildlife: habitat and species vulnerability. A report to the Commonwealth of Massachusetts. 59 pp.

- 2010c "Climate change and Massachusetts fish and wildlife: habitat management." A report to the Commonwealth of Massachusetts. 23 pp.
- Martin, J., A. F. O'Connell, W. L. Kendall, M. C. Runge, T. R. Simons, A. H. Waldstein, S. A. Schulte, S. J. Converse, G. W. Smith, T. Pinion, M. Rikard, and E. F. Zipkin
 - 2010 "Optimal control of native predators." Biological Conservation 143: 1751–1758.
- Martinez, M. L., M. A. Maun, and N. P. Psuty
 - The fragility and conservation of the world's coastal dunes: geomorphological, ecological and socioeconomic perspectives; In: M. L. Martinez and N. P. Psuty (ed.). Coastal Dunes, Ecology, and Conservation. Berlin, Springer-Verlag. p. 355–367.
- Massachusetts Audubon Society
 - 2008 Characterization of disturbance to roseate and common tern flocks, southeast Massachusetts Unpublished data. 7 pp.
- Massachusetts Department of Environmental Protection
 - 2012 Protecting wetlands in Massachusetts. http://www.mass.gov/dep/water/resources/protwet.htm (accessed February 22, 2012).
- Massachusetts Department of Fish & Game and The Nature Conservancy
 - 2010 BioMap2 conserving the biodiversity of Massachusetts in a changing world. 64 pp.
 - 2014 Accessed Online at: http://www.mass.gov/eea/agencies/dfg/licensing/fishing-hunting-and-trapping-publications-.html; and http://www.mass.gov/eea/agencies/dfg/dfw/laws-regulations/
- Massachusetts Division of Fish and Wildlife (MADFW)
 - 2006 Massachusetts comprehensive wildlife conservation strategy. 791 pp.
 - 2007a Roseate tern factsheet 2 pp.
 - 2007b Common tern factsheet . 4pp.
 - 2007c Northeastern beach tiger beetles factsheet. 2 pp.
 - 2008a Least tern factsheet 4 pp.
 - 2008b Arctic tern factsheet. 2 pp.
 - 2008c Oysterleaf factsheet 2 pp.
 - 2010a Sea lyme-grass factsheet. 2pp.
 - 2010b Northern harrier factsheet. 2 pp.
 - 2010c Vesper sparrow factsheet. 2 pp.
 - 2011 Protecting staging terns in Massachusetts: regulatory framework and information needs. Unpublished document. 3 pp.

- 2015 Roseate terns *Sterna dougallii*. http://www.mass.gov/eea/docs/dfg/nhesp/species-and-conservation/nhfacts/roseate-tern.pdf.
- Massachusetts Office of Labor and Workforce Development
 - 2012a Long-term industry projections for Cape and islands. http://lmi2.detma.org/Lmi/Industry_Projection.asp (accessed January 5, 2012).
 - 2012b Short term industry projections for Cape and islands. http://lmi2.detma.org/Lmi/Industry Projection ST.asp (accessed January 5, 2012).
 - 2015 Labor Market Information, Labor Force and Unemployment data for Barnstable County, Dec. 2013 to Dec. 2014. http://lmi2.detma.org/lmi/lmi_town.asp.
- Massachusetts Office of the Secretary of the Commonwealth Census Liaison
 - 2012 Massachusetts 2010 census. http://www.sec.state.ma.us/census/barnstable.htm (accessed January 5, 2012).
- Maun, M. A.
 - 2009 *The Biology of Coastal Sand Dunes*. Oxford University Press. Oxford, United Kingdom. 280 pp.
- Maxson, S. J.
 - 2000 "Interspecific interactions of breeding piping plovers: conservation implications." Waterbirds: The International Journal of Waterbird Biology 23(2): 270-276.
- Maxson, S. J. and K. V. Haws
 - 2000 "Population studies of piping plover at Lake of the Woods, Minnesota: 19 year history of a declining population." *Waterbirds* 23: 475–481.
- Mayer, P. M.
 - 1991 Conservation biology of piping plovers in the Northern Great Plains. M.S. thesis. University of Missouri. Columbia, MO.
- McGowan, C. P.
 - 2004 Factors affecting nesting success of American oystercatchers (*Haematopus palliatus*) in North Carolina. Unpublished M.Sc. thesis, North Carolina State University, Raleigh, NC. 89 pp.
- McGowan, C. P., T. R. Simons, W. Golder, and J. Cordes
 - 2005 "A comparison of American oystercatcher reproductive success on barrier beach and river island habitats in coastal North Carolina." *Waterbirds* 28:150–155.
- McGowan, C. P., and T. R. Simons
 - 2006 "Effects of human recreation on the incubation behavior of American oystercatchers." Wilson Journal of Ornithology 118:485–493.
- Melvin, S. M., and C. S. Mostello
 - Summary of 2002 Massachusetts piping plover census data. Massachusetts Division of Fisheries and Wildlife, Westborough, MA. 21 pp.
 - 2007 Summary of 2006 Massachusetts piping plover census data. Massachusetts Division of Fisheries and Wildlife, Westborough, MA.

- Melvin, S. M., and J. P. Gibbs
 - 1996 Viability analysis for the Atlantic Coast population of piping plovers. Pages 175–186 in Piping Plover (*Charadrius melodus*) Atlantic Coast Population: Revised Recovery Plan. U. S. Fish and Wildlife Service, Hadley, MA.
- Melvin, S. M., A. Hecht, and C. R. Griffin
 - 1994 "Piping plover moralities caused by off-road vehicles on Atlantic coast beaches." Wildlife Society Bulletin 22: 409–414.
- Melvin, S. M., L. H. Macivor, and C. R. Griffin
 - 1992 "Predator exclosures: A technique to reduce predation of piping plover nests." Wildlife Society Bulletin 20: 143-148.
- Meyers, J. M.
 - 2005 Management, monitoring and protection protocols for the American Oystercatcher (*Haematopus palliatus*) at Cape Hatteras National Seashore, North Carolina. US Geological Survey report to the National Park Service.
- Mid-Atlantic/New England Maritime Regional Working Group (MANEM)
 - 2006 Mid-Atlantic/New England maritime waterbird conservation plan, species profiles. http://www.waterbirdconservation.org/pdfs/regional/manem_binder_appendix_1b.pdf (accessed December 31, 2012).
- Minsky, D.
 - 1977 Report of the Tern Warden, North District. Unpublished report submitted to Cape Cod National Seashore, South Wellfleet, MA.
 - 1980 "Preventing fox predation at a least tern colony with an electric fence." *Journal of Field Ornithology* 51(2):180–181.
- Monz, C.A., E.A. Young and Y-F Leung.
 - 2005 Monitoring the impacts of visitors to shorebird populations in the NPS coastal and barrier island network areas. Proceedings of the 2004 Northeastern Recreation Research Symposium. Gen. Tech. Rep. NE-326. Newtown Square, PA: U.S. Department of Agriculture, Forest Service, Northeastern Research Station. 422 pp. Accessed online at: http://www.fs.fed.us/ne/newtown_square/publications/technical_reports/pdfs/2005/32 6papers/monz326.pdf.
- Morrison. G. R. I., K. R. Ross, and L. J. Niles
 - n.d. "Declines in Wintering Populations of Red Knot in Southern South America." *The Condor* 106(1): 60–70.
- Mostello, C. S.
 - Inventory of terns, laughing gulls, and black skimmers nesting in Massachusetts in 2006. Massachusetts Division of Fisheries and Wildlife Natural Heritage and Endangered Species Program, Westborough, MA. 16 pp.
 - 2008 Inventory of terns, laughing gulls, and black skimmers nesting in Massachusetts in 2007. Massachusetts Division of Fisheries and Wildlife Natural Heritage and Endangered Species Program, Westborough, MA. 16 pp.

- 2009 Inventory of terns, laughing gulls, and black skimmers nesting in Massachusetts in 2008. Massachusetts Division of Fisheries and Wildlife Natural Heritage and Endangered Species Program, Westborough, MA. 16 pp.
- 2013 Inventory of terns, laughing gulls, and black skimmers nesting in Massachusetts in 2009. Massachusetts Division of Fisheries and Wildlife Natural Heritage and Endangered Species Program.
- Mostello, C. S., and S. M. Melvin
 - 2002 Summary of 2001 Massachusetts piping plover census data. Massachusetts Division of Fisheries and Wildlife, Westborough, MA.
- Mostello C. S., Nisbet, I. C., Oswald S. A., and J. W. Fox.
 - 2014 Non-breeding season movements of six North American roseate terns *Sterna dougallii* tracked with geolocators. SEABIRD 27 (2014): 1–21.
- Muller, X.
 - 2001 "Surfcasters and off-road vehicle use at Cape Cod National Seashore: an ethnographic report." National Park Service, Cape Cod National Seashore, Wellfleet, MA.
- Murphy, S. P.
 - 2010 Population dynamics of the American oystercatcher (*Haematopus palliates*) near the northern limit of its range. Doctorate dissertation. The City University of New York. 147 pp.
- Murphy, R. K., I. M. G. Michaud, D. R. C. Prescott, J. S. Ivan, B. J. Anderson, and M. L. French-Pombier
 - 2003 "Predation on adult piping plovers at predator exclosure cages." *Waterbirds* 26:150–155.

National Audubon Society

2010 The Christmas bird count historical results [online]. http://www.christmasbirdcount.org (accessed March 22, 2011).

National Park Service (NPS)

- 1985 Off-road Vehicle Management Plan, Cape Cod National Seashore, Wellfleet, MA.
- 1997a Environmental assessment for the proposed rule for off-road vehicle use at Cape Cod National Seashore. Wellfleet, MA.
- 1997b 1997 Finding of no significant impact, environmental assessment for the proposed rule for off-road vehicle use at Cape Cod National Seashore. Wellfleet, MA. 4 pp.
- 1998 General management plan, Cape Cod National Seashore. Wellfleet, MA.
- 2001a Director's Order #12: *Handbook for Environmental Impact Analysis*. US Department of the Interior, National Park Service, Washington, DC. 127 pp.
- 2001b Management and monitoring of the piping plover (*Charadrius melodus*) at Assateague Island National Seashore, Berlin, MD.

- 2006 *Management Policies 2006*: the guide to managing the National Park System. US Department of the Interior, National Park Service, Washington, DC. 274 pp.
- 2007a Environmental assessment: options for managing ORV access Cape Cod National Seashore. Wellfleet, MA.
- 2007b Finding of no significant impact and alternative selection for options for managing ORV Access. Cape Cod National Seashore. Wellfleet, MA.
- 2007c Finding of no significant impact, proposed update of the 1992 management plan for the threatened piping plover. Gateway National Recreation Area, Sandy Hook Unit, NJ. 13 pp.
- 2010a Cape Hatteras National Seashore off-road vehicle management plan final environmental impact statement. National Park Service, Cape Hatteras National Seashore, Manteo, NC.
- 2010b Climate Friendly Parks Cape Cod National Seashore Action Plan. Wellfleet, MA. 46 pp.
- 2010c Public use statistics for Cape Cod National Seashore. National Park Service, Public Use Statistics Office. http://www.nature.nps.gov/stats/viewReport.cfm.
- 2010d Cape Cod National Seashore 2009 visitor survey card data report. Report prepared by the University of Idaho Park Studies Unit for the National Park Service, Department of the Interior http://psu.uidaho.edu/files/vsc/reports/vsc.CACO809.pdf
- 2011 Director's Order 12: Conservation Planning, Environmental Impact Analysis, and Decision-making. US Department of the Interior, National Park Service, Washington, D.C. http://www.nps.gov/policy/DOrders/DOrder12.html.
- 2012 Cape Cod National Seashore Superintendent's Compendium. Wellfleet, MA. 25 pp.
- 2013 Cape Cod National Seashore 2013 Shorebird Monitoring and Management Report. Wellfleet, MA. 69 pp.
- 2013 Cape Cod National Seashore Off-Road Vehicle Activity Report. Wellfleet, MA. 17 pp.
- 2014 Cape Cod National Seashore Off-Road Vehicle Activity Report. Wellfleet, MA. 17 pp.
- 2014 Cape Cod National Seashore. Accessed Online at: http://www.nps.gov/caco/learn/nature/mammals.htm
- 2014 NPSpecies Database. NPS, Integrated Resource Management Applications. Accessed Online at: http://science.nature.nps.gov/im/inventory/spplists/index.cfm
- 2014 Shorebird Monitoring and Management, Cape Cod National Seashore Annual Report. Wellfleet, MA.
- 2014 Cape Cod National Seashore monthly public use report for June, July, and August 2014. Accessed online at: https://irma.nps.gov/Stats/SSRSReports/Park%20Specific%20Reports/Monthly%20Public%20Use?Park=CACO.

- 2015 NEPA Handbook. Accessed online at: https://www.nps.gov/subjects/nepa/upload/NPS NEPAHandbook Final 508.pdf.
- NatureServe Explorer
 - 2014 An Online Encyclopedia of Life. Accessed online at: http://explorer.natureserve.org/servlet/NatureServe?searchSciOrCommonName=Lar us&x=12&y=8
- Neuman, K. K., G. W. Page, L. E. Stenzel, J. C. Warriner, and J. S. Warriner 2004 Effect of mammalian predator management on snowy plover breeding success. *Waterbirds* 27(3):257–376.
- Niles, L., H. Sitters, A. Dey, and Red Knot Status Assessment Group

 2010 Red knot conservation plan for the western hemisphere (*Calidris canutus*), version

 1.1. Manomet Center for Conservation Sciences, Manomet, MA, USA. 173 pp.
- Nisbet, I. C. T.
 1976 Early stages in postfledging dispersal of common terns. Bird-Banding 47: 163–164.
- Nol, E.

 1989 "Food supply and reproductive performance of the American oystercatcher in Virginia." *Condor* 91: 429–435.
- Nol, E., and R. C. Humphrey

 1994 American oystercatcher (*Haematopus palliates*), <u>In</u> Poole, A., and Gill, F., eds.,
 Philadelphia, PA, *The Birds of North America*, no. 82. The Academy of Natural
 Sciences, Philadelphia, Pennsylvania, and American Ornithologists' Union,
 Washington, D.C., http://bna.birds.cornell.edu/bna/species/82/articles/introduction
 (accessed December 10, 2009).
- Nol, E, B. Truitt, D. Allen, B. Winn, and T. Murphy
 2000 A survey of wintering American oystercatchers from Georgia to Virginia, USA, 1999.

 International Wader Study Group Bulletin 93: 46–50.
- Novick, J. S.
 1996 An analysis of human recreational impacts on the reproductive success of American oystercatchers (*Haematopus palliatus*). Cape Lookout National Seashore, North Carolina. M.S. thesis, Duke University, Durham, NC.
- Palmer, R. S.

 1967 Species accounts. Pp 143-167 <u>In</u> G. D. Stout, ed., *The Shorebirds of North America*. Viking Press, New York, NY.
- Parshall, T., D. R. Foster, E. Faison, D. MacDonald, and B. C. S. Hansen
 2003 "Long-term history of vegetation and fire in pitch pine-oak forests on Cape Cod, MA." *Ecology* 84: 736-748.
- Patterson, M. E., J. D. Fraser, and J. W. Roggenbuck
 1990 "Piping plover ecology, management, and research needs." *Virginia Journal of Science* 41(4A): 419–426.

1991 "Factors affecting piping plover productivity on Assateague Island." *Journal of Wildlife Management* 55: 525–531.

Pau, Nancy, and Erik Shaffer

2014 Enhancing Piping Plover Management at Plum Island, Massachusetts post-Bouchard Barge 120 oil spill, Piping Plover Grant Narrative.

Pfister, C., B. A. Harrington, and M. Lavine

1992 "The impact of human disturbance on shorebirds at a migration staging area." Biological Conservation 60: 115–126.

Piersma, T., R. Hoekstra, A. Dekinga, A. Koolhaas, P. Wolf, P. Battley, and P. Wiersma 1993 "Scale and intensity of intertidal habitat use by knots *Calidris canutus* in the western

Wadden Sea in relation to food, friends and foes." *Netherlands Journal of Sea Research* 31(4): 331–357.

Prater, A. J.

1972 "The ecology of Morecambe Bay. III. The food and feeding habits of knot (*Calidris canutus*) in Morecambe Bay." *Journal of Applied Ecology* 9:179–194.

Rasmussen, K.

2008 progress report submitted to the national piping plover recovery team. Saskatchewan Watershed Authority. Unpublished document.

Rees, J. D., J. K. Webb, S. Crowther, and M. Letnic.

2015 Carrion subsidies provided by fishermen increase predation of beach-nesting bird nests by facultative scavengers. *Animal Conservation* 18 (2015) 44-49.

Reid, F. and K. Helgen

2008 Mephitis mephitis. In: IUCN 2011. IUCN Red List of Threatened Species. Version 2011.2. www.iucnredlist.org. Downloaded on February 19, 2012.

Rich, T. D., C. J. Beardmore, H. Berlanga, P. J. Blancher, M. S. W. Bradstreet, G. S. Butcher,

D. W. Demarest, E. H. Dunn, W. C. Hunter, E. E. Inigo-Elias, J. A. Kennedy, A. M. Martell,

A. O. Panjabi, D. N. Pahsley, K. V. Rosenberg, C. M. Rustay, J. S. Wendt, and T. C. Will

2004 Partners in flight North American landbird conservation plan. Cornell Lab of Ornithology. Ithaca, NY. 84 pp.

Riley, S. P., D. J. Hadidian, and D. A. Manski

1998 "Population density, survival, and rabies in raccoons in an urban national park." Canadian Journal of Zoology 76: 1153–1164.

Rimmer, D. W. and R. D. Deblinger

1992 "Use of fencing to limit terrestrial predator movements into least tern colonies." *Colonial Waterbirds* 15(2): 226–229.

Robbins, C. S. and E. A. T. Blom

1996 Atlas of the breeding birds of Maryland and the District of Columbia. University of Pittsburgh Press, Pittsburgh, PA. 479 pp.

Rodgers, J. A.

- 1987 "On the antipredator advantages of coloniality: a word of caution." *Wilson Bulletin* 99: 269–271.
- Rodgers, J. A., and H. T. Smith
 - 1995 "Set-back distances to protect nesting bird colonies from human disturbance in Florida." *Conservation Biology* 9: 89–99.
- Rodgers, J. A., Jr. and S. T. Schwikert
 - 2002 "Buffer-zone distances to protect foraging and loafing waterbirds from disturbances by personal watercraft and outboard-powered boats." *Conservation Biology* 161(1): 216–224.
- Rounds, R. A., R. M. Erwin, and J. H. Porter
 - 2004 "Nest-site selection and hatching success of waterbirds in coastal Virginia: some results of habitat manipulation." *Journal of Field Ornithology* 75: 317–329.
- Sabine, J. B.
 - 2005 Effects of human activity and predation on breeding American oystercatchers. Thesis, University of Georgia, Athens, GA.
- Sabine, J. B., J. M. Meyers, and S. H. Schweitzer
 - 2005 "A simple, inexpensive video camera setup for the study of avian nest activity." *Journal of Field Ornithology* 76 (3): 293–297.
- Sadoti, G., and A. Jones
 - 2005 Results of 2005 surveys of selected breeding grassland bird sites in Massachusetts and an analysis of changes in breeding grassland bird populations at selected sites in Massachusetts, 1993–2005. Final report to the Charles Blake Fund of the Nuttall Ornithological Club. Massachusetts Audubon Society, Lincoln, MA.
- Sauer, J. R., J. E. Hines, and J. Fallon
 - 2008 The North American Breeding Bird Survey, Results and Analysis 1966–2007. Version 5.15.2008. US Geological Service, Patuxent Wildlife Research Center, Laurel, MD.
- Schafer Jr., E. W.
 - 1981 Bird control chemicals nature, modes of action, and toxicity. Pages 129-139 in CRC handbook of pest management in agriculture. Vol. 3. CRC Press, Cleveland, OH.
- Schauroth C. and P. H. Becker
 - 2008 Post-fledging body mass increase in common terns Sterna hirundo: influence of age, sex and year. Ibis 150: 50–58.
- Schulte, S. A. and S. Brown
 - 2003 American oystercatcher research and productivity monitoring on Monomoy National Wildlife Refuge. Unpublished annual report. US Fish and Wildlife Service, Eastern Massachusetts Refuge Complex, Region 4.
- Schulte, S., S. Brown, D. Reynolds, and the American Oystercatcher Working Group
 2010 Version 2.1. American oystercatcher conservation action plan for the United States
 Atlantic and Gulf coasts. 45 pp.
- Schwarzman, B.

- 2002 The Nature of Cape Cod. University Press of New England. 448 pp.
- Seidensticker, J., M. A. O'Connel, and A. J. T. Hohnsingh
 - 1987 Virginia opossum. pp 246–263 <u>In M. Novak, J. A. Baker, M. E. Obbard, B. Mallock, eds., Wild furbearer management and conservation in North America. Ministry of Natural Resources, Ontario, Canada. 1150 pp.</u>
- Seymour, A. S., S. Harris, and P. C. L. White
 - 2004 Potential effects of reserve size on incidental nest predation by red foxes *Vulpes vulpes*. Ecological Modeling 175: 101–114.
- Shaffer, E.
 - 2010 Management of predators at Ninigret National Wildlife Refuge, Charlestown, Rhode Island to benefit breeding coastal waterbirds March 2010–May 2010 summary report. 4 pp.
 - 2011 Management of predators at Ninigret National Wildlife Refuge, Charlestown, Rhode Island to benefit breeding coastal waterbirds March 2011–July 2011 summary report. 5 pp.
- Simons, T. R., S. Schulte, J. Cordes, M. Lyons, and W. Golder
 - 2004 American oystercatcher (*Haemaotpus paliatus*) research and monitoring in North Carolina. Raleigh, North Carolina, Annual report, North Carolina Cooperative Fish and Wildlife Research Unit, Department of Zoology, North Carolina State University.
- Slate, D.
 - 1980 A study of New Jersey raccoon populations—determination of the densities, dynamics and incidence of disease in raccoon populations in New Jersey. New Jersey Division of Fish and Wildlife, Pittman-Robertson Project W-52-R-8, Final Rep. 67 pp.
- Smith, S. M.
 - 2006 Dune vegetation monitoring 2005. National Park Service, Cape Cod National Seashore. Wellfleet, MA. 35 pp.
- Smith, S. M., and M. Hanley
 - Dune slack wetlands of Cape Cod National Seashore, Massachusetts. National Park Service Report, Cape Cod National Seashore. Wellfleet, MA. 37 pp.
- Smith. R.
 - The Effect of Kite Surfing on Wader Roosts at West Kirby, Dee Estuary, (Dee Estuary Voluntary Warden). http://www.deeestuary.co.uk/decgks.htm.
- Sneddon, L. A., R. E. Zaremba, and M. Adams
 - 2010 Vegetation classification and mapping at Cape Cod National Seashore, Massachusetts. Natural Resources Technical Report NPS/NER/NRTR—2010/147. National Park Service. Philadelphia, PA.
- Sovada, M. A., A. B. Sargeant, and J. W. Grier
 - 1995 "Differential effect of coyotes and red foxes on duck nest success." *Journal of Wildlife Management* 59: 1–9.
- Spendelow, J. A., J. D. Nichols, J. E. Hines, J. D. Lebreton, and R. Pradel

- 2002 "Modeling postfledging survival and age-specific breeding probabilities in species with delayed maturity: a case study of roseate terns at Falkner Island, CT." *Journal of Applied Statistics* 29: 385–405.
- Steinen, E. W. M., and A. Brenninkmeijer
 - Variation in growth in sandwich tern chicks *Sterna sandvicensis* and the consequences for pre- and post-fledging mortality. Ibis 144: 567–576.
- Stout, I. J., and D. E. Sonenshine
 - 1974 "A striped skunk population in Virginia, 1963–1969." *Chesapeake Science* 15: 140–145.
- Strauss, E. G.
 - 1990 Reproductive success, life history patterns, and behavioral variation in a population of piping plovers subjected to human disturbance. Medford, MA, Tufts University, unpublished PhD dissertation. 143 pp.
- Streeter, J. A.
 - 2009 Management of predators on Plymouth Long Beach, Plymouth, Massachusetts to benefit breeding coastal waterbirds, March 2009 to May 2009 summary report. US Department of Agriculture, Animal and Plant Health Inspection Services Wildlife Services, Amherst, MA.
- Stynes, D. J.
 - 2011 Economic benefits to local communities from national park visitation and payroll, 2010. Natural Resource Report NPS/NRSS/EQD/NRR—2011/481. National Park Service. Fort Collins, CO. 52 pp.
- Sullivan, B. D. and J. J. Dinsmore
 - 1990 "Factors affecting egg predation by American crows." *Journal of Wildlife Management* 54: 433–437.
- Swain, P. C. and J. B. Kearsley
 - 2001 Classification of the natural communities of Massachusetts. version 1.3. Natural Heritage & Endangered Species Program, Division of Fisheries & Wildlife. Westborough, MA. http://www.mass.gov/dfwele/dfw/nhesp/natural_communities/natural_community_classification.htm (accessed October 2011).
- Tapper, S. C., G. R. Potts, and M. H. Brockless
 - The effect of an experimental reduction in predation pressure on the breeding success and population density of grey partridges *Perdix perdix*. *Journal of Applied Ecology* 33: 965–978.
- Thompson, W. and F. Ingelfinger
 - 2009 Piping plover research and management program at Crane's Beach, Ipswich, Massachusetts 2009 report. The Trustees of Reservation, Ipswich, MA. 21 pp.
- Thompson, B. C., J. A. Jackson, J. Burger, L. A. Hill, E. M. Kirsch, and J. L. Atwood 1997 "Least tern." *The Birds of North America*. p. 290.
- Trull, P.

- 2002 Coyotes in the Neighborhood: An Informational Guide to the Habits and Life History of the Eastern Coyote. Shank Panter Publishing Company, North Eastham.
- Trull, P., S. Hecker, M. J. Watson, and I. C. T. Nisbet
 - 1999 "Staging of roseate terns *Sterna dougalli* in the post-breeding period around Cape Cod, Massachusetts USA." *Atlantic Seabird* 1(4): 145.

Tsipoura, N. and J. Burger

1999 "Shorebird diet during spring migration stopover on Delaware Bay." *The Condor* 101: 633–644.

US Army Corps of Engineers (USACE)

2009 2008 annual report; biological opinion on the operation of the Missouri River main stem system, operation and maintenance of the Missouri River bank stabilization and navigation project, and operation of the Kansas River reservoir system.

US Census Bureau

- 2014a Profile of General Population and Housing Characteristics: 2010 2010 Demographic Profile Data: DP-1. Downloaded March 2, 2015.
- 2014b 2012 County Business Patterns. Interactive online database and report. http://censtats.census.gov/cgi-bin/cbpnaic/cbpsect.pl (selecting Massachusetts and Barnstable County as search criteria). Released May 2014. Downloaded March 2, 2015.

US Department of Agriculture (USDA)

- 1997 Animal and Plant Health Inspection Service, Wildlife Services, Animal Damage Control Program. 1997 (revised). Final Environmental Impact Statement. Riverdale, MD.
- Animal and Plant Health Inspection Service, Wildlife Services. 2003. Environmental assessment, reducing bird damage through an integrated wildlife damage management program in the State of New Jersey. Pittstown, NJ. 113 pp.
- 2004 Environmental assessment, reducing mammal damage through an integrated wildlife damage management program in the State of New Jersey. Pittstown, NJ. 107 pp.
- Final environmental assessment for the management of predation losses to native bird populations on the barrier islands and coastal areas of the Commonwealth of Virginia. Mosley, VA. 132 pp.
- 2006 Management of predators on Plymouth Long Beach, Plymouth, Massachusetts to benefit breeding coastal waterbirds, January 2006–July 2006. Report to Goldenrod Foundation and Massachusetts Division of Fisheries and Wildlife. Amherst, MA. 5 pp.
- 2007 Reducing the effects of predation on nesting piping plovers and least terns at selected beaches in southern Maine, 2007 final report. Maine.
- 2008 Reducing the effects of predation on nesting piping plovers and least terns at selected beaches in southern Maine, 2008 final report. Maine. 14 pp.
- 2009a Reducing the effects of predation on nesting piping plovers and least terns at selected beaches in southern Maine, 2009 final report. Maine, 14 pp.

- 2009b Supplement to the environmental assessment: reducing bird damage through an integrated wildlife damage management program in the State of New Jersey. Pittstown, NJ. 67 pp.
- 2010a Environmental assessment, reducing gull damage in the Commonwealth of Massachusetts. Amherst, MA. 138 pp.
- 2010b Environmental assessment, reducing gull damage through an integrated wildlife management program in the state of Maine. Augusta, ME. 109 pp.
- 2010c Letter from USDA, APHIS, Wildlife Services, 463 West Street, Amherst, MA 01002, to Concerned Residents of Massachusetts, dated February 18, 2010, regarding the use of DRC-1339.
- 2011a Environmental assessment, management of predation losses to threatened and endangered species populations in the commonwealth of Massachusetts. Amherst, MA. 155 pp. Accessed online at: http://www.aphis.usda.gov/regulations/pdfs/nepa/MA Nest Predator EA(draft).pdf.
- 2011b Reducing the effects of predation on nesting piping plovers and least terns at selected beaches in southern Maine, 2010 final report. Wildlife Services, ME. 16 pp.
- 2011c Supplement to the environmental assessment: reducing mammal damage through an integrated wildlife damage management program in the State of New Jersey. Pittstown, NJ. 56 pp.
- 2013 Management of predators at Duxbury Beach Reservation Duxbury, Massachusetts for the enhancement and protection of threatened and endangered shore nesting birds, March 2013 to May 2013 Summary Report. Amherst, MA. 3 pp.
- 2015a Animal and Plant Health Inspection Service, Wildlife Services. Reports and Publications. PDR G Information: Animals Dispersed/Killed or Euthanized/Freed. Table G. Animals Taken by Wildlife Services FY 2014 (Massachusetts). Accessed Online at: http://www.aphis.usda.gov/wps/portal/aphis/ourfocus/wildlifedamage/.
- 2015b Environmental Assessment: Mammal Damage Management in the Commonwealth of Massachusetts. Accessed at https://www.aphis.usda.gov/wildlife_damage/downloads/nepa/2015%20EA_Mammal %20Damage%20Management%20in%20Massachusetts.pdf.
- US Department of the Interior (USDI)
 - 1998 Cape Cod National Seashore; Off-Road Vehicle Use, National Park Service. *Federal Register* 63(36): 9143–9149.
- US Department of the Interior and US Department of Commerce, US Census Bureau 2001 2001 National survey of fishing, hunting, and wildlife-associated recreation Massachusetts. 86 pp.
 - 2011 National survey of fishing, hunting, and wildlife-associated recreation Massachusetts. 12 pp.

- US Fish and Wildlife Service (USFWS)
 - 1994a Guidelines for managing recreational activities in piping plover breeding habitat on the US Atlantic Coast to avoid take under Section 9 of the Endangered Species Act. Hadley, MA. 15 pp.
 - 1994b Northeastern beach tiger beetle (*Cicindela dorsalis dorsalis*) recovery plan. Hadley, MA. 60 pp.
 - 1996 Piping plover (*Charadrius melodus*), Atlantic Coast population, revised recovery plan. Hadley, MA. 236 pp.
 - 1998 Roseate tern (*Sterna dougallii*) Northeastern population recovery plan first update. Hadley, MA. 82 pp.
 - 2005 Red knot (Calidris canutus rufa). Hadley, MA. 2pp.
 - 2006 Wildlife watching trends: 1991–2006 a reference report. Addendum to the 2006 national survey of fishing, hunting, and wildlife-associated recreation. Report 2006-3. 96 pp.
 - 2007a Status of the red knot (*Calidris canutus rufa*) in the Western Hemisphere. Pleasantville, NJ. 287 pp.
 - 2007b Chincoteague National Wildlife Refuge, 2007 annual piping plover and beach nesting bird report. Chincoteague, VA.
 - 2007c The Atlantic coast piping plover. Hadley, MA. 2pp.
 - 2008a Birds of conservation concern 2008. US Fish and Wildlife Service, Division of Migratory Bird Management. Arlington, VA. 85 pp.
 - 2008b Conservation of piping plovers in the U.S. alkali lakes core area. 2008 field season summary report. Unpublished document.
 - 2009a Piping Plover (*Charadrius melodus*), five-year review evaluation and summary. Hadley, Massachusetts and East Lansing, MI. 214 pp.
 - 2009b Northeastern beach tiger beetle (*Cicindela dorsalis dorsalis*) five-year review evaluation and summary. Gloucester, VA. 22 pp.
 - 2010 Caribbean roseate tern and North Atlantic roseate tern (Sterna dougallii dougallii) 5-year review: summary and evaluation. US Fish and Wildlife Service, Southeast Region Caribbean Ecological Services Field Office, Boquerón, Puerto Rico and Northeast Region New England Field Office, Concord, NH. 148 pp.
 - 2011a Abundance and productivity estimates: Atlantic Coast piping plover population, 1986–2009. Sudbury, MA. 4 pp.
 - 2011b National Survey of Fishing, Hunting, and Wildlife-Associated Recreation Bait Massachusetts FHW/11-MA (RV) Revised December 2013. Downloaded March 4, 2015. https://www.census.gov/prod/2013pubs/fhw11-ma.pdf

- 2012 Comprehensive conservation strategy for the piping plover (*Charadrius melodus*) in its coastal migration and wintering range in the continental United States. Accessed online at: https://www.fws.gov/northeast/pipingplover/pdf/CCSpiplNoApp2012.pdf.
- 2014 Monomoy National Wildlife Refuge. 2014. Draft Comprehensive Conservation Plan and EIS; Appendix J. Predator and Competitor Management Plan for MNWR. Accessed Online at: http://www.fws.gov/northeast/planning/Monomoy/pdf/Volume1/10w_Entire_Documen t (5312KB).pdf.
- 2015 Abundance ProductivityTable_1986_to_2014_Final_and_2015_Preliminary.

 Accessed on line at:

 https://www.fws.gov/northeast/pipingplover/pdf/AbundanceProductivityTable_1986_t
 o 2014 Final and 2015 Preliminary.pdf.
- 2016 Estimated abundance of Atlantic Coast piping plovers 1986–2014 and preliminary 2015 estimates. Accessed Online at: https://www.fws.gov/northeast/pipingplover/pdf/AbundanceProductivityTable_1986_t o 2014 Final and 2015 Preliminary.pdf.
- Verbeek, N. A., and C. Caffrey
 - American crow (*Corvus brachyrhynchos*), The Birds of North America Online (A. Poole, Ed.). Ithaca: Cornell Lab of Ornithology; Retrieved from the Birds of North America Online. http://bna.birds.cornell.edu/bna/species/647.
- Verts, B. J.

 1967 *The Biology of the Striped Skunk*. University of Illinois Press, Urbana, IL. 218 pp.
- Voigt, D. R., and B. D. Earle
 1983 "Avoidance of coyotes by red fox families." *Journal of Wildlife Management*. 47(3): 852–857.
- Voigt, D. R. and D. W. Macdonald

 1984 Variation in the spatial and social behavior of the red fox, *Vulpes vulpes*. Acta
 Zoologica Fennica 171: 261-265.
- Vooren, C. M., and A. Chiaradia
 1990 "Seasonal abundance and behaviour of coastal birds on Cassino Beach, Brazil."

 Ornitologia Neotropical 1: 9-24.
- Watts, B. D., and D. S. Bradshaw
 1995 "Ghost crabs prey on piping plover eggs." *The Wilson Bulletin* 107: 767–768.
- Way, J. G.
 2001 The Eastern coyote: documenting the habits of one of Cape Cod's newest residents.

Conservation Perspectives, the online journal of the New England Chapter of the Society for Conservation Biology

2007 http://www.nescb.org/epublications/spring2001/coyotes.html. 5 pp. Weston, M.A. and M.A. Elgar. 2007. Responses of incubating hooded plovers (*Thinornis rubricollis*) to disturbance. *Journal of Coastal Research* 23: 569–576.

Wheeler, N. R.

1979 Effects of off-road vehicles on the infauna of Hatches Harbor, Cape Cod National Seashore. Unpublished report from the Environmental Institute, University of Massachusetts, Amherst, MA.

Wilke, A. L. and B. D. Watts

2004 American oystercatcher productivity monitoring, breeding survey and banding in Virginia 2004 report. Center for Conservation Biology Technical Report Series. CCBTR-04-09. College of William and Mary, Williamsburg, VA. 26 pp.

Wolcott, D. L. and T. G. Wolcott

High mortality of piping plovers on beaches with abundant ghost crabs: correlation, not causation. The Wilson Bulletin 111: 321-329. Zdravkovic, M. G. and M. M. Durkin. 2011. Abundance, distribution and habitat use of nonbreeding piping plovers and other imperiled coastal birds in the Lower Laguna Madre of Texas, submitted to US Fish and Wildlife Service and National Fish and Wildlife Foundation by Coastal Bird Conservation/Conservian, Big Pine Key, Florida.

Zeigler, J. M., S. D. Tuttle, G. S. Giese, and H. J. Tesha

The age and development of the Provincelands Hook, outer Cape Cod, Massachusetts. Limnology and Oceanography 10: 298–311.

Zonick, C. A.

The winter ecology of the piping plover (*Charadrius melodus*) along the Texas Gulf Coast. PhD Dissertation. University of Missouri, Columbia, MO.

Zwarts, L., and A. M. Blomert

1992 Why knot Calidris canutus take medium-sized *Macoma balthica* when six prey species are available? Marine Ecology Progress Series 83: 113-128.

PERSONAL COMMUNICATION

Avery, Michael

2016 APHIS-WS, Project Leader of the National Wildlife Research Center's Florida Field Station in Gainesville, FL.

Clifford, B.

2012 Biological Technician. New Hampshire Fish and Game. Concord, NH.

Conlee, L.

2014 Furbearer and Black Bear Project Leader, Massachusetts Division of Fish and Wildlife. Westborough, MA.

Cozine, T.

2012 Wildlife Biologist. US Department of Agriculture, Animal and Plant Health Inspection Service, Wildlife Services. Amherst, MA.

Cozine. T.

2014 Wildlife Biologist. US Department of Agriculture, Animal and Plant Health Inspection Service, Wildlife Services. Amherst, MA.

DeGasperis, B.

2011 Coastal Ecologist. The Trustees of Reservations. Sharon, MA.

DeGasperis, B.

2012 Coastal Ecologist. The Trustees of Reservations. Sharon, MA.

Hake. M.

2014 Natural Resource Management Specialist. National Park Service, Cape Cod National Seashore, Wellfleet, MA.

laquinto, K.

2012 Wildlife Biologist. US Fish and Wildlife Service, Monomoy National Wildlife Refuge. Chatham, MA.

laquinto, K.

2014 Wildlife Biologist. US Fish and Wildlife Service, Monomoy National Wildlife Refuge. Chatham, MA.

Jedrey, E.

2009 Assistant Director. Massachusetts Audubon Society, Coastal Waterbird Program. Cummaquid, MA.

2010 Assistant Director. Massachusetts Audubon Society, Coastal Waterbird Program. Cummaquid, Massachusetts.

2011 Assistant Director. Massachusetts Audubon Society, Coastal Waterbird Program. Cummaquid, Massachusetts.

Johnson, L.

2014 Director/Wildlife Biologist, BiodiversityWorks, Edgartown, http://biodiversityworksmv.org/.

Jones, K.

2009 Natural Resource Management Specialist (now former). National Park Service, Cape Cod National Seashore. Wellfleet, MA.

2010 Natural Resource Management Specialist. National Park Service, Cape Cod National Seashore. Wellfleet, Massachusetts. O'Brian, K. 2012. Wildlife Biologist. US Fish and Wildlife Service, Rachel Carson National Wildlife Refuge. Wells, ME.

Pforr, M.

2010 Duxbury Endangered Species Officer. Duxbury Harbor Master Office, Duxbury, MA.

Scherer, A.

2011 Endangered Species Senior Biologist (now former). US Fish and Wildlife Service, New Jersey Field Office. Pleasantville, NJ.

Spendelow. J.

2011 Research Wildlife Biologist. US Geological Service, Patuxent Wildlife Research Center. Laurel. MD.

Trull, P.

2009 Education Director and Senior Field Naturalist. Cape Cod Museum of Natural History, Brewster, MA.

Vautrinot, A.

2012 Duxbury Beach Technical Committee, Duxbury Beach Reservation Inc., Duxbury, MA.

Verboven, N., B. J. Ens, and S. Dechesne

2001 Effect of investigator disturbance on nest attendance and egg predation in Eurasion Oystercatchers. *The Auk* 118: 503–508.

von Oettingen, S.

2015 Endangered Species Biologist. US Fish and Wildlife Service, New England Field Office. Concord, NH.

Walsh, B.

2009 Shorebird Biological Science Technician, Cape Cod National Seashore, Wellfleet, MA.

Way, J.

2012 Researcher. Eastern Coyote Research. Osterville, MA.

Yacola, K.

2013 Massachusetts Audubon Society, Coastal Waterbird Program, Wellfleet, MA. Unpublished field observations.

GLOSSARY AND ACRONYMS

Affected Environment A description of the existing environment to be affected by the proposed

action (40 CFR 1502.15).

Alternative A reasonable way to fix an identified problem or satisfy a stated need (40

CFR 1500.2).

Aquatic Growing in, living in, or dependent on water.

Benthic Living at, in, or associated with structures on the bottom of a body of water.

Biological Opinion A document that is the product of formal consultation, stating the opinion of

the USFWS on whether or not a federal action is likely to jeopardize the continued existence of listed species or result in the destruction or adverse

modification of critical habitat.

Breeding Mating and production of offspring by animals.

Breeding Habitat Habitat used by migratory birds or other animals during the breeding

season.

Buffer An area surrounding a sensitive resource limiting visitor use.

Candidate Species Species for which we have sufficient information on file about their biological

vulnerability and threats to propose listing them as threatened or

endangered.

Community The locality in which a group of people resides and shares the same

government.

Community Type A particular assemblage of plants and animals, named for its dominant

characteristic.

Conservation Managing natural resources to prevent loss or degradation; includes

sustainable use, preservation, restoration, and enhancement.

Consultation All federal agencies must consult with the US Fish and Wildlife Service (or

National Marine Fisheries Service) when any activity permitted, funded, or conducted by that agency may affect a listed species or designated critical habitat, or is likely to jeopardize proposed species or adversely modify proposed critical habitat. There are two stages of consultation: informal and

formal.

Critical Habitat According to US federal law, the ecosystems upon which endangered and

threatened species depend.

Database A collection of data arranged for ease and speed of analysis and retrieval,

usually computerized.

Degradation The loss of native species and processes such that only certain components

of the original biodiversity persist, often including significantly altered natural

communities.

Disturbance Any relatively discrete event in time that disrupts ecosystem, community, or

population structure and changes resources, substrate availability, or the

physical environment.

Ecosystem A natural community of organisms interacting with its physical environment.

regarded as a unit.

Ecological Integrity Ecological integrity refers to the health of an ecosystem. If a system has

integrity, it is fully functional with all its key biotic and abiotic processes

intact.

A federally listed (under the Endangered Species Act) or state listed **Endangered Species**

protected species in danger of extinction throughout all or a significant

portion of its range.

Endemic A species or race native to a particular place and found only there.

Enabling Legislation National Park Service legislation setting forth the legal parameters by which

each park may operate.

Endangered Species Act An Act to provide a means whereby the ecosystem upon which endangered

and threatened species depend may be conserved and to provide a program for the conservation of such endangered species and threatened

species.

A public document that discusses the purpose and need for an action, its **Environmental Assessment**

alternatives, and provides sufficient evidence and analysis of its impacts to determine whether to prepare an environmental impact statement or a

finding of no significant impact (40 CFR 1508.9).

Environmental Environmental effects of project alternatives, including the proposed action, Consequences

any adverse environmental effects which cannot be avoided, the

relationship between short-term uses of the human environment, and any irreversible or irretrievable commitments of resources which would be involved if the proposal should be implemented (40 CFR 1502.16).

Estuaries Deepwater tidal habitats and adjacent tidal wetlands that are usually semi-

> enclosed by land but have open, partly obstructed, or sporadic access to the ocean, and in which ocean water is at least occasionally diluted by

freshwater runoff from land.

Executive Order Official proclamation issued by the president that may set forth policy or

direction or establish specific duties in connection with the execution of

federal laws and programs.

Exotic Species A species that is not native to an area and has been introduced intentionally

or unintentionally; not all exotics become successfully established.

Extinct A species no longer in existence.

Extirpated Status of a species or population that has completely vanished from a given

area but that continues to exist in some other location.

Federal Land Land owned by the citizens of the United States and managed for the public

by federal government, including national forests, national parks, and

national wildlife refuges and others.

Federally Listed Species A species listed either as endangered, threatened, or a species at risk

(formerly, a "candidate species") under the Endangered Species Act of

1973, as amended.

Finding of No Significant

Impact

Supported by an environmental assessment, a document that briefly presents why a federal action will have no significant effect on the human environment, and for which an environmental impact statement, therefore,

will not be prepared (40 CFR 1508.13).

Fledge The stage in a chick's life when the feathers and wing muscles are

sufficiently developed for flight. It also describes the act of raising chicks to a

fully grown state by the chick's parents.

Floodplain Flat or nearly flat land that may be submerged by floodwaters; a plain built

up or in the process of being built up by stream deposition.

Geographic Recovery Area Provides a framework within which protection and population establishment

efforts can be ranked and implemented.

Grassland A habitat type with landscapes dominated by grasses.

Groundwater Water in the ground that is in the zone of saturation, from which wells and

springs and groundwater runoff are supplied.

Habitat The place where a particular type of plant or animal lives that provides all of

the basic requirements for life.

Harass An intentional or negligent act or omission which creates the likelihood of

injury to wildlife by annoying it to such an extent as to significantly impair normal behavioral patterns including breeding, feeding or sheltering.

Harm An act which actually kills or injures wildlife. Such acts may include

significant habitat modification or degradation which actually kills or injures wildlife by significantly impairing essential behavioral patterns including

breeding, feeding, or sheltering.

Incidental Take Statement A term referring to that part of a biological opinion that exempts incidental

take of a listed species from the Section 9 prohibitions.

Integrated Predator

Management biological, cultural,

Sustainable approach to humanely managing predators by combining biological, cultural, physical, and chemical tools in a way that minimizes

economic, health, and environmental risks.

Intertidal The area of land along a shoreline that is exposed to air during low tide but

covered by water during high tide.

Invasive Species An alien species whose introduction causes or is likely to cause economic or

environmental harm or harm to human health.

Invertebrate Any animal lacking a backbone or bony segment that encloses the central

nerve cord.

Issue Any unsettled matter that requires a management decision (e.g., an

initiative, opportunity, management problem, threat to the resources of the unit, conflict in uses, public concern, or presence of an undesirable resource

condition).

Landform The physical shape of the land reflecting geologic structure and processes

of geomorphology that have sculpted the structure.

Landscape An aggregate of landforms that may occur at multiple scales of interest,

together with its biological communities.

Listed Species A species, subspecies, or distinct vertebrate population segment that has

been added to the federal lists of endangered and threatened wildlife and plants as they appear in sections 17.11 and 17.12 of Title 50 of the Code of

Federal Regulations (50 CFR 17.11 and 17.12).

Local Agencies Generally, municipal governments, regional planning commissions, or

conservation groups.

Management Plan Marine A plan that guides future land management practices on a tract.

Of or relating to the sea.

Memorandum of A document that describes an agreement between partners where a set of **Understanding**

expectations, actions or commitments are agreed upon.

Species that generally migrate south each fall from breeding grounds to **Migratory Birds**

their wintering grounds and vice versa in the spring.

Mitigation Actions to compensate for the negative effects of a particular project (e.g.,

wetland mitigation usually restores or enhances a previously damaged

wetland or creates a new wetland).

Monitoring The process of collecting information to track changes of selected

parameters over time.

National Wildlife Refuge is a designation for certain protected areas of the National Wildlife Refuge

United States managed by the US Fish and Wildlife Service.

Native A species that other than as a result of an introduction historically occurred

or currently occurs in a particular ecosystem.

Native Plant A plant that has grown in the region since the last glaciation, and occurred

before European settlement.

Any natural event that significantly alters the structure, composition, or **Natural Disturbance Event**

dynamics of a natural community: e.g., floods, fires, and storms.

A dissection of the dead body of an animal to determine the cause of death. **Necropsy**

Nonnative Species See exotic species.

A concise, quantitative (where possible) target statement of what a plan will Objective

> achieve. Planners derive objectives from goals and they provide the basis for determining management strategies. Objectives should be specific,

measurable, attainable, relevant, and time-specific.

Partnership A contract or agreement among two or more individuals, groups of

individuals, organizations, or agencies, in which each agrees to furnish a part of the capital or some service in kind (e.g., labor) for a mutually

beneficial enterprise.

Plant Community A distinct assemblage of plants that develops on sites characterized by

particular climates and soils.

Preferred Alternative The alternative determined by the decision-maker that best achieves the

> NPS purpose, vision, and goals; contributes to the NPS mission; addresses the significant issues; and is consistent with principles of sound fish, wildlife,

and ecosystem management.

Productivity Amount of production over a given period of time (e.g., chicks produced per

year).

Protection Mechanisms that ensure land use and land management practices will

remain compatible with maintaining species populations and ecological

integrity at a site.

Public Individuals, organizations, and nongovernment groups; officials of federal,

state, and local government agencies; American Indian tribes, and foreign

nations.

Public Involvement Offering an opportunity to interested individuals and organizations whom

actions or policies may affect to become informed; soliciting their opinions. Public input is given thoughtful consideration in shaping decisions about

managing CCNS.

Public Land Land owned and/or managed by the local, state, or federal government.

Rare Species Species identified for special management emphasis because of their

uncommon occurrence.

Recovery The process by which the decline of an endangered or threatened species is

arrested or reversed or threats to its survival neutralized so that its long-term

survival in nature can be ensured.

Recovery Plan A document drafted by the Service or other knowledgeable individual or

group, that serves as a guide for activities to be undertaken by federal, state, or private entities in helping to recover and conserve endangered or

threatened species.

Recovery Unit Management subsets of the listed species that are created to establish

recovery goals or carrying out management actions. To lessen confusion in the context of Section 7 and other Endangered Species Act activities, a subset of an animal or plant species that needs to be identified for recovery management purposes will be called a "recovery unit" instead of a

"population."

Runoff Water from rain, melted snow, or agricultural or landscape irrigation that

flows over a land surface into a water body.

Socioeconomic Social and economic conditions and their interplay.

Special Status Species Federal or state listed as threatened or endangered species and others not

listed, but about which we or our partners are concerned.

Staging Area Habitat used during bird migration for resting, feeding, and/or congregating.

Stakeholder Individuals, groups, organizations or agencies representing a broad

spectrum of interests including, for example, personal, business, tourism,

conservation, recreation, and historical perspectives.

State Agencies Agencies of state governments.

State Listed Species A listing process to identify endangered, threatened or species of concern in

a specific state. These species may or may not be federally listed but the

population is in decline.

Status Assessment A compilation of biological data and a description of past, present, and

possible future threats to a species.

Strategy A specific action, tool, technique, or combination of actions, tools, and

techniques for meeting objectives.

Take From Section 3(18) of the Federal Endangered Species Act: "The term 'take'

means to harass, harm, pursue, hunt, shoot, wound, kill, trap, capture, or

collect, or to attempt to engage in any such conduct."

Terrestrial Of/or pertaining to land.

Threatened Species Act), protected species

that is likely to become an endangered species in all or a significant portion

of its range.

Trust Resource A resource that the government holds in trust for the people through law or

administrative act. A federal trust resource is one for which responsibility is given wholly or in part to the federal government by law or administrative act. Generally, federal trust resources are nationally or internationally important no matter where they occur, like endangered species or migratory birds and fish that regularly move across state lines. They also include cultural resources protected by federal historic preservation laws, and nationally important or threatened habitats, notably wetlands, navigable waters, and public lands like state parks and national wildlife refuges.

Upland Dry ground (i.e., land lying above the level where water flows).

Wetlands Lands transitional between terrestrial and aquatic systems where the water

table is usually at or near the surface or the land is covered by shallow water. These areas are inundated or saturated by surface water or groundwater at a frequency and duration sufficient to support a prevalence

of vegetation typically adapted to life in saturated soil conditions.

Wildlife Management Manipulating wildlife populations, either directly by regulating the numbers,

ages, and sex ratios harvested, or indirectly by providing favorable habitat

conditions and alleviating limiting factors.

ACRONYMS AND ABBREVIATIONS

ALF American Lighthouse Foundation

APHIS Animal and Plant Health Inspection Services, US Department of Agriculture

BBS Breeding Bird Survey, North American

CBC Christmas Bird Count, National Audubon Society

CCNS Cape Cod National Seashore CFR Code of Federal Regulations

cm centimeter

DRC-1339 3-chloro-4-methylbenenamine hydrochloride

EA Environmental Assessment

EPA US Environmental Protection Agency ESA Endangered Species Act of 1973

FONSI Fish and Wildlife Coordination Act of 1956

FY fiscal year

GIS geographic information system
GMP General Management Plan
GPS global positioning system
HCP Habitat Conservation Plan

MA Massachusetts

MADFW Massachusetts Division of Fish and Wildlife

MBTA Migratory Bird Treaty Act of 1918

MDFG Massachusetts Department of Fish and Game MESA Massachusetts Endangered Species Act

MNWR Monomov National Wildlife Refuge

MPH miles per hour

NAS National Audubon Society Neg Regs Negotiated Regulations

NEPA National Environmental Policy Act of 1969

NHESP Natural Heritage & Endangered Species Program

NPS National Park Service NWR National Wildlife Refuge

ORV off-road vehicle
OSV over-sand vehicle
SCV self-contained vehicle

SHPO State Historic Preservation Office TTOR The Trustees of Reservations

USC United States Code

USCG United States Coast Guard

USDA United States Department of Agriculture USDI United States Department of Interior

USFWS United States Fish and Wildlife Service

USGS United States Geological Survey

CHAPTER 5: APPENDIXES, REFERENCES, GLOSSARY, AND REFERENCES

LIST OF PREPARERS AND CONTRIBUTORS

This document was prepared by staff at Cape Cod National Seashore and the NPS Northeast Region Office with contractor support by Aarcher, Inc., Terwilliger Consulting Inc., and the Conserve Wildlife Foundation of New Jersey.

Cape Cod National Seashore

George Price Superintendent

Kathy Tevyaw Deputy Superintendent

Lauren McKean Management Assistant/Planner

Leslie Reynolds Chief of Visitor and Resource Protection

Sue Moynihan Chief of Interpretation

Mary Hake Natural Resource Specialist

Craig Thatcher North District Ranger

Ryan Peterson South District Ranger

Mark Adams GIS Specialist

Russ Hughes North District Ranger
Tim Morrison South District Ranger

Cape Cod National Seashore (Past Contributors)

Shelley Hall Former Chief of Natural Resources

Jason Taylor Former Chief of Natural Resource and Science

Michael Minnerath Former North District Ranger
Garrett Moynihan Former South District Ranger

Nuray Bent Former Shorebird Biological Technician

Northeast Region Office

Jacquelyn Katzmire Environmental Protection Specialist

Aarcher, Inc.

Craig Miller Project Manager
Jayne Aaron NEPA Specialist
Jim Von Loh Technical Reviewer

Wanda Gray Lafferty Technical Publications Specialist, Editor

Terwilliger Consulting, Inc. and the Conserve Wildlife Foundation of New Jersey (Past Contributors)		
Karen Terwilliger (TCI)	President, Natural Resource Consultant	Document preparation; natural resources review and analysis
Todd Pover (CWFNJ)	Beach Nesting Bird Program Manager	Document preparation; natural resources review and analysis
Stephanie Egger (CWFNJ)	Wildlife Biologist	Document preparation; natural resources review and analysis
Michael Davenport (CWFNJ)	GIS Programs Manager	GIS

ATTACHMENT C NONIMPAIRMENT DETERMINATION

Cape Cod National Seashore Shorebird Management Plan

The Prohibition on Impairment of National Seashore Resources and Values

By enacting the NPS Organic Act of 1916 (Organic Act), Congress directed the US Department of the Interior and the National Park Service to manage units "to conserve the scenery and the natural and historic objects and wild life therein and to provide for the enjoyment of the same in such a manner and by such a means as will leave them unimpaired for the enjoyment of future generations" (16 United States Code [USC] I). Congress reiterated this mandate in the Redwood National Park Expansion Act of 1978 by stating that the National Park Service must conduct its actions in a manner that will ensure no "derogation of the values and purposes for which these various areas have been established, except as may have been or shall be directly and specifically provided by Congress" (16 USC section Ia-I). NPS Management Policies 2006, section 1.4.4, explains the prohibition on impairment of park resources and values:

While Congress has given the Service the management discretion to allow impacts within parks, that discretion is limited by the statutory requirement (generally enforceable by the federal courts) that the Park Service must leave park resources and values unimpaired unless a particular law directly and specifically provides otherwise. This, the cornerstone of the Organic Act, establishes the primary responsibility of the Nation Park Service to ensure that park resources and values will continue to exist in a condition that will allow the American people to have present and future opportunities for enjoyment of them.

The National Park Service has discretion to allow impacts on park resources and values when necessary and appropriate to fulfill the purposes of a park (NPS 2006 section 1.4.3). However, the National Park Service cannot allow an adverse impact that would constitute impairment of the affected resources and values (NPS 2006 section 1.4.3). An action constitutes an impairment when its impacts "harm the integrity of Park resources or values, including the opportunities that otherwise would be present for the enjoyment of those resources or values" (NPS 2006 section 1.4.5). To determine impairment, the National Park Service must evaluate, "the particular resources and values that would be affected; the severity, duration, and timing of the impact; the direct and indirect effects of the impact; and the cumulative effects of the impact in question and other impacts" (NPS 2006 section 1.4.5).

This determination on impairment has been prepared for the selected alternative described in this Finding of No Significant Impact. An impairment determination is made for all resource impact topics analyzed for the selected alternative. An impairment determination is not made for public use and visitor experience or socioeconomics because impairment findings relate back to park resources and values, and these impact areas are not generally considered to be park resources or values according to the Organic Act, and cannot be impaired in the same way that an action can impair park resources and values.

Shorebirds

The selected alternative will result in substantial beneficial impacts on shorebirds due to a reversal in the current productivity decline for nesting shorebirds and reduced disturbance to migrating and staging shorebirds. These management actions maintain the integrity of the species and their habitat and increase protection on a regional and local scale.

Finding of No Significant Impact
Cape Cod National Seashore Shorebird Management Plan

The number of nesting shorebirds and their annual and five-year weighted average productivity will be expected to increase and reverse the current declining trend due mostly to lethal removal of individual or small groups of predators foraging in nesting areas (i.e., American crows, eastern coyotes, and red fox) by experienced USDA APHIS WS staff. Hence, piping plover productivity likely equal or exceed the USFWS recovery goal of a five-year average annual productivity of 1.5 fledged chicks/pair/year and lead to increased levels of annual recruitment.

Similarly, productivity of least terns (77–371 nests/year from 2002–14) and American oystercatchers (2–5 nests/year from 2002–14) will be expected to increase greatly above the current very low levels (0.01-0.089 [2002–14, table C-8 in appendix C of the environmental assessment] 0-1.0 [2002–14, table C-10 in appendix C of the environmental assessment]), respectively. Shorebird nesting/fledging season may be shortened due to lethal selective predator management (i.e., reducing the need for adult pairs to re-nest due to predation of eggs and chicks). Chicks that fledge earlier in the season will also have a longer time to prepare for migration (gain fat reserves, build stronger flight muscles) for their migration in late summer, which will increase survival of these first-year birds.

Predator Species

The selected alternative will result in a slight reduction in the number of predators in the national seashore due to lethal removal of individuals that are selectively preying on shorebird eggs and chicks. The option of using non-lethal methods such as electric fencing will have no noticeable effects on predators or predator populations beyond denying individual predators an occasional meal. Eastern coyotes and/or red fox and other mammals may be adversely affected by electric fencing installed to protect plover and tern nests, which will potentially provide them with less forage; avoidance of these nesting areas may be slightly beneficial to these predators by making them less susceptible to lethal management. These adverse impacts are considered negligible because predator populations in the national seashore and surrounding Cape Cod region are expected to remain stable and viable.