APPENDIX A

AGENCY CORRESPONDENCE

This page intentionally left blank

VIRGINIA DEPARTMENT OF HISTORIC RESOURCES



United States Department of the Interior

NATIONAL PARK SERVICE National Capital Region 1100 Ohio Drive, S.W. Washington, D.C. 20242

IN REPLY REFER TO

1.A.1 (NCR-WRAP)

August 9, 2016

Ethel Eaton
DHR Headquarters, Richmond Central Office
2801 Kensington Avenue
Richmond, VA 23221
ethel.eaton@dhr.virginia.gov

Dear Ms. Eaton:

The National Park Service (NPS) is preparing a Wetlands Restoration Action Plan (WRAP), to show efforts being made to enhance the larger Chesapeake Bay watershed. The project will help park managers understand steps that can be taken to meet the larger objective to track "functional gains" on wetlands and floodplains. The WRAP will outline plans that parks can implement to contribute to Chesapeake Bay Watershed protection. The potential impacts of implementing the plan will be identified and analyzed through an environmental assessment pursuant to the National Environmental Policy Act (NEPA). Additional NEPA analysis and National Historic Preservation Act (NHPA) consultation will be required at the time of site-specific action implementation. The NPS intends to prepare a programmatic agreement per 36 CFR 800.4(2) for the WRAP.

Four parks in the National Capital Region (NCR) will participate in this project and lie within the Chesapeake Bay Watershed. The four parks include:

- C&O Canal National Historical Park (CHOH) traverses 184.5 miles across the Chesapeake Bay watershed, going from the most rural to the most developed areas in the District of Columbia and the states of Maryland and West Virginia.
- Monocacy National Battlefield (MONO) sits in an area of intermediate development in Frederick County, Maryland.
- Catoctin Mountain Park (CATO), is also located in Frederick County, Maryland, and has
 one of the most rural settings of the NCR parks.
- Harpers Ferry National Historical Park (HAFE) is located at the confluence of the Potomac and Shenandoah Rivers, in the states on Maryland, Virginia, and West Virginia.

Each park will have wetlands and riparian areas assessed. Findings are expected to have wide applicability to parks throughout the eastern United States. The plan and EA will provide guidance to managers trying to set priorities for preservation and protection, mitigating impacts to wetlands that may be damaged or lost while implementing park management objectives, and

1

mitigating the effects of shoreline erosion and subsequent wetland loss from climate change.

To date, a GIS/desktop wetland delineation review was performed to locate potential degraded wetland or stream areas that may have restoration or enhancement opportunities. These areas identified in the review are proposed for further field evaluations. The GIS data provided by the four parks allowed the mapping of wetlands and streams in areas such as open agricultural fields or in areas of know development or disturbance, such as road crossings, parking lots, or residential areas along the park's boundary edges. A total of fifty-five (55) potential study areas, totaling approximately 1,500, acres were identified in this review.

The purpose of this letter is to inform you of the proposed plan, to request comments on the proposed plan to manage and protect wetlands, and to request comment on the areas of potential effect (APE). In accordance with Section 106 of the NHPA, we are initiating consultation. We request comments and ideas on potential issues, concerns, and opportunities to include in the development of the plan alternatives, our plan to develop a programmatic agreement, and other potential stakeholders to engage in consultation.

We look forward to receiving any guidance or comments you may have regarding the project. If you have any questions or require further information, please contact me at (202) 619-7405.

Thank you for your attention to this request.

Send responses to:

Joel Gorder Regional Environmental Coordinator National Capital Region, National Park Service 1100 Ohio Drive Southwest Washington, DC 20242 202.619.7405 (office) Joel Gorder@nps.gov

you

Sincerely

Joel Gorder

Regional Environmental Coordinator



COMMONWEALTH of VIRGINIA

Department of Historic Resources

Molly Joseph Ward Secretary of Natural Resources 2801 Kensington Avenue, Richmond, Virginia 23221

Julie V. Langan Director

Tel: (804) 367-2323 Fax: (804) 367-2391 www.dhr.virginia.gov

September 7, 2016

Joel Gorder, Regional Environmental Coordinator National Capital Region National Park Service 1100 Ohio Drive Southwest Washington, D, C. 20242

Re: Proposed Wetland Restoration Action Plan Harper's Ferry National Historical Park DHR File No. 2016-0846

Dear Mr. Gorder:

Thank you for your letter of August 9, 2016 informing us that the National Park Service (NPS) is preparing a Wetlands Restoration Action Plan (WRAP) to outline steps that parks can implement to contribute to Chesapeake Bay watershed protection. Harper's Ferry National Historical Park will participate in this project

We understand that NPS intends to prepare a programmatic agreement for the WRAP in accordance with 36 CFR Part 800.14(b) of the regulations implementing Section 106 of the National Historic Preservation Act. It would be helpful to understand whether this plan will include all parks within the Chesapeake Bay watershed, including not only those in the National Capitol Region, but those in the Northeast Region as well. It would also be helpful to know whether the NPS has approached the Corps of Engineers in developing this plan and whether the Corp has designed the NPS as the lead federal agency. State agencies, such as the Department of Game and Inland Fisheries and the Department of Environmental Quality in Virginia will also be interested. Further we note the public has been invited to comment in the Scoping Newsletter dating July 2016. Has NPS also invited the comments of federally recognized tribes?

Western Region Office 962 Kime Lane Salem, VA 24153 Tel: (540) 387-5443 Fax: (540) 387-5446 Northem Region Office 5357 Main Street PO Box 519 Stephens City, VA 22655 Tel: (540) 868-7029 Fax: (540) 868-7033 Eastern Region Office 2801 Kensington Avenue Richmond, VA 23221 Tel: (804) 367-2323 Fax: (804) 367-2391 You have requested comment on the areas of potential effects (APEs). Any comments seem premature as we do not see that you have defined any APE. We note that a GIS/desktop wetland review was performed to locate potential degraded wetland or stream areas that may have restoration or enhancement opportunities. We strongly encourage you to consider performing a similar review of known historic properties, in particular historic structures such as dams and archaeological sites. Following the records review we recommend using predictive models to assist in identifying the likely presence of unrecorded resources. Stream restoration, for example, may have a beneficial impact on archaeological sites by preventing further erosion but the associated ground disturbance may also have the potential for adverse impacts. As each park will have wetlands and riparian areas assessed, we strongly recommend that the team conducting the field assessment include a qualified archaeologist.

We look forward to working with you as the Environmental Assessment moves forward. If you have any questions, or if we may provide any further assistance, please do not hesitate to contact me at (804) 482-6088.

Sincerely,

Etil R Eaton

Ethel R. Eaton, Ph.D., Senior Policy Analyst Division of Review and Compliance

Western Region Office 962 Kime Lane Salem, VA 24153 Tel: (540) 387-5443 Fax: (540) 387-5446 Northern Region Office 5357 Main Street PO Box 519 Stephens City, VA 22655 Tel: (540) 868-7029 Fax: (540) 868-7033 Eastern Region Office 2801 Kensington Avenue Richmond, VA 23221 Tel: (804) 367-2323 Fax: (804) 367-2391

MARYLAND HISTORICAL TRUST - STATE HISTORIC PRESERVATION OFFICE



United States Department of the Interior

NATIONAL PARK SERVICE National Capital Region 1100 Ohio Drive, S.W. Washington, D.C. 20242

IN REPLY REFER TO

1.A.1 (NCR-WRAP)

August 9, 2016

Elizabeth Hughes, Director State Historic Preservation Office Maryland Historical Trust 100 Community Place, 3rd Floor Crownsville, Maryland 21032-2023 Elizabeth.Hughes@maryland.gov

Dear Ms. Hughes:

The National Park Service (NPS) is preparing a Wetlands Restoration Action Plan (WRAP), to show efforts being made to enhance the larger Chesapeake Bay watershed. The project will help park managers understand steps that can be taken to meet the larger objective to track "functional gains" on wetlands and floodplains. The WRAP will outline plans that parks can implement to contribute to Chesapeake Bay Watershed protection. The potential impacts of implementing the plan will be identified and analyzed through an environmental assessment pursuant to the National Environmental Policy Act (NEPA). Additional NEPA analysis and National Historic Preservation Act (NHPA) consultation will be required at the time of site-specific action implementation. The NPS intends to prepare a programmatic agreement per 36 CFR 800.4(2) for the WRAP.

Four parks in the National Capital Region (NCR) will participate in this project and lie within the Chesapeake Bay Watershed. The four parks include:

- C&O Canal National Historical Park (CHOH) traverses 184.5 miles across the Chesapeake Bay watershed, going from the most rural to the most developed areas in the District of Columbia and the states of Maryland and West Virginia.
- Monocacy National Battlefield (MONO) sits in an area of intermediate development in Frederick County, Maryland.
- Catoctin Mountain Park (CATO), is also located in Frederick County, Maryland, and has
 one of the most rural settings of the NCR parks.
- Harpers Ferry National Historical Park (HAFE) is located at the confluence of the Potomac and Shenandoah Rivers, in the states on Maryland, Virginia, and West Virginia.

Each park will have wetlands and riparian areas assessed. Findings are expected to have wide applicability to parks throughout the eastern United States. The plan and EA will provide guidance to managers trying to set priorities for preservation and protection, mitigating impacts

1

to wetlands that may be damaged or lost while implementing park management objectives, and mitigating the effects of shoreline erosion and subsequent wetland loss from climate change.

To date, a GIS/desktop wetland delineation review was performed to locate potential degraded wetland or stream areas that may have restoration or enhancement opportunities. These areas identified in the review are proposed for further field evaluations. The GIS data provided by the four parks allowed the mapping of wetlands and streams in areas such as open agricultural fields or in areas of know development or disturbance, such as road crossings, parking lots, or residential areas along the park's boundary edges. A total of fifty-five (55) potential study areas, totaling approximately 1,500, acres were identified in this review.

The purpose of this letter is to inform you of the proposed plan, to request comments on the proposed plan to manage and protect wetlands, and to request comment on the areas of potential effect (APE). In accordance with Section 106 of the NHPA, we are initiating consultation. We request comments and ideas on potential issues, concerns, and opportunities to include in the development of the plan alternatives, our plan to develop a programmatic agreement, and other potential stakeholders to engage in consultation.

We look forward to receiving any guidance or comments you may have regarding the project. If you have any questions or require further information, please contact me at (202) 619-7405.

Thank you for your attention to this request.

Send responses to:

Joel Gorder Regional Environmental Coordinator National Capital Region, National Park Service 1100 Ohio Drive Southwest Washington, DC 20242 202.619.7405 (office) Joel Gorder@nps.gov

Sincerely

Joel Gorder

Regional Environmental Coordinator

WEST VIRGINIA DIVISION OF CULTURE AND HISTORY



United States Department of the Interior

NATIONAL PARK SERVICE National Capital Region 1100 Ohio Drive, S.W. Washington, D.C. 20242

1.A.1 (NCR-WRAP)

August 9, 2016

Ms. Susan Pierce
Deputy State Historic Preservation Officer
West Virginia Division of Culture and History
Historic Preservation Office
1900 Kanawha Boulevard East
Charleston, West Virginia 25305-0300
Susan.M.Pierce@wv.gov

Dear Ms. Pierce:

The National Park Service (NPS) is preparing a Wetlands Restoration Action Plan (WRAP), to show efforts being made to enhance the larger Chesapeake Bay watershed. The project will help park managers understand steps that can be taken to meet the larger objective to track "functional gains" on wetlands and floodplains. The WRAP will outline plans that parks can implement to contribute to Chesapeake Bay Watershed protection. The potential impacts of implementing the plan will be identified and analyzed through an environmental assessment pursuant to the National Environmental Policy Act (NEPA). Additional NEPA analysis and National Historic Preservation Act (NHPA) consultation will be required at the time of site-specific action implementation. The NPS intends to prepare a programmatic agreement per 36 CFR 800.4(2) for the WRAP.

Four parks in the National Capital Region (NCR) will participate in this project and lie within the Chesapeake Bay Watershed. The four parks include:

- C&O Canal National Historical Park (CHOH) traverses 184.5 miles across the Chesapeake Bay watershed, going from the most rural to the most developed areas in the District of Columbia and the states of Maryland and West Virginia.
- Monocacy National Battlefield (MONO) sits in an area of intermediate development in Frederick County, Maryland.
- Catoctin Mountain Park (CATO), is also located in Frederick County, Maryland, and has
 one of the most rural settings of the NCR parks.
- Harpers Ferry National Historical Park (HAFE) is located at the confluence of the Potomac and Shenandoah Rivers, in the states on Maryland, Virginia, and West Virginia.

Each park will have wetlands and riparian areas assessed. Findings are expected to have wide applicability to parks throughout the eastern United States. The plan and EA will provide

1

guidance to managers trying to set priorities for preservation and protection, mitigating impacts to wetlands that may be damaged or lost while implementing park management objectives, and mitigating the effects of shoreline erosion and subsequent wetland loss from climate change.

To date, a GIS/desktop wetland delineation review was performed to locate potential degraded wetland or stream areas that may have restoration or enhancement opportunities. These areas identified in the review are proposed for further field evaluations. The GIS data provided by the four parks allowed the mapping of wetlands and streams in areas such as open agricultural fields or in areas of know development or disturbance, such as road crossings, parking lots, or residential areas along the park's boundary edges. A total of fifty-five (55) potential study areas, totaling approximately 1,500, acres were identified in this review.

The purpose of this letter is to inform you of the proposed plan, to request comments on the proposed plan to manage and protect wetlands, and to request comment on the areas of potential effect (APE). In accordance with Section 106 of the NHPA, we are initiating consultation. We request comments and ideas on potential issues, concerns, and opportunities to include in the development of the plan alternatives, our plan to develop a programmatic agreement, and other potential stakeholders to engage in consultation.

We look forward to receiving any guidance or comments you may have regarding the project. If you have any questions or require further information, please contact me at (202) 619-7405.

Thank you for your attention to this request.

Send responses to:

Joel Gorder Regional Environmental Coordinator National Capital Region, National Park Service 1100 Ohio Drive Southwest Washington, DC 20242 202.619.7405 (office) Joel Gorder@nps.gov

6/

Sincerely,

Joel Gorder

Regional Environmental Coordinator



The Culture Center 1900 Kanawha Blvd., E. Charleston, WV 25305-0300

Randall Reid-Smith, Commissioner

Phone 304.558.0220 • www.wvculture.org Fax 304.558.2779 • TDD 304.558.3562

Mr. Joel Gorder Regional Environmental Coordinator National Capital Region, National Park Service 1100 Ohio Drive Southwest Washington, D.C. 20242

RE: Wetlands Restoration Action Plan (WRAP)

FR#: 16-917-MULTI

Dear Mr. Gorder:

We have reviewed the above-mentioned project to determine its effects to cultural resources. As required by Section 106 of the National Historic Preservation Act of 1966, as amended, and its implementing regulations, 36 CFR 800: "Protection of Historic Properties," we submit our comments.

Thank you for notifying this office about the Wetlands Restoration Action Plan (WRAP) being prepared by the National Park Service (NPS) for four parks in the National Capital Region, including two that are partially located in West Virginia — the C&O Canal National Historical Park and Harpers Ferry National Historical Park. It is our understanding that the WRAP will outline plans that parks can implement to contribute to the Chesapeake Bay Watershed protection and that potential impacts of implementing the plan will be identified and analyzed through an environmental assessment. It is also our understanding that consultation pursuant to Section 106 of the National Historic Preservation Act will occur at the time of site-specific action implementation.

To date, a GIS/desktop wetland delineation review has been performed to locate potential degraded wetland or stream areas and that a total of 55 potential study areas were identified. The submitted information did not include details regarding the study areas, so we cannot provide more specific comments at this time regarding any of the proposed areas of potential effect. However, we have no objections to development of the WRAP and look forward to continuing the Section 106 consultation process once site-specific actions are developed.

We appreciate the opportunity to be of service. If you have questions regarding our comments or the Section 106 process, please contact Lora A Lamarre-DeMott, Senior Archaeologist, at (304) 558-0240.

Sasan M. Pierce

Deputy State Historic Preservation Officer

SMP/LLD

DISTRICT OF COLUMBIA STATE HISTORIC PRESERVATION OFFICE



United States Department of the Interior

NATIONAL PARK SERVICE National Capital Region 1100 Ohio Drive, S.W. Washington, D.C. 20242

IN REPLY REFER TO:

1.A.1 (NCR-WRAP)

December 29, 2016

Mr. David Maloney District of Columbia Historic Preservation Officer District of Columbia Historic Preservation Office 1100 4th Street S.W., Suite E650 Washington, D.C. 20024

Dear Mr. Maloney:

The National Park Service (NPS) is preparing a Wetlands Restoration Action Plan (WRAP), to show efforts being made to enhance the larger Chesapeake Bay watershed. The project will help park managers understand steps that can be taken to meet the larger objective to track "functional gains" on wetlands and floodplains. The WRAP will outline plans that parks can implement to contribute to Chesapeake Bay Watershed protection. The potential impacts of implementing the plan will be identified and analyzed through an environmental assessment pursuant to the National Environmental Policy Act (NEPA). Additional NEPA analysis and National Historic Preservation Act (NHPA) consultation will be required at the time of site-specific action implementation. The NPS intends to prepare a programmatic agreement per 36 CFR 800.4(2) for the WRAP.

Four parks in the National Capital Region (NCR) will participate in this project and lie within the Chesapeake Bay Watershed. The four parks include:

- C&O Canal National Historical Park (CHOH) traverses 184.5 miles across the Chesapeake Bay watershed, going from the most rural to the most developed areas in the District of Columbia and the states of Maryland and West Virginia.
- Monocacy National Battlefield (MONO) sits in an area of intermediate development in Frederick County, Maryland.
- Catoctin Mountain Park (CATO), is also located in Frederick County, Maryland, and has one of the most rural settings of the NCR parks.
- Harpers Ferry National Historical Park (HAFE) is located at the confluence of the Potomac and Shenandoah Rivers, in the states on Maryland, Virginia, and West Virginia.

Each park will have wetlands and riparian areas assessed. Findings are expected to have wide applicability to parks throughout the eastern United States. The plan and EA will provide guidance to managers trying to set priorities for preservation and protection, mitigating impacts to wetlands that may be damaged or lost while implementing park management objectives, and

mitigating the effects of shoreline erosion and subsequent wetland loss from climate change.

To date, a GIS/desktop wetland delineation review was performed to locate potential degraded wetland or stream areas that may have restoration or enhancement opportunities. These areas identified in the review are proposed for further field evaluations. The GIS data provided by the four parks allowed the mapping of wetlands and streams in areas such as open agricultural fields or in areas of know development or disturbance, such as road crossings, parking lots, or residential areas along the park's boundary edges. A total of fifty-five (55) potential study areas, totaling approximately 1,500, acres were identified in this review.

The purpose of this letter is to inform you of the proposed plan, to request comments on the proposed plan to manage and protect wetlands, and to request comment on the areas of potential effect (APE). In accordance with Section 106 of the NHPA, we are initiating consultation. We request comments and ideas on potential issues, concerns, and opportunities to include in the development of the plan alternatives, our plan to develop a programmatic agreement, and other potential stakeholders to engage in consultation.

We look forward to receiving any guidance or comments you may have regarding the project. If you have any questions or require further information, please contact me at (202) 619-7405.

Thank you for your attention to this request.

Send responses to:

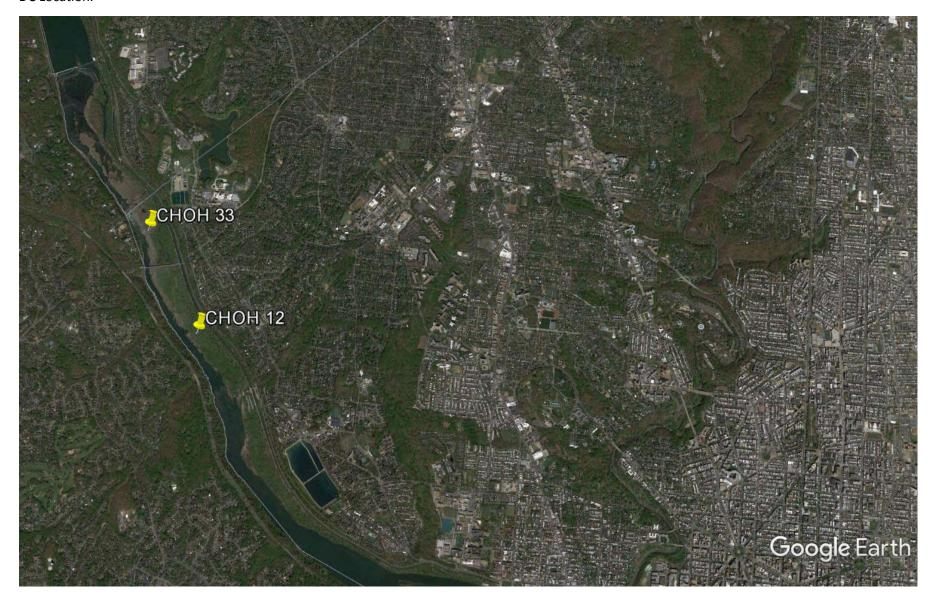
Joel Gorder
Regional Environmental Coordinator
National Capital Region, National Park Service
1100 Ohio Drive Southwest
Washington, DC 20242
202.619.7405 (office)
Joel Gorder@nps.gov

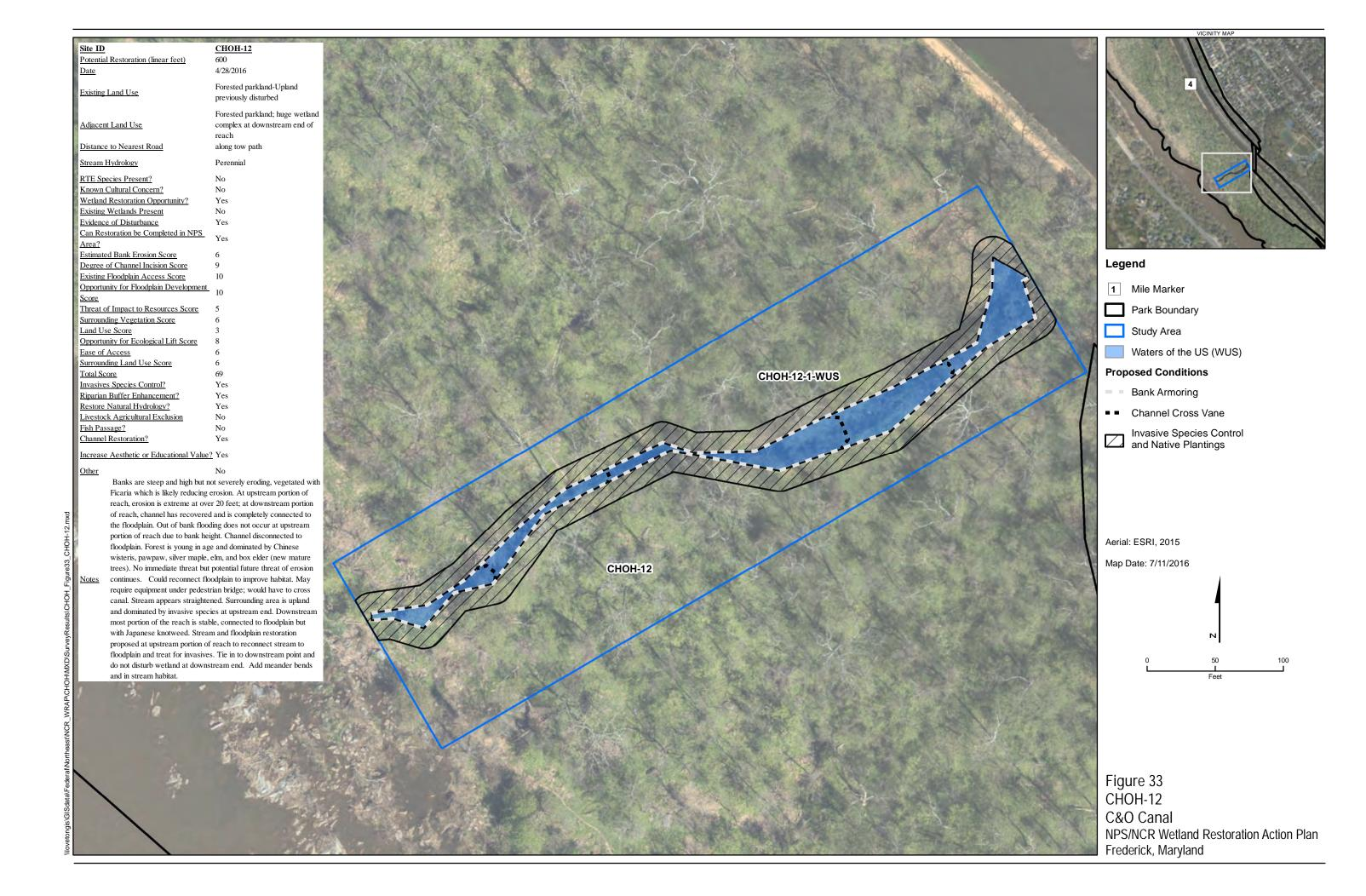
Sincerely,

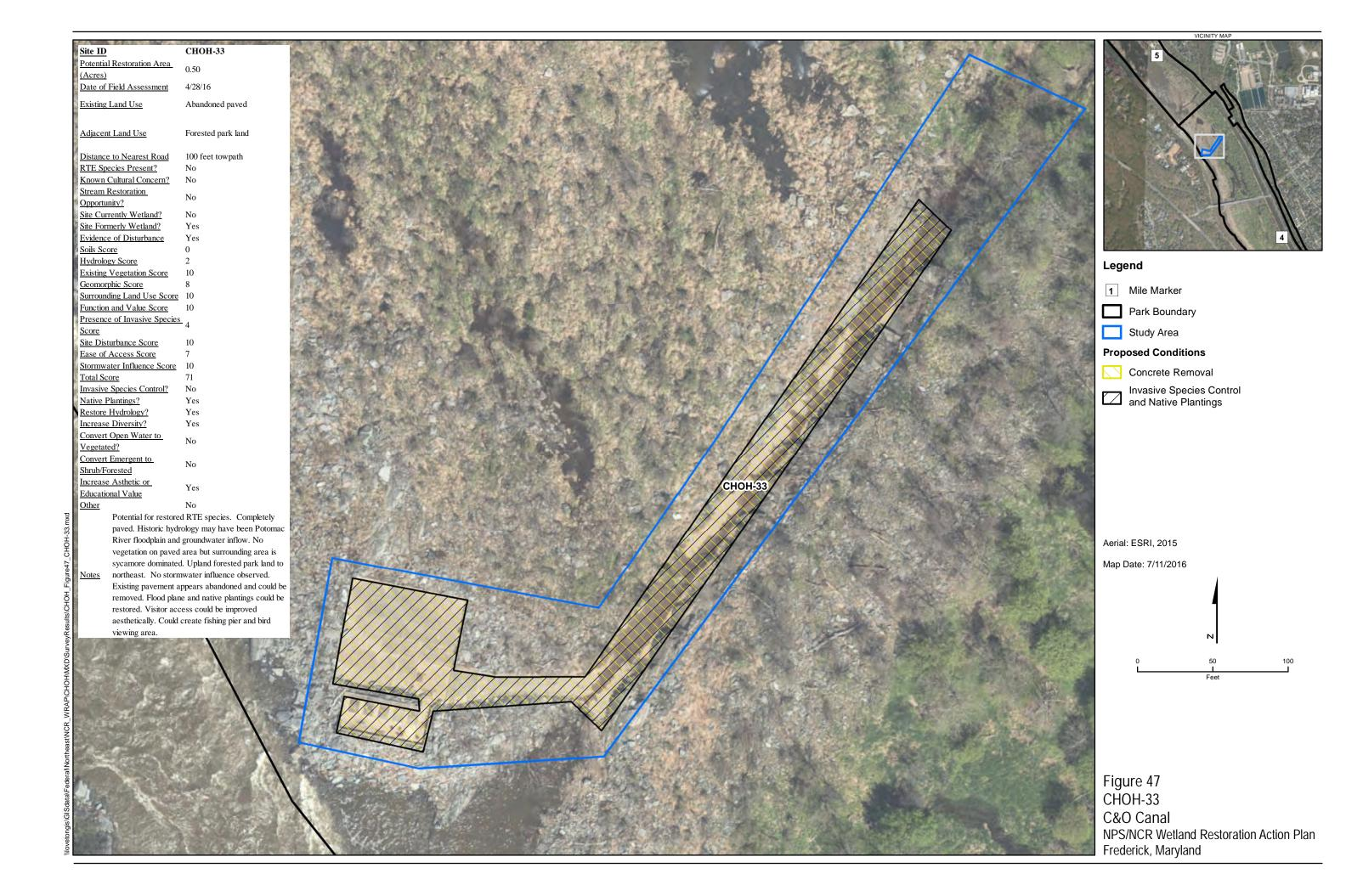
Joel Gorder

Regional Environmental Coordinator

NPS NCR – Wetland Restoration Action Plan/Environmental Assessment DC Location.







GOVERNMENT OF THE DISTRICT OF COLUMBIA STATE HISTORIC PRESERVATION OFFICER



February 3, 2017

Mr. Joel Gorder National Park Service National Capital Region 1100 Ohio Drive, SW Washington, DC 20242

RE: Initiation of Section 106 Consultation for the Wetland Restoration Action Plan (WRAP) C&O Canal National Historical Park

Dear Mr. Gorder:

Thank you for initiating consultation with the District of Columbia State Historic Preservation Officer (SHPO) regarding the above referenced undertaking. We have reviewed the project submittal and are writing to provide our initial comments regarding effects on historic properties in accordance with Section 106 of the National Historic Preservation Act and its implementing regulations, 36 CFR Part 800.

Based upon our initial review, we understand that the WRAP will identify a range of wetland restoration actions. The NPS proposes to evaluate the effects of those actions on historic properties by developing a Programmatic Agreement (PA) pursuant to 36 CFR 800.14(b). However, since we also understand that *only two* WRAP sites have been identified within the District of Columbia, we do not wish to participate in the development of the PA. Instead, we believe it would be more appropriate and efficient to follow the standard four-step process outlined in 36 CFR 800.3 through 800.6 for the two sites – both of which are located within the C&O Canal National Historic Park.

Given the limited information that is available regarding the wetland restoration actions, it is not yet possible to provide specific comments about the likelihood of effects on historic built environment resources, but the general descriptions included in the project submittal suggest that effects on such resources, adverse or otherwise, are unlikely. We will provide more detailed comments as consultation continues.

With regard to archaeology, the two proposed WRAP sites have high potential for prehistoric, colonial and industrial resources and there are known archaeological sites near the project areas. Therefore, any ground disturbing activities in these areas will need to be planned to identify and avoid archaeological resources. Archaeological testing may also be needed if ground disturbance is proposed in untested areas and it may be necessary to hire professional archaeological consultants to conduct an archaeological survey.

Finally, we noted the "study areas" identified in the project submittal but are unable to provide comments about Area(s) of Potential Effect (APE) until we learn more about the types of actions will be proposed as part of the overall WRAP initiative, including those that may occur off-site and those that may have the potential to result in indirect effects. To expedite the process, the NPS may propose a draft APE for review and comment by our office.

Mr. Joel Gorder Initiation of Section 106 Consultation for the Wetland Restoration Action Plan (WRAP) C&O Canal National Historical Park February 3, 2017 Page 2

If you should have any questions or comments regarding this matter, please contact me at andrew.lewis@dc.gov or 202-442-8841. Questions relating to archaeology should be directed to Ruth Trocolli at ruth.trocolli@dc.gov or 202-442-8836. Otherwise, we look forward to consulting further with you to continue the Section 106 review process.

Sincerely,

Senior Historic Preservation Officer DC State Historic Preservation Office

17-0231

This page intentionally left blank

APPENDIX B

WETLANDS RESTORATION ACTION PLAN
FOR CATOCTIN MOUNTAIN PARK, CHESAPEAKE & OHIO CANAL NATIONAL
HISTORICAL PARK, HARPERS FERRY NATIONAL HISTORICAL PARK, AND
MONOCACY NATIONAL BATTLEFIELD

This page intentionally left blank