

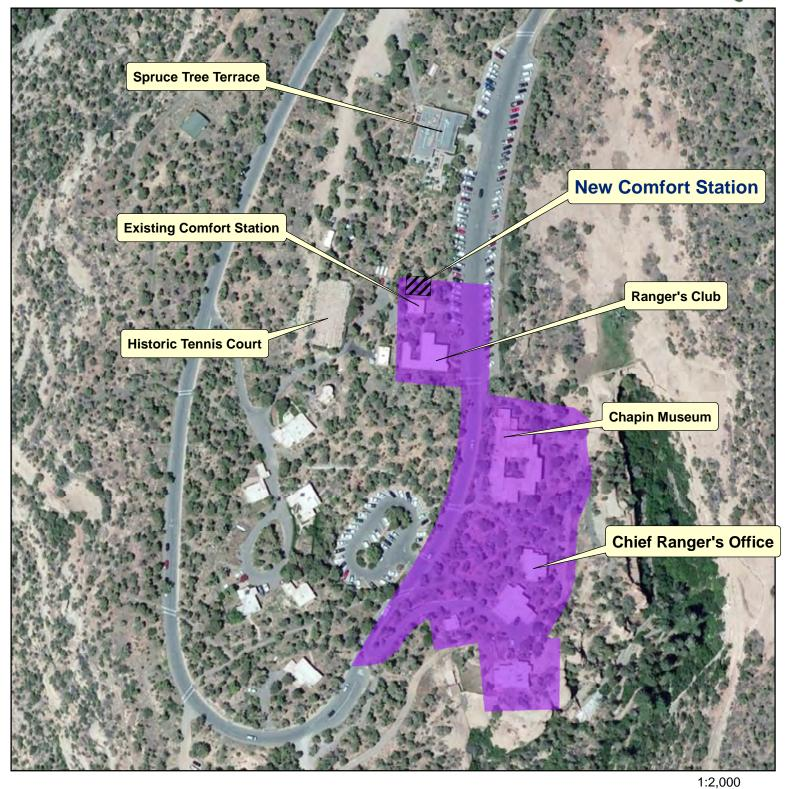
USGS 7.5' Moccassin Mesa Quadrangle

0 5001,000 2,000 3,000 4,000 Feet 0.2 0.4 0.6 8.0 Miles

June 2016

Universal Transverse Mercator, North American Datum 1983





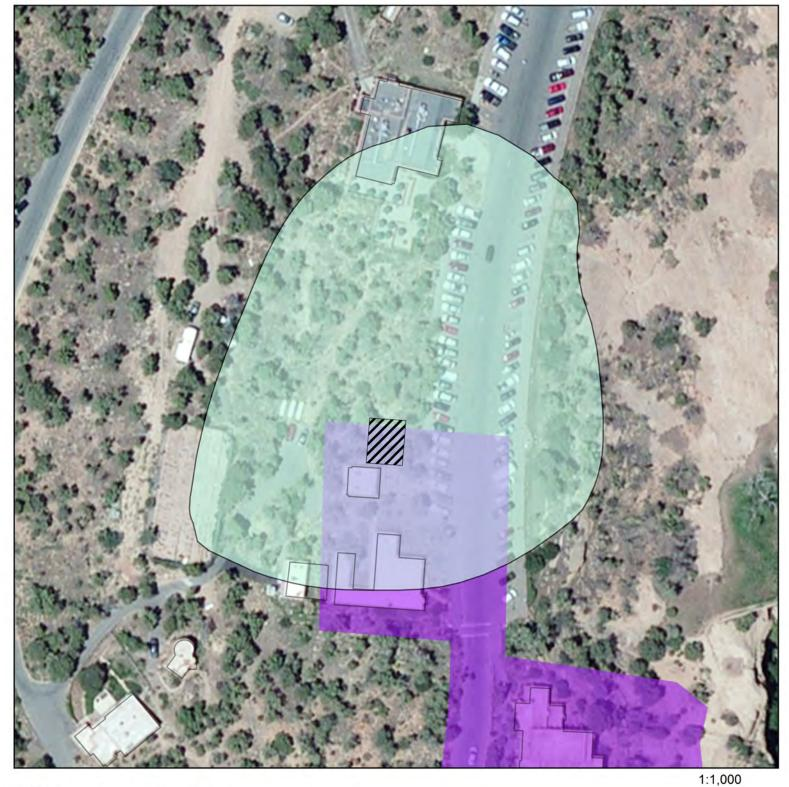
0 40 80 160 240 320 Feet 0.015 0.03 0.045 0.06 0.00500750 Miles

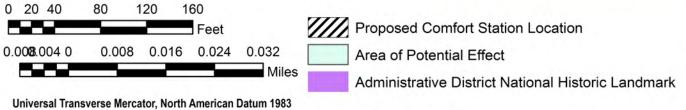
Proposed Comfort Station Location

Administrative District National Historic Landmark









N 2016

July 2016