WELCOME

TO THE CONSULTING PARTIES MEETING FOR THE

CONSTITUTION GARDENS REHABILITATION PROJECT

AGENDA

Welcome and Introductions

Presentation

- Project Team
- Project Area
- Purpose & Need
- Section 106 Process
- Site History
- Draft Area of Potential Effect
- Character Defining Features
- Alternatives
- Opportunities to Comment



Project Team

National Park Service

National Mall and Memorial Parks
National Capital Region
Denver Service Center
The Louis Berger Group

Trust for the National Mall

Design Team

PWP Landscape Architecture

Rogers Partners

Davis Buckley Architects

Magnusson Klemencic Associates

Aquatic Design and Engineering

Buro Happold

Faithful and Gould



PROJECT AREA

Landscape Terrain & Trees

Lockkeeper House

West End Concession

Signers Island

Lake

No Pavilion 17th St. NW











- Poor condition of Lockkeeper House
- Poor water quality in lake
- Poor soils resulting in unhealthy trees and landscape
- Improvements needed for pedestrian and vehicular access & circulation
- Improvements needed for visitor amenities, education and services



PURPOSE

Follow the 2010 National Mall Plan for Constitution Gardens to create a restful, high-quality, multipurpose visitor destination.

Improve

- functional ecology, visitor services, and accessibility
- water and natural resource conditions
- the lake as self-sustaining
- service and pedestrian circulation
- visitor amenities and interpretation

Create

- energy efficient and sustainable facilities
- flexible venues for entertainment and events
- enhanced passive recreational opportunities
- adaptive reuse of the Canal Lockkeeper's House



NEED

Constitution Gardens is a living legacy to the founding of the republic, an oasis in urban landscape.

- Ecological, structural, and physical problems
- Lacks utility envisioned by NPS for the National Mall
- Low quality of visitor experience
- Underused area of the National Mall



CURRENT CONDITIONS





LAWS & PROCEDURES



NATIONAL HISTORIC PRESERVATION ACT SECTION 106



NHPA SECTION 106 PROCESS and CONSULTATION

We are here

Step 1: Initiate Section 106 Review

- Define Undertaking
- Define draft Area of Potential Effect (APE)
- Identify and meet with Consulting Parties

Step 2: Identify & Document Historic Properties

- Identify and document historic properties
- · Finalize APE

Step 3: Assess & Resolve Adverse Effects

- Identify adverse effects and potential resolutions
- Continue consultation

Step 4: Draft Agreement Document

 Draft agreement document with proposed changes and resolutions as needed.

Step 5: Execute Agreement Document

Execute historic preservation agreement document



Consulting Parties Involvement



Consulting Parties Involvement



Consulting Parties Involvement

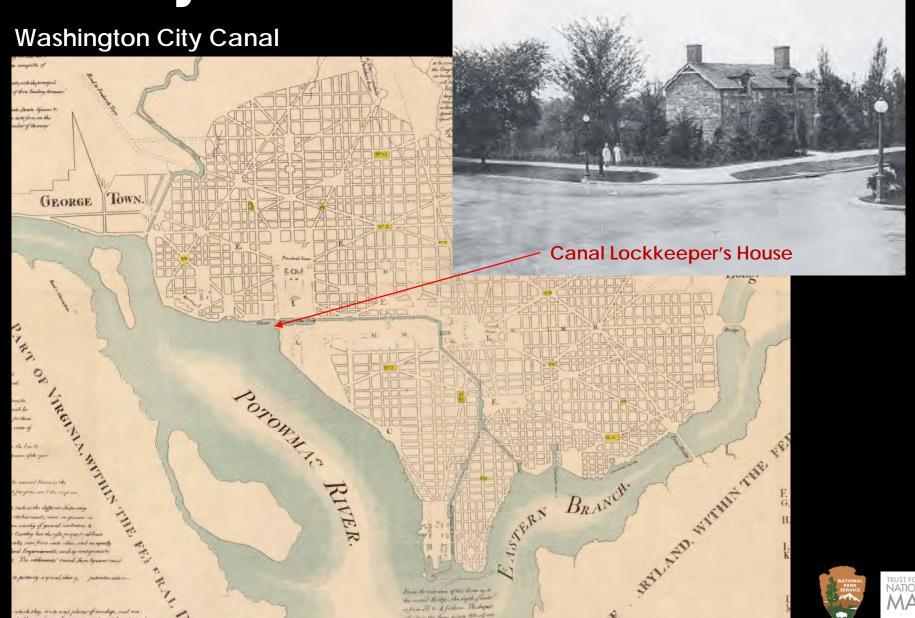


Consulting Parties Involvement



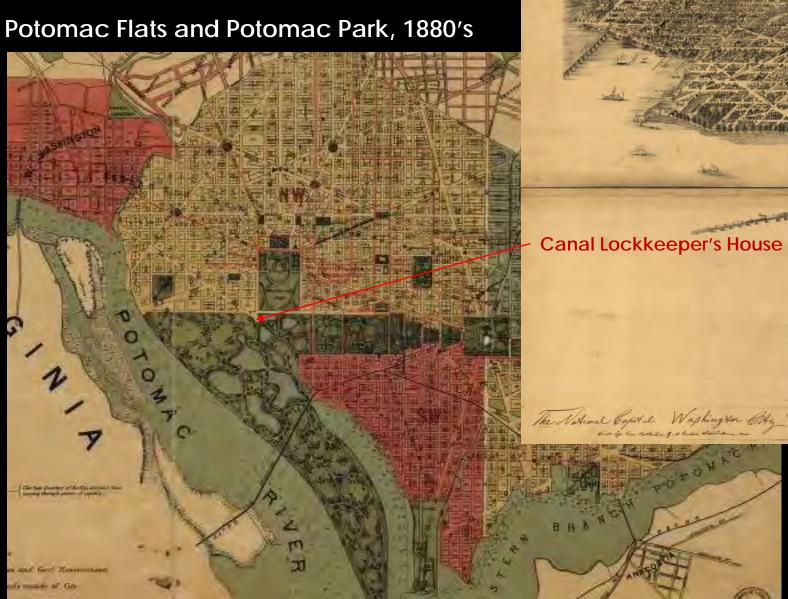














McMillan Plan for the National Mall, 1901







Temporary Navy Offices, 1914-1971





Skidmore Owings and Merrill Design for Constitution Gardens





LOCKKEEPER'S HOUSE HISTORY

1837 - Constructed by the Chesapeake and Ohio Canal Company at the 17th Street Wharf, where their canal terminated at the Washington City Canal. Built as a two and one half story banked stone structure with brick chimneys on the gable ends. I-house plan with a central stair at interior.



1873 - This section of the C&O canal infilled (replaced by B Street/Constitution Avenue), the Lockkeeper's House fell into disuse.

1902 – West Potomac Park created. Ownership of house transferred to Army Corps of Engineers, who renovated the building to accommodate a toolshed and a watchman's house. Grade change around the building subsumed lowest story.





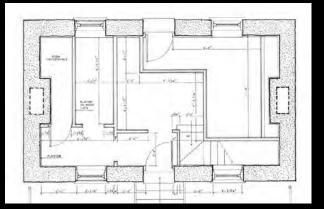
LOCKKEEPER'S HOUSE HISTORY

1915 – Lockkeeper's House relocated in conjunction with a road widening project. Only the upper one and one-half stories were moved as a part of the project.



1916 –Exterior rehabilitated to "its original design as nearly as possible", with new roof, new gables. Brick chimneys were removed and replaced with shorter stone chimneys. New south entry door installed.

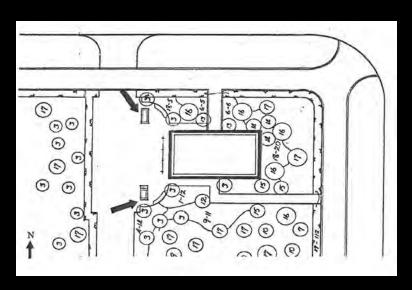
Interior renovated to accommodate toilet rooms and a bicycle room on the first floor, lockers for watchmen on the second. New stair installed in northwest corner.



20th century changes – The Lockkeeper's House accommodated a holding cell in later years, and toilets were changed out, but interior finishes primarily date from the 1910's. West chimney removed at first floor, leaving chimney above unsupported.



MOUNTING BLOCK



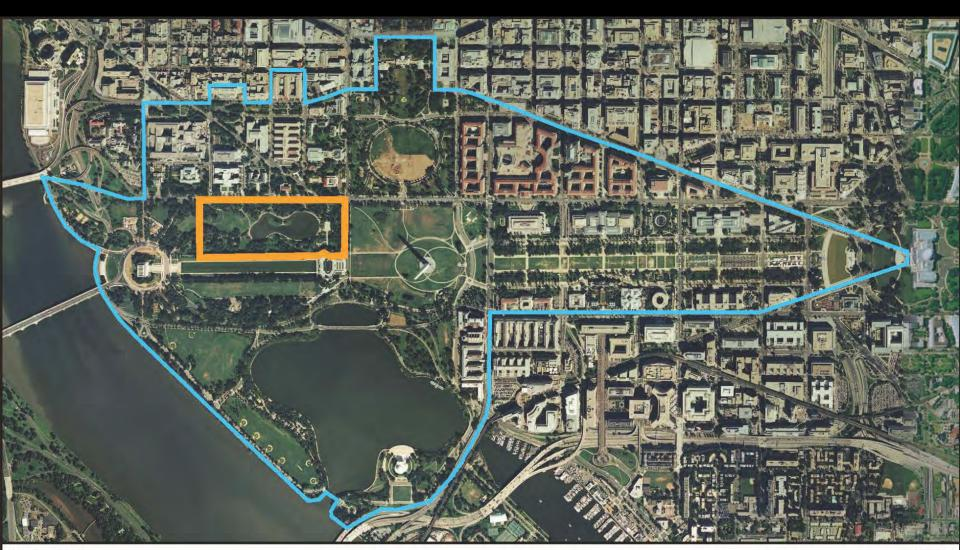
1916 – Two mounting blocks were added as a part of the West Potomac Park project.



One remains on site, moved several times in the last century. It will be incorporated into the new design, in association with the Lockkeeper's House.



DRAFT AREA OF POTENTIAL EFFECT






Draft Area of Potential Effect

Project Area



Topography:

Low central area occupied by lake





Topography: Flood control levee






Topography: Gentle slopes





Topography: Plateau at overlook





Topography: Western knoll





Topography:

North berm (from Constitution Gardens)





Topography:

North berm (from Constitution Avenue)





Spatial OrganizationOpen central area ringed by trees





Land use:

- 1. Passive recreation
- 2. Respite between monuments
- 3. Memorials
- 4. Ceremonies
- 5. Demonstrations
- 6. Catch and release fishing









Vegetation: Deciduous trees





Vegetation:

Lawns





Vegetation: Magnolias on island





Vegetation:





Vegetation:

Honey locust trees on Overlook Terrace





Vegetation:

Sycamores – former 21st St. alignment

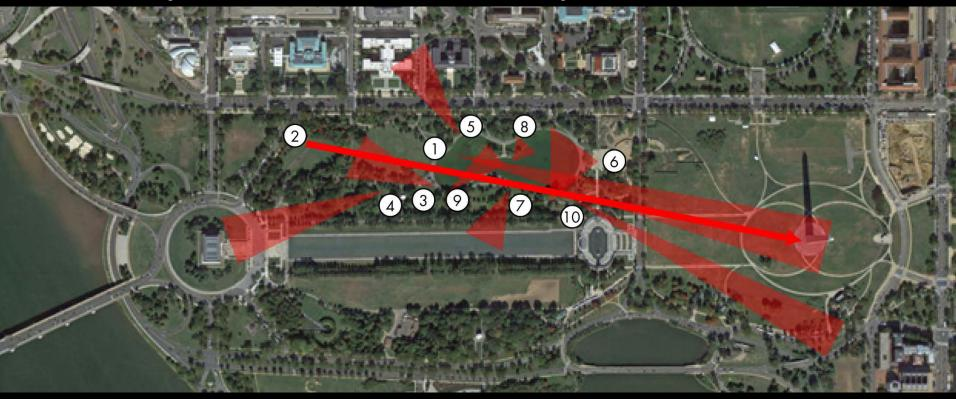






Views and Vistas:

- 1. Vistas from Park to Washington Monument
- 2. Vista from Vietnam Veterans Memorial
- 3. Vistas to the Vietnam Veterans Memorial
- 4. Vistas to the Lincoln Memorial
- 5. Views to buildings north of Constitution Avenue
- 6. Views from the Overlook Terrace
- 7. Views to Reflecting Pool area
- 8. Internal views to the lake
- 9. Internal views to the island
- 10. Views to buildings on or near the National Mall





Views and Vistas:

Vistas from park to Washington Monument







Views and Vistas:

Vistas to and from the Vietnam Veterans Memorial





Views and Vistas:Vistas to the Lincoln Memorial





Views and Vistas:

Views to buildings north of Constitution Avenue









Views and Vistas:

Views from the Overlook Terrace





Views and Vistas:


Views from the Overlook Terrace





Views and Vistas:

Views to Reflecting Pool area





Views and Vistas: Internal views to the lake









Views and Vistas: Internal views to the island










Views and Vistas:

Views to buildings on or near the National Mall



which is expected to open on the National Mall in 2015

Buildings and Structures:Island and 56 Signers Memorial






Buildings and Structures:

Lockkeeper's House







Buildings and Structures:

Overlook Terrace and three terraces and stairways west from overlook terrace Walks parallel to staircases West end concessions stand







Circulation:

Loop walk around lake





Circulation:

NE and SE diagonal walks to overlook terrace Walk from Constitution Avenue through overlook terrace to WWII Memorial Sidewalks along 17th Street and Constitution Avenue













Constructed Water Features: Lake






Small scale features:

Benches, lights, Washington City Canal memorial stone and plaque, mounting block








The following are listed as contributing but are outside the area of undertaking: VVME flagpole, "In Memory" plaque, VVME light fixtures, locators.



ALTERNATIVE - NO ACTION

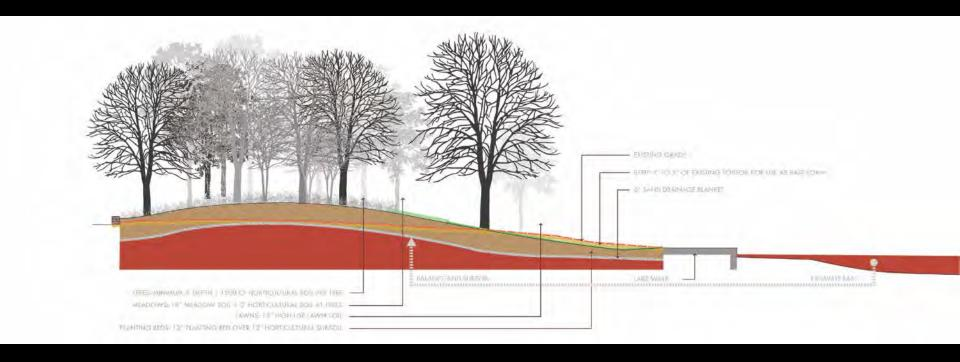


ELEMENTS COMMON TO EACH ACTION ALTERNATIVE

- 1. RESPECT THE ORIGINAL DESIGN CONCEPT
- 2. IMPROVE THE HEALTH AND BEAUTY OF THE LAKE AND LANDSCAPE
- 3. IMPROVE PEDESTRIAN EXPERIENCE
- 4. CREATE PROTECTION FROM STREET NOISE
- 5. PROVIDE A VISITOR PAVILION AND RESTROOMS
- 6. IMPROVE BUS MOVEMENT AT CONSTITUTION AND 17^{TH}
- 7. REHABILITATE LANDSCAPE ON SIGNERS ISLAND
- 8. PROTECT VIRGINIA AVENUE VIEW CORRIDOR
- 9. ENHANCE WALKING CONNECTION TO WWII MEMORIAL
- 10. ADD CAPITAL BIKESHARE STATION



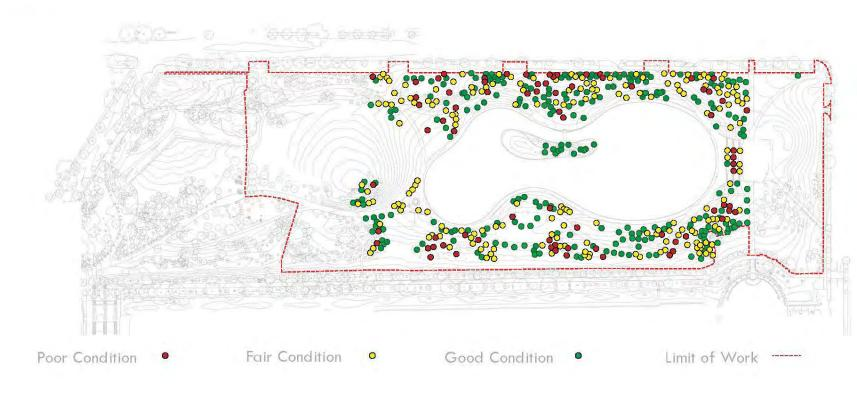
Topography and Soils





Vegetation

TREE CONDITION



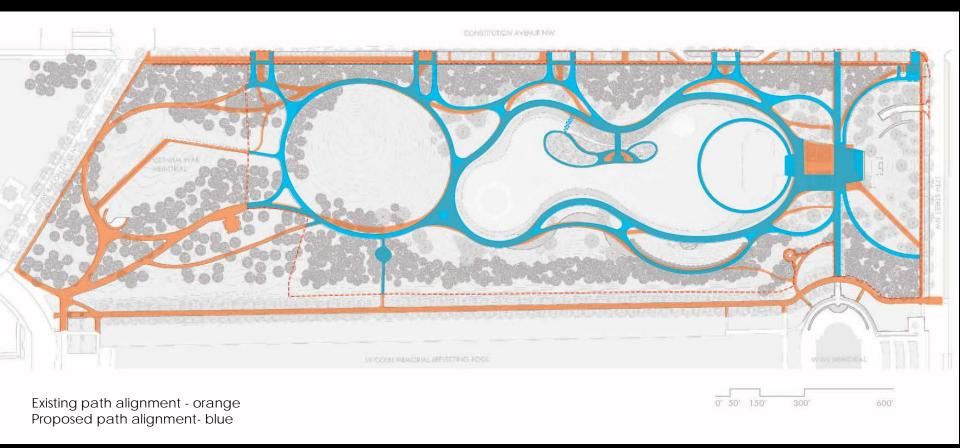


Lake





Circulation





















TOPOGRAPHY



SPATIAL ORGANIZATION AND LAND USE



CIRCULATION



VEGETATION



BUILDINGS AND STRUCTURES



VIEWS AND VISTAS



CONSTRUCTED AND OTHER FEATURES

LOCKKEEPER'S HOUSE ALTERNATIVE 1, OPTION A



Relocate Lockkeeper's House 40 feet southwest.

Repair exterior envelope, add brick chimneys based on historic photos.

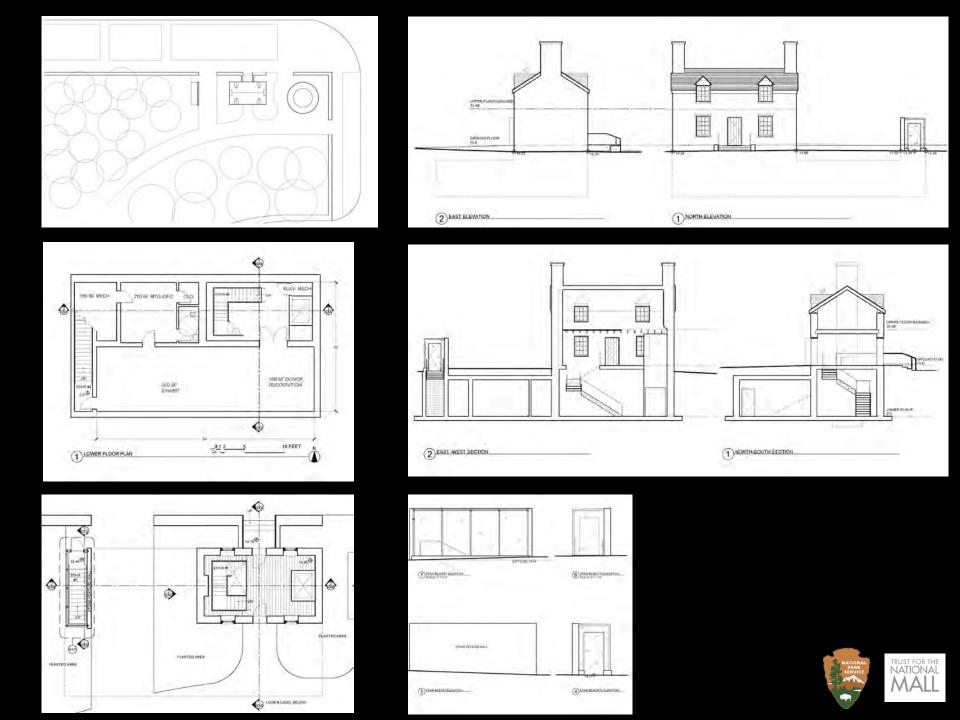
Upper floor joists to remain in place, some flooring to remain.

Install House on an approximately 1,500 sf lower story to accommodate interpretive space for the house and canal, as well as donor recognition.

Adaptive reuse of the interior will retain relevant aspects of integrity, will meet the Secretary of the Interior's Standards. Stair and elevator held away from walls, making original space clearly perceptible.

Second exit stair necessary. New stair enclosure located behind a stone feature wall forming the west end of the entry plaza.





LOCKKEEPER'S HOUSE ALTERNATIVE 1, OPTION B



Relocate Lockkeeper's House approximately 40 feet southwest of current location.

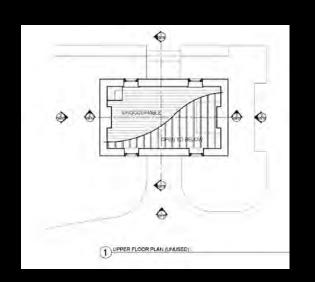
Repair exterior envelope, add brick chimneys based on historic photo.

Install House on small mechanical basement. No enlargement of space.

350 sf building will provide limited interpretive space.







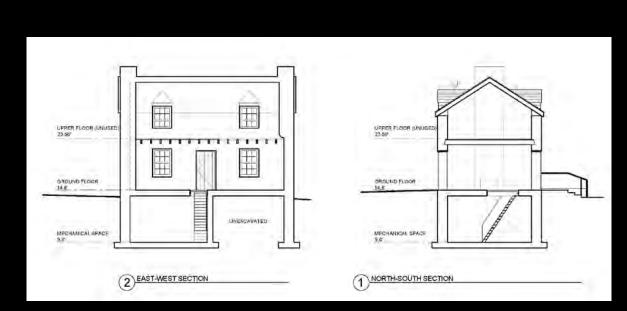
1

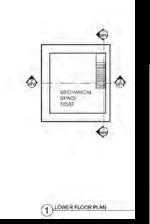
0

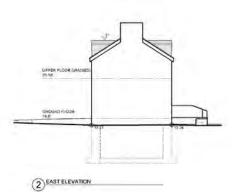
EXHIBIT AND DONCH RECODIVITION

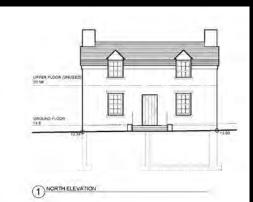
(2) OROUND FLOOR PLAN

6













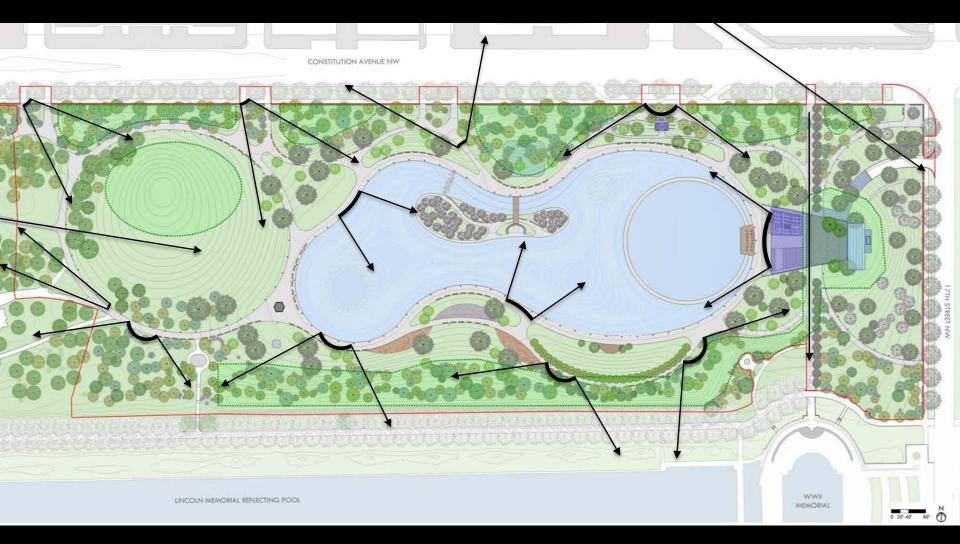
TOPOGRAPHY



VEGETATION



BUILDINGS AND STRUCTURES



VIEWS AND VISTAS



CONSTRUCTED AND OTHER FEATURES

LOCKKEEPER'S HOUSE ALTERNATIVE 2



Lockhouse at Lock 24, similar topography to 1835 site at Lockkeeper's House

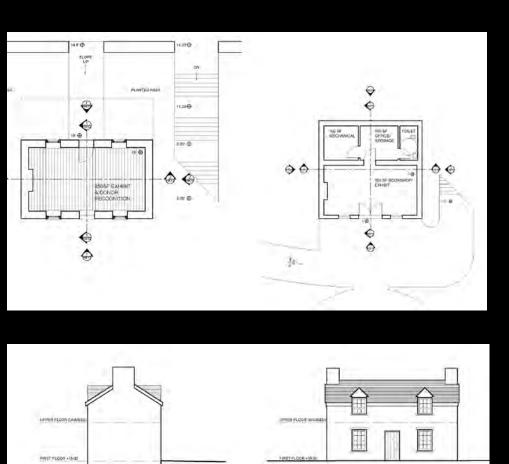
Relocate Lockkeeper's House approximately 500 feet west of current location.

Install House at a slope atop a banked, 700sf lower story, similar to the house in 1837.

New exterior wall to be sympathetic but distinct from historic structure.

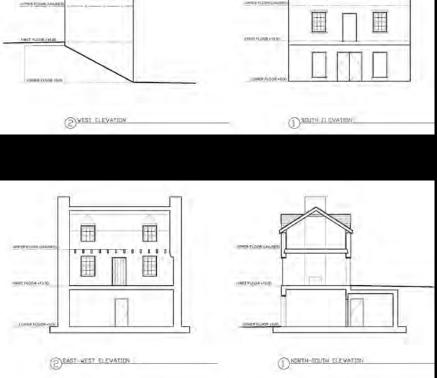
Interior more efficient than Alternative 1 Option A. Greater impact on PWP design.





1 NORTH ELEVATION

EAST ELEVATION





NHPA SECTION 106 PROCESS and CONSULTATION

We are here

Step 1: Initiate Section 106 Review

- Define Undertaking
- Define draft Area of Potential Effect (APE)
- Identify and meet with Consulting Parties

Step 2: Identify & Document Historic Properties

- Identify and document historic properties
- · Finalize APE

Step 3: Assess & Resolve Adverse Effects

- Identify adverse effects and potential resolutions
- Continue consultation

Step 4: Draft Agreement Document

 Draft agreement document with proposed changes and resolutions as needed.

Step 5: Execute Agreement Document

Execute historic preservation agreement document



Consulting Parties Involvement



Consulting Parties Involvement



Consulting Parties Involvement



Consulting Parties Involvement



ASSESSMENT OF EFFECT

	Alternative 1 – Sustainable Garden	Alternative 2 – Social Park
Character-Defining Landscape Features		
Buildings and Structures		gress
Views and Vistas	Olor	99,
Archeological Resources	14.4	
Avoidance/Minimization/Mitigation		
Section 106 Consulting Parties Comments		



OPPORTUNITIES TO COMMENT

Please submit comments by September 1, 2014 at:

www.parkplanning.nps.gov/COGA

or mail to:

ATTN: Constitution Gardens Rehabilitation Superintendent National Mall and Memorial Parks 900 Ohio Drive, SW Washington, DC 20024

