

U.S. Park Police H1 Stables Redevelopment Section 106 Consultation

April 15, 2019

Agenda

Introductions

Overview of Undertaking


Site History

Review of Draft Area of Potential Effect

Site + Building Layout Options

Discussion

Next Steps



Overview of Undertaking

Purpose

The purpose of the proposed project is to redevelop the horse stable facilities essential to the U.S. Park Police (USPP) mission as included in the approved National Mall Plan. The project is intended to improve horse living and stable conditions, provide adequate administrative space and storage, improve operational access, reduce vehicular and pedestrian conflicts, address drainage concerns, and engage the public through limited education/interpretation program.



Existing stables, paddock, and office trailer



Existing paddock behind stables and storage



Existing manure dumpster



Existing parking area accessed from Ash Road

Need

The Plan is needed to address the following concerns and ongoing issues affecting USPP's ability to carry out its mission:

- The appearance and quality of the existing facility is inconsistent with the character and quality of the National Mall* and is directly visible from Ash Road and sensitive areas of the National Mall
- The existing facility lacks adequate paddock space, stalls, and storage for horses and equipment
- The existing storage facilities for food, bedding, hay, sawdust, and manure attract pests
- Poor drainage and grading results in stormwater affecting manure and other storage areas
- The existing interior office space and parking is insufficient
- Existing access to the facility is insufficient for optimal operations and creates safety hazards along Ash Road
- The existing facilities are not energy efficient or sustainable





Existing paddock and stables



Existing storage

Site Context

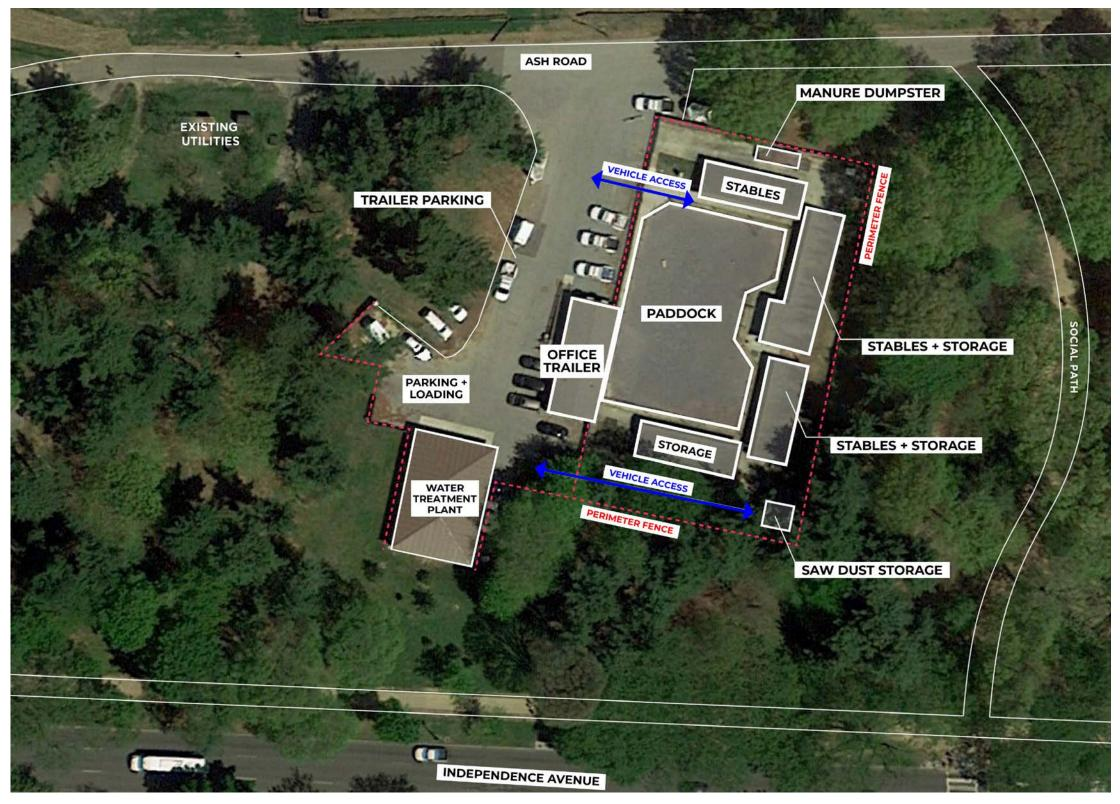
- The 3.38-acre project area is located on NPS land on the National Mall between the Korean War Veterans Memorial and the DC War Memorial.
- The National Mall and Memorial Parks (NAMA)
 NPS unit administers the project area.
- The project area is part of the East and West Potomac Parks Historic District.




Section 106 Consultation April 15, 2019

Project Background

- The facility was originally built as a temporary structure to support 1976
 Bicentennial events.
- The facility has undergone a few refurbishments in the 1980s and in 2000 and repairs for storms, but no major renovations since it was originally built.
- The facility was determined necessary in this location based on a study in the 1990s.
- The redevelopment of the facility is identified in the National Mall Plan (2010).

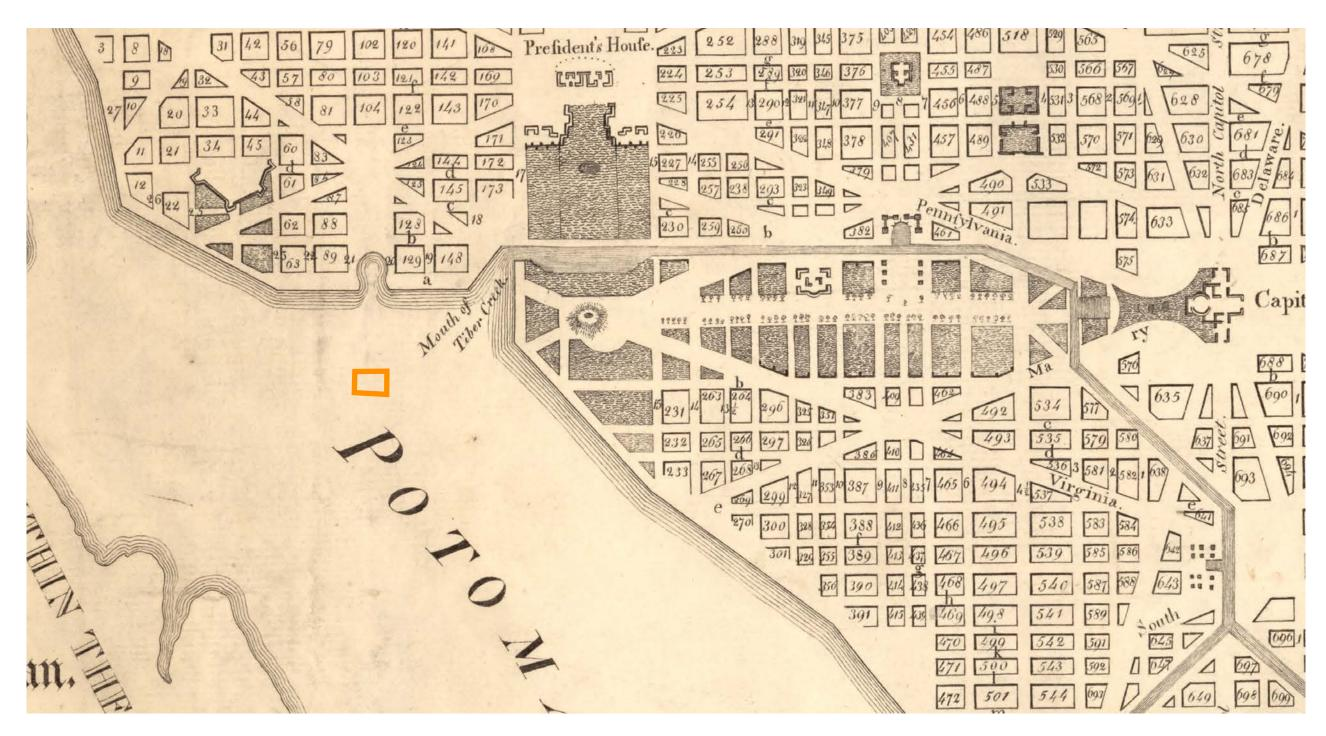


EXISTING CONDITIONS



Section 106 Consultation April 15, 2019

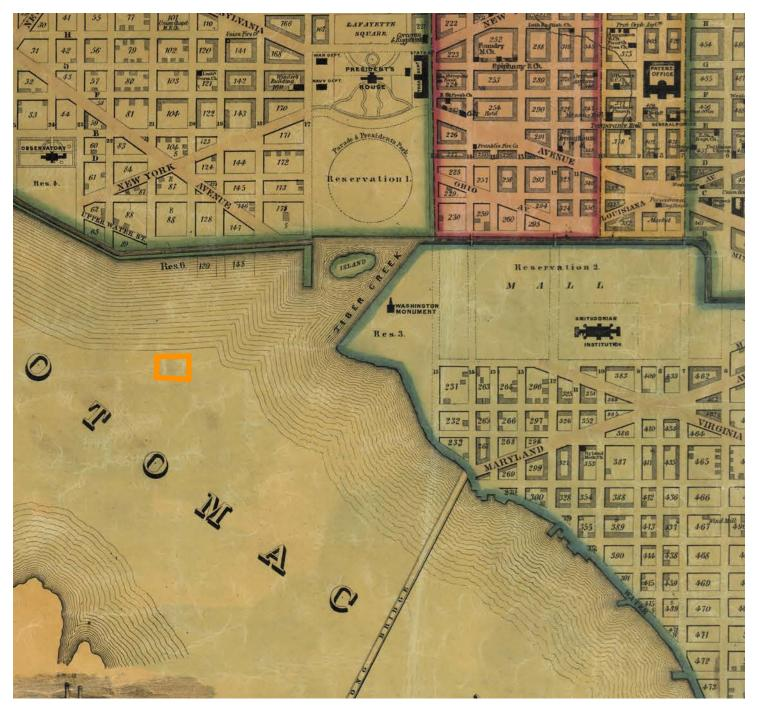
Site History

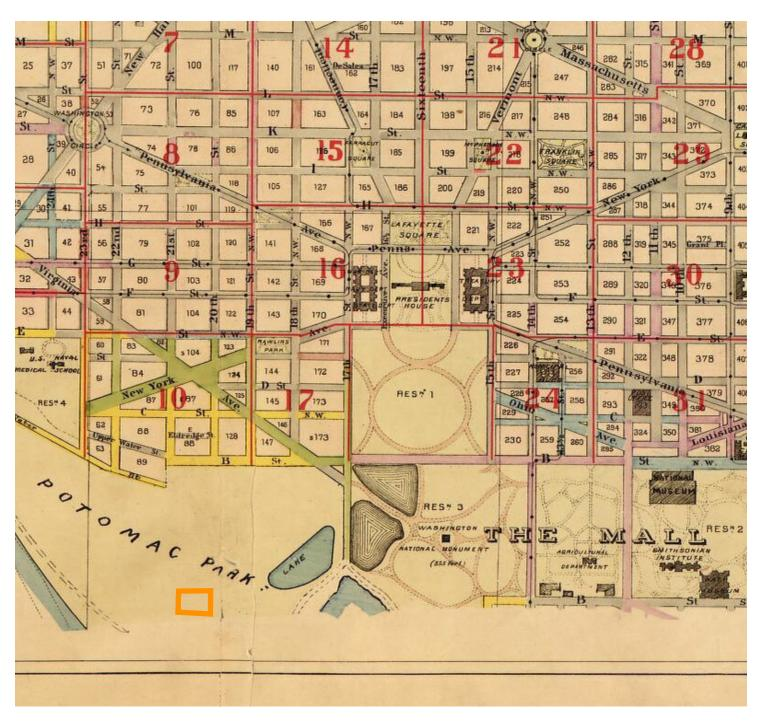


1792

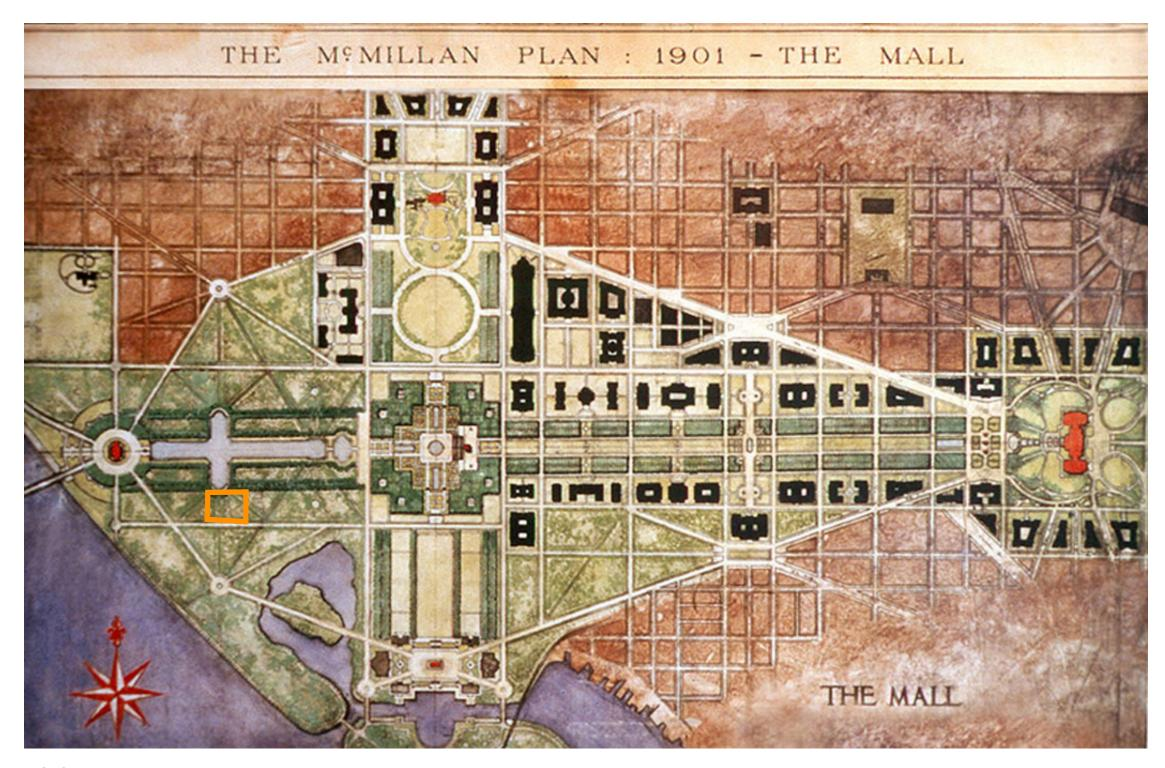
Section 106 Consultation April 15, 2019

Site History






1851



1901








1916-1919¹ 1935²

1963³

¹Harris & Ewing, photographer. Aerial view toward Lincoln Memorial, Washington, D.C. District of Columbia United States Washington D.C. Washington D.C. None. [Between 1916 and 1919] [Photograph] Retrieved from the Library of Congress, https://www.loc.gov/item/2016854282/.

² Keystone View Company. (1935) Lincoln Memorial from Washington Monument. Washington D.C, 1935. Meadville, Pa.; New York, N.Y.; Chicago, Ill.; London, England: Keystone View Company, Manufacturers and Publishers. [Photograph] Retrieved from the Library of Congress, https://www.loc.gov/item/2017647236/.

³ O'Halloran, T. J., photographer. (1963) Aerial view of marchers, from the Lincoln Memorial to the Washington Monument, at the March on Washington. Washington D.C, 1963. [Photograph] Retrieved from the Library of Congress, https://www.loc.gov/item/2013649717/.



1944



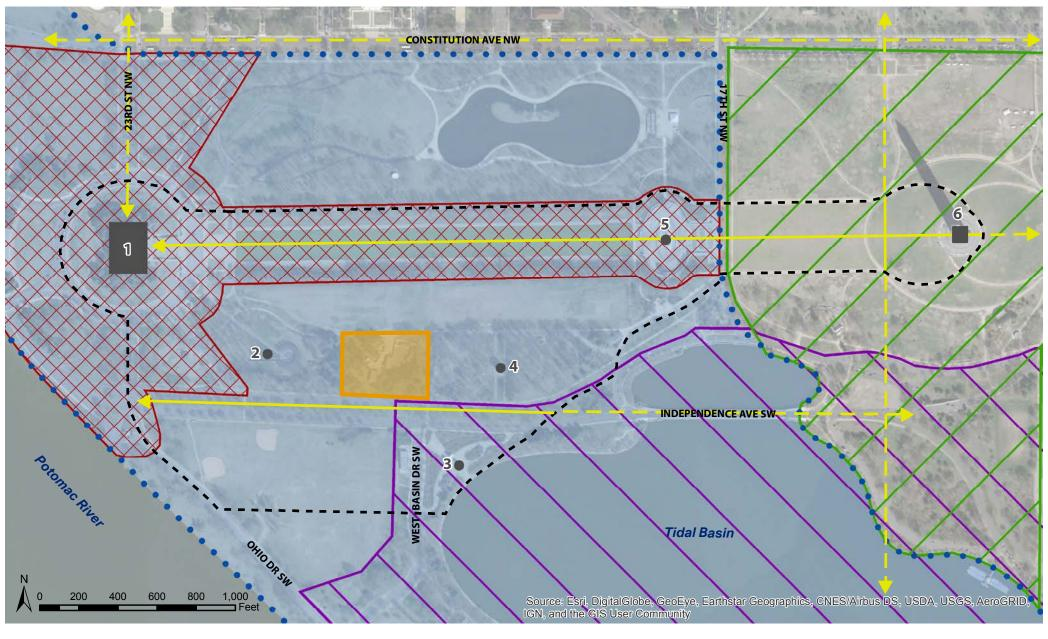


1988



1999 2018

Draft Area of Potential Effect



LEGEND

- Draft Area of Potential Effect (APE)

 Project Site

 East and West Potomac Parks Historic District

 Lincoln Memorial Grounds Cultural Landscape

 Tidal Basin Cultural Landscape
- Washington Monument Grounds Cultural Landscape


 L'Enfant Plan of the City of Washington Vista in the APE

 L'Enfant Plan of the City of Washington Vista outside the APE

 Historic Resources in the APE

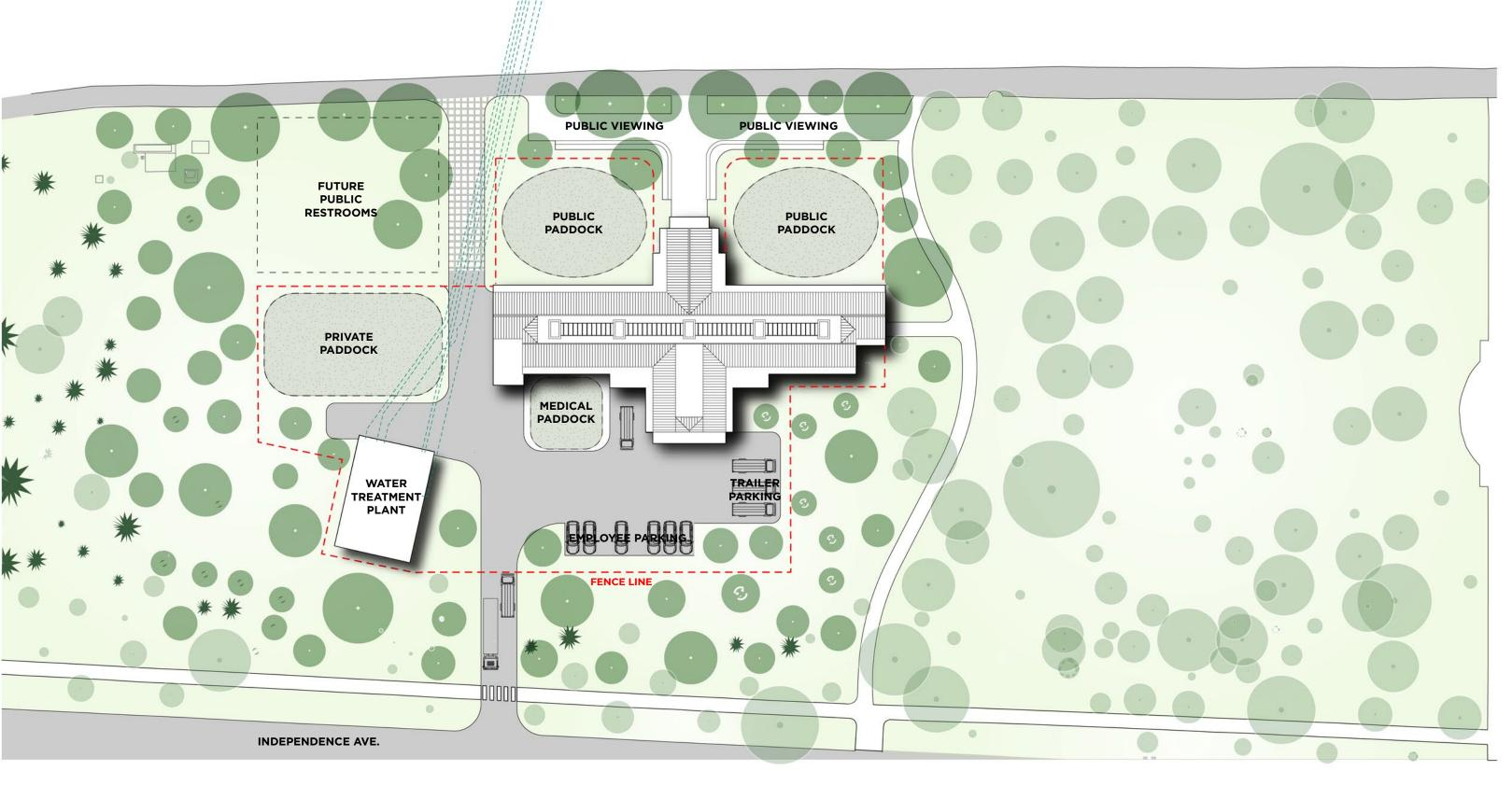
 Lincoln Memorial (and Statue of Lincoln)

 6
 - 2 Korean War Veterans Memorial
 - 3 Martin Luther King, Jr. Memorial
 - 4 DC War Memorial
 - 5 World War II Memorial
 - 6 Washington Monument




Site + Building Layout Options


U.S. Park Police H1 Stables Redevelopment






DC WAR MEMORIAL

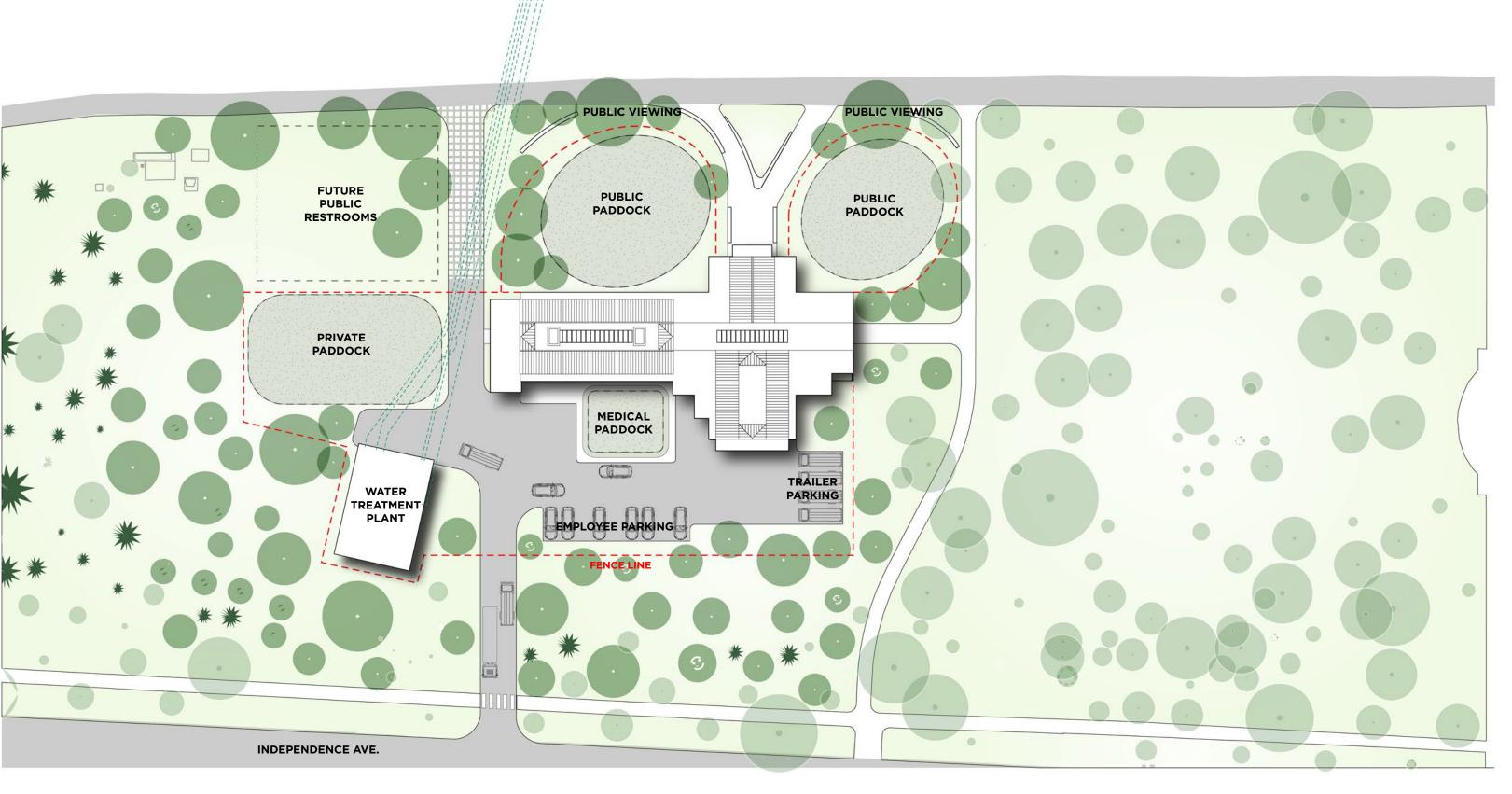




OPTION 1 - SYMMETRICAL BUILDING - ELEVATION FROM ASH ROAD




OPTION 1 - SYMMETRICAL BUILDING - ELEVATION FROM DC WAR MEMORIAL






DC WAR MEMORIAL

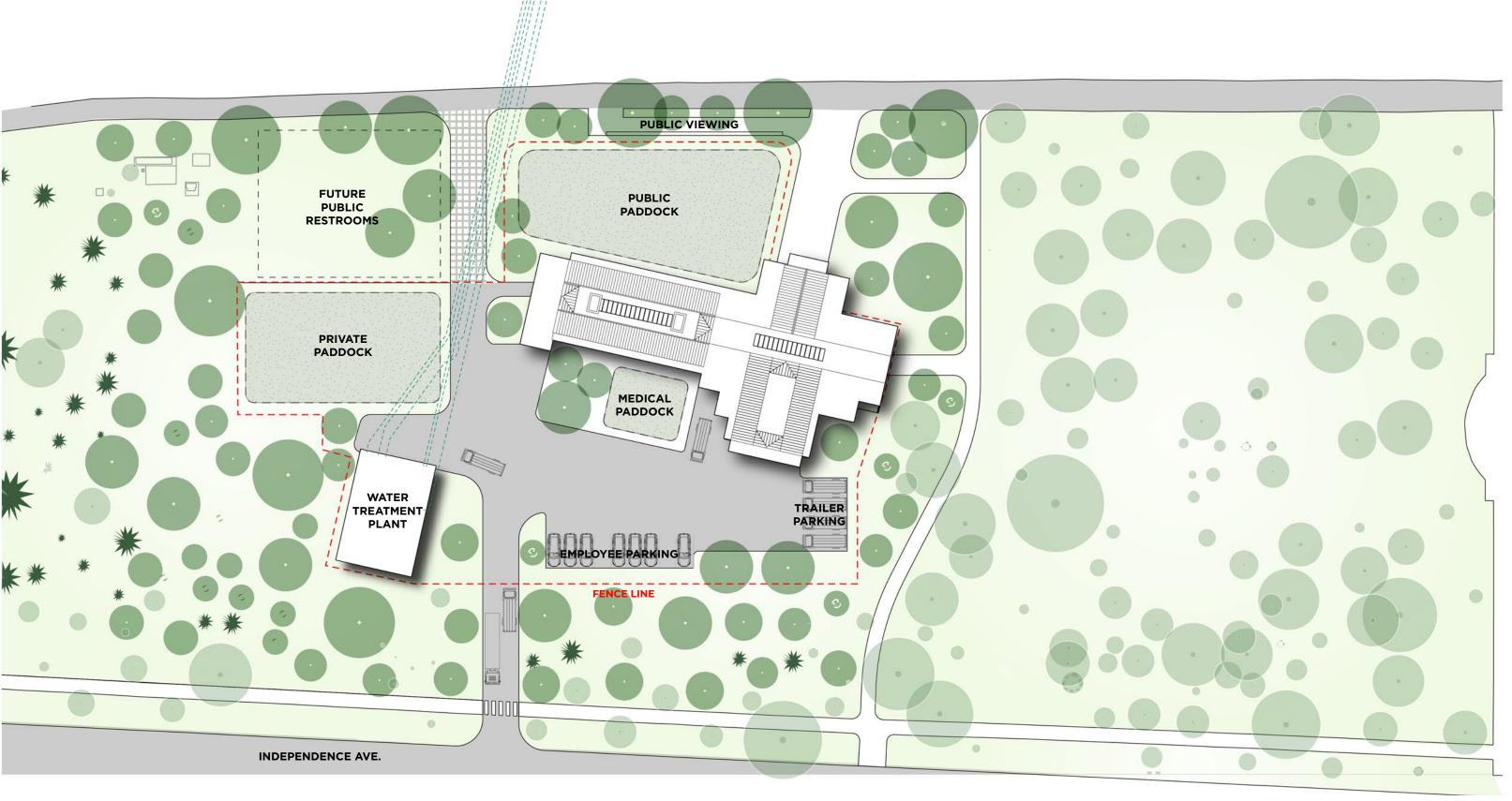




OPTION 2 - ASYMMETRICAL BUILDING - ELEVATION FROM ASH ROAD





OPTION 2 - ASYMMETRICAL BUILDING - ELEVATION FROM DC WAR MEMORIAL







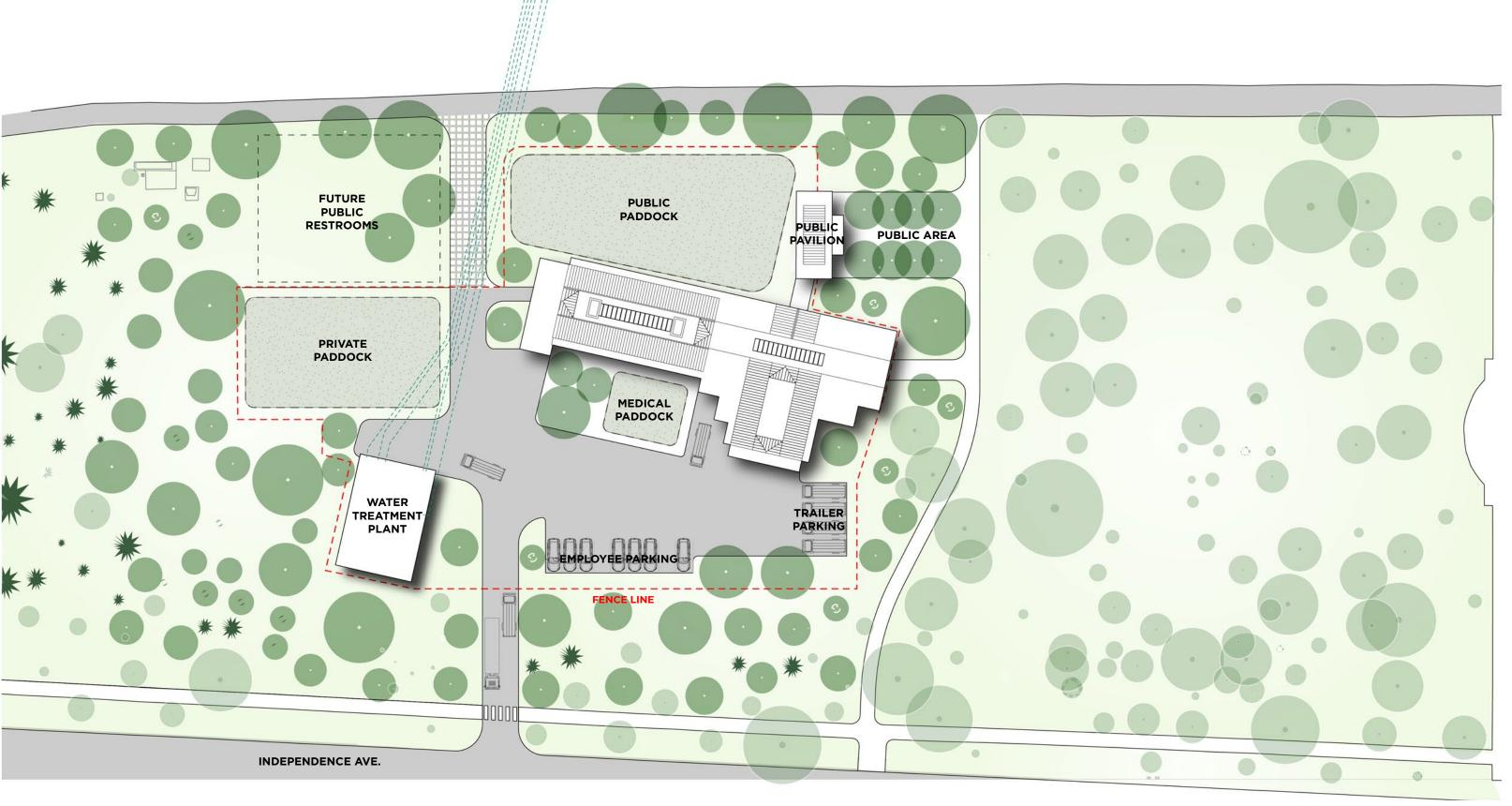




OPTION 3 - ASYMMETRICAL BUILDING ROTATED - ELEVATION FROM ASH ROAD




OPTION 3 - ASYMMETRICAL BUILDING ROTATED - ELEVATION FROM DC WAR MEMORIAL












OPTION 4 - ASYMMETRICAL DETACHED BUILDING - ELEVATION FROM ASH ROAD



OPTION 4 - ASYMMETRICAL DETACHED BUILDING - ELEVATION FROM DC WAR MEMORIAL

Discussion

- Potential effects
- Identified minimization measures
- Potential mitigation measures

Next Steps

- Receive comments by April 26, 2019 at https://parkplanning.nps.gov/H1Stables
- Continue design and evaluation of potential adverse effects on historic properties
- Next 106 meeting (TBD)
- Development of Environmental Assessment