## GOALS & FRAMEWORK

Highlight History
Improve Access + Connections
Repair Failing Infrastructure
Create a Garden from End to End
Enliven with Programming











#### Multiple Stakeholders:

Strollers

Joggers

Cyclists

Dog Walkers

Neighbors

Tourists

Kayakers

Fishermen

History Buffs

**Hipsters** 

#### Potential Additional Stakeholders:

School Groups

**Artists** 

Performers

Makers

Diners

Youth Groups

**Naturalists** 

Gardeners

# SITE CHARACTER


Aspects of the canal are magical in their current state. There are moments of beauty, of quiet, of intimacy and tactility.

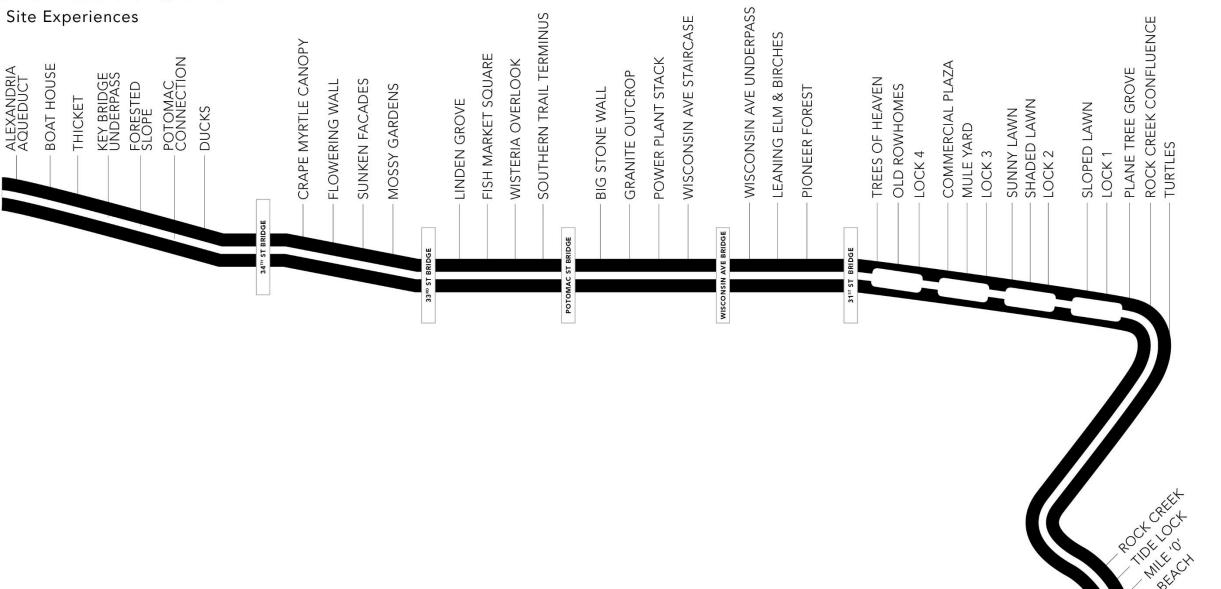












BEACH

#### CHARACTER ZONES





#### THE AQUEDUCT



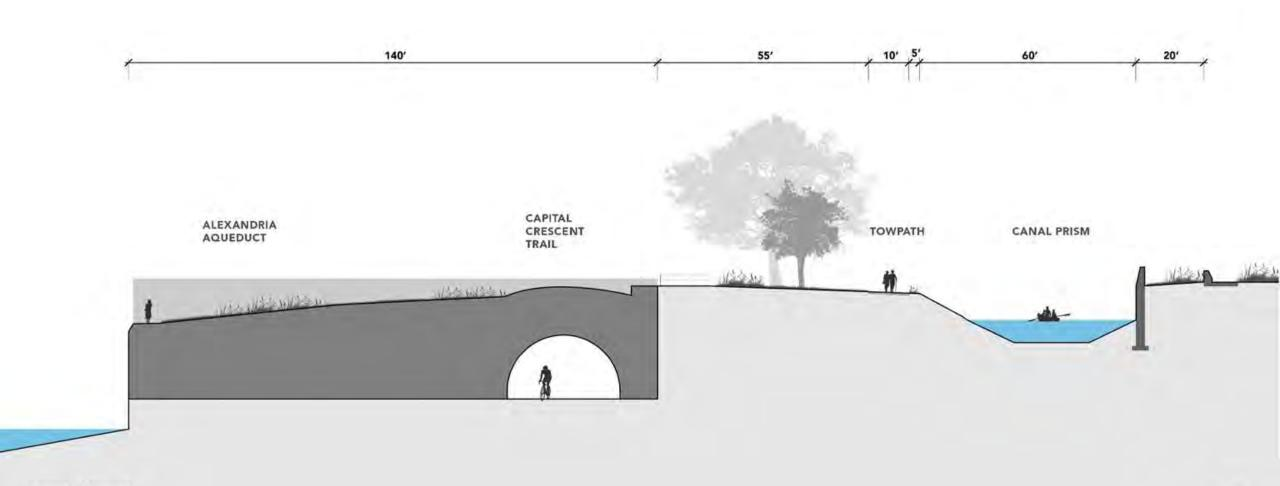




#### THE AQUEDUCT

Character Zones







#### THE UNDERPASS

50' 100'

From Key Bridge to 34<sup>th</sup> Street





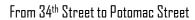
# THE UNDERPASS Character Zones TOWPATH CANAL PRISM

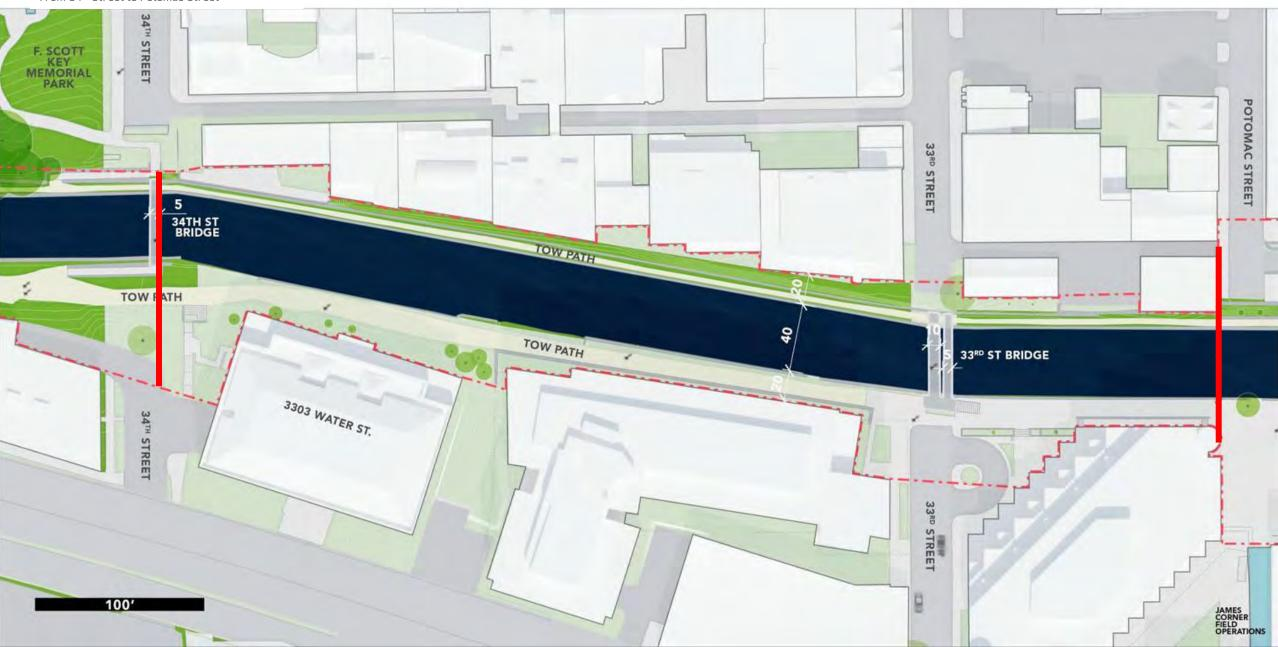





#### THE GARDENS

50' 100'



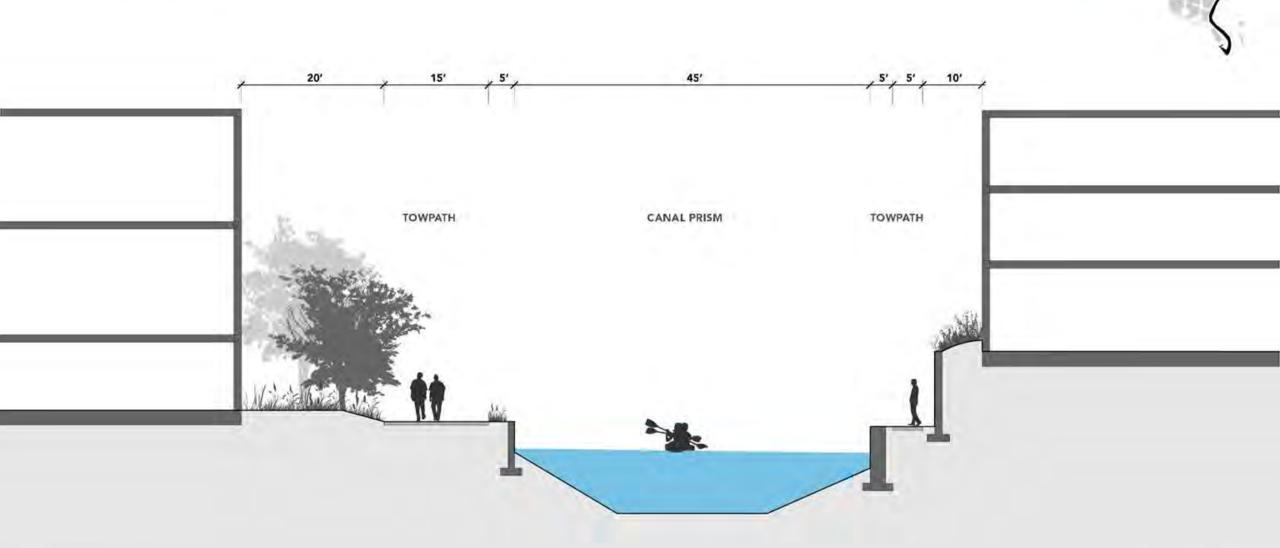






#### THE GARDENS

**Character Zones** 

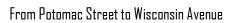


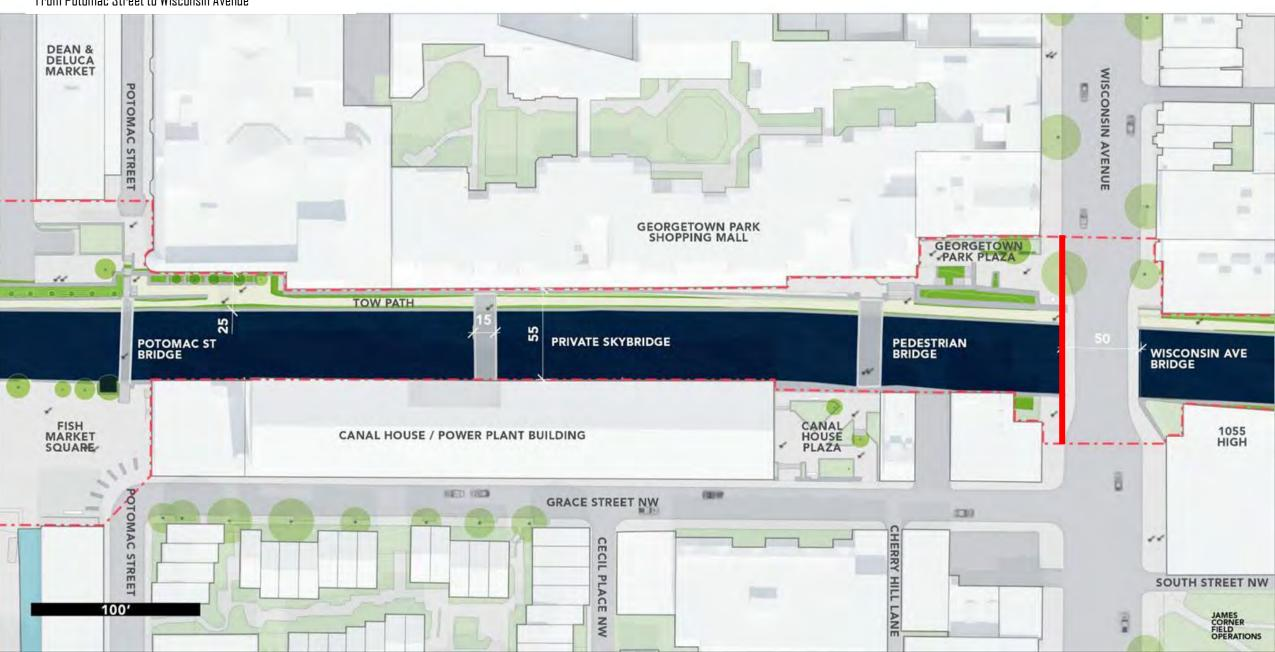





#### THE WALLS

0 50' 100'

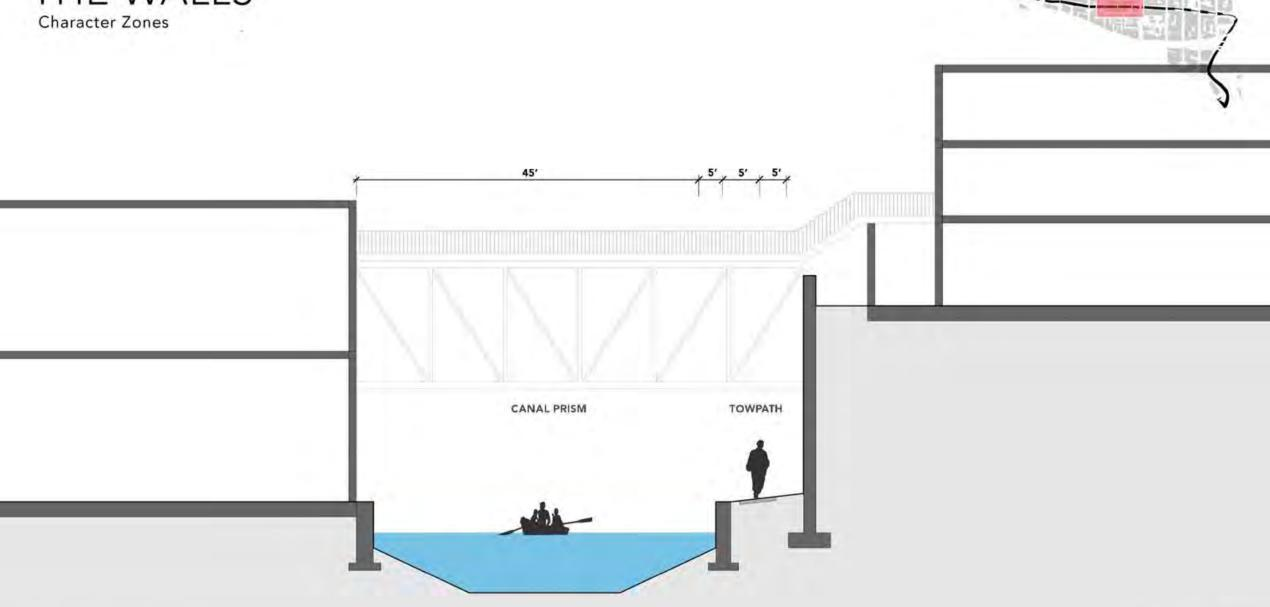









#### THE WALLS



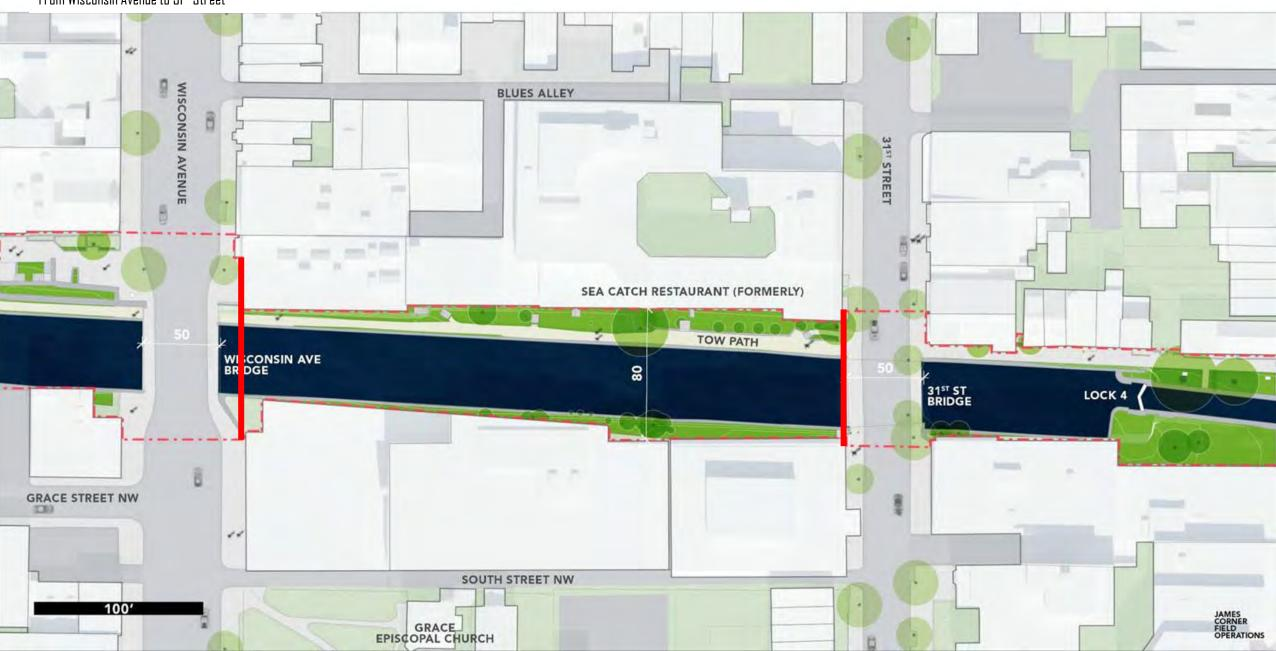




### THE GROVE





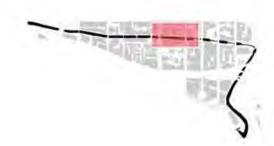


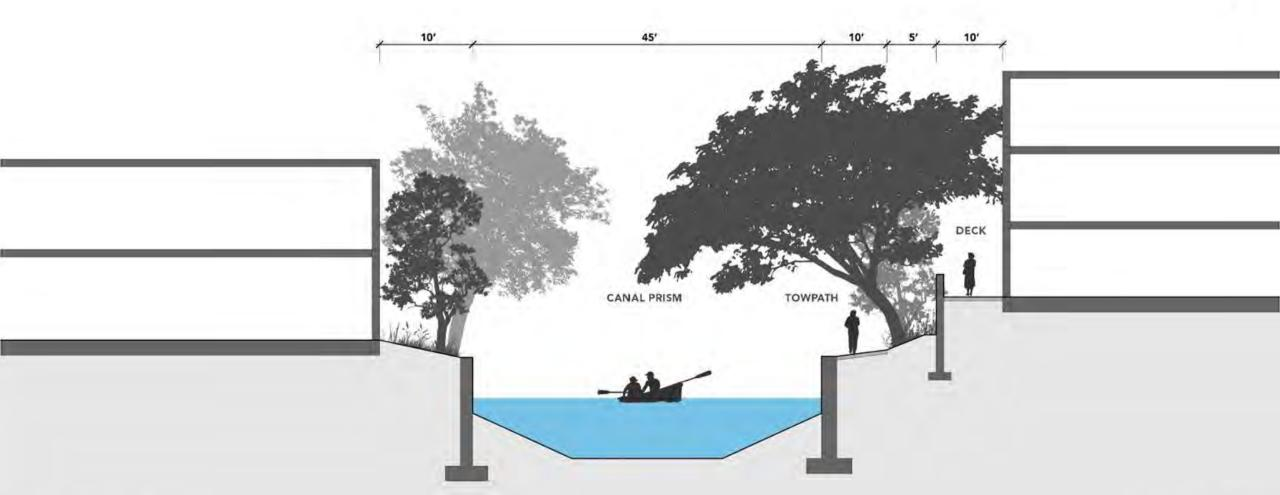




# THE GROVE

**Character Zones** 

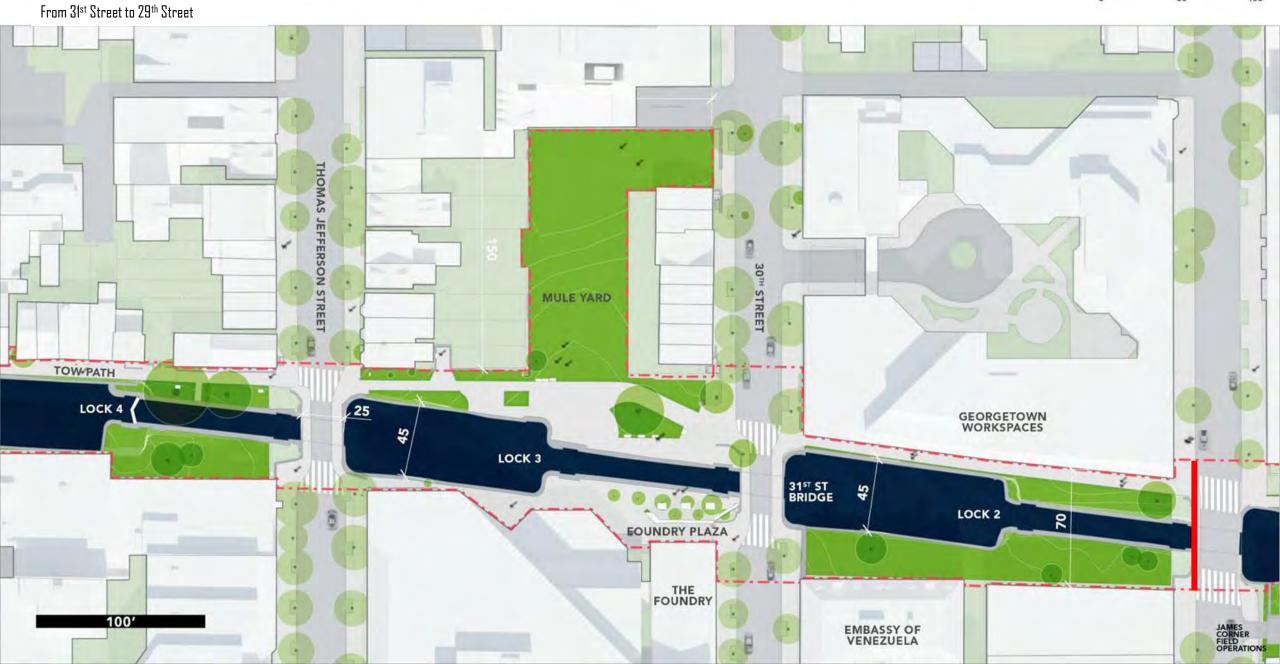









#### THE LOCKS





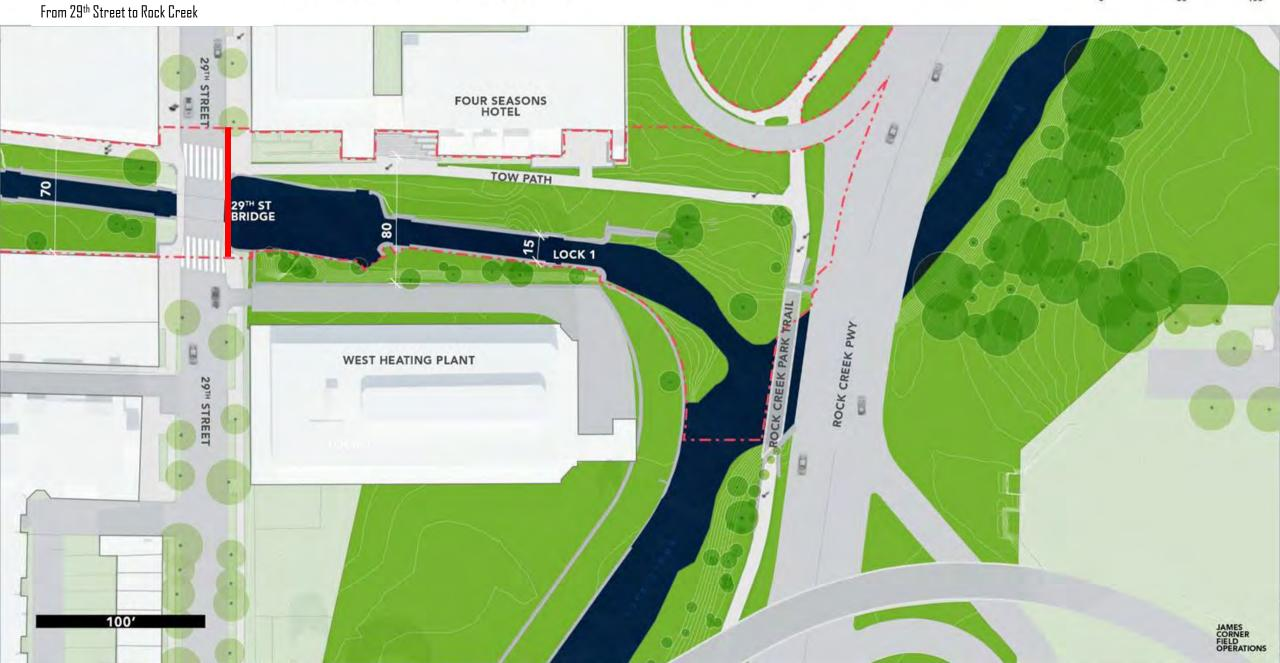


# THE LOCKS **Character Zones** 25' 15' THE LOCK LAWN 10'



### **ROCK CREEK CONFLUENCE**

50' 100'

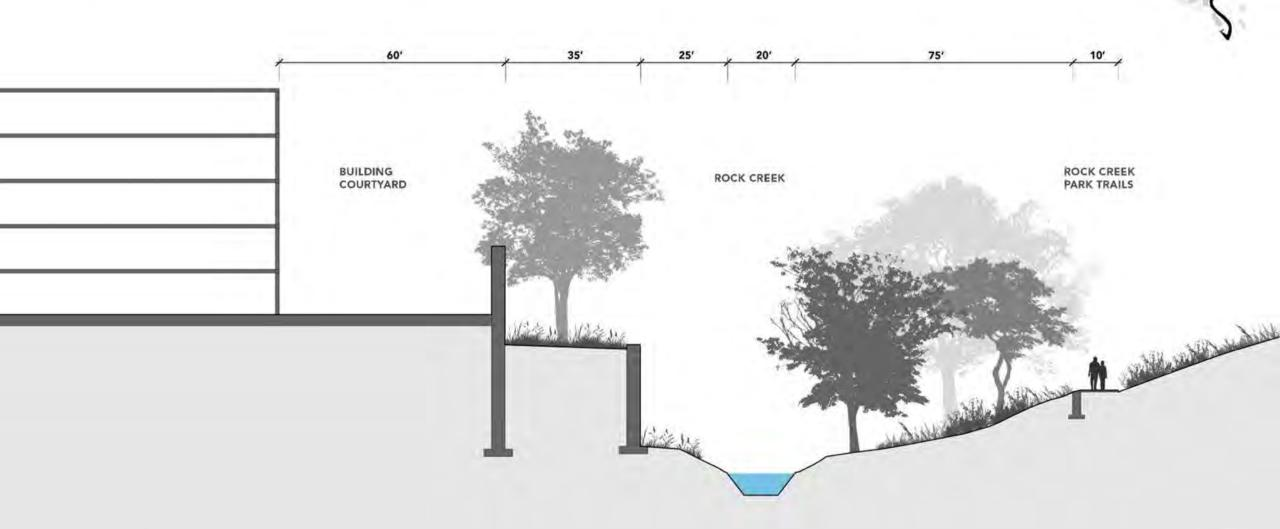






### **ROCK CREEK CONFLUENCE**


**Character Zones** 





#### MILE MARKER '0'







# MILE MARKER '0'

**Character Zones** 

