Buzzard Point Park

Exisiting Planning Studies



Buzzard Point Park Planning and Information Session


The Anacostia Waterfront Initiative Framework Plan

District of Columbia, Office of Planning, November 2003

Completed in Coordination with the Anacostia Waterfront Initiative Partner Agencies

Strategic opportunities for improvements along the Anacostia waterfront include:

- Improve water and air quality, remediate toxins, and enhance habitat to make the watershed safer for restoration of water-dependent activities on the Anacostia River
- Restore natural wetland and floodplain systems, streams, riparian buffers, and wildlife habitat
- Reduce the environmental impact of development
- Establish clear waterfront access
- Establish connections through a citywide network of parks
- Expand range of activities for recreation at the Anacostia river parks
- Highlight history and culture
- Build strong revitalized waterfront neighborhoods
- Create a continuous riverwalk with a variety of moods throughout



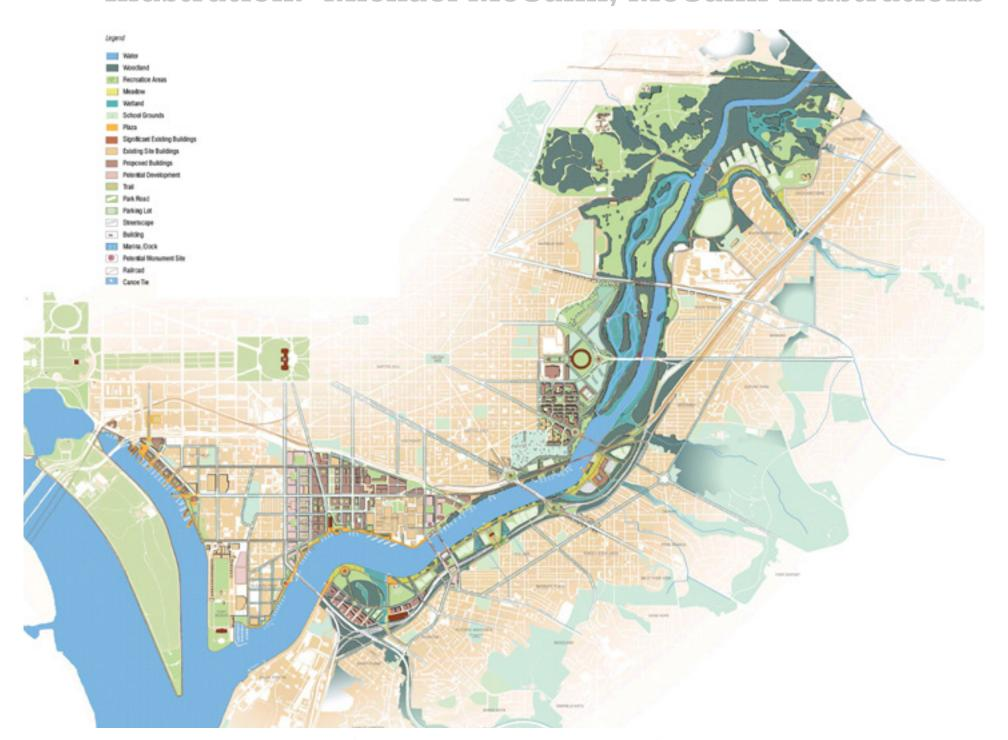


Photo: Wallace Roberts & Todd, LLC

Framework Intent

Photo: District Office of Planning

Buzzard Point Park

Existing Planning Studies



Buzzard Point Urban Design Framework Summary

Government of the District of Columbia, Revised July 22, 2014

In association with: Office of Planning / Deputy Mayor for Planning and Economic Development / Department of Transportation / Department of general Services / District Department of the Environment

- Explore future redevelopment improvements and amenities
- Establish a mixed-use, highly walkable neighborhood
- Orient to an enhanced waterfront
- Phase new infrastructure for short, medium, and long term
- Improve environmental conditions
- Determine the possible presence of hazardous materials
- Enhance access to major regional connections
- Protect existing public housing
- Create additional residential opportunities




Rendering of Buzzard Point Redevelopment Rendering: District Office of Planning



Image: District Office of Planning



Rendering of Future Public Space on Half Street Rendering: Capitol Riverfront BID




Rendering of Night Views from the Stadium Rendering: District Office of Planning

Framework Intent

Buzzard Point Park

Existing Planning Studies

Southwest Neighborhood Plan



Government of the District of Columbia, June 2, 2015

Muriel Bowser, Mayor / DC Office of Planning / Council Approved R21-0128

- Vision and goals are to create a model community, a modernist gem, a green oasis, an arts & cultural destination, a thriving town center, optimized district parcels, and form vibrant connections.
- Create a thriving, active environment that preserves and enhances the southwest neighborhood's culture and character.



Rendering of Future Public Space Rendering: Capitol Riverfront BID



Illustrative depiction of Southwest Neighborhoo
Photo: District Office of Plannin



Rendering of implementation of design principles
Photo: Wallace Roberts & Todd, LLC

Aerial of Southern D.C. Districts

Framework Intent