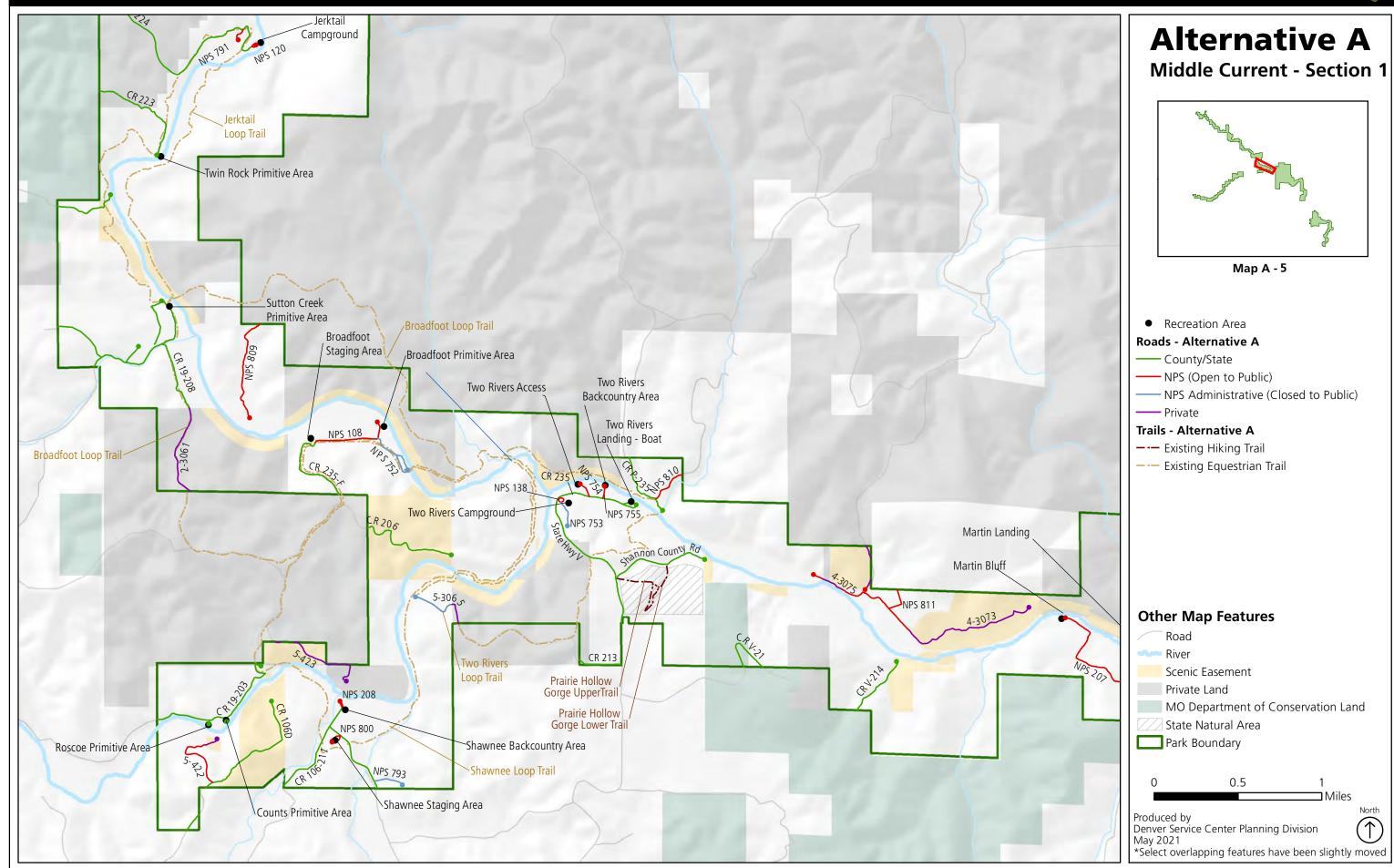


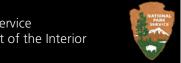
Twin Rock Primitive Area

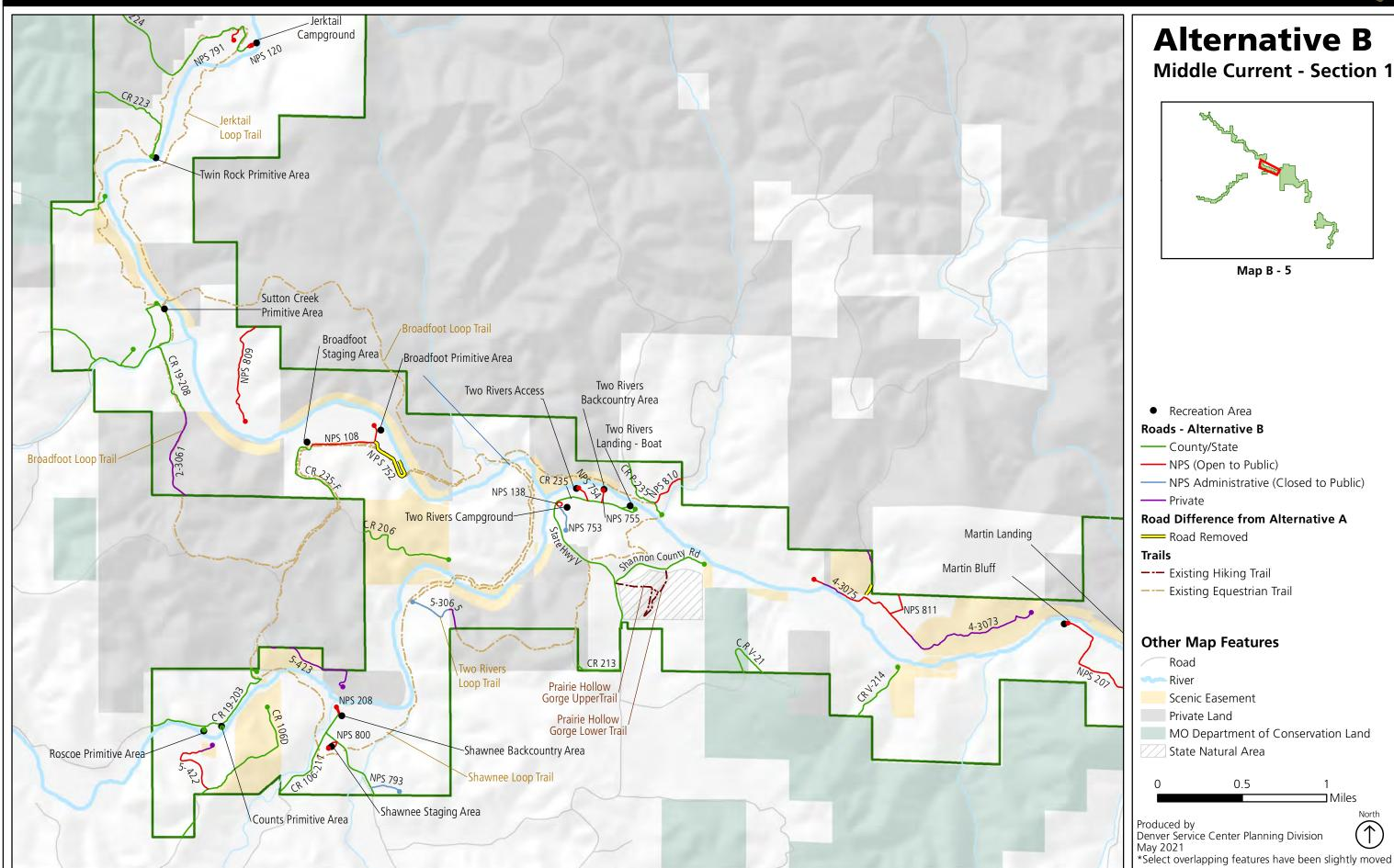
☐ Miles

Produced by Denver Service Center Planning Division May 2021

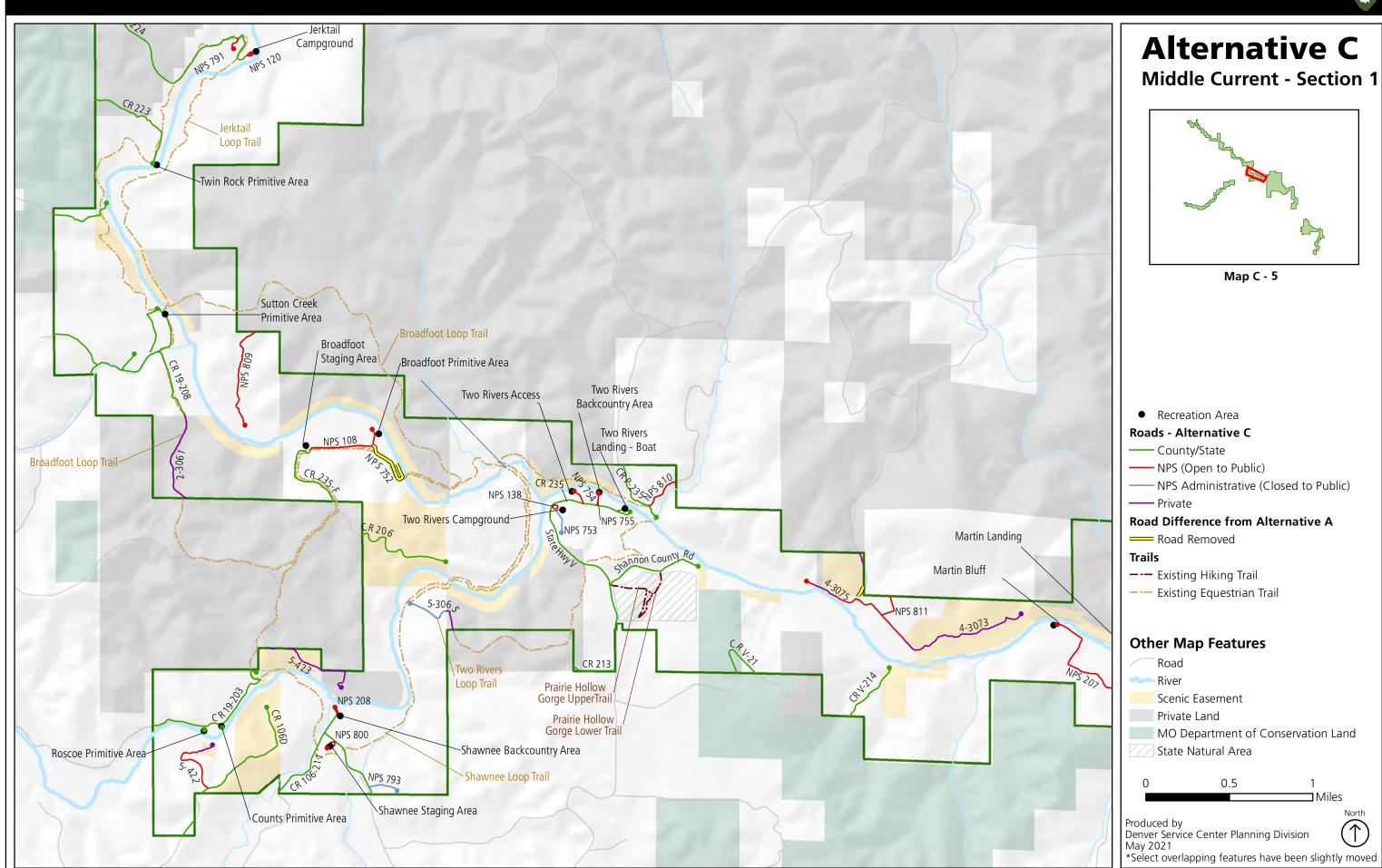




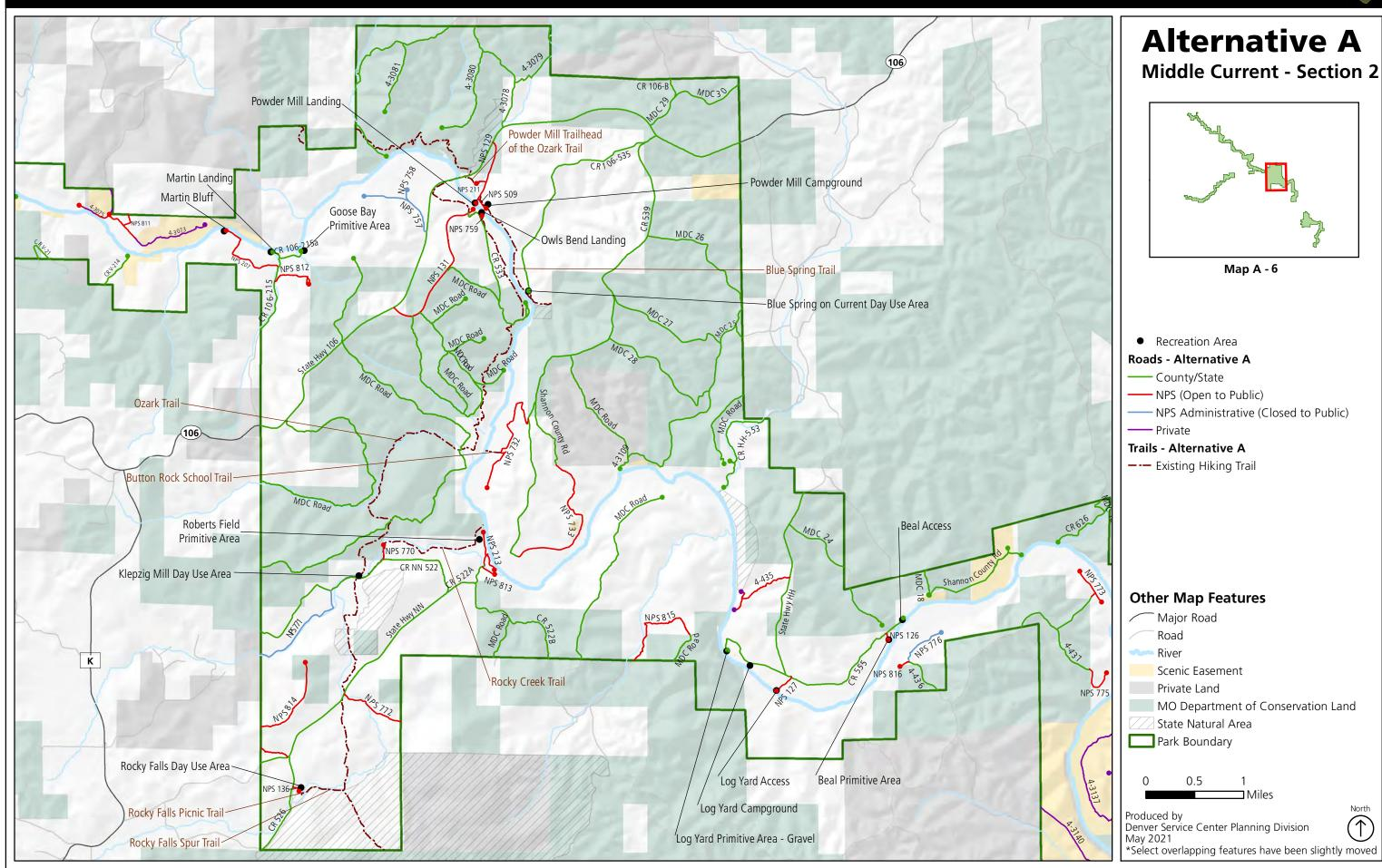


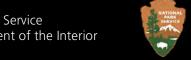


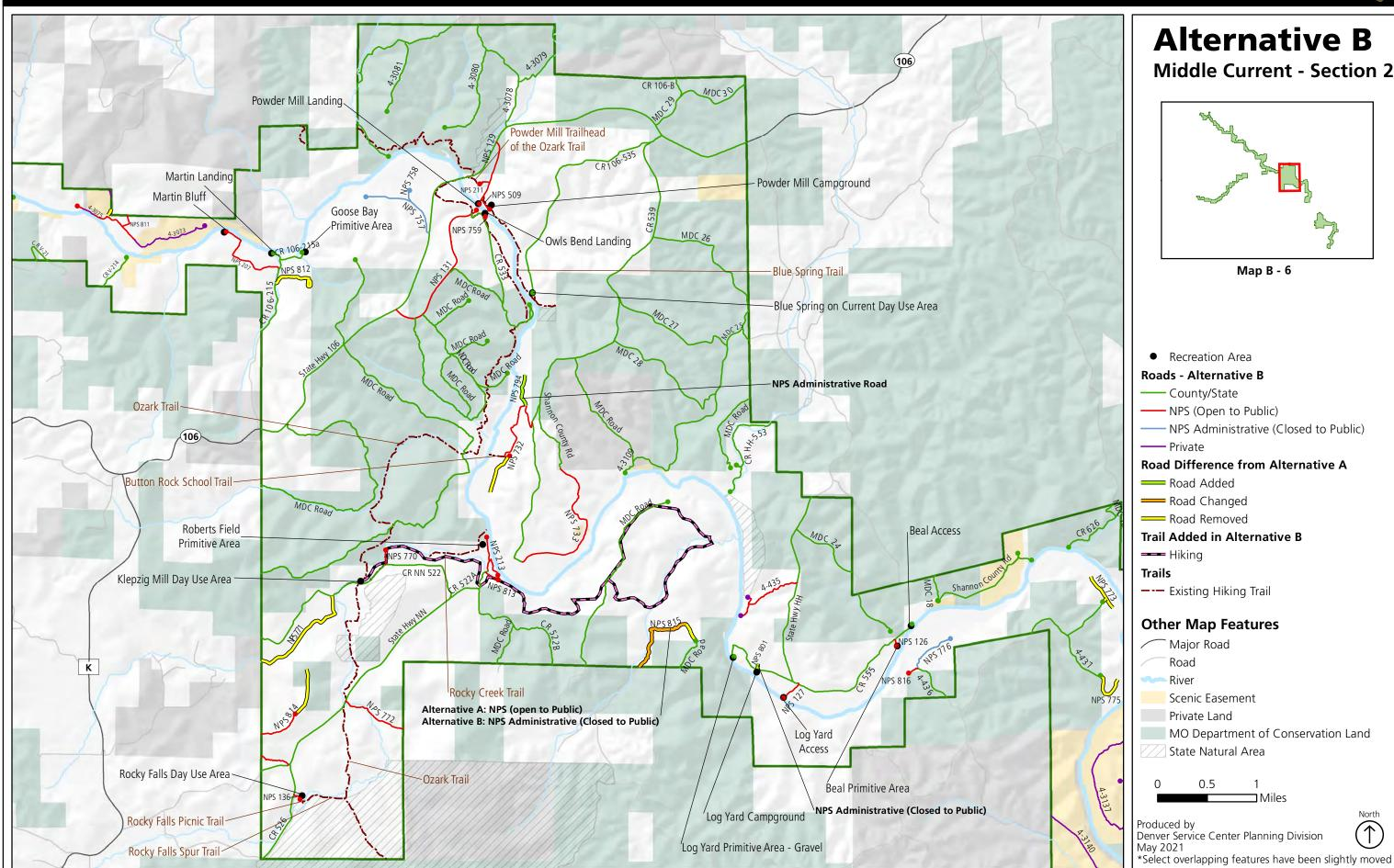




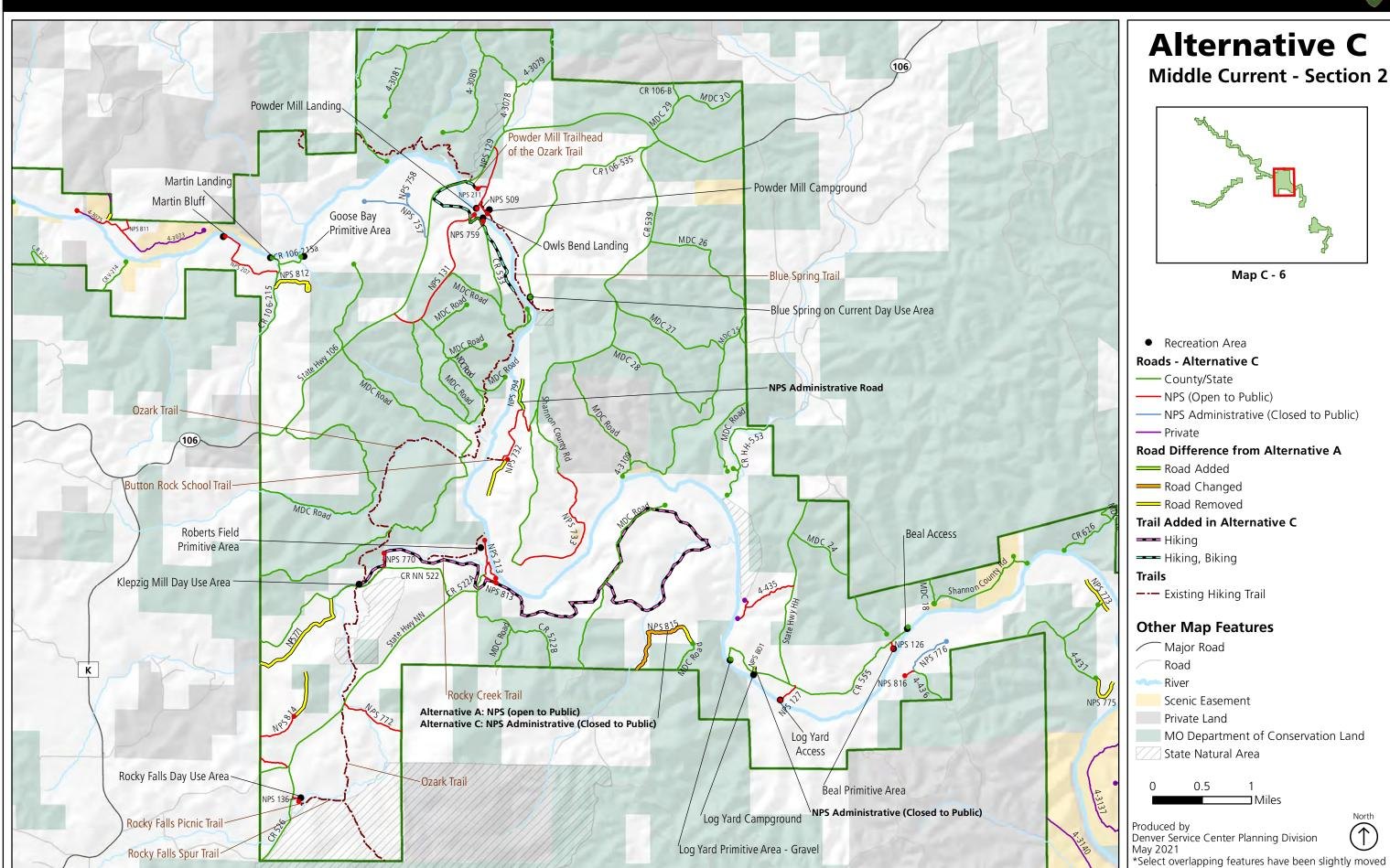




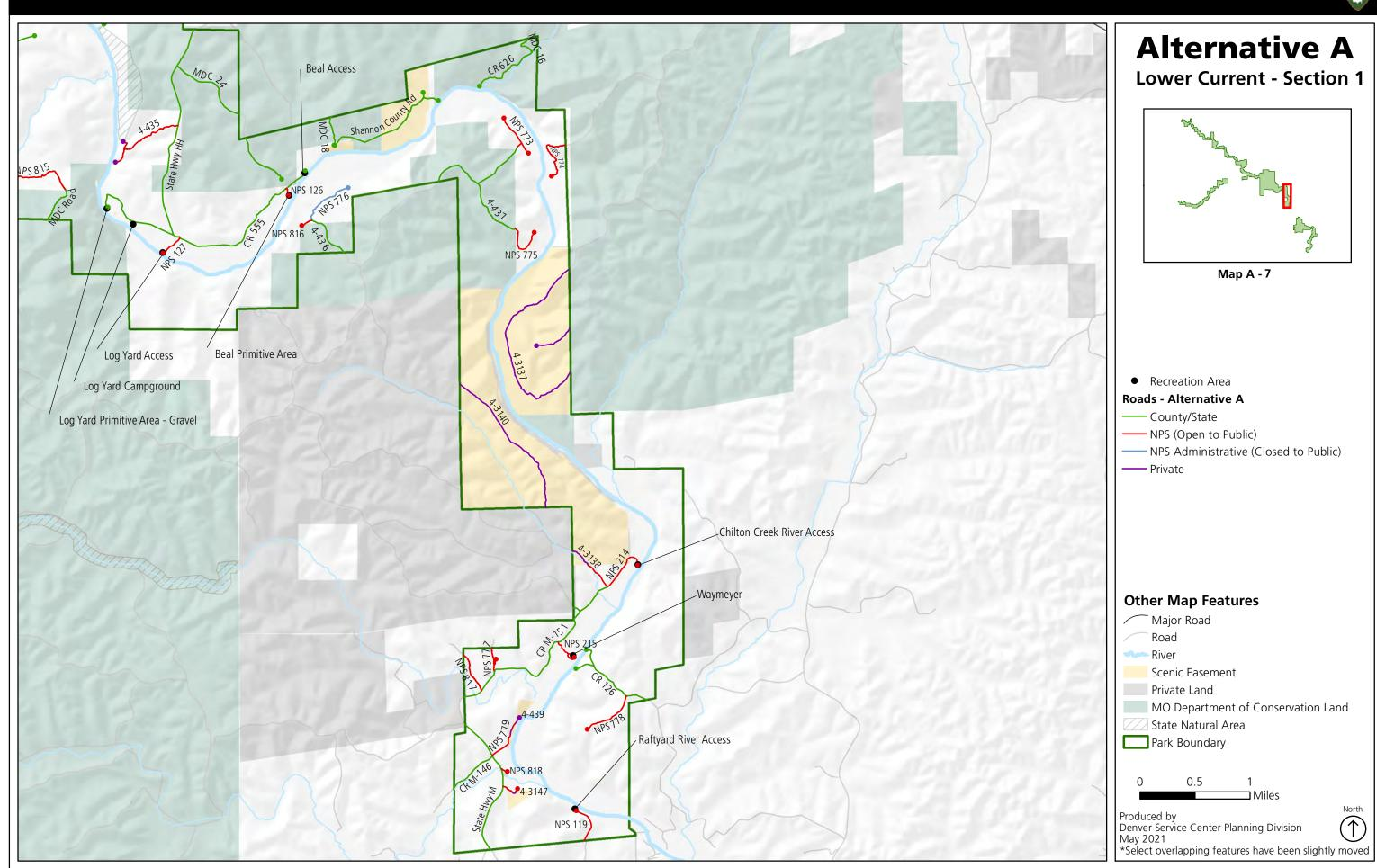




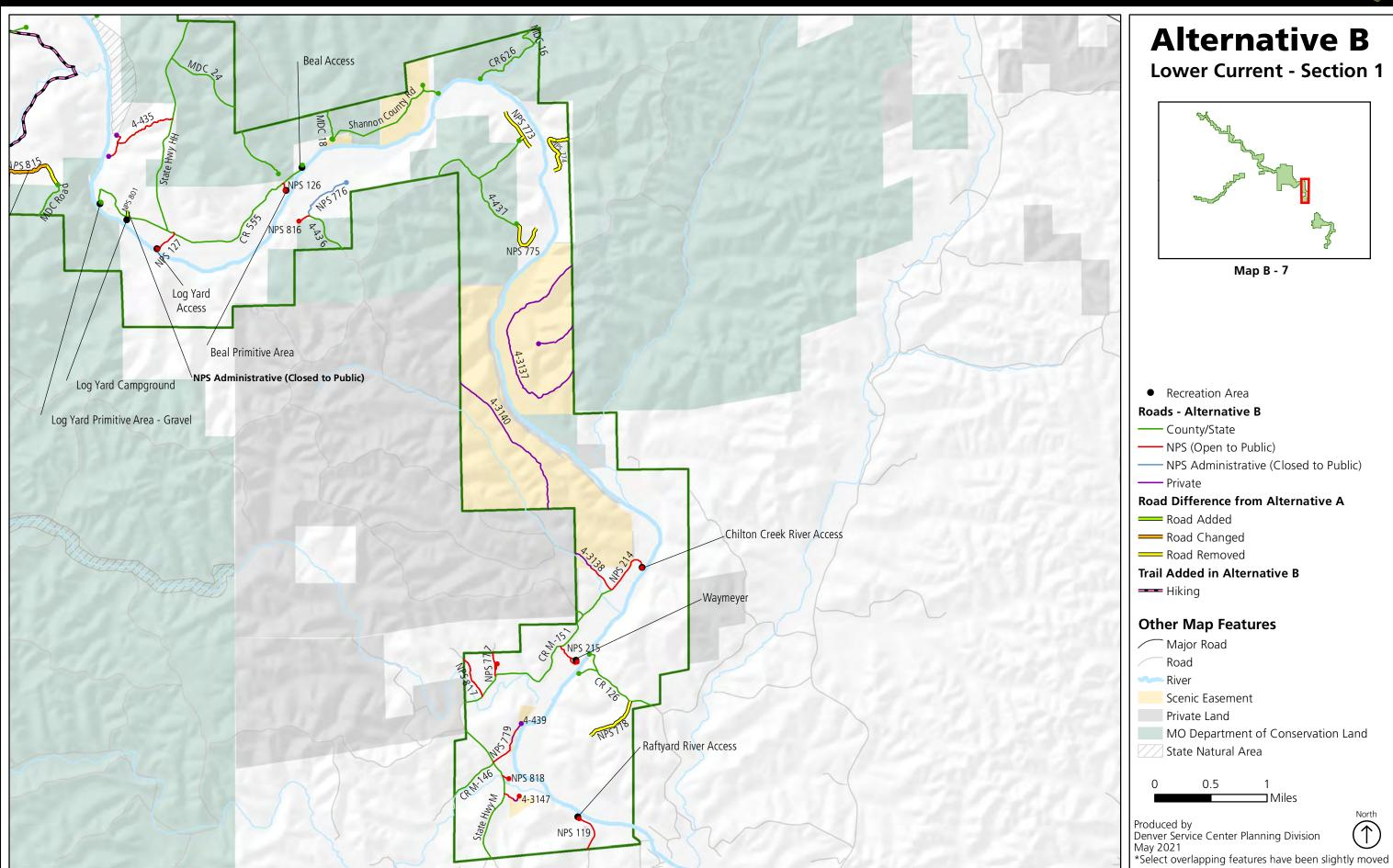




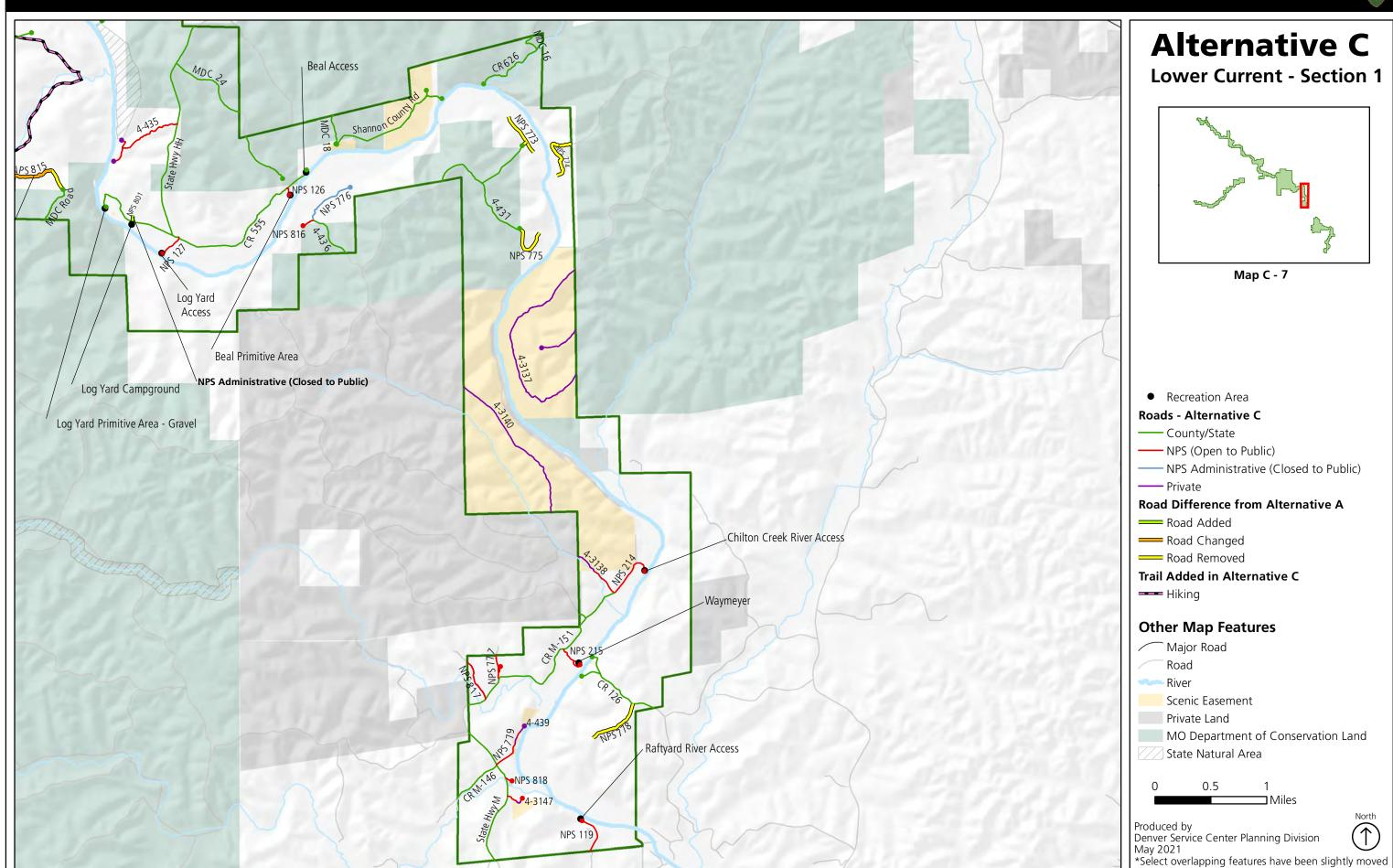












Partney River Trail

-Chilton Creek Loop Trail

Big Tree Backcountry Area


Club House Primitive Area

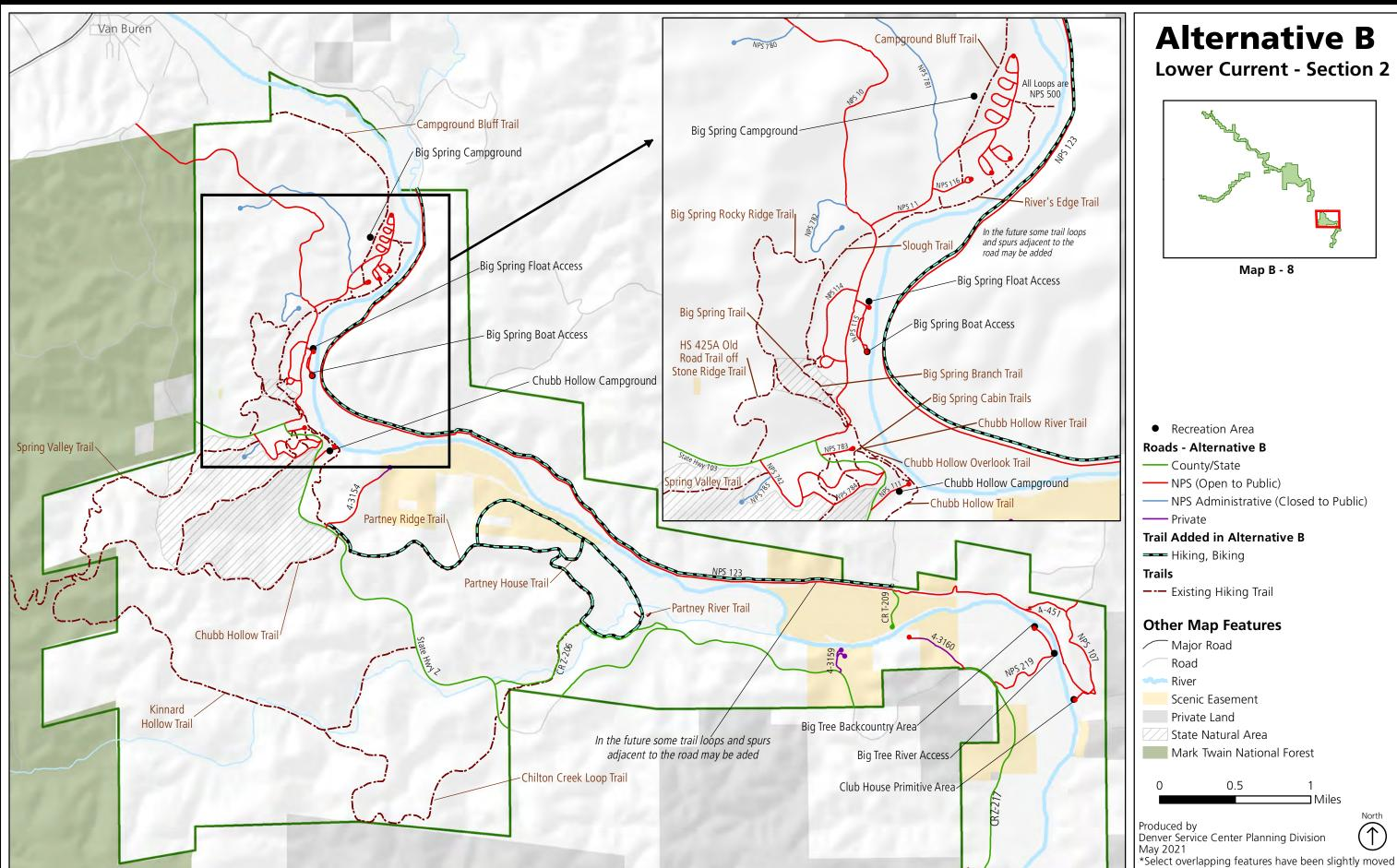
Chubb Hollow Trail

Kinnard

Hollow Trail

Other Map Features Major Road Road River Scenic Easement Private Land State Natural Area Mark Twain National Forest Park Boundary 0.5 Produced by Denver Service Center Planning Division May 2021 *Select overlapping features have been slightly moved

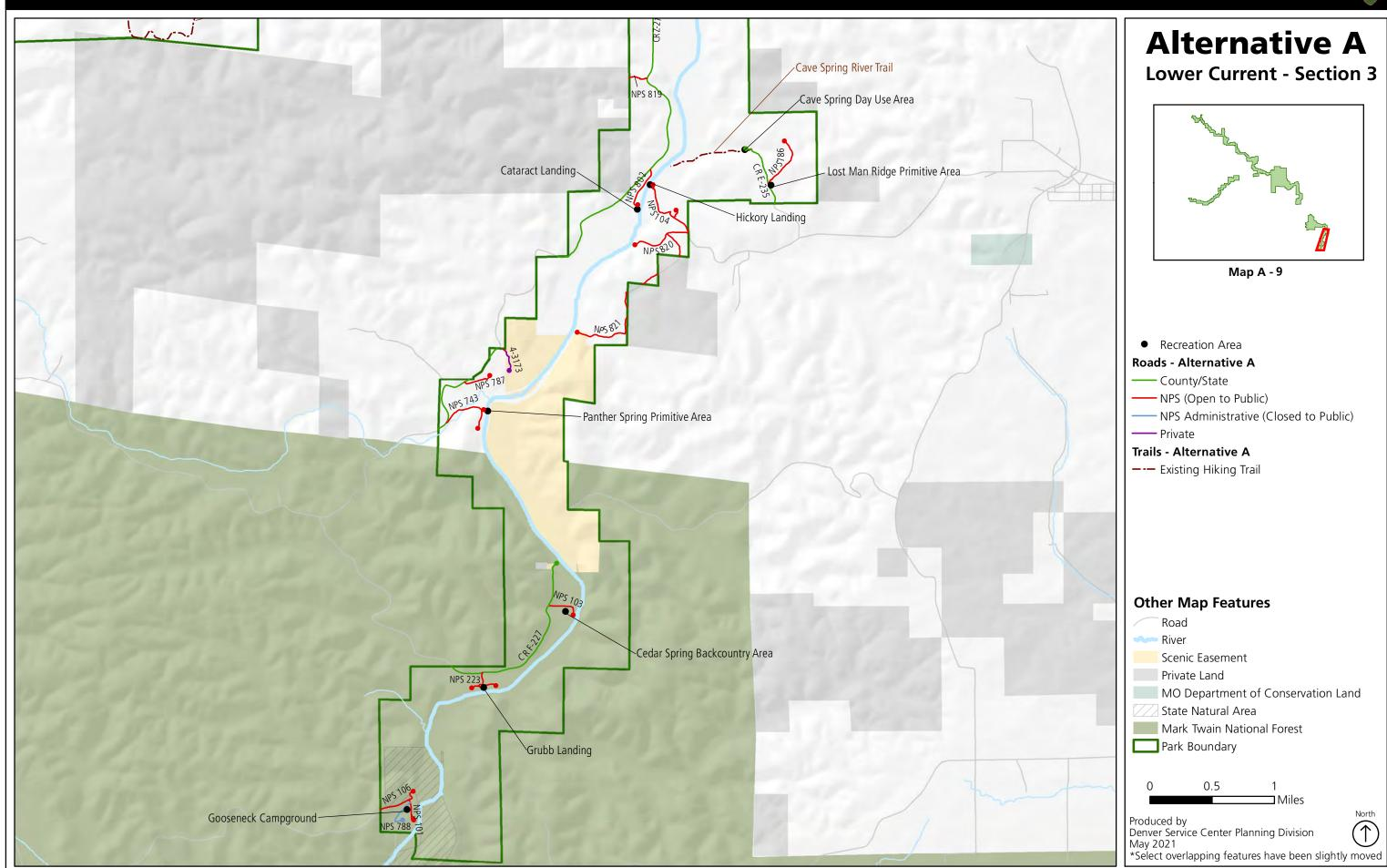




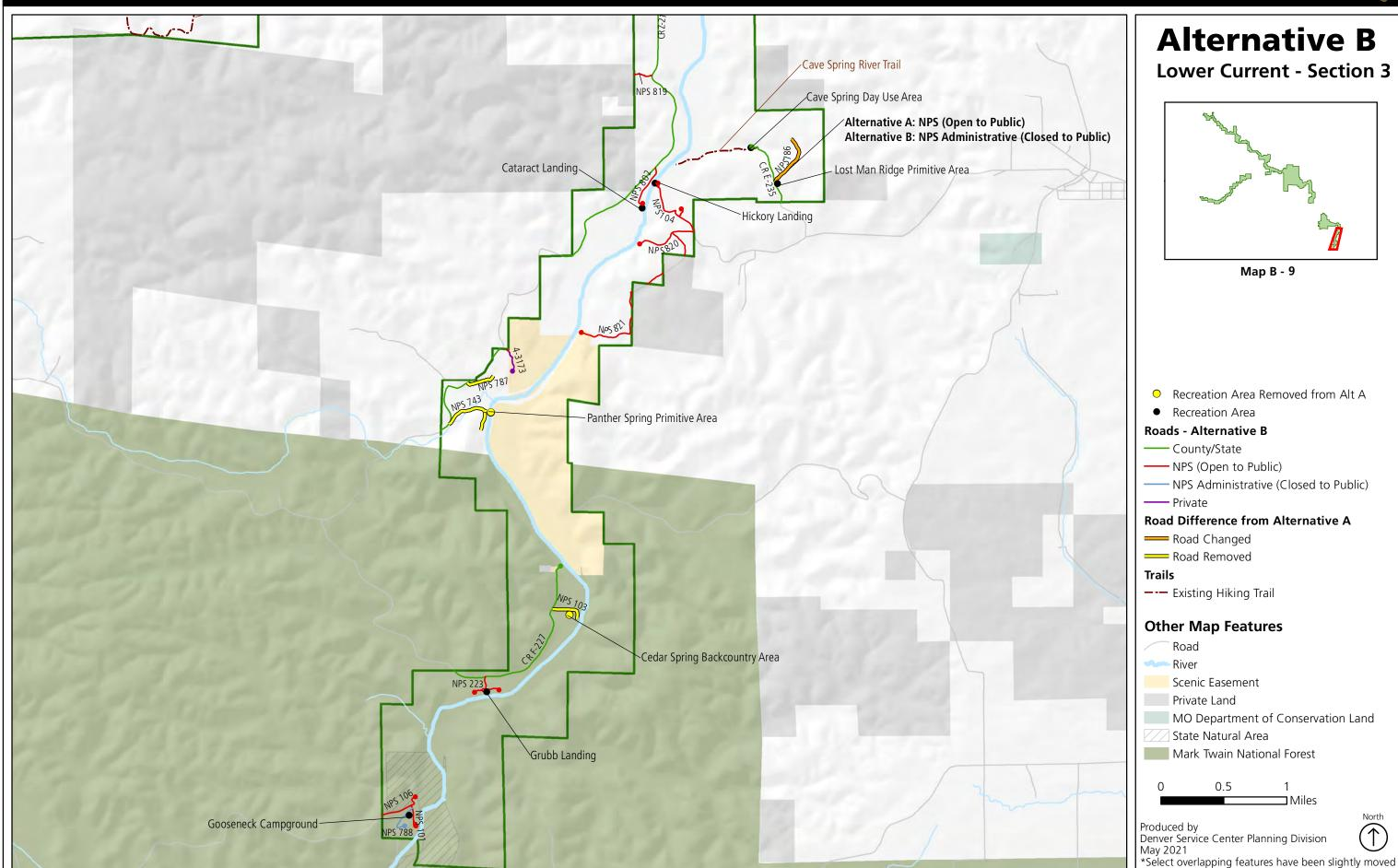
Produced by

Denver Service Center Planning Division May 2021

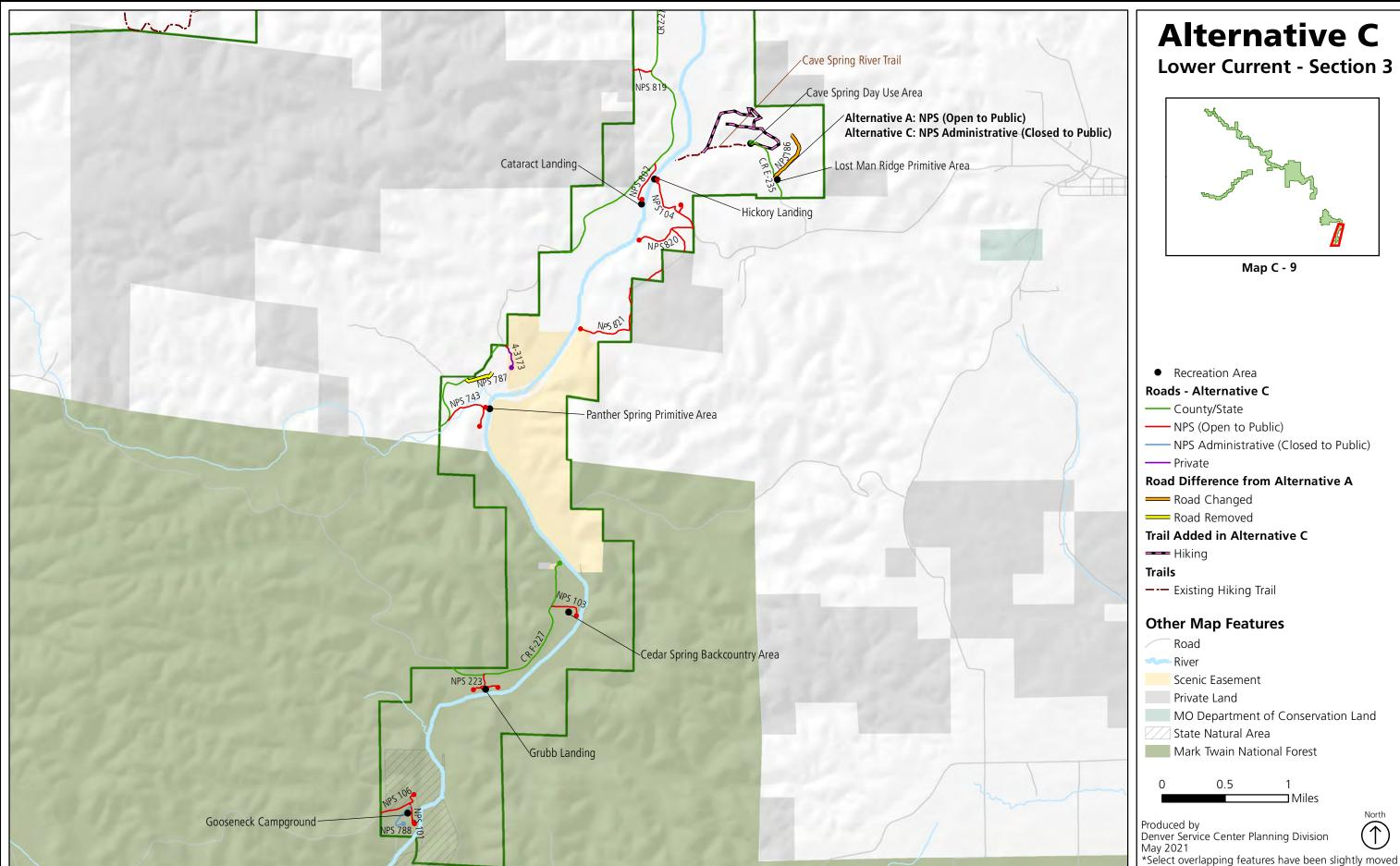












Road Bluff View Primitive Area River Blue Spring on Jacks Fork Campground Scenic Easement Private Land MO Department of Conservation Land Jacks Fork Natural Area Trail State Natural Area Park Boundary North Produced by Denver Service Center Planning Division May 2021 *Select overlapping features have been slightly moved



