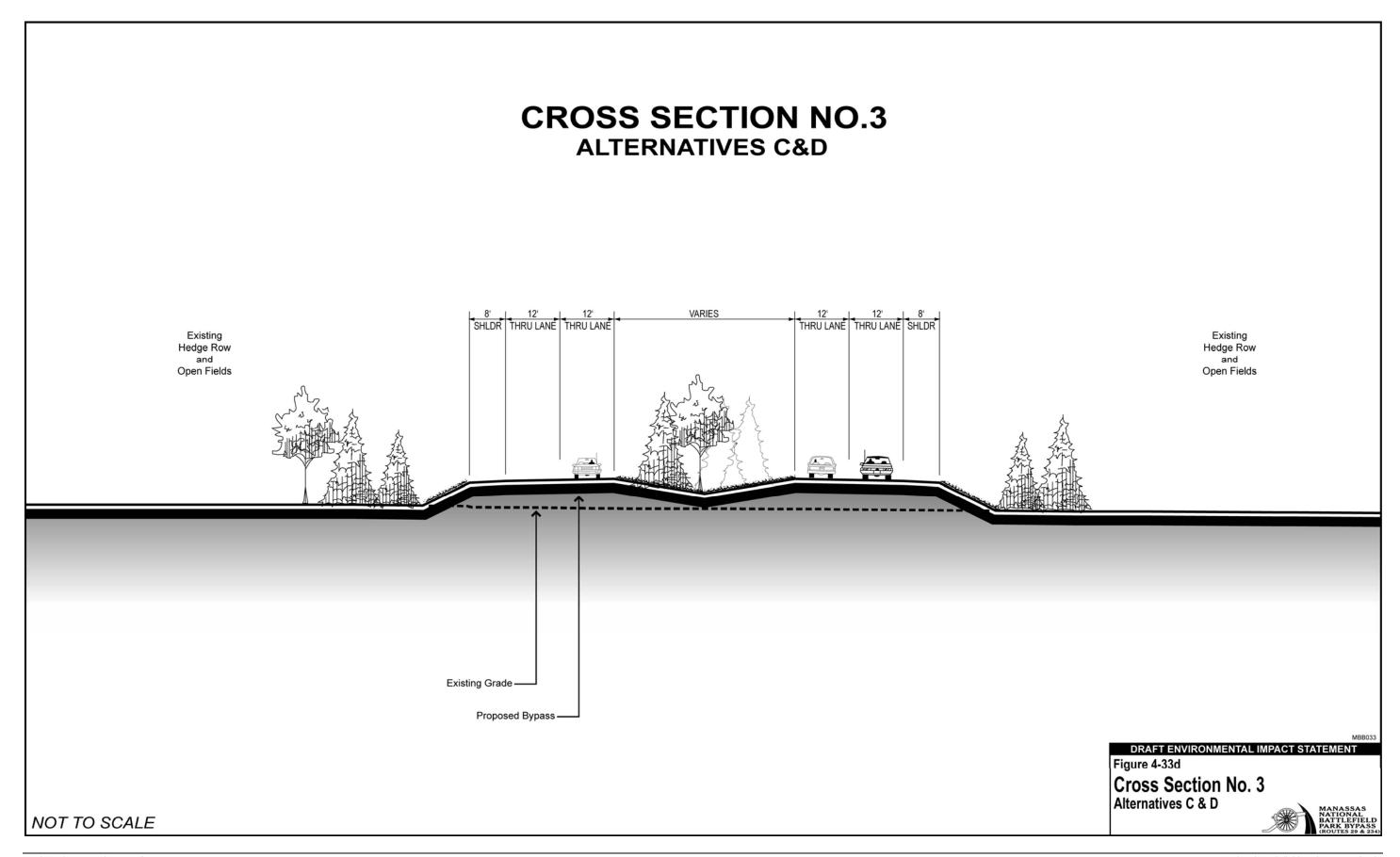
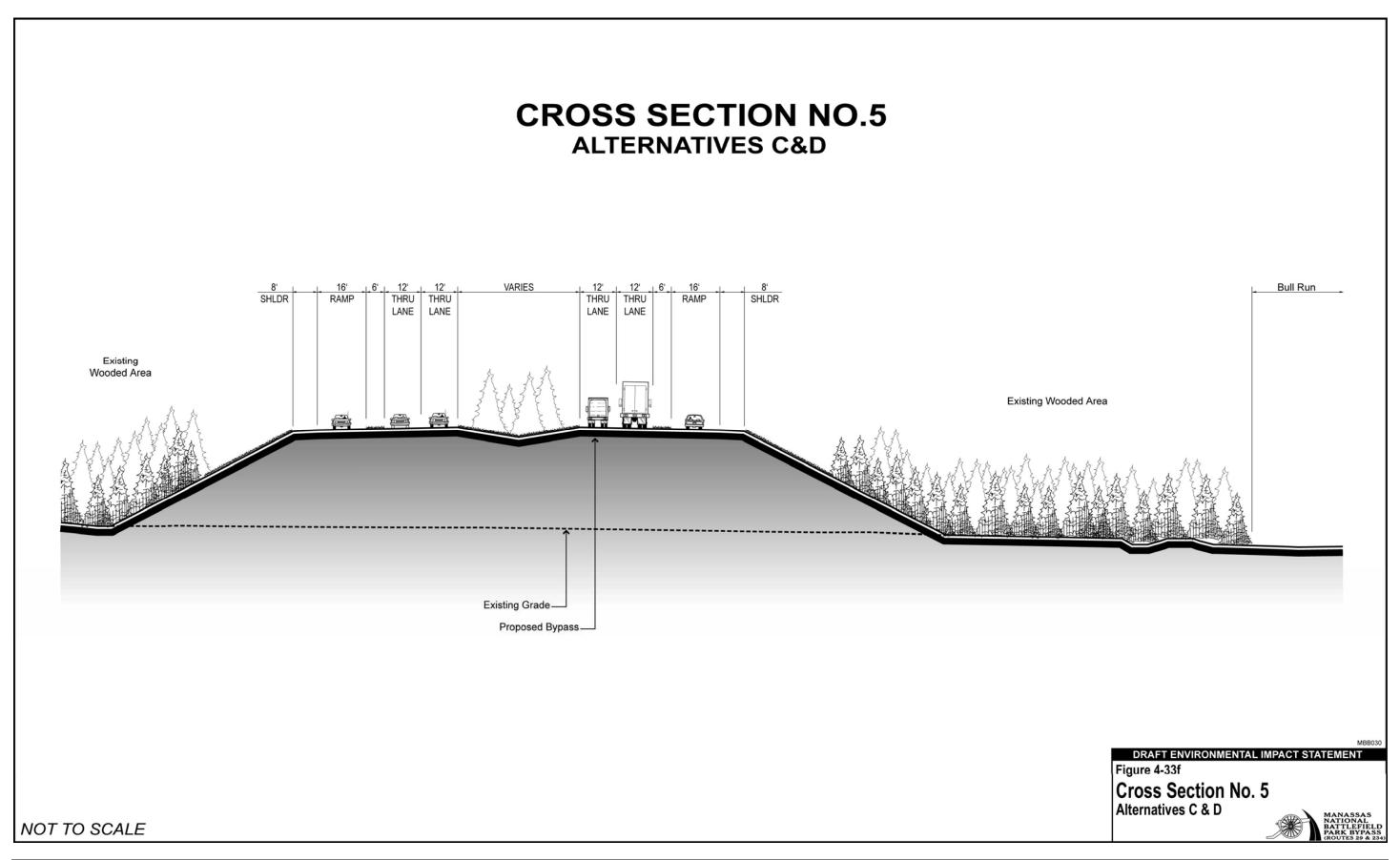


CROSS SECTION NO.2 ALTERNATIVES A&B SHLDR BULL RUN SHLDR 8' 12' 12' 12' SHLDR THRU LANE 12' 12' 8' THRU LANE THRU LANE SHLDR **VARIES VARIES** POST OFFICE Proposed Fields of Dreams Site (Athletic Fields) Existing ROAD Hedge Row Open Fields Existing Grade -Proposed Bypass -DRAFT ENVIRONMENTAL IMPACT STATEMENT Figure 4-33c Cross Section No. 2 Alternatives A & B NOT TO SCALE



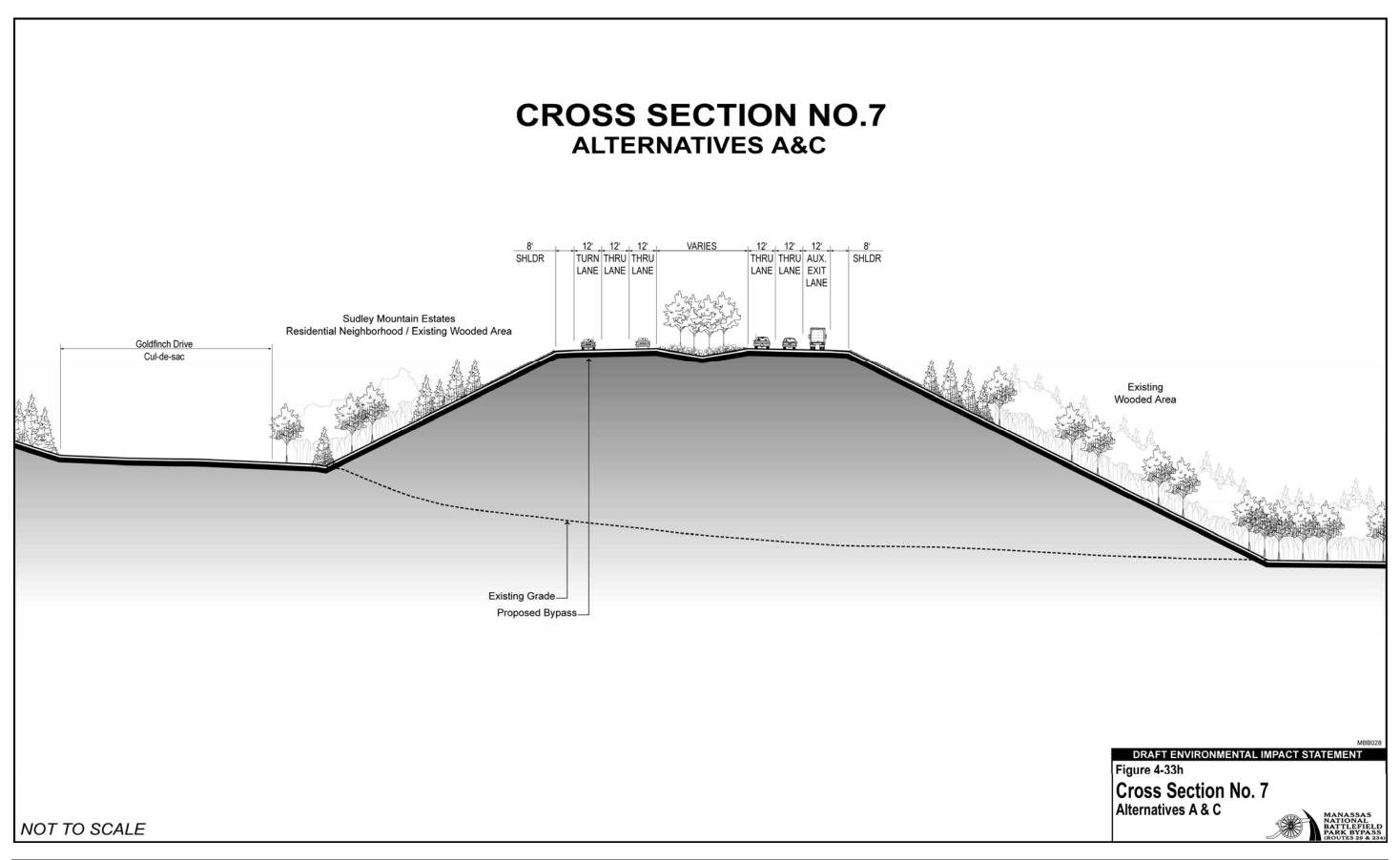
CROSS SECTION NO.4 ALTERNATIVES C&D 12' THRU LANE 12' THRU LANE Sun Rise Hill Farm THRU Residential Neighborhood / Existing Wooded Area Fairfax County Park Authority LANE LANE Fairfax County Park Authority Land Land / Existing Bull Run Existing Wooded Area Wooded Area SHLDR SHLDR Existing Grade Proposed Bypass DRAFT ENVIRONMENTAL IMPACT STATEMENT Figure 4-33e Cross Section No. 4 Alternatives C & D NOT TO SCALE

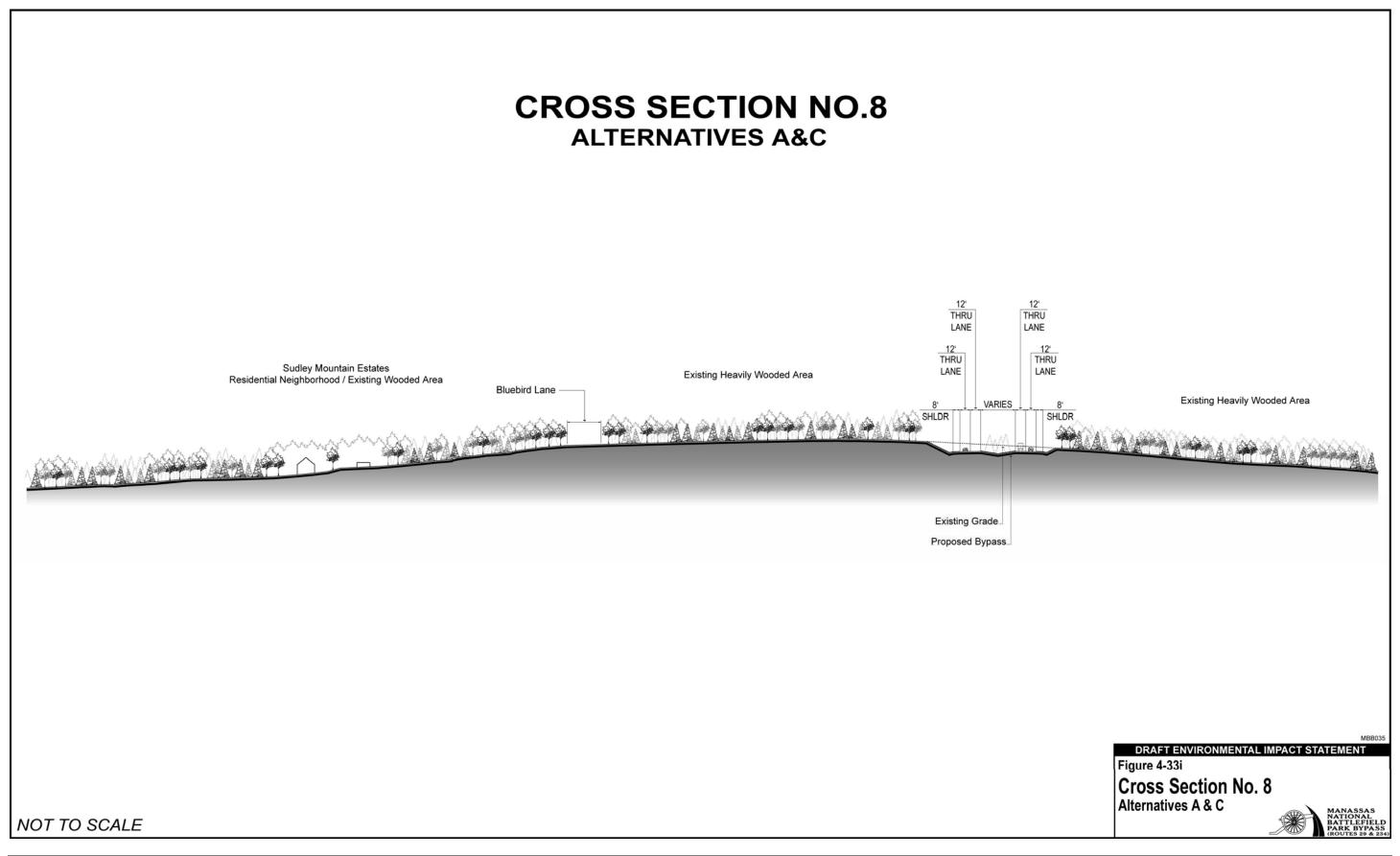
Draft Environmental Impact Statement January 2005

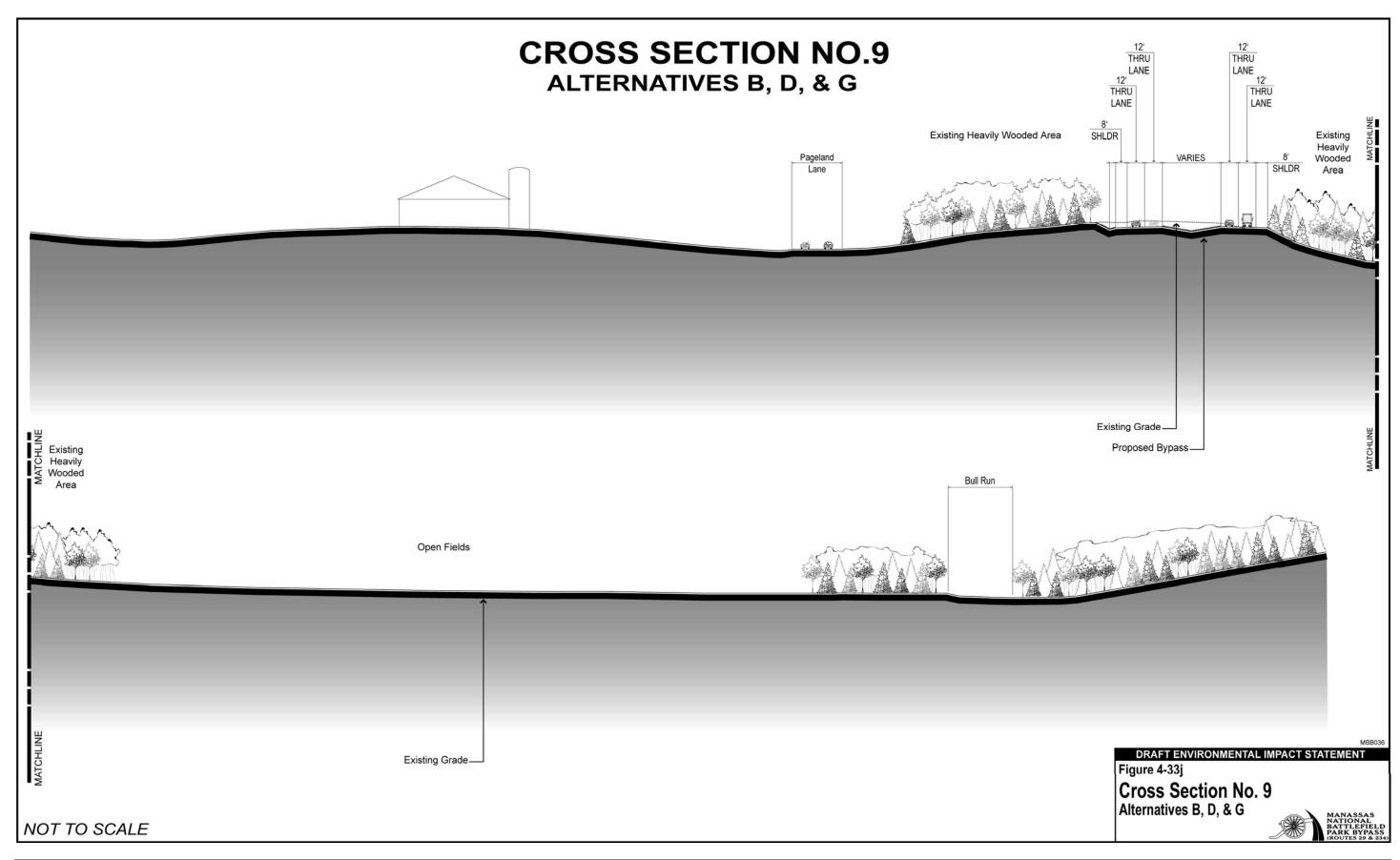


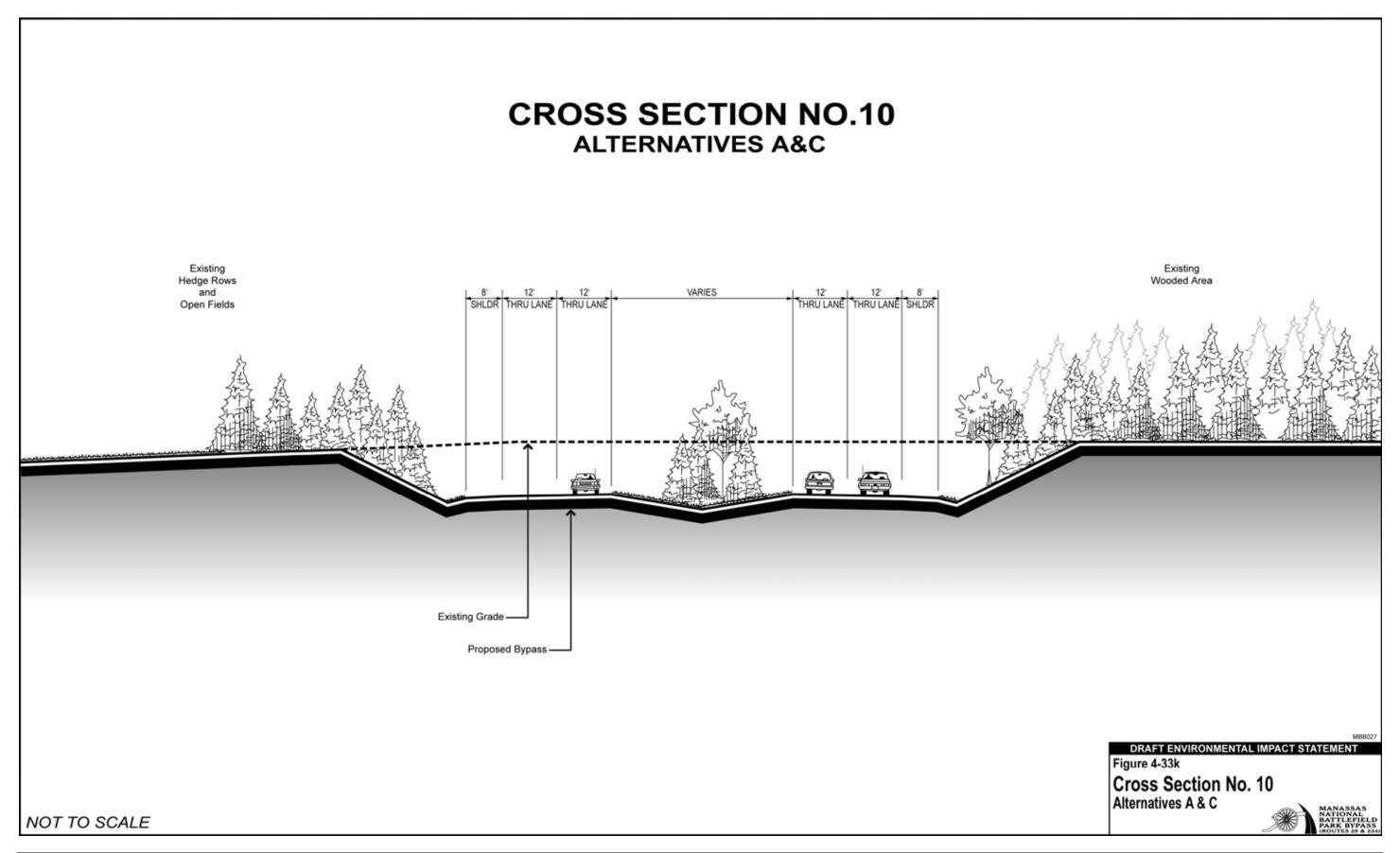
CROSS SECTION NO.6 ALTERNATIVES A&B THRU THRU AUX. 12' 12' 12' **VARIES** Relocated Bull Run Overlook 8' SHLDR AUX. THRU THRU LANE LANE LANE Bull Run SHLDR Residential Neighborhood / Existing Wooded Area Bull Run Overlook LANE LANE LANE Overlook Ct. Residential Neighborhood / Existing Wooded Area Existing Grade— Proposed Bypass DRAFT ENVIRONMENTAL IMPACT STATEMENT Figure 4-33g Cross Section No. 6 Alternatives A & B NOT TO SCALE

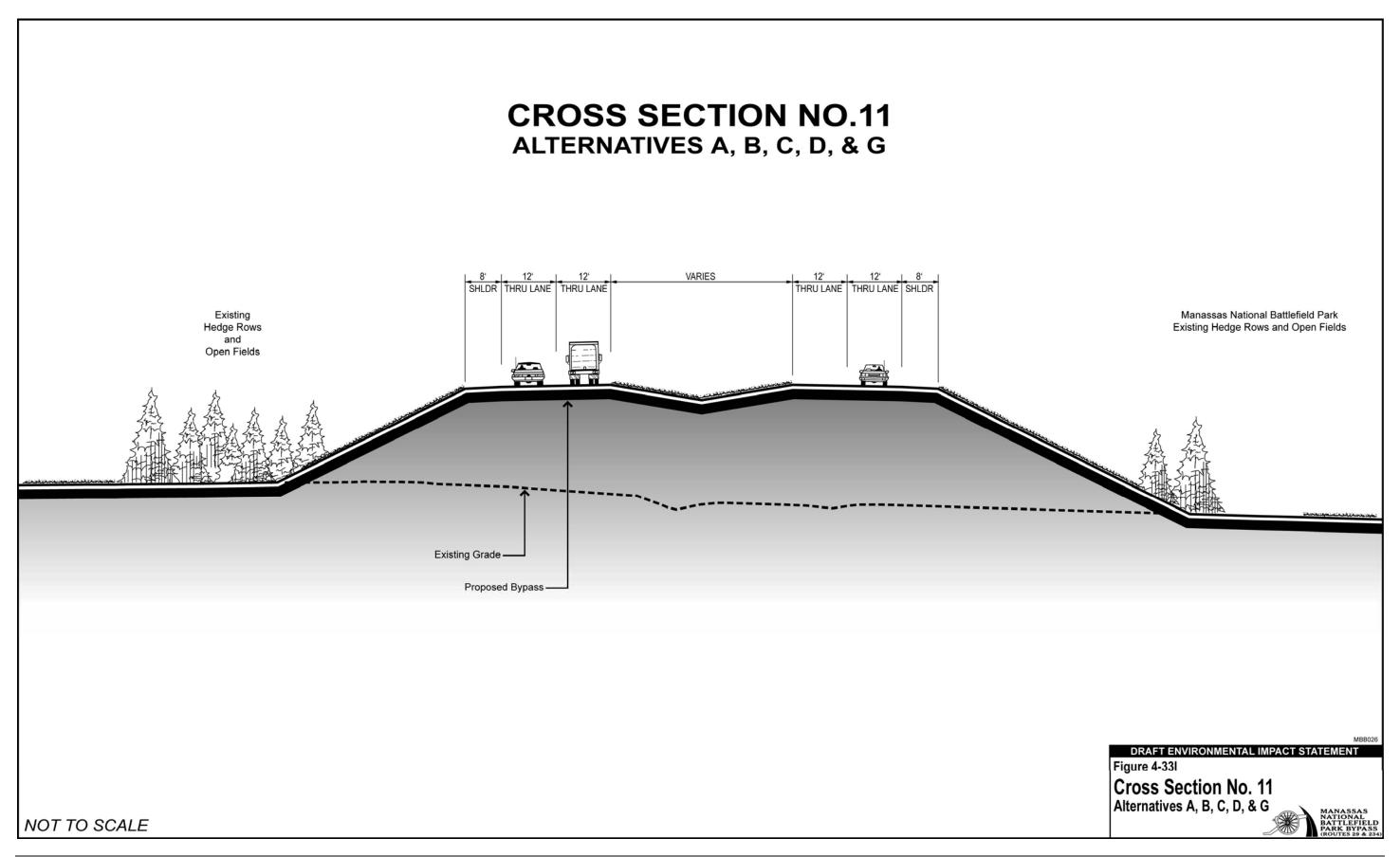
Draft Environmental Impact Statement January 2005











CROSS SECTION NO.12 ALTERNATIVE G 8' 12' 12' 8' SHLDR THRU LANE SHLDR 8' 12' 12' 8' SHLDR THRU LANE SHLDR INTERSTATE (I-66) VARIES Manassas National Battlefield Park Existing Hedge Rows and Open Fields Existing Grade -Proposed Bypass -DRAFT ENVIRONMENTAL IMPACT STATEMENT Figure 4-33m **Cross Section No. 12** Alternative G NOT TO SCALE