



Rim of the Valley Corridor Special Resource Study Final Summary

February 2016

Dear Friends,

The National Park Service (NPS) is pleased to announce the completion of the Rim of the Valley Corridor Special Resource Study. The Secretary of the Interior transmitted the final study to Congress on February 16, 2016. This document summarizes the final study which includes the selected alternative recommended to Congress by the Secretary of the Interior and supported by the National Park Service determinations about the eligibility of the study area as an addition to Santa Monica Mountains National Recreation Area (SMMNRA).

Selected Alternative

The alternative recommended to Congress is a combination of alternatives C and D, a hybrid alternative that was selected based on public and stakeholder input and professional judgment of the NPS. The selected alternative is the National Park Service Director's most effective and efficient alternative for the long-term protection and public enjoyment of nationally significant resources in the Rim of the Valley Corridor.

The selected alternative includes a 170,000-acre boundary adjustment to SMMNRA. The proposed boundary addition would provide recreational opportunities to a broad range of urban communities. Within the expanded area are: habitat types that contribute to the high biodiversity of the Santa Monica Mountains; functioning wildlife corridors; highly scenic landscapes; historic and archeological sites; geologic and paleontological resources; thousands of acres of open space and recreation areas; and miles of trails, all of which provide exceptional public enjoyment opportunities. In areas beyond the proposed boundary addition, SMMNRA would use existing authorities to partner and provide technical assistance to land managers and private landowners to maintain and enhance habitat connections to the Los Padres and Angeles national forests and to assist local communities in planning for recreational opportunities.

Implementation of the selected alternative would require congressional legislation. In the absence of such legislation, the study remains a recommendation.

Thank you for your involvement in the Rim of the Valley Corridor Special Resource Study.



Above: Coastal sage scrub vegetation. Photo: NPS. Cover photo: Oat Mountain area in the Santa Susana Mountains. Photo: Steve Matsuda.

Introduction and Overview

The Consolidated Natural Resources Act of 2008 (P.L. 110-229, May 2008) directed the NPS to evaluate: (1) the suitability and feasibility of designating all or a portion of the area known as the Rim of the Valley Corridor as a unit of Santa Monica Mountains National Recreation Area (SMMNRA); and (2) the methods and means for the protection and interpretation of this corridor by the National Park Service, other federal, state, or local government entities or private or non-governmental organizations. The Rim of the Valley Corridor is described in legislation as the area generally including the mountains encircling the San Fernando, La Crescenta, Santa Clarita, Simi, and Conejo Valleys in southern California.

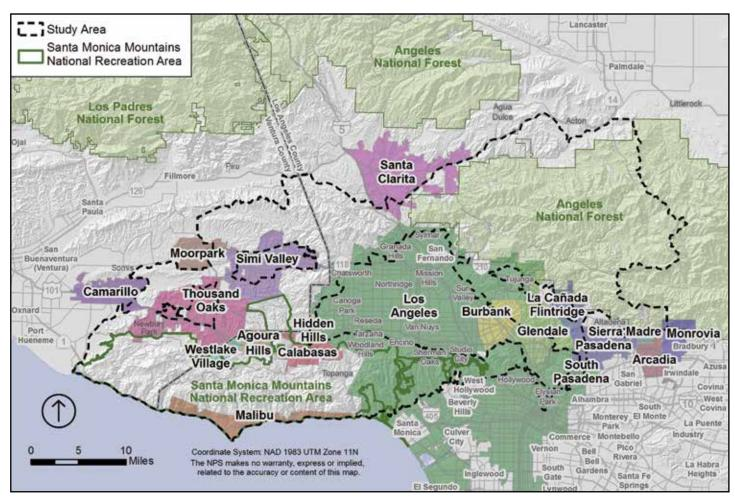
The study was prepared following the process established by the National Park System New Area Studies Act (P.L. 105-391, 16 U.S.C. Sec.1a-5). This law requires that special resource (new area) studies be prepared in compliance with the National Environmental Policy Act (NEPA) of 1969 (42 U.S.C. § 4321-4347). The determination of whether any part of the study area qualifies as an addition or boundary adjustment to an existing unit of the national park system is based on criteria for boundary adjustments as described in NPS *Management Policies* 2006 (Section 3.5).

The study legislation also requires the Secretary of the Interior to document the process used to develop the Santa Monica Mountains National Recreation Area Fire Management Plan and all activity conducted pursuant to the plan designed to protect lives and property from wildfire. This documentation can be found in the draft study report's Appendix G: Process Used to Develop the 2005 Santa Monica Mountains National Recreation Area Fire Management Plan and Environmental Impact Statement.

This document summarizes the determination of the National Park Service (NPS) that resources evaluated through this study meet the criteria for a proposed boundary adjustment to the SMMNRA; the selection of the most effective and efficient alternative; and the determination that there are no associated significant impacts on the human environment.

Study Area

The study area covers approximately 650,000 acres in the southern California region. It includes SMMNRA (approximately 153,000 acres) and approximately 180,000 acres of lands managed by the U.S. Forest Service (the Angeles



Rim of the Valley Corridor Special Resource Study Area



SMMNRA and the Rim of the Valley Corridor include a diverse range of significant natural and cultural resources. Top row: Rare Dudleya sp., coastal sage scrub, oak woodland, grassland (Photos: NPS). Middle row: California newt, Eupachydiscus sp. fossil, Burro Flats Painted Cave, Well No.4 Pico Canyon (Photos: NPS; Pico Canyon photo: Herald-Examiner Collection/Los Angeles Public Library). Bottom row: Gamble House stained glass, Santa Susana Field Laboratory rocket test stand, Jet Propulsion Laboratory (JPL) Space Flight Operations Center, Paramount Ranch filming (Photos: NPS; JPL photo: NASA).

Study Findings

The study included two analyses, one that focused on potential adjustment of the existing boundary of Santa Monica Mountains National Recreation Area (SMMNRA); and a second that focused on the potential creation of a new unit of the national park system.

BOUNDARY ADJUSTMENT EVALUATION FINDINGS

The study finds that the addition of lands in the study area to SMMNRA would enhance protection of significant resources and expand opportunities for public enjoyment related to the purpose of SMMNRA. Areas found eligible for addition to SMMNRA include: habitat types that contribute to the high biodiversity of the Santa Monica Mountains; functioning wildlife corridors; highly scenic landscapes; and archeological sites. Eligible areas also include geologic and paleontological resources, thousands of acres of open space and recreation areas, miles of trails, hundreds of sites of historical value, and national historic trails, all of which provide exceptional public enjoyment opportunities. Expanding SMMNRA to the east into the City of Los Angeles would provide new opportunities for the NPS to connect with communities in some of the most ethnically diverse and densely populated areas in the United States.

Maintaining SMMNRA's habitat value and high biodiversity depends in part on functional habitat connectivity and protection of its broader ecosystem. A boundary adjustment to include the Rim of the Valley Corridor areas would provide the widest range of tools to maintain habitat connectivity and protect significant resources. The boundary adjustment would include the authority to inventory, monitor, and study resources, and to provide additional protection through targeted land acquisition.

An adjustment to the boundary of SMMNRA is feasible using the collaborative partnership-based management model exemplified by existing SMMNRA management, which respects the complex mix of existing land use, ownership, and regulatory authorities within its boundary. Most feasibility factors (land use, access and public enjoyment potential, boundary size and configuration, public interest and support, social and economic impacts, and costs) could be met.

NEW NATIONAL PARK UNIT CRITERIA ANALYSIS FINDINGS

The creation of a new national park unit is less feasible when compared to the resource management and operational efficiencies afforded by adding areas to SMMNRA. Many of the significant resources within the study area augment the national significance of SMMNRA and provide the habitat connectivity essential for long-term preservation of the significant resources within the Santa Monica Mountains, thus warranting physical connection to SMMNRA and/or a seamless, collaborative management approach.

National Forest and the recently established San Gabriel Mountains National Monument). Similar to SMMNRA, numerous agencies and conservation organizations manage lands within the study area. Portions of at least 27 communities are located in the study area, with approximately 5.1 million people living in the study area, and another 13 million living in surrounding communities within the greater Los Angeles metropolitan area. Land use is diverse and includes large natural areas, parks and recreation areas, suburban communities, farms and ranches, highly urbanized areas, freeways, and an array of public infrastructure. The vast majority of land, over 80%, is primarily undeveloped or vacant.

Study Process and Public Involvement

The study team conducted extensive public outreach throughout the study process and throughout the region. Four newsletters were published at various stages of the study process and distributed to the study mail and email lists. All information sent by mail and email has been available on the study website, www.nps.gov/pwro/rimofthevalley.

The NPS initiated this special resource study in summer 2010 with a newsletter describing the study process and opportunities for the public to participate. Seven public meetings were held during September and October 2010. Over 2,000 comments were accepted, and the study team published the results of the scoping process in a second newsletter. Numerous meetings with agencies, elected officials, and organizations were held during this period and into 2011.

Throughout 2011 through 2012, the team worked with local recreation and land conservation agencies and resource experts to analyze the significance of the study area resources and develop preliminary alternative management concepts. In the fall of 2012, the study team presented draft alternative management concepts for public review in a newsletter distributed to over 3,000 individuals and organizations. The study team held seven public meetings at locations throughout the study area, as well as numerous meetings with local, state and federal government agencies, organizations, communities, and congressional offices. The team received and analyzed approximately 5,200 comments.

After a period of public comment review, alternative revisions, and environmental analysis, the study team released the *Rim* of the Valley Corridor Draft Special Resource Study and Environmental Assessment (draft study report and EA) for review and comment in April 2015. Approximately three hundred participants, including elected officials and stakeholders, participated in six public meetings (including one virtual meeting via the Internet) and 1,800 comments were submitted online or by mail. On the basis of those comments and professional judgement, the NPS has since made necessary corrections to the draft study and selected an alternative that it believes is the most effective and efficient way to manage the natural, cultural, and recreation resources of the Rim of the Valley Corridor.

Alternatives Analyzed

Four alternatives were analyzed in the draft study report and EA and distributed for public review in April 2015.

- Alternative A: Continuation of Current Management (No Action) served as a baseline for evaluating the action alternatives:
- Alternative B: Cooperative Conservation Partnership
 would foster cooperative planning and funding tools for
 the NPS, partner agencies and landowners in the Rim of
 the Valley Corridor and key habitat linkages to the Los
 Padres and Angeles national forests (no new areas would
 be added to SMMNRA);
- Alternative C: Rim of the Valley Boundary Adjustment, an approximately 173,000-acre addition to SMMNRA that would provide more parks and protect habitat linkages, with an emphasis on creating more recreational opportunities near urban areas; and
- Alternative D: Regional Rim of the Valley Boundary Adjustment and Cooperative Conservation Areas, an approximately 313,000 acre addition to SMMNRA with an emphasis on protecting regional wildlife corridors, would add most areas within Rim of the Valley Corridor (excluding U.S. Forest Service managed areas) to SMMNRA. Cooperative conservation approaches would also be recommended for key habitat linkages between the Rim of the Valley Corridor study area and the Los Padres and Angeles national forests.



The study area generally includes the mountains encircling the San Fernando, La Crescenta, Santa Clarita, Simi, and Conejo Valleys. Photo: NPS.

The Selected Alternative - SMMNRA Boundary Adjustment with Cooperative Conservation Emphasis

OVERVIEW

The National Park Service special resource study process requires that the study identify the alternative or combination of alternatives that in the professional judgment of the NPS Director is most effective and efficient in protecting nationally significant resources and providing for visitor enjoyment. Based on public and stakeholder input and professional judgment, the NPS selected a hybrid alternative that is a combination of alternatives C and D. The National Park Service has determined that the selected alternative is the most effective and efficient alternative.

The actions encompassed in the selected alternative are primarily the same as those identified and analyzed in alternative C (preferred alternative) in the environmental assessment, with the exception of minor modifications made as a result of information and comments derived from public review of the environmental assessment. The total acreage of the selected alternative is approximately 170,000 acres, similar to alternative C (173,000 acres). Relative to alternative C, the selected alternative:

- Adds approximately 52,000 acres of land considered in alternative D, including portions of the Conejo Mountain area, western Santa Monica Mountains, and western Simi Hills that contain important habitat connections to the Santa Monica Mountains.
- Includes the cooperative conservation approach for areas beyond the proposed boundary addition as proposed in alternatives B and D in the draft study report.
- Removes approximately 55,000 acres of land including: built-out, high density residential, commercial, and industrial areas on the periphery of the boundary adjustment; areas with landfills or other solid waste facilities; and areas with high concentrations of oil and gas production in the Santa Susana Mountains. These areas were removed to the degree possible, while retaining key resources and public enjoyment opportunities.
- Within the Los Angeles and Arroyo Seco river corridors, areas included in the revised boundary adjustment are focused on public rights-of-way and adjacent public lands. The historic areas in downtown Los Angeles remain in the boundary adjustment.

The above modifications would not add to environmental impacts analyzed in the environmental assessment. The modifications, which reduce the amount of non-park (urban and developed) land in the boundary adjustment also would protect important habitat connectivity and benefit SMMNRA and the Rim of the Valley Corridor. The following is the full description of the selected alternative.

SELECTED ALTERNATIVE DESCRIPTION (CONCEPT)

The selected alternative includes a boundary adjustment to Santa Monica Mountains National Recreation Area (SMMN-RA) and authority for NPS to provide technical assistance to surrounding local communities, agencies, and private landowners (if requested) to maintain habitat connectivity, protect key resources, and plan for new parks and trails. The boundary adjustment would provide recreational opportunities to a broad range of urban communities, including many that are underrepresented in national parks and underserved by state and local parks.

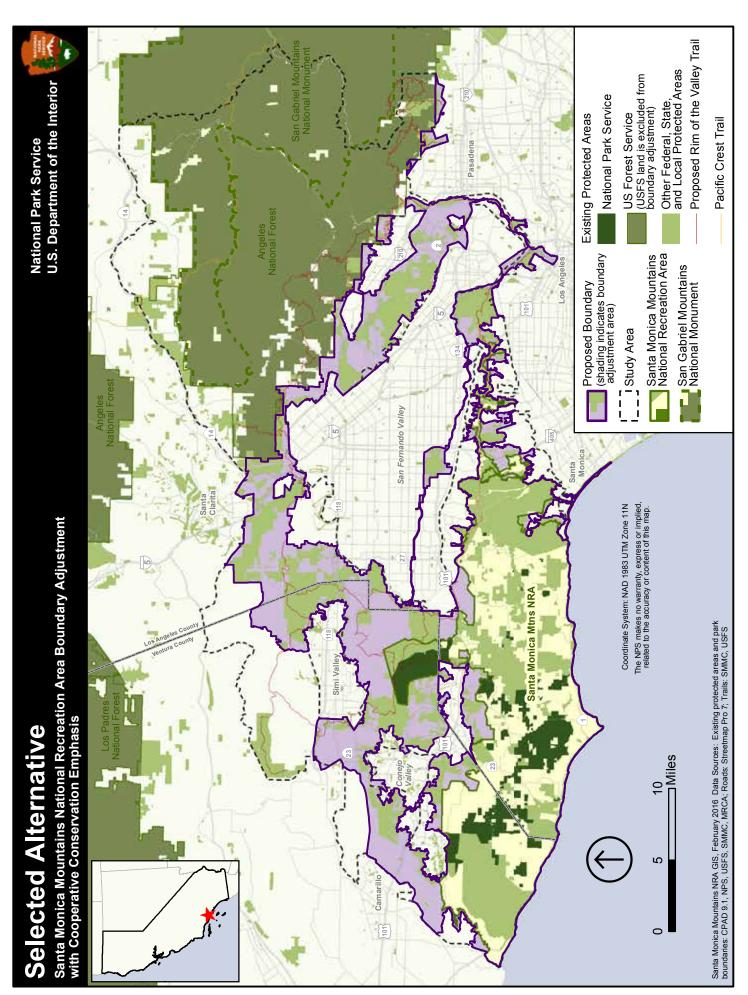
The proposed boundary adjustment would add approximately 170,000 acres to SMMNRA's authorized boundary. In areas beyond the proposed boundary addition, SMMNRA would use existing authorities to partner and provide technical assistance to land managers and private landowners to maintain and enhance habitat connections to the Los Padres and Angeles national forests and to assist local communities in planning for recreational opportunities.

PROPOSED AREA

The proposed boundary adjustment would add portions of the Los Angeles River and Arroyo Seco corridors, the Verdugo Mountains-San Rafael Hills, the San Gabriel Mountains foothills, the Simi Hills, the Santa Susana Mountains, and the Conejo Mountain area to SMMNRA. Existing parks such as Griffith Park, Hansen Dam Recreation Area, Sepulveda Basin (recreation areas and wildlife reserve), Los Encinos State Historic Park, Debs Park, El Pueblo de Los Angeles Historical Monument, and Los Angeles State Historic Park would serve as major portals into the Rim of the Valley Corridor area (see Map: Selected Alternative). The selected alternative includes the areas with the highest concentration of resource values and public enjoyment opportunities in the study area. Areas with landfills or other solid waste facilities and high concentrations of oil wells in the Santa Susana Mountains that were considered as part of a boundary adjustment in the draft study report, are not included in the selected alternative. If at some point in the future, such areas are no longer used for these purposes, they could be considered for inclusion in the national recreation area.

The proposed boundary adjustment would add approximately 170,000 acres to SMMNRA and would require congressional legislation for implementation. Approximately 41.5% of the 170,000-acre addition is currently protected by other land management agencies and organizations for purposes that include conservation, open space, and/or recreation.

Angeles National Forest and San Gabriel Mountains National Monument lands are not included in the boundary adjust-



ment. The National Park Service (NPS) and U.S. Forest Service would continue to explore partnership opportunities using existing authorities.

The NPS recognizes that the proposed boundary adjustment would include hills and mountain systems beyond the Santa Monica Mountains and that Congress may consider revising the name of the broader national recreational area to better reflect the extent of the national park unit if a boundary addition is implemented.

MANAGEMENT APPROACH

Management by existing agencies, local governments, organizations, private landowners, and institutions described under the no action alternative would continue under the selected alternative. Agencies and local governments would maintain existing authorities and land management responsibilities. However, the NPS would become another partner in the management of an additional 170,000 acres within the study area. Cooperative conservation approaches would continue to be a component of the management approach for the proposed addition to SMMNRA.

NPS Roles

Through legislation, Congress could authorize the NPS to manage the new additions as part of SMMNRA and explore partnerships with existing land management agencies, private landowners, and organizations. The NPS could then expend funds on resource protection, visitor services, land acquisition, and the planning and development of visitor facilities such as trails, waysides, etc. within the expanded NPS boundary. NPS land acquisition would be targeted, with an emphasis on protecting significant resources, maintaining and enhancing habitat connectivity, and providing recreational opportunities. The NPS would only consider purchase of land from willing sellers.

The NPS would also expand its capacity to provide technical assistance to agencies and organizations in the Rim of the Valley Corridor area with the intent of increasing outreach efforts to surrounding local communities. Beyond SMMNRA, NPS technical assistance could be provided for: natural resource protection and restoration, including protection of regional wildlife corridors and adjacent tributaries; trail and park planning; and to bring agencies, organizations, and landowners together to achieve common goals.

Other Federal, State and Local Land Management Agencies and Organizations

The NPS would work with local, state, and federal agencies to administer a cooperative land protection program and management framework. New planning efforts would explore opportunities for agencies to collaborate and set shared goals for resource protection, connecting parklands and trails, restoration objectives, and providing coordinated interpretive and educational opportunities that highlight nationally significant resources in newly added areas. The NPS would expand the cooperative management agreement with California State


Parks, the Santa Monica Mountains Conservancy, and Mountains Recreation and Conservation Authority to provide coordinated management in the boundary addition. Through cooperative management agreements, the NPS, U.S. Forest Service, U.S. Fish and Wildlife Service, and Bureau of Land Management could explore new opportunities to leverage resources for protecting habitat linkages and providing visitor services.

Local Land Use and Regulatory Authorities

Lands included in the proposed boundary addition would continue to be managed through a variety of public and private mechanisms by private landowners, federal, state and local agencies, universities, and organizations. In SMMNRA where the NPS has proprietary jurisdiction, lands not owned by NPS are typically regulated by local and state agencies or other federal authorities. In proprietary jurisdiction parks, the state government has not ceded the state's jurisdiction over the park area to the NPS. However, under the National Park Service Organic Act 1916, which established the National Park Service, the Secretary of the Interior has broad authority to establish regulations for certain activities, regardless of federal land ownership, within authorized national park unit boundaries. These regulations are found in Title 36 Code of Federal Regulations (CFR) Chapter 1.

Lands within the proposed boundary addition, unless purchased by or donated to the NPS, would generally be subject to existing general plans and local zoning, as well as state and local laws and policies. In some cases, where activities must cross federally-owned lands such as for access roads, NPS regulations may apply. The NPS is authorized to provide comments on proposed projects within SMMNRA and the broader Santa Monica Mountains Zone (SMMZ). SMMNRA's 1978 authorizing legislation established the SMMZ which includes watersheds and canyon slopes associated with, but not formally included in SMMNRA, as well as the easternmost portion of the Santa Monica Mountains encompassing Griffith Park. Local and state agencies are responsible for land use regulations within this zone, but the NPS retains, by law, reviewing authority on projects involving federal funds, permits, or licenses that may affect the national recreation area. This authority was provided by Congress when the national recreation area was established to reduce downstream impacts on national recreation area resources when possible.

NPS regulations that could pertain to activities on lands considered for addition to SMMNRA include regulation of mineral extraction and the exercise of nonfederal oil and gas rights per 36 CFR Chapter 1, Parts 9A and 9B. These regulations respect existing rights and are not intended to result in the taking of a property interest, but rather to impose reasonable regulations on activities which involve and affect federally-owned lands. Valid existing mineral rights would be retained. The regulations are designed to insure that activities undertaken pursuant to these rights are conducted in a manner consistent with the purposes for which the national park system and each unit thereof were created. Solid waste disposal sites, if located



Beyond SMMNRA's boundary, NPS technical assistance could be provided for natural resource protection and restoration, for trail and park planning, and to bring agencies, organizations, and landowners together to achieve common goals. Photo: NPS.

within the boundary, would be regulated under 36 CFR Chapter 1, Part 6. These regulations prohibit the operation of any solid waste disposal site, except as specifically provided for, and govern the continued use of any existing solid waste disposal site within the boundary of any unit of the national park system.

Most areas with these types of existing land uses (mineral extraction, the exercise of nonfederal oil and gas rights, and solid waste disposal) have been excluded from the proposed boundary adjustment. A limited number of areas with those types of land uses that are located within the proposed boundary adjustment remain within it because of their importance for resource values and habitat connectivity. The extent to which such regulations would affect these land uses would be dependent on what is specified in the legislation authorizing the boundary expansion, and the nature of the activities. Access to valid existing rights to minerals would not be affected by inclusion in the boundary. Mining operations in expanded park areas are also subject to state and local laws, ordinances, and rules. The NPS would continue its longstanding practice of working with all other permitting entities to reduce duplication and maximize efficiencies.

Legislation would be required to expand the SMMNRA boundary. It should be noted that through any resulting legislation, Congress has the final authority to make determinations about uses and regulations within a specific park unit, regardless of what is proposed in this study. For example, some national recreation areas are open to mineral leasing if specified resource protection and administrative objectives can be met.

Privately Owned Lands

Administratively, SMMNRA is a cooperative effort that joins federal, state, local park agencies with non-profit organizations and private landowners to protect resources and provide public enjoyment opportunities. While NPS shares responsibility for management of the national recreation area, it currently has direct responsibility for 15% of the land (23,500 acres). Approximately half of the lands within the national recreation area remain privately owned. In these areas local ordinances determine allowable uses on private lands. The ordinances provide a framework of policies and development standards that protects park resources and encourages compatible development.

The proposed boundary adjustment would not affect private property or other valid existing rights, such as mineral rights. Within the SMMNRA boundary, the NPS only has authority to directly regulate lands under NPS ownership (with the exception of certain regulations as described above). Neither inclusion in the national recreation area, nor consideration of cooperative conservation approaches would impact local land use authority over lands not owned by the NPS.

NPS policy is to acquire lands and interests in lands only from willing sellers, with condemnation as a means of last resort. In some cases Congress has expressly limited NPS land acquisition authorities. Any legislation, if crafted by Congress for the boundary addition, could expressly limit NPS land acquisition to lands for which there are willing sellers.

Fire Protection

Fire protection would remain the responsibility of existing federal, state, and local agencies (Los Angeles and Ventura

counties, U.S. Forest Service, NPS, California Department of Forestry and Fire Protection), including assistance through cooperative fire agreements. NPS fire management practices such as brush clearing would only apply to land acquired by the NPS. See Appendix G, Process Used to Develop the 2005 Santa Monica Mountains National Recreation Area Fire Management Plan and Environmental Impact Statement in the draft study report for additional information on the SMMNRA fire management plan.

Water Supply, Flood Protection, and Other Infrastructure Facilities and Functions

The greater Los Angeles metropolitan region has highly complex systems of public infrastructure related to telecommunications and energy, the transport and storage of local and regional water supplies (including recycled water), and infrastructure related to flood protection. In addition, numerous facilities are necessary to treat wastewater and manage solid waste. The selected alternative is not intended to affect existing public rights-of-way, water supply operations, water treatment operations, electrical or telecommunications infrastructure, or flood protection efforts. Management of water supply and treatment plants would continue under current authorities.

The selected alternative would not affect existing or future water rights. The areas proposed for inclusion in the SMMNRA boundary are not intended to propose any new or future beneficial uses or requirements for water supply, water quality, or air quality regulations. The NPS would be required to regulate solid waste facilities per 36 CFR, Chapter 1, Part 6 in areas proposed for addition to SMMNRA. Such facilities have been excluded from the proposed boundary addition. Additionally, through any resulting legislation, Congress could make an exception to this regulation.

Non-Governmental Organizations and Private Land Stewardship

The NPS would work cooperatively with non-governmental organizations and private landowners (upon request) to undertake cooperative conservation efforts that do not require federal land acquisition. These efforts could apply not only to areas in the proposed boundary adjustment, but also to cooperative conservation areas beyond the boundary that are important for wildlife movement and trail connections.

Non-Governmental Land Conservation. Non-governmental organizations would be part of the cooperative conservation planning effort and could work collaboratively with agencies and private landowners to help protect significant resources and critical wildlife corridors. Land trusts often work with private landowners to purchase conservation easements which maintain private ownership and use while providing compensation for land conservation.

Private Land Stewardship. Private land stewardship would continue to play a key role in the conservation of resources. Privately owned open space, whether undeveloped or in agricultural use, often provides habitat for wildlife and contributes to scenery. Some private lands have trail easements or rightsof-way for equestrian or other recreational activities. Additional options would include developer dedications, targeting federal and state incentive programs for private land conservation, and technical assistance from agencies and organizations for land conservation and habitat restoration. Local ordinances would continue to determine appropriate uses for private lands. Private land stewardship actions would be voluntary on the part of the landowner.

RIM OF THE VALLEY TRAIL

Various agencies and organizations would continue to develop proposed segments of the Rim of the Valley Trail. For example,



In coordination with existing Los Angeles River initiatives, emphasis would be placed on creating more opportunities for recreation, interpretation and education along the Los Angeles River and its tributaries. Photo: NPS.

paring a *SMMNRA Interagency Trail Management Plan*. The trail management plan will include proposals for existing and proposed alignments for the Rim of the Valley Trail system within the current SMMNRA boundary.

Overall planning and implementation of the Rim of the Valley Trail would be supported by the NPS through technical assistance and partnership development. Planning would include careful coordination with existing agencies, organizations, and private landowners to ensure that trail alignments do not conflict with existing land uses and ownership. The NPS could develop and manage new segments of the Rim of the Valley Trail that cross NPS managed land within the expanded boundary of SMMNRA.

Once established, the Rim of the Valley Trail would be eligible for designation as a national recreation trail, through the existing application process, which is voluntary and could be a cooperative management action initiated by trail managers.

RECREATIONAL OPPORTUNITIES AND ACCESS

Inclusion in the SMMNRA boundary would give NPS the authority to expend funds on creating new trails and other facilities where appropriate. As requested, and contingent on funding, the NPS would provide technical assistance to surrounding communities to enhance access to SMMNRA and other open space areas through trail connections and public transportation options and to increase the overall diversity of public parklands.

In coordination with existing Los Angeles River initiatives, emphasis would be placed on creating more opportunities for recreation, interpretation, and education along the Los Angeles River and its tributaries, including the Arroyo Seco and Tujunga Wash. The NPS could develop partnerships with existing nature centers and recreational facilities to facilitate access and serve as local gateways to the broader Rim of the Valley Corridor area.

Providing improved access and alternative transportation opportunities to existing recreational opportunities and parks would be explored, particularly for communities that lack adequate access to parks and open space. This could occur through expansion of existing NPS or park partner bus leasing contracts, or through coordination and cooperation with existing transit agencies. For example, the NPS and partner agencies could explore creating recreational linkages to the Orange Line, a major public transportation corridor which connects downtown Los Angeles with San Fernando Valley communities.

The NPS would emphasize and promote the public health benefits of outdoor recreation. Children in communities that do not have adequate access to outdoor recreation tend to have higher rates of childhood diseases related to obesity, such as diabetes. Expanding SMMNRA into urban areas to the north and east would provide new close-to-home opportunities for



The lands within the proposed boundary adjustment would provide new opportunities for educational and interpretive programs and more engagement of urban communities. Photo: NPS.

those communities that do not have adequate access to parks and open space. The NPS would conduct outreach to local communities, organizations, and schools to promote opportunities to visit parks for healthy recreational activities.

The NPS could also coordinate and collaborate with the U.S. Forest Service's Southern California Consortium to conduct outreach on recreational and learning opportunities with local schools and youth.

EDUCATION AND INTERPRETATION

The lands within the proposed boundary adjustment would provide new opportunities for educational and interpretive programs and more engagement of urban communities. The NPS would seek opportunities to coordinate interpretive and educational messaging and programs in partnership with existing agencies and organizations. Interpretive themes related to nationally significant resources throughout the Rim of the Valley Corridor area would be emphasized. With the Los Angeles River and its tributaries providing close-to-home physical and recreational connections, watershed interpretive themes could also be emphasized. Adding more cultural resources in downtown Los Angeles and other urban communities to the boundary would also provide opportunities to interpret the diverse cultural heritage of the region.





The boundary adjustment would expand and enhance protection of significant resources already within SMMNRA. Studies have documented the importance of the wildlife corridor within the Simi Hills, the Conejo Mountain area, and the Santa Susana Mountains. Photos: NPS.

Topics currently interpreted at SMMNRA such as film history and modern film production, Native American history and prehistory, and the significance of Mediterranean ecosystems would be expanded by the inclusion of new sites and resources that represent these themes. For example, the NPS currently interprets film history and film production at Paramount Ranch within SMMNRA. With the proposed boundary expansion, Griffith Park and Corriganville Ranch, two important sites in film history would be added to SMMNRA and would augment interpretation of this theme.

Beyond the boundary addition, the NPS could also use existing authorities to conduct outreach and educational programs in surrounding communities. NPS could also provide technical assistance to help partner agencies develop educational programming if it relates to resources and educational programming conducted in the expanded boundary.

RESOURCE PROTECTION

The boundary adjustment would add numerous natural and cultural resources to SMMNRA that would expand and enhance protection of significant resources already within SMMNRA, including portions of the Santa Monica-Sierra Madre wildlife corridor within the Simi Hills, the Conejo Mountain area, and the Santa Susana Mountains. Numerous studies have documented the importance of this corridor for wildlife movement. Also included are native grasslands, more oak woodland types, and habitat for a range of additional rare and sensitive species. The San Gabriel Mountains foothills included in the selected alternative contain alluvial fan sage scrub, a distinct and sensitive natural community that has adapted to the unique fluvial processes of the Los Angeles basin. The boundary adjustment would also include the Verdugo Mountains, more connections to Griffith Park, and remnant riparian areas along the Los Angeles River which are important ecological stepping stones between the Santa Monica and San Gabriel mountains.

The boundary adjustment would include cultural resources related to space exploration and the Cold War that are located in the Arroyo Seco corridor and Simi Hills. Other historical sites that reflect the settlement and economic development of the region include Pico Well No.4 National Historic Landmark, portions of the Butterfield Overland Trail, the Arroyo Seco Parkway, Route 66, and El Pueblo de Los Angeles Historical Monument. Portions of the Simi Hills and the Santa Susana Mountains that would be included in the boundary addition also contain numerous archeological sites, including rock art examples not found in SMMNRA.

Within the boundary adjustment area, the NPS would partner with stakeholders to develop a collaborative land protection program that includes both cooperative conservation planning tools and strategic land acquisition. The current inventory and monitoring program in SMMNRA would be expanded to the new areas and would inform decision-making for resource management. To further engage urban populations, the NPS could create a network of partners to develop natural and cultural resource management programs that would engage the public through expanded citizen science, volunteer programs, education, and interpretation.

The NPS would use its full range of tools and authorities for resource protection including land acquisition inventorying and monitoring, and a variety of resource protection projects. The current inventory and monitoring program of SMMNRA would be expanded to include the new areas and would inform decision-making for resource management.

Both within the expanded national recreation area and in areas beyond, the NPS could provide technical assistance in scientific study, restoration opportunities, and documentation of cultural and natural resources. SMMNRA would work with partners to develop a collaborative geographic database to support decision-making. More universities and other partners would be engaged to assist in building scientific knowledge to support decision-making.

Priorities for Land Conservation

In recent years, various agencies and park districts have acquired large areas of open space in areas such as the Verdugo Mountains, Simi Hills, and eastern Santa Susana Mountains. The NPS would work with these partners to identify common priorities for land conservation that would emphasize protecting and enhancing habitat connectivity between existing parks and open spaces. Other agencies and organizations within the added areas would likely continue to acquire lands for conservation and open space as permitted under existing authorities. The NPS would focus its own land acquisition on protection of core habitat areas in SMMNRA and in protecting nationally significant resources and wildlife corridors within the newly added areas. Having such areas within the SMMNRA boundary means that the NPS would have the authority to purchase lands for protection or expend funds on other means of land conservation. The NPS would also continue to collaborate regionally to share research and participate in strategies to protect important wildlife corridors beyond the SMMNRA boundary. Emphasis would be placed on private land stewardship and providing technical assistance to public and private landowners, as requested, to conserve these resources.

Restoration Opportunities. In more developed areas, the NPS could contribute to restoration efforts that would enhance biodiversity and create more resilient biological systems. The NPS could actively support current restoration efforts on the Los Angeles River, Arroyo Seco, and Tujunga Wash. Opportunities could also be explored, in cooperation with other agencies and landowners, for the Arroyo Simi and Calleguas Creek. These efforts would provide excellent opportunities to restore riparian areas and enhance regional habitat connectivity.

Cooperative Conservation. The NPS would also explore collaborative restoration efforts to conserve and enhance habitat linkages between the Santa Monica Mountains and other large conservation areas within the San Gabriel Mountains and the Sierra Pelona. The Consolidated Natural Resources Act of 2008 allows for the NPS to enter into cooperative and interagency agreements to protect natural resources. The NPS may also contribute financially to projects that protect wetlands, watersheds, and coastal resources if they also benefit park resources. For example, such funding could contribute to restoration projects on tributaries to the Los Angeles River that extend beyond the proposed boundary addition because these tributaries provide excellent opportunities for wildlife movement.

Existing federal and state programs that provide financial incentives for private landowners to restore habitat could be leveraged to achieve restoration objectives. Federal and state agencies have established numerous incentive programs to assist private landowners in their conservation efforts. The NPS could help identify additional opportunities to leverage funding that could be used by private landowners to conserve or restore lands. Within the federal government, the U.S. Department of Agriculture and U.S. Department of the Interior (U.S.

Fish and Wildlife Service) offer numerous programs targeted to assist private landowner conservation. Several examples of the available opportunities are discussed below.

The U.S. Department of Agriculture's Wildlife Habitat Incentive Program provides both technical and financial assistance to landowners who want to develop and improve wildlife habitat on their agricultural land, nonindustrial private forest land, or tribal land. The Conservation Reserve Program (Farm Services Agency) funds farmland projects that provide vegetative cover, riparian buffers, and other resource conservation activities. Farmers who enter the program receive an annual rental payment of up to \$50,000 per person per year for the land taken out of agricultural production. Fifty percent cost sharing is also available for implementing conservation plans. Conservation Reserve Program contracts last 10-15 years. As of 2012, approximately 10,500 acres of farmland were converted to habitat under the Conservation Reserve Program in California. The U.S. Fish and Wildlife Service has a Partners for Fish and Wildlife Program that provides technical and financial assistance to private landowners who are willing to partner on habitat improvements for migratory birds, as well as other threatened and endangered wildlife.

Existing state programs to conserve farmlands such as those authorized by California's Williamson Act can also support conservation objectives. The Williamson Act established an incentive-based conservation program to protect agricultural resources, preserve open space, and promote efficient urban growth patterns. The Williamson Act enrollment is voluntary, and an agency cannot require a landowner to enter into a contract as a condition of approval for any permit or project.

Opportunities for technical assistance to conserve significant resources and wildlife habitat could also be facilitated through the three resource conservation districts (Antelope Valley, Santa Monica Mountains, and Ventura) that service the area.

Cultural Resources Documentation and Protection

The NPS would work collaboratively to document cultural resources within the newly added areas. Although comprehensive inventories have been completed of cultural resources in SMMNRA, for California State Parks, and recently for the City of Los Angeles, other portions of the proposed boundary addition are not as well documented. Additional inventories, documentation and mapping of cultural sites could be undertaken. Information about sensitive sites need not be released to the public; details and locations may need to be withheld to protect the resources. The NPS could facilitate the development of a network of cultural resources stakeholders including historical societies, institutions, and other organizations. This network could explore and make recommendations related to cultural resources protection and interpretation.

Significant sites could be evaluated for listing in the National Register of Historic Places or designation as national historic landmarks. Such designations would help to document the historical, cultural and archeological significance of the area and could enhance funding and technical assistance opportunities.

Many sites within the study area are important to Native American tribes and other organizations. Tribes, organizations and others could continue to work with public and private landowners and managers to protect sacred sites and archeological resources, and to obtain access or ownership of important sites for ceremonial, interpretive, and educational purposes.

OPERATIONS AND MAINTENANCE

Existing land managers would continue to operate and manage their land and facilities. NPS would be responsible for operations and maintenance of lands that it acquires. Through cooperative management agreements, the NPS would have the opportunity to share staff, facilities and funding with partner agencies, streamlining operational efficiencies.

Existing staff at SMMNRA would contribute to operation of the expanded park area. However, additional staffing and expertise needed for the expanded area would include:

- Natural resource management staff (~2-4 FTE) to conduct inventory and monitoring of resources and to provide technical expertise on conservation of wildlife corridors and habitat restoration in urban areas.
- Staff with expertise in cultural resources management (~1-2 FTE) to document and manage the expanded scope of cultural resources within the newly added area.
- Outreach coordinator and interpretive rangers (~3-5
 FTE) to create and develop visitor programs.
- Law enforcement rangers (~2-4 FTE) to protect resources and ensure a safe visitor experience.

- Maintenance and facilities management staff (~2-4 FTE) would be required to care for any additional lands that the NPS would acquire and for any new facilities that the NPS would construct (trails, roads, etc.).
- Planning staff (~1-2 FTE) to provide expertise in land conservation tools and strategies, park and trail development, and community partnerships.

SMMNRA would also work to expand its network of volunteers to assist in park operations and resource management activities in the newly added park areas. Volunteers for SMMNRA contribute many thousands of hours to all aspects of park management. SMMNRA and agency partners would also continue to rely on private fundraising through "friends" and partner groups such as the Santa Monica Mountains Fund.

FUNDING AND COSTS Operational Costs

Given NPS budget constraints, it is likely that the newly added areas would initially be supported by existing SMMNRA operational funding. Initially, new staffing needs would primarily be for park planning, outreach, and coordination with other agencies and organizations. Increased staffing for the expanded SMMNRA would happen incrementally over time as implementation planning specifies objectives and as the NPS acquires land. Following completion of a management plan that would identify more specific goals for land protection, resource management, facilities, education, and outreach, more detailed operational costs and staffing needs would be identified. The annual operating cost for SMMNRA was \$8.6 million in fiscal year 2012. These operational costs primarily support staffing. SMMNRA would also leverage NPS sources of funding beyond the annual operating costs for planning efforts, specific resource management objectives, and for the construction of visitor facilities. The annual NPS operating budget for the expanded SMMNRA could range from \$9.5-\$10.5 million, an increase of \$900,000-\$1.9 million above SMMNRA's 2012 operating budget. The level of staffing needs would reflect the emphasis of future management (e.g. the amount and type of land acquired by NPS, ability to accomplish objectives through



Existing staff at SMMNRA would contribute to operation of the expanded park. However, additional staffing and expertise would be needed. SMMNRA would also work to expand its network of volunteers to assist in the newly added park areas. Photo: NPS.

Land Acquisition Costs

Land acquisition would be limited and subject to available funding. From 2001-2011, SMMNRA received approximately \$14 million for land acquisition, acquiring nearly 1,800 acres of land. Additional funding would be required to continue implementation of current land acquisition priorities in the Santa Monica Mountains and to pursue targeted land acquisition in the newly added areas. The NPS and partner agencies could also explore new opportunities to leverage funding for land acquisition.

Planning and Implementation Projects

Planning and implementation projects are not reflected in the projected operational budget. If the boundary adjustment were authorized by Congress, SMMNRA would be eligible to receive funding for planning and projects through NPS funding sources. For example, the NPS could provide initial planning funds for a management plan which would define management priorities, more specific actions, and funding needs for the new areas. The management plan would be completed in collaboration with the partnership agencies. A management plan for a partnership park the size and scale of which is proposed in the selected alternative would likely take 4 to 5 years to complete and could cost between \$500,000 and \$700,000. Additional NPS funding may also be available for specific projects such as trail development and interpretive materials. A management plan would identify more specific implementation needs.

Environmental Assessment

Before taking an action, the National Environmental Policy Act (NEPA) requires federal agencies to identify a range of alternatives for that action and to analyze the potential environmental impacts of that action, including any potential adverse environmental effects that cannot be avoided if the proposed action is implemented. The NPS prepared an environmental assessment (EA) for the Rim of the Valley Corridor Special

Resource Study to identify and analyze the potential environmental and socioeconomic consequences of each of the alternatives considered in the study.

The NPS evaluated the environmental consequences of each alternative on the following topics: land use, paleontological resources, water resources, biological resources, cultural resources, recreation use and visitor experience.

A Finding of No Significant Impact (FONSI) was completed for this document. A separate document, Summary of Public Comments and Response, addresses comments on the draft study report and EA, and the document titled Errata includes a list of corrected information that appends the draft study report and EA. These three documents can be found at http://www.nps.gov/pwro/rimofthevalley.

Next Steps

Transmittal of the final study report to Congress officially completes the special resource study process. Implementation of the selected alternative would require Congressional legislation. If Congress does not pass legislation to implement the study's recommendations, then the study would simply remain as a recommendation. If Congress passes legislation addressing the Rim of the Valley Corridor area, the legislation would be the guiding policy for the park unit, and would supersede the recommendations of the study report.

If Congress expands the boundary of Santa Monica Mountains National Recreation Area, the NPS would begin implementing the Congressional legislation. One of the first steps that the NPS would take would be to complete a management plan which would define management priorities, more specific actions, and funding needs for the newly added areas. This management plan would be completed with public involvement and appropriate environmental compliance.



Rim of the Valley Corridor Special Resource Study

Mailing Address

National Park Service Rim of the Valley Corridor SRS Park Planning & Environmental Compliance 333 Bush Street, Suite 500 San Francisco, CA 94104

E-mail

pwr_rimofthevalley@nps.gov

Website

http://www.nps.gov/pwro/rimofthevalley

How to Obtain Final Study Report Documents and Additional Information

This document presents a summary of the final Rim of the Valley Corridor Special Resource Study. The NPS published the *Rim of the Valley Corridor Draft Special Resource Study and Environmental Assessment* in April 2015. The final study documents, available now, include the previously published draft report, a list of errata, and a Finding of No Significant Impact, containing the selected alternative. These documents are posted on the project website at:

http://www.nps.gov/pwro/rimofthevalley

A public comment summary and NPS responses to comments received on the draft report is also available on the website.

Limited printed copies of the draft study report and environmental assessment are available. If you have not received a copy of the draft report and would like one, please contact us by mail or e-mail and provide your name and mailing address.



National Park Service U.S. Department of the Interior

Rim of the Valley Corridor Special Resource Study Park Planning & Environmental Compliance 333 Bush Street, Suite 500 San Francisco, CA 94104

FIRST CLASS MAIL
U.S. POSTAGE PAID
NATIONAL PARK
SERVICE-INTERIOR
PERMIT NO. G-83

Newsletter Contents

M	Ω	4	Ŋ		9	15	15		15
Introduction and Overview	Study Area	Study Findings	Study Process and Public Involvement 5	Alternatives Analyzed	Selected Alternative	Environmental Assessment	Next Steps	How to Obtain Copies of Final Study	Report Materials

PWRO 963/ 131408A/ February 2016 Printed on Recycled Paper

EXPERIENCE YOUR AMERICA™

Introduction and Overview 3
Study Area 3
Study Findings 4
Study Process and Public Involvement 5
Alternatives Analyzed 5
Selected Alternative 6
Environmental Assessment 15
Next Steps 15
How to Obtain Copies of Final Study
Report Materials15