

Appendix J

Cultural Landscape Resource Tables

APPENDIX J: CULTURAL LANDSCAPE RESOURCE TABLES

Cultural Landscape	Type of Impact	Documentation	Summary
Appalachian Trail	Physical and visual impacts	Eligible for the National Register of Historic Places	Alternative Crosses the Resource Eligibility criteria threatened: location, setting, feel, design
Abraham Van Campen Farm	Visual impact	National Register of Historic Places as part of the Old mine Road Historic District and CLI	Seasonal visual intrusion possible, topography and vegetation screen the resource
Benjamin B. Van Campen Farm	Visual impact	National Register of Historic Places as part of the Old Mine Road Historic District and CLI	Seasonal visual intrusion possible, topography and vegetation screen the resource
Blasi House	Visual impact	CLI	Seasonal visual intrusion possible, topography and vegetation screen the resource
Broadhead-Heller Farmstead		National Register of Historic Places and CLI	Distance/topo/ vegetation precludes any visual intrusions
Bushkill Dutch Reformed Church	Visual impact	Eligible for the National Register of Historic Places and CLI	Seasonal visual intrusion possible, topography and vegetation screen the resource
Bushkill School	Visual impact	CLI	Seasonal visual intrusion possible, topography and vegetation screen the resource
Gonzales Mill site	Visual impact	Eligible for the National Register of Historic Places	Seasonal visual intrusion possible, topography and vegetation screen the resource
Peter's House and Garage	Visual impact	National Register of Historic Places and CLI	Seasonal visual intrusion possible, topography and vegetation screen the resource
St John's Catholic Church	Visual impact	National Register of Historic Places	Seasonal visual intrusion possible, topography and vegetation screen the resource
Ralph G. Turn, Jr. Farmstead	Visual impact	Undetermined	Seasonal visual intrusion possible, topography and vegetation screen the resource
Raymond Steele Gulf Gas Station	Visual impact	CLI	Seasonal visual intrusion possible, topography and vegetation screen the resource
Calno Schoolhouse		CLI	Distance/topo, vegetation precludes any visual intrusions.
Camp Ken-Etiwa-Pec		Eligible for the National Register of Historic Places and CLI	Distance/topo precludes any visual intrusions

Cultural Landscape	Type of Impact	Documentation	Summary
Camp Mohican		Not Eligible	Distance/topo precludes any visual intrusions.
Camp Pahaquarra		Not Eligible	Distance/topo precludes any visual intrusions
Chado Farmstead		Eligible for the National Register of Historic Places and CLI	Distance/topo vegetation precludes any visual intrusions
Cold Spring Farm Spring House	Visual impact	National Register of Historic Places and CLI	Seasonal visual intrusion possible, topography and vegetation screen the resource
Cornelius Gunn Farmstead		National Register of Historic Places and CLI	Distance/topo precludes any visual intrusions
Copper Mine Inn		National Register of Historic Places as part of Old Mine Road Historic District, CLI, HABS	Distance/topo precludes any visual intrusions
Decker Ferry House	Visual impact	National Register of Historic Places as part of Old Mine Road Historic District and CLI	Seasonal visual intrusion possible, topography and vegetation screen the resource
Dimmick's Ferry		Eligible for the National Register of Historic Places	Distance/topo precludes any visual intrusions
Flatbrookville Bridge		Not Eligible	Distance/topo precludes any visual intrusions
Fort Hynshaw	Visual impact	Potentially eligible for the National Register of Historic Places	Seasonal visual intrusion possible, topography and vegetation screen the resource
George Nyce/J. Russell Eshback Farm		National Register of Historic Places	Distance/topo precludes any visual intrusions
Grube Cemetery	Visual impact	Undetermined	Seasonal visual intrusion possible, topography and vegetation screen the resource
Haney's Mill site		Eligible for the National Register of Historic Places	Distance/topo precludes any visual intrusions
Hidden Lake Lodge		Not Eligible	Development, vegetation and topo preclude any visual intrusions.
Horace Van Auken Farmstead	Physical and visual impacts	Eligible for the National Register of Historic Places and CLI	Alternative crosses the resource Eligibility criteria jeopardized: location, setting, feel, design

Cultural Landscape	Type of Impact	Documentation	Summary
Isacc Van Campen Inn		National Register of Historic Places as part of Old Mine Road Historic District and CLI	Distance/topo precludes any visual intrusions
Jacob Roe House		Eligible for the National Register of Historic Places and CLI	Distance/topo precludes any visual intrusions
Jacob Shoemaker house	Visual Impact	National Register of Historic Places and CLI	Physical proximity to the alternative corridor Eligibility criteria jeopardized: location, setting, feel, design
James Van Campen Farm	Visual Impact	Property eligible for the National Register of Historic Places	Physical proximity to the alternative corridor Eligibility criteria jeopardized: location, setting, feel, design
John P. House farmstead		Eligible for the National Register of Historic Places	Distance/topo precludes any visual intrusions
John Stark Michael Farm		National Register of Historic Places	Distance/topo precludes any visual intrusions
John Turn Farm	Visual impact	National Register of Historic Places and CLI	Seasonal visual intrusion possible, topography and vegetation screen the resource
Michael Cemetery		Undetermined	Distance/topo precludes any seasonal visual intrusions
McManus House		Eligible for the National Register of Historic Places	Distance/topo precludes any seasonal visual intrusions
Abraham Van Campen III		Not Eligible	Distance/topo precludes any visual intrusions. No integrity issues
E.L. Garris house & barn	Visual impact	National Register of historic Places as part of the Old Mine Road Historic District	Physical proximity to the alternative corridor Eligibility criteria jeopardized: location, setting, feel, design
Garris Mill site		Not Eligible	Distance/topo precludes any seasonal visual intrusions
G. Trauger House and Barn	Visual impact	National Register of Historic Places as part of Old Mine Road Historic District	Physical proximity to the alternative corridor Eligibility criteria jeopardized: location, setting, feel, design

Cultural Landscape	Type of Impact	Documentation	Summary
Millbrook Schoolhouse	Visual impact	National Register of Historic Places as part of Old Mine Road Historic District	Physical proximity to the alternative corridor Eligibility criteria jeopardized: location, setting, feel, design
Sylvester Hill House	Visual impact	National Register of Historic Places as part of Old Mine Road Historic District	Physical proximity to the alternative corridor Eligibility criteria jeopardized: location, setting, feel, design
Miller Farm	Visual impact	National Register of Historic Places as part of Old Mine Road Historic District	Seasonal visual intrusion possible, vegetation/ develop. screen site
Minard-Hamilton Farmstead	Visual impact	Not Eligible	Seasonal visual intrusion possible, vegetation and development screen the site
Myers Farmstead	Visual impact	Not Eligible	Seasonal visual intrusion possible, vegetation and development screen the site
Newcomb House		Eligible for the National Register of Historic Places	Distance/topo/vegetation precludes any seasonal visual intrusions
Oakley Stoll Farmstead		Not Eligible	Distance/topo/vegetation precludes any seasonal visual intrusions
Otto Nehland House	Physical and Visual Impact	Potentially eligible for the National Register of Historic Places	Physical proximity to the alternative corridor Eligibility criteria jeopardized: location, setting, feel, design
Overfield Cemetery	Visual impact	Undetermined	Physical proximity to the alternative corridor Eligibility criteria jeopardized: location, setting, feel, design
Pennsylvania Subdistrict Office	Visual impact	Not Eligible	Seasonal visual intrusion possible, vegetation and development screen the site
Pahaquarry Copper Mines		National Register of Historic Places as part of the Old Mine Road Historic District, CLR	Distance/topo/vegetation precludes any visual intrusions
Richard Layton Farmstead		National Register of Historic Places and CLI	Distance/topo/vegetation precludes any visual intrusions
River Road System (NJ)	Physical and Visual Impact	National Register of Historic Places (Old Mine Road) and CLI	Alternative crosses the resource Eligibility criteria threatened: location, setting, feel, design

Cultural Landscape	Type of Impact	Documentation	Summary
River Road (PA) Shawnee to Decker's Ferry	Physical and Visual Impact	Potentially eligible for the National Register of Historic Places	Alternative crosses the resource Eligibility criteria threatened: location, setting, feel, design
Route 209 (Community Drive to Spackman's creek)	Physical and Visual Impact	Eligible for the National Register of Historic Places and CLI	Alternative crosses the resource Eligibility criteria threatened: location, setting, feel, design
Sadie Van Campen Farm		Not Eligible	Distance/topo/vegetation precludes any visual intrusions
Salamovka	Visual impact	National Register of Historic Places as part of Old Mine Road Historic District and CLI	Seasonal visual intrusion possible, vegetation and development screen the site
Schoonover Farm (also called Schoonover Mountain House	Visual Impact	National Register of Historic Places as part of Old Mine Road Historic District and CLI	Physical proximity to the alternative corridor Eligibility criteria jeopardized: location, setting, feel, design
Smith-Rosenkrans House	Visual impact	National Register of Historic Places as part of Old Mine Road Historic District	Seasonal visual intrusion possible, topography and vegetation screen the resource
Smithfield Beach		Potentially eligible for the National Register of Historic Places	Distance/topo/vegetation precludes any visual intrusions
Stone Spring Farm	Visual Impact	Eligible for the National Register of Historic Places and CLI	Physical proximity to the alternative corridor Eligibility criteria jeopardized: location, setting, feel, design
Trieble-Rouch House		Potentially eligible for the National Register of Historic Places	Distance/topo/vegetation precludes any visual intrusions
Van Auken Cemetery	Visual impact	Undetermined	Seasonal visual intrusion possible, topography and vegetation screen the resource
Van Campen Sawmill site	Visual impact	Eligible for the National Register of Historic Places	Seasonal visual intrusion possible, topography and vegetation screen the resource
Van Scouder-Knight		National Register of Historic Places as part of Old Mine Road Historic District	Distance/topo precludes any visual intrusions
Watergate Complex	Physical and Visual Impact	Potentially eligible for the National Register of Historic Places	Alternative crosses the resource Eligibility criteria jeopardized: location, setting, feel, design

Cultural Landscape	Type of Impact	Documentation	Summary
Old Mine Road Historic District	Physical and Visual Impact	National Register of Historic Places	Alternative crosses the resource Eligibility criteria threatened: location, setting, feel, design
Millbrook Village Historic District	Visual Impact	National Register of Historic Places	Physical proximity to the alternative corridor Eligibility criteria jeopardized: location, setting, feel, design
Walpack Center Historic District		National Register of Historic Places and CLI	Distance/topo/vegetation precludes any visual intrusions
Zion Lutheran Church		National Register of Historic Places, CLI, HABS	Distance/topo precludes any visual intrusions

Cultural Landscape Resource	Type of Impact	Documentation	Summary
Abraham Van Campen Farm	Visual impact	National Register of Historic Places as part of the Old Mine Road Historic District and CLI	Seasonal visual intrusion possible, topography and vegetation screen the resource
Appalachian Trail	Physical and visual impacts	Eligible for the National Register of Historic Places	Alternative Crosses the Resource Eligibility criteria threatened: location, setting, feel, design
Benjamin B. Van Campen Farm	Visual impact	National Register of Historic Places as part of the Old Mine Road Historic District and CLI	Seasonal visual intrusion possible, topography and vegetation screen the resource
Blasi House	Visual impact	CLI	Seasonal visual intrusion possible, topography and vegetation screen the resource
Broadhead-Heller Farmstead		National Register of Historic Places and CLI	Distance/topo/vegetation precludes any visual intrusions
Bushkill Dutch Reformed Church	Visual impact	Eligible for the National Register of Historic Places and CLI	Seasonal visual intrusion possible, topography and vegetation screen the resource
Bushkill School	Visual impact	CLI	Seasonal visual intrusion possible, topography and vegetation screen the resource
Gonzales Mill site	Visual impact	Eligible for the National Register of Historic Places	Seasonal visual intrusion possible, topography and vegetation screen the resource
Peter's House and Garage	Visual impact	National Register of Historic Places and CLI	Seasonal visual intrusion possible, topography and vegetation screen the resource
St John's Catholic Church	Visual impact	National Register of Historic Places	Seasonal visual intrusion possible, topography and vegetation screen the resource
Ralph G. Turn, Jr. Farmstead	Visual impact	Undetermined	Seasonal visual intrusion possible, topography and vegetation screen the resource
Raymond Steele Gulf Gas Station	Visual impact	CLI	Seasonal visual intrusion possible, topography and vegetation screen the resource
Calno Schoolhouse		CLI	Distance/topo, vegetation precludes any visual intrusions.

Cultural Landscape Resource	Type of Impact	Documentation	Summary
Camp Ken-Etiwa-Pec		Eligible for the National Register of Historic Places and CLI	Distance/topo precludes any visual intrusions
Camp Mohican		Not Eligible	Distance/topo precludes any visual intrusions.
Camp Pahaquarra		Not Eligible	Distance/topo precludes any visual intrusions
Chado Farmstead		Eligible for the National Register of Historic Places and CLI	Distance/topo/vegetation precludes any visual intrusions
Cold Spring Farm Spring House	Visual impact	National Register of Historic Places and CLI	Seasonal visual intrusion possible, topography and vegetation screen the resource
Cornelius Gunn Farmstead		National Register of Historic Places and CLI	Distance/topo precludes any visual intrusions
Copper Mine Inn		National Register of Historic Places as part of Old Mine Road Historic District, CLI, HABS	Distance/topo precludes any visual intrusions
Decker Ferry House	Visual impact	National Register of Historic Places as part of Old Mine Road Historic District and CLI	Seasonal visual intrusion possible, topography and vegetation screen the resource
Dimmick's Ferry		Eligible for the National Register of Historic Places	Distance/topo precludes any visual intrusions
Flatbrookville Bridge		Not Eligible	Distance/topo precludes any visual intrusions
Fort Hynshaw	Visual impact	Potentially eligible for the National Register of Historic Places	Seasonal visual intrusion possible, topography and vegetation screen the resource
George Nyce/J. Russell Eshback Farm		National Register of Historic Places	Distance/topo precludes any visual intrusions
Grube Cemetery	Visual impact	Undetermined	Seasonal visual intrusion possible, topography and vegetation screen the resource
Haney's Mill site		Eligible for the National Register of Historic Places	Distance/topo precludes any visual intrusions
Hidden Lake Lodge		Not Eligible	Development, vegetation and topo preclude any visual intrusions.

Cultural Landscape Resource	Type of Impact	Documentation	Summary
Horace Van Auken Farmstead	Physical and visual impacts	Eligible for the National Register of Historic Places and CLI	Alternative crosses the resource Eligibility criteria jeopardized: location, setting, feel, design
Isacc Van Campen Inn		National Register of Historic Places as part of Old Mine Road Historic District and CLI	Distance/topo precludes any visual intrusions
Jacob Roe House		Eligible for the National Register of Historic Places and CLI	Distance/topo precludes any visual intrusions
Jacob Shoemaker house	Visual Impact	National Register of Historic Places and CLI	Physical proximity to the alternative corridor Eligibility criteria threatened: location, setting, feel, design
James Van Campen Farm	Visual Impact	Property eligible for the National Register of Historic Places	Physical proximity to the alternative corridor Eligibility criteria threatened: location, setting, feel, design
John P. House farmstead		Eligible for the National Register of Historic Places	Distance/topo precludes any visual intrusions
John Stark Michael Farm		National Register of Historic Places	Distance/topo precludes any visual intrusions
John Turn Farm	Visual impact	National Register of Historic Places and CLI	Seasonal visual intrusion possible, topography and vegetation screen the resource
Michael Cemetery		Undetermined	Distance/topo precludes any seasonal visual intrusions
McManus House		Eligible for the National Register of Historic Places	Distance/topo precludes any seasonal visual intrusions
Abraham Van Campen III		Not Eligible	Distance/topo precludes any visual intrusions. No integrity issues
E.L. Garris house & barn	Visual impact	National Register of historic Places as part of the Old Mine Road Historic District	Physical proximity to the alternative corridor Eligibility criteria threatened: location, setting, feel, design
Garris Mill site		Not Eligible	Distance/topo precludes any seasonal visual intrusions

Cultural Landscape Resource	Type of Impact	Documentation	Summary
G. Trauger House and Barn	Visual impact	National Register of Historic Places as part of Old Mine Road Historic District	Physical proximity to the alternative corridor Eligibility criteria threatened: location, setting, feel, design
Millbrook Schoolhouse	Visual impact	National Register of Historic Places as part of Old Mine Road Historic District	Physical proximity to the alternative corridor. Eligibility criteria threatened: location, setting, feel, design
Sylvester Hill House	Visual impact	National Register of Historic Places as part of Old Mine Road Historic District	Physical proximity to the alternative corridor. Eligibility criteria threatened: location, setting, feel, design
Miller Farm	Visual impact	National Register of Historic Places as part of Old Mine Road Historic District	Seasonal visual intrusion possible, vegetation/ develop. screen site
Minard-Hamilton Farmstead	Visual impact	Not Eligible	Seasonal visual intrusion possible, vegetation and development screen the site
Myers Farmstead	Visual impact	Not Eligible	Seasonal visual intrusion possible, vegetation and development screen the site
Newcomb House		Eligible for the National Register of Historic Places	Distance/topo/vegetation precludes any seasonal visual intrusions
Oakley Stoll Farmstead		Not Eligible	Distance/topo/vegetation precludes any seasonal visual intrusions
Otto Nehland House	Physical and Visual Impact	Potentially eligible for the National Register of Historic Places	Physical proximity to the alternative corridor Eligibility criteria jeopardized: location, setting, feel, design
Overfield Cemetery	Visual impact	Undetermined	Physical proximity to the alternative corridor Eligibility criteria threatened: location, setting, feel, design
Pennsylvania Subdistrict Office	Visual impact	Not Eligible	Seasonal visual intrusion possible, vegetation and development screen the site
Pahaquarry Copper Mines		National Register of Historic Places as part of the Old Mine Road Historic District, CLR	Distance/topo/vegetation precludes any visual intrusions
Richard Layton Farmstead		National Register of Historic Places and CLI	Distance/topo/vegetation precludes any visual intrusions

Cultural Landscape Resource	Type of Impact	Documentation	Summary
River Road System (NJ)	Physical and Visual Impact	National Register of Historic Places (Old Mine Road) and CLI	Alternative crosses the resource Eligibility criteria threatened: location, setting, feel, design
River Road (PA) Shawnee to Decker's Ferry	Physical and Visual Impact	Potentially eligible for the National Register of Historic Places	Alternative crosses the resource Eligibility criteria threatened: location, setting, feel, design
Route 209 (Community Drive to Spackman's creek)	Physical and Visual Impact	Eligible for the National Register of Historic Places and CLI	Alternative crosses the resource Eligibility criteria threatened: location, setting, feel, design
Sadie Van Campen Farm		Not Eligible	Distance/topo/vegetation precludes any visual intrusions
Salamovka	Visual impact	National Register of Historic Places as part of Old Mine Road Historic District and CLI	Seasonal visual intrusion possible, vegetation and development screen the site
Schoonover Farm (also called Schoonover Mountain House	Visual Impact	National Register of Historic Places as part of Old Mine Road Historic District and CLI	Physical proximity to the alternative corridor. Eligibility criteria jeopardized: location, setting, feel, design
Smith-Rosenkrans House	Visual impact	National Register of Historic Places as part of Old Mine Road Historic District	Seasonal visual intrusion possible, topography and vegetation screen the resource
Smithfield Beach		Potentially eligible for the National Register of Historic Places	Distance/topo/vegetation precludes any visual intrusions
Stone Spring Farm	Visual Impact	Eligible for the National Register of Historic Places and CLI	Physical proximity to the alternative corridor. Eligibility criteria jeopardized: location, setting, feel, design
Trieble-Rouch House		Potentially eligible for the National Register of Historic Places	Distance/topo/vegetation precludes any visual intrusions
Van Auken Cemetery	Visual impact	Undetermined	Seasonal visual intrusion possible, topography and vegetation screen the resource
Van Campen Sawmill site	Visual impact	Eligible for the National Register of Historic Places	Seasonal visual intrusion possible, topography and vegetation screen the resource
Van Scouder-Knight		National Register of Historic Places as part of Old Mine Road Historic District	Distance/topo precludes any visual intrusions

Cultural Landscape Resource	Type of Impact	Documentation	Summary
Watergate Complex	Physical and Visual Impact	Potentially eligible for the National Register of Historic Places	Alternative crosses the resource Eligibility criteria jeopardized: location, setting, feel, design
Old Mine Road Historic District	Physical and Visual Impact	National Register of Historic Places	Alternative crosses the resource Eligibility criteria threatened: location, setting, feel, design
Millbrook Village Historic District	Visual Impact	National Register of Historic Places	Physical proximity to the alternative corridor. Eligibility criteria threatened: location, setting, feel, design
Walpack Center Historic District		National Register of Historic Places and CLI	Distance/topo/vegetation precludes any visual intrusions
Zion Lutheran Church		National Register of Historic Places, CLI, HABS	Distance/topo precludes any visual intrusions

Cultural Landscape Resource	Type of Impact	Documentation	Summary
Appalachian Trail	Physical and Visual	Eligible for the National Register of Historic Places	Alternative crosses the resource Eligibility criteria threatened: location, setting, feel, design
Abraham Van Campen Farm		National Register of Historic Places as part of the Old Mine Road Historic District, CLI, HABS	Distance/topo/vegetation precludes any seasonal visual intrusions
Blasi House		CLI	Distance/topo/vegetation precludes any seasonal visual intrusions
Camp Mohican		Not Eligible	Distance/topo/vegetation precludes any seasonal visual intrusions
Copper Mine Inn	Visual	National Register of Historic Places as part of Old Mine Road Historic District	Seasonal visual intrusion possible, topography and vegetation screen the resource
Dimmick's Ferry	Visual	Eligible for the National Register of Historic Places	Seasonal visual intrusion possible, topography and vegetation screen the resource
John Stark Michael Farm	Visual	National Register of Historic Places	Seasonal visual intrusion possible, topography and vegetation screen the resource
McManus House	Visual	Eligible for the National Register of Historic Places	Seasonal visual intrusion possible, topography and vegetation screen the resource
Michael Cemetery		Undetermined	Distance/topo precludes any visual intrusions
Newcomb House	Visual	Eligible for the National Register of Historic Places	Seasonal visual intrusion possible, topo/vegetation screen the resource
Pahaquarry Copper Mines		National Register of Historic Places as part of Old Mine Road Historic District	Distance/topo precludes any seasonal visual intrusions
River Road System (NJ)	Physical and Visual	National Register of Historic Places (Old Mine Road) and CLI	Alternative crosses the resource Eligibility criteria threatened: location, setting, feel, design
River Road (PA) Shawnee to Decker's Ferry	Physical and Visual	Potentially eligible for the National Register of Historic Places	Alternative crosses the resource Eligibility criteria threatened: location, setting, feel, design
Sadie Van Campen Farm		Not Eligible	Distance/topo precludes any seasonal visual intrusions
Smithfield Beach	Visual	Potentially Eligible for the National Register of Historic Places	Seasonal visual intrusion possible, topography and vegetation screen the resource
Trieble-Rouch House	Visual	Potentially Eligible for the National Register of Historic Places	Seasonal visual intrusion possible, topography and vegetation screen the resource

Cultural Landscape Resource	Type of Impact	Documentation	Summary
Zion Lutheran Church		National Register of Historic Places and CLI	Distance/topo and vegetation precludes any visual intrusions
Millbrook Village Historic District		National Register of Historic Places	Distance/topo and vegetation precludes any visual intrusions
Laurel Falls Schoolhouse		CLI	Distance/topo and vegetation precludes any visual intrusions
Delaware Water Gap Slate Company Quarry and Building Sites Historic District		Eligible for the National Register of Historic Places	Distance/topo and vegetation precludes any visual intrusions
Munch-Cyr Farm		Eligible for the National Register of Historic Places and CLI	Distance/topo and vegetation precludes any visual intrusions
Slateford Farm		Eligible for the National Register of Historic Places and CLI	Distance/topo and vegetation precludes any visual intrusions
Calno Schoolhouse		CLI	Distance/topo and vegetation precludes any visual intrusions
Schoonover Farm (also called Schoonover Mountain House		National Register of Historic Places as part of Old Mine Road Historic District and CLI	Distance/topo and vegetation precludes any visual intrusions
John Turn Farm		National Register of Historic Places and CLI	Distance/topo and vegetation precludes any visual intrusions
Horace Van Auken Farmstead		Eligible for the National Register of Historic Places and CLI	Distance/topo and vegetation precludes any visual intrusions
Miller Farm		National Register of Historic Places as part of Old Mine Road Historic District	Distance/topo and vegetation precludes any visual intrusions
Abraham Van Campen Farm		National Register of Historic Places as part of the Old mine Road Historic District and CLI	Distance/topo and vegetation precludes any visual intrusions
Benjamin B. Van Campen Farm		National Register of Historic Places as part of the Old Mine Road Historic District and CLI	Distance/topo and vegetation precludes any visual intrusions
Cold Spring Farm Spring House		National Register of Historic Places and CLI	Distance/topo and vegetation precludes any visual intrusions
Peter's House and Garage		National Register of Historic Places and CLI	Distance/topo and vegetation precludes any visual intrusions
Gonzales Mill site		Eligible for the National Register of Historic Places	Distance/topo and vegetation precludes any visual intrusions

Cultural Landscape Resource	Type of Impact	Documentation	Summary
Bushkill Dutch Reformed Church		Eligible for the National Register of Historic Places and CLI	Distance/topo and vegetation precludes any visual intrusions
St. John's Catholic Church		National Register of Historic Places	Distance/topo and vegetation precludes any visual intrusions
Ralph G. Turn, Jr. Farmstead		Undetermined	Distance/topo and vegetation precludes any visual intrusions
Raymond Steele Gulf Gas Station		CLI is incomplete, needs further evaluation	Distance/topo and vegetation precludes any visual intrusions
Watergate Complex		Potentially eligible for the National Register of Historic Places	Distance/topo and vegetation precludes any visual intrusions
Millbrook Schoolhouse		National Register of Historic Places as part of Old Mine Road Historic District	Distance/topo and vegetation precludes any visual intrusions
Sylvester Hill House		National Register of Historic Places as part of Old Mine Road Historic District	Distance/topo and vegetation precludes any visual intrusions
Salamovka		National Register of Historic Places as part of Old Mine Road Historic District and CLI	Distance/topo and vegetation precludes any visual intrusions
Van Scouder-Knight		National Register of Historic Places as part of Old Mine Road Historic District	Distance/topo/vegetation precludes any seasonal visual intrusions
Smith-Rosenkrans House		National Register of Historic Places as part of Old Mine Road Historic District	Distance/topo/vegetation precludes any visual intrusions
Bushkill School		CLI	Distance/topo/vegetation precludes any visual intrusions
Camp Pahaquarra		Not Eligible	Distance/topo/vegetation precludes any visual intrusions
Camp Weygadt		Not Eligible	Distance/topo/vegetation precludes any visual intrusions
Hidden Lake Lodge		Not Eligible	Distance/topo/vegetation precludes any visual intrusions
Decker Ferry House		National Register of Historic Places as part of Old Mine Road Historic District, CLI	Distance/topo/vegetation precludes any visual intrusions
Flatbrookville Bridge		Not Eligible	Distance/topo/vegetation precludes any visual intrusions
Fort Hynshaw		Potentially eligible for the National Register of Historic Places	Distance/topo/vegetation precludes any visual intrusions

Cultural Landscape Resource	Type of Impact	Documentation	Summary
Grube Cemetery		Undetermined	Distance/topo/vegetation precludes any visual intrusions
Jacob Shoemaker house		National Register of Historic Places and CLI	Distance/topo/vegetation precludes any visual intrusions
James Van Campen Farm		Eligible for the National Register of Historic Places	Distance/topo/vegetation precludes any visual intrusions
Abraham Van Campen III Barn		HABS, Millbrook Village CLI, moved in 1974	Distance/topo/vegetation precludes any visual intrusions
E.L. Garris house and barn		National Register of Historic Places as part of the Old Mine Road Historic District, Millbrook Village CLI	Distance/topo/vegetation precludes any visual intrusions
Garris Mill site		Millbrook Village CLI	Distance/topo/vegetation precludes any visual intrusions
G. Trauger House and Barn		National Register of Historic Places as part of the Old Mine Road Historic District, Millbrook Village CLI	Distance/topo/vegetation precludes any visual intrusions
Minard-Hamilton Farmstead		Not Eligible	Distance/topo/vegetation precludes any visual intrusions
Otto Nehland House		Potentially eligible for the National Register of Historic Places	Distance/topo/vegetation precludes any visual intrusions
Overfield Cemetery		Undetermined	Distance/topo/vegetation precludes any visual intrusions
Pennsylvania Subdistrict		Not Eligible	Distance/topo/vegetation precludes any visual intrusions
Totts Gap Farm		Eligible for the National Register of Historic Places and CLI	Distance/topo/vegetation precludes any visual intrusions
Totts Gap Road		Eligible for the National Register of Historic Places	Distance/topo/vegetation precludes any visual intrusions
Stone Spring Farm		Eligible for the National Register of Historic Places	Distance/topo/vegetation precludes any visual intrusions
Van Auken Cemetery		Undetermined	Distance/topo/vegetation precludes any visual intrusions
Van Campen Sawmill site		Eligible for the National Register of Historic Places	Distance/topo/vegetation precludes any visual intrusions

Cultural Landscape Resource	Type of Impact	Documentation	Summary
Appalachian Trail	Physical and Visual	Eligible for the National Register of Historic Places	Alternative crosses the resource Eligibility criteria threatened: location, setting, feel, design
Camp Weygadt		Not Eligible	Distance/topo precludes any visual intrusions. No integrity issues
Laurel Falls Schoolhouse		CLI	Distance/topo precludes any visual intrusions.
Emory Pipher Quarry		Not Eligible	Distance/topo precludes any visual intrusions. No integrity issues
Newcomb House		Eligible for the National Register of Historic Places	Distance/topo precludes any visual intrusions.
River Road (PA) Shawnee to Decker's Ferry		Potentially eligible for the National Register of Historic Places	Distance/topo precludes any visual intrusions.
River Road System (NJ): Old Mine Road between the southern park boundary and its intersection with Pompey Ridge Road		National Register of Historic Places, and CLI	No crossing. Distance/topo and vegetation preclude any visual intrusions
Munch-Cyr Farm	Visual	Eligible for the National Register of Historic Places and CLI	Seasonal visual intrusion possible, topography and vegetation screen the resource.
New York & Delaware River Slate Company		Eligible for the National Register	Distance/topo and vegetation precludes any visual intrusions.
Slateford Farm	Visual	Eligible for the National Register of Historic Places and CLI	Seasonal visual intrusion possible, topography and vegetation screen the resource.
Totts Gap Farm	Visual	CLI	Physical proximity to the alternative corridor Eligibility criteria threatened: setting, location, design, feeling
Totts Gap Road	Physical and Visual	Retains landscape character defining features, views, integrity of location and setting, former Indian trail	Alternative crosses the resource Eligibility criteria threatened: location, setting, feel, views

TABLE J-4: SUMMARY OF CULTURAL LANDSCAPE IMPACTS UNDER ALTERNATIVES 4 AND 5

Cultural Landscape Resource	Type of Impact	Documentation	Summary
Delaware Water Gap Slate Company Quarry and Building Sites Historic District	Visual	Eligible for the National Register of Historic Places	Seasonal visual intrusion possible, topography and vegetation screen the resource.
McManus House		Eligible for the National Register of Historic Places	Distance/topo and vegetation precludes any visual intrusions.
John Stark Michael Farm		National Register of Historic Places	Distance/topo and vegetation precludes any visual intrusions.
Trieble-Rouch House		Potentially eligible for the National Register of Historic Places, HABS	Distance/topo and vegetation precludes any visual intrusions.
Smithfield Beach		Potentially eligible for the National Register of Historic Places	Distance/topo and vegetation precludes any visual intrusions.



Appendix K

Visual Simulations

APPENDIX K: VISUAL SIMULATIONS



FIGURE 2-1, EXISTING: FERNWOOD RESORT, PA HWY 209



FIGURE 2-1, PROPOSED



FIGURE 2-2, EXISTING: JOSEPH M. MCDADE RECREATIONAL TRAIL, NEAR SCHOONOVER HOUSE



FIGURE 2-2, PROPOSED



FIGURE 2-3, EXISTING: MDSR AT ALTERNATIVE 2 CROSSING



FIGURE 2-3, PROPOSED




FIGURE 2-4, EXISTING: HAMILTON RIVER CAMPSITES




FIGURE 2-4, PROPOSED



FIGURE 2-5, EXISTING: PIONEER TRAIL



FIGURE 2-5, PROPOSED



FIGURE 2-6, EXISTING: HAMILTON RIDGE TRAIL



FIGURE 2-6, PROPOSED



FIGURE 2-7, EXISTING: OLD MINE ROAD AT ALTERNATIVE 2 CROSSING



FIGURE 2-7, PROPOSED



FIGURE 2-8, EXISTING: WATERGATE RECREATION SITE



FIGURE 2-8, PROPOSED



FIGURE 2-8, MITIGATION: CONCEPTUAL MITIGATION MEASURES AT WATERGATE RECREATION SITE



FIGURE 2-9, EXISTING: VAN CAMPENS GLEN TRAIL



FIGURE 2-9, PROPOSED



FIGURE 2-10, EXISTING: MILLBROOK VILLAGE



FIGURE 2-10, PROPOSED



FIGURE 2-11, EXISTING: APPA AT ALTERNATIVE 2 CROSSING



FIGURE 2-11, PROPOSED



FIGURE 2B-1, EXISTING: FERNWOOD RESORT, PA Hwy 209



FIGURE 2B-1, PROPOSED: FERNWOOD RESORT, PA HWY 209



FIGURE 2B-2, EXISTING: JOSEPH M. MCDADE RECREATIONAL TRAIL, NEAR SCHOONOVER HOUSE



FIGURE 2B-2, PROPOSED



FIGURE 2B-3, EXISTING: MDSR AT ALTERNATIVE 2B CROSSING



FIGURE 2B-3, PROPOSED




FIGURE 2B-4, EXISTING: HAMILTON RIVER CAMPSITES




FIGURE 2B-4, PROPOSED



FIGURE 2B-5, EXISTING: PIONEER TRAIL



FIGURE 2B-5, PROPOSED



FIGURE 2B-6, EXISTING: HAMILTON RIDGE TRAIL



FIGURE 2B-6, PROPOSED



FIGURE 2B-7, EXISTING: OLD MINE ROAD AT ALTERNATIVE 2 CROSSING



FIGURE 2B-7, PROPOSED



FIGURE 2B-8, EXISTING: WATERGATE RECREATION SITE



FIGURE 2B-8, PROPOSED



FIGURE 2B-9, EXISTING: VAN CAMPENS GLEN TRAIL



FIGURE 2B-9, PROPOSED



FIGURE 2B-10, EXISTING: MILLBROOK VILLAGE



FIGURE 2B-10, PROPOSED



FIGURE 2B-11, EXISTING: APPA AT ALTERNATIVE 2 CROSSING



FIGURE 2B-11, PROPOSED



FIGURE 3-1, EXISTING: HIDDEN LAKE DAM



FIGURE 3-1, PROPOSED



FIGURE 3-2, EXISTING: SMITHFIELD BEACH



FIGURE 3-2, PROPOSED



FIGURE 3-3, EXISTING: RIVER ROAD, NEAR ALTERNATIVE 3



FIGURE 3-3, PROPOSED



FIGURE 3-4, EXISTING: MCDADE TRAIL



FIGURE 3-4A, PROPOSED, REPRESENTATIVE OF MIGRATORY BIRD DIVERTER DEVICES (SPIRAL WIRE) ON THE 500-KV CONDUCTORS. APLIC-APPROVED BIRD DIVERTER DEVICES OF SOME TYPE WOULD BE REQUIRED WHERE ANY ALTERNATIVE ALIGNMENT CROSSES MDSR AND KITTATINNY RIDGE.



FIGURE 3-4B, PROPOSED. REPRESENTATIVE OF MIGRATORY BIRD DIVERTER DEVICES (MARKER BALLS) ON THE 500-KV CONDUCTORS. APLIC-APPROVED BIRD DIVERTER DEVICES OF SOME TYPE WOULD BE REQUIRED WHERE AN ALIGNMENT CROSSES MDSR AND KITTATINNY RIDGE.



FIGURE 3-5, EXISTING: OLD MINE ROAD, AT ALTERNATIVE 3 CROSSING



FIGURE 3-5, PROPOSED




FIGURE 3-6, EXISTING: WALTER'S TRACT RIVER CAMPSITES



FIGURE 3-6, PROPOSED



FIGURE 3-7, EXISTING: HIALEAH PICNIC AREA (FROM THE EXIT ROAD)



FIGURE 3-7, PROPOSED



FIGURE 3-8, EXISTING: HIALEAH AIR PARK



FIGURE 3-8, PROPOSED



FIGURE 3-9, EXISTING: MDSR AT ALTERNATIVE 3 CROSSING



FIGURE 3-9, PROPOSED



FIGURE 3-10, EXISTING: SHAWNEE RESORT BEACH



FIGURE 3-10, PROPOSED



FIGURE 3-11, EXISTING: TURTLE BEACH



FIGURE 3-11, PROPOSED



FIGURE 3-12, EXISTING: APPA, FUTURE RELOCATION SECTION



FIGURE 3-12, PROPOSED



FIGURE 3-13, EXISTING: APPA AT ALTERNATIVE 3 CROSSING



FIGURE 3-13A, PROPOSED REPRESENTATIVE OF MIGRATORY BIRD DIVERTER DEVICES (SPIRAL WIRE) ON THE 500-KV CONDUCTORS. APLIC-APPROVED BIRD DIVERTER DEVICES OF SOME TYPE WOULD BE REQUIRED WHERE ANY ALTERNATIVE ALIGNMENT CROSSES MDSR AND KITTATINNY RIDGE.



FIGURE 3-13B, PROPOSED REPRESENTATIVE OF MIGRATORY BIRD DIVERTER DEVICES (MARKER BALLS) ON THE STATIC WIRE. APLIC-APPROVED BIRD DIVERTER DEVICES OF SOME TYPE WOULD BE REQUIRED WHERE ANY ALTERNATIVE ALIGNMENT CROSSES MDSR AND KITTATINNY RIDGE.



FIGURE 3-14, EXISTING: APPA AT RACCOON RIDGE



FIGURE 3-14, PROPOSED



FIGURE 3-15, EXISTING: APPA, VIEW OVERLOOKING LOWER YARDS CREEK RESERVOIR



FIGURE 3-15, PROPOSED



FIGURE 3-16, EXISTING: VISTA FROM RIDGE NEAR RATTLESNAKE SWAMP, NO. 1



FIGURE 3-16, PROPOSED




FIGURE 3-17, EXISTING: VISTA FROM RIDGE NEAR RATTLESNAKE SWAMP, NO. 2



FIGURE 3-17, PROPOSED



FIGURE 3-18, EXISTING: CATFISH FIRE TOWER



FIGURE 3-18, PROPOSED



FIGURE 4-1, EXISTING: MT. TAMMANY SUMMIT



FIGURE 4-1, PROPOSED



FIGURE 4-2, EXISTING: DELAWARE RIVER AT ALTERNATIVE 4/5 CROSSING



FIGURE 4-2, PROPOSED



FIGURE 4-3, EXISTING: KARAMAC TRAIL



FIGURE 4-3, PROPOSED



FIGURE 4-4, EXISTING: APPA AT ALTERNATIVE 4/5 CROSSING



FIGURE 4-4, PROPOSED



FIGURE 4-5, EXISTING: APPA AT LUNCH ROCKS



FIGURE 4-5, PROPOSED



FIGURE 4-6, EXISTING: APPA AT NELSON OVERLOOK



FIGURE 4-6, PROPOSED



As the nation's principal conservation agency, the Department of the Interior has responsibility for most of our nationally owned public lands and natural resources. This includes fostering wise use of our land and water resources, protecting our fish and wildlife, preserving the environmental and cultural values of our national parks and historic places, and providing for the enjoyment of life through outdoor recreation. The department assesses our energy and mineral resources and works to ensure that their development is in the best interests of all our people. The department also promotes the goals of the Take Pride in America campaign by encouraging stewardship and citizen responsibility for the public lands and promoting citizen participation in their care. The department also has a major responsibility for American Indian reservation communities and for people who live in island territories under U.S. administration.

(2011)

United States Department of the Interior · National Park Service