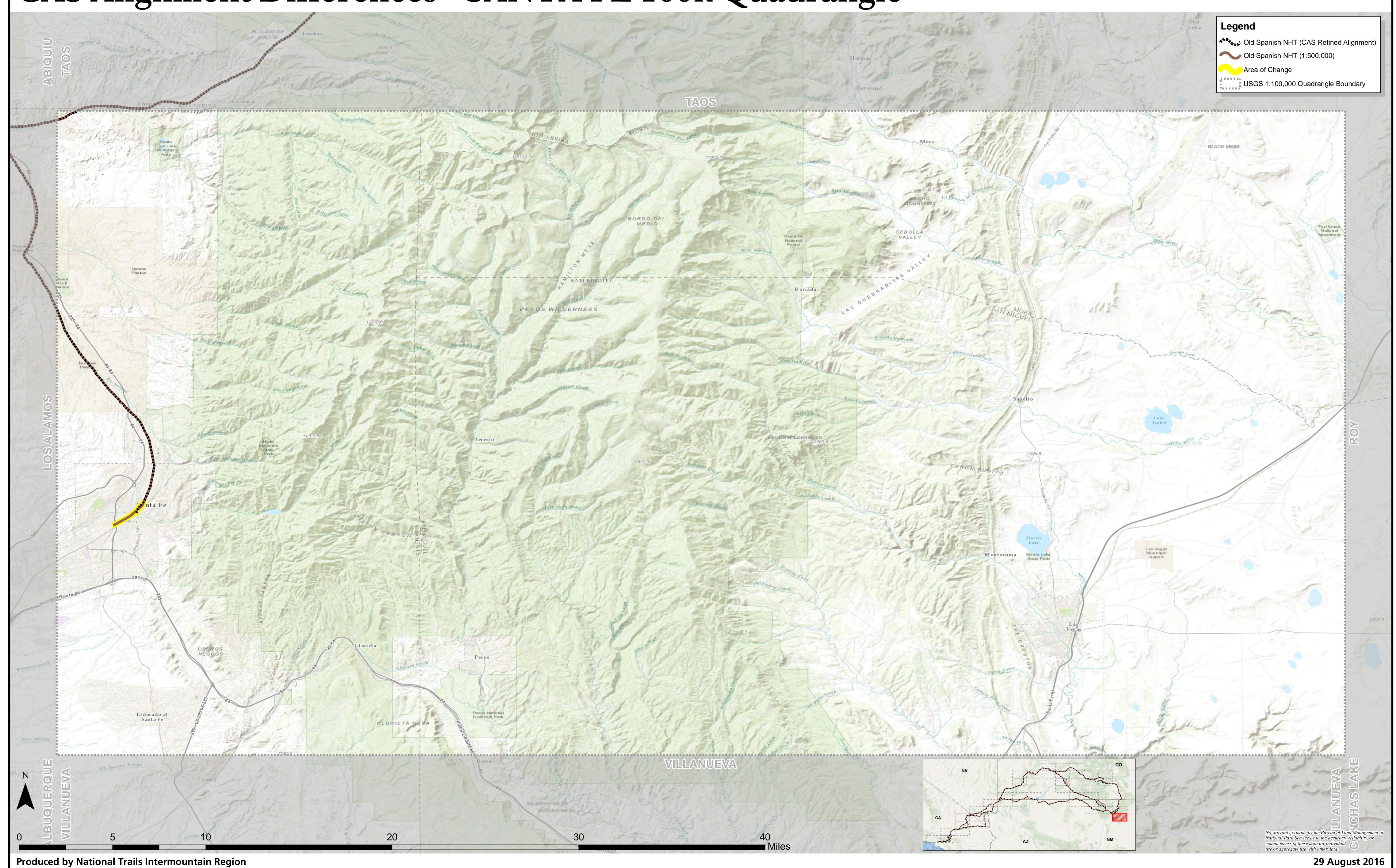


## CAS Alignment Differences - SANTA FE 100k Quadrangle

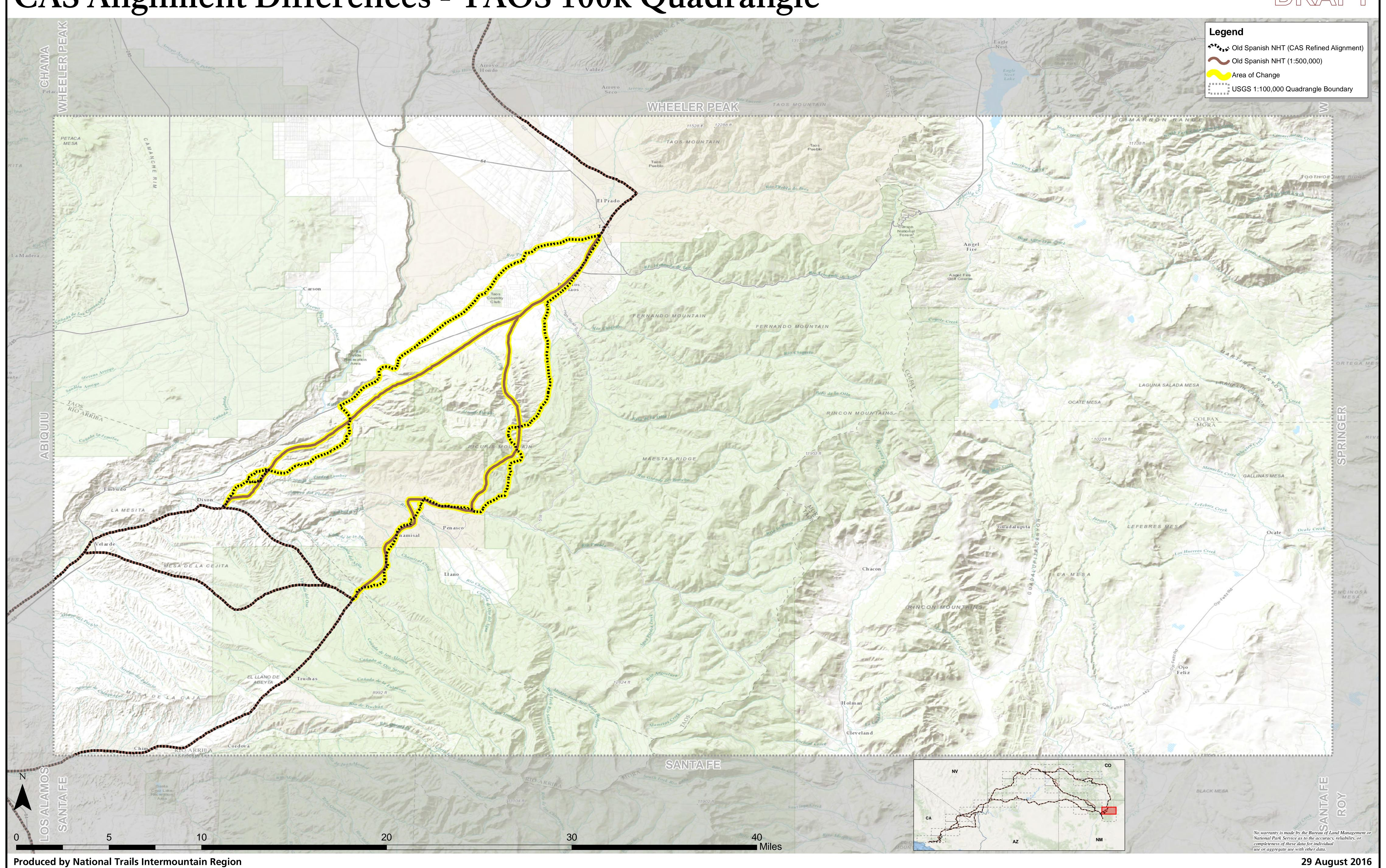






## CAS Alignment Differences - TAOS 100k Quadrangle

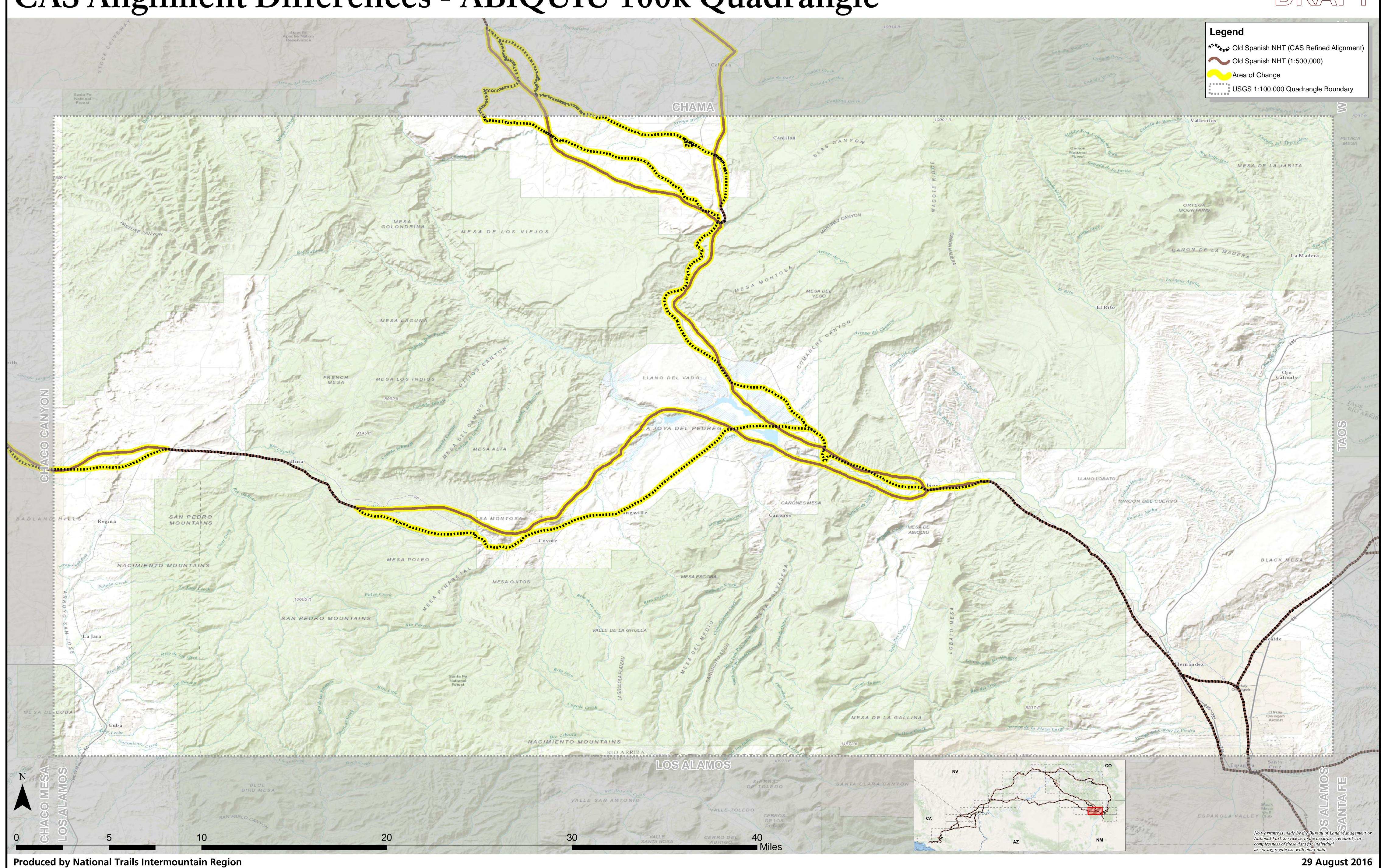






# CAS Alignment Differences - ABIQUIU 100k Quadrangle

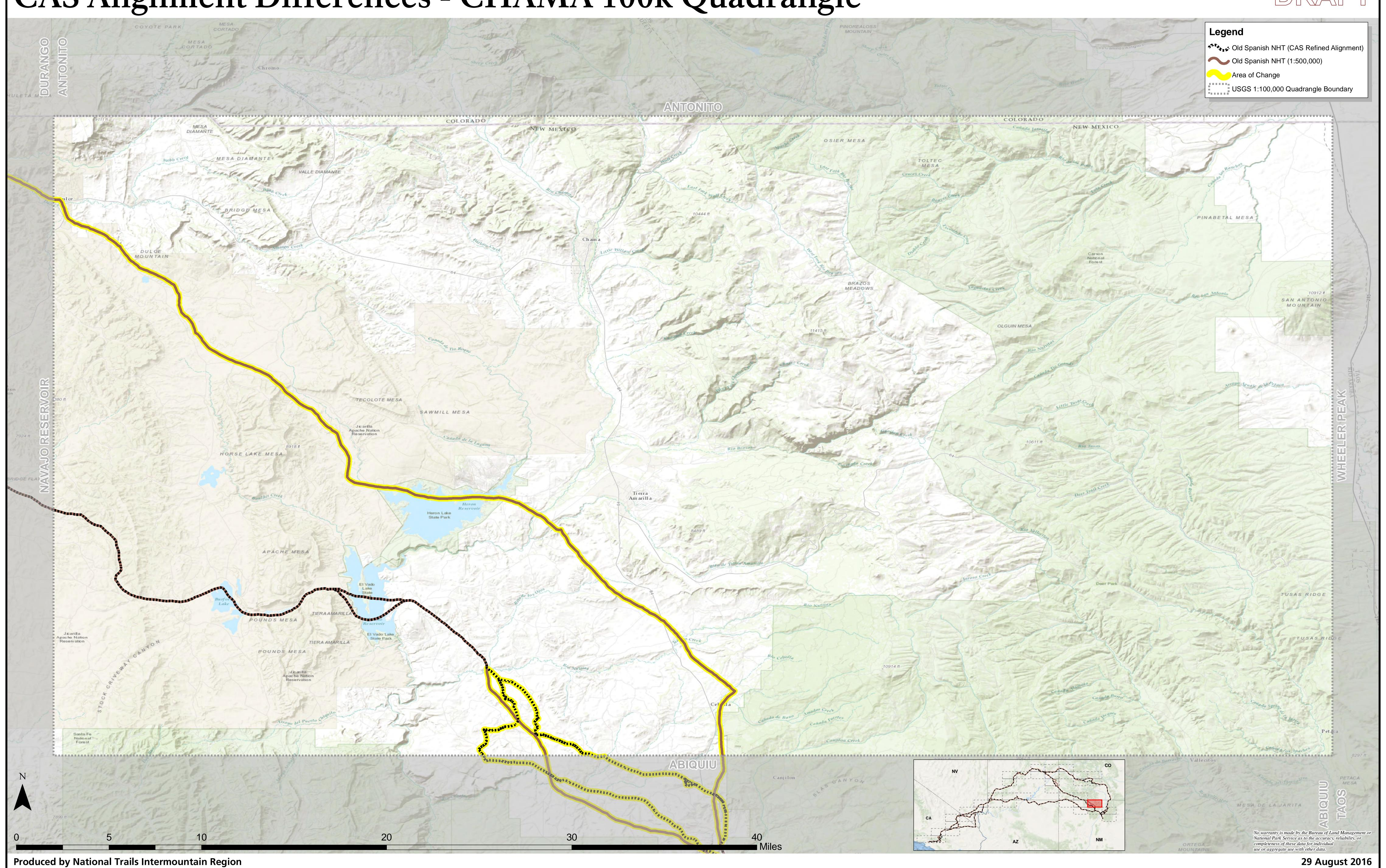






## CAS Alignment Differences - CHAMA 100k Quadrangle

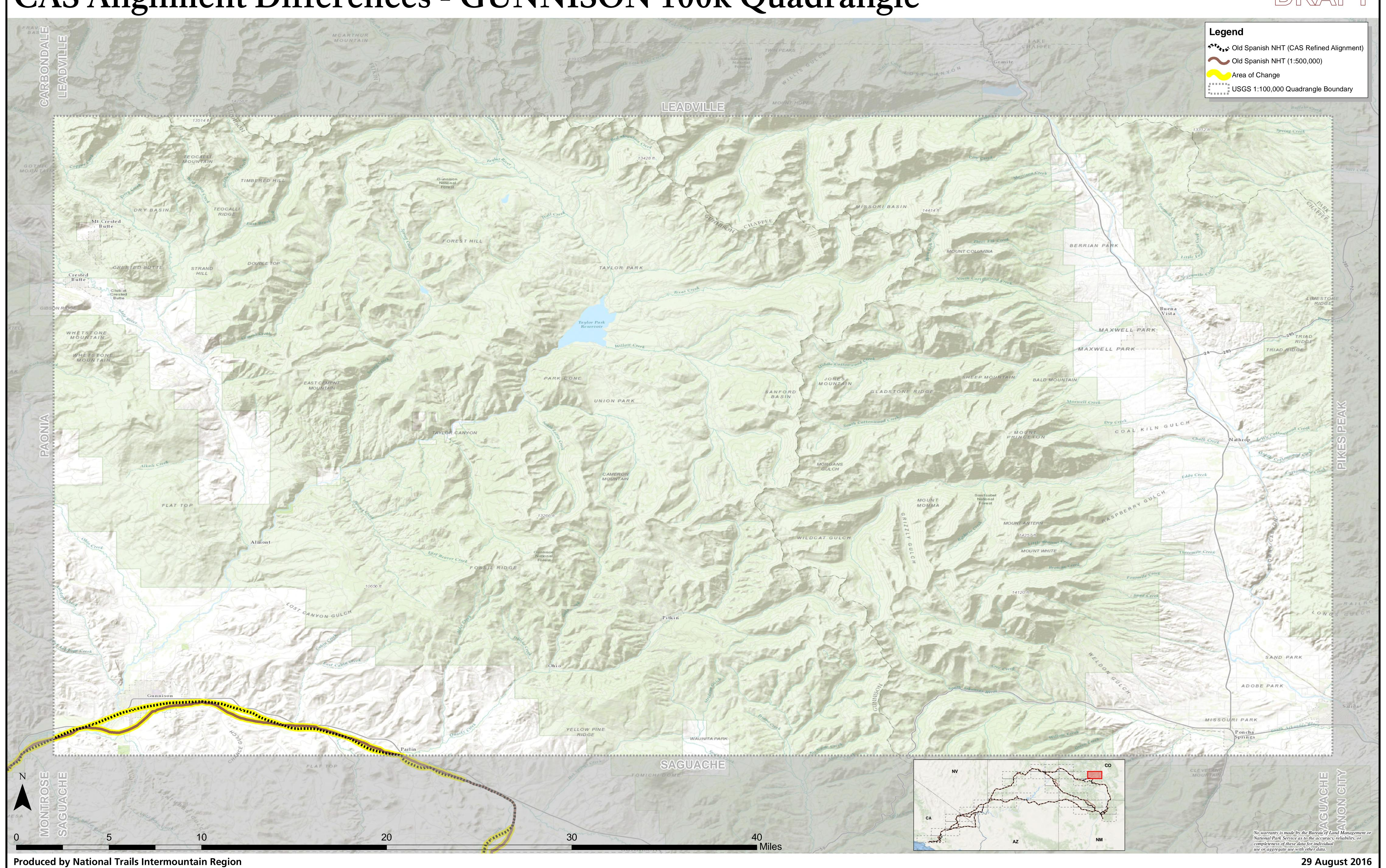






## CAS Alignment Differences - GUNNISON 100k Quadrangle

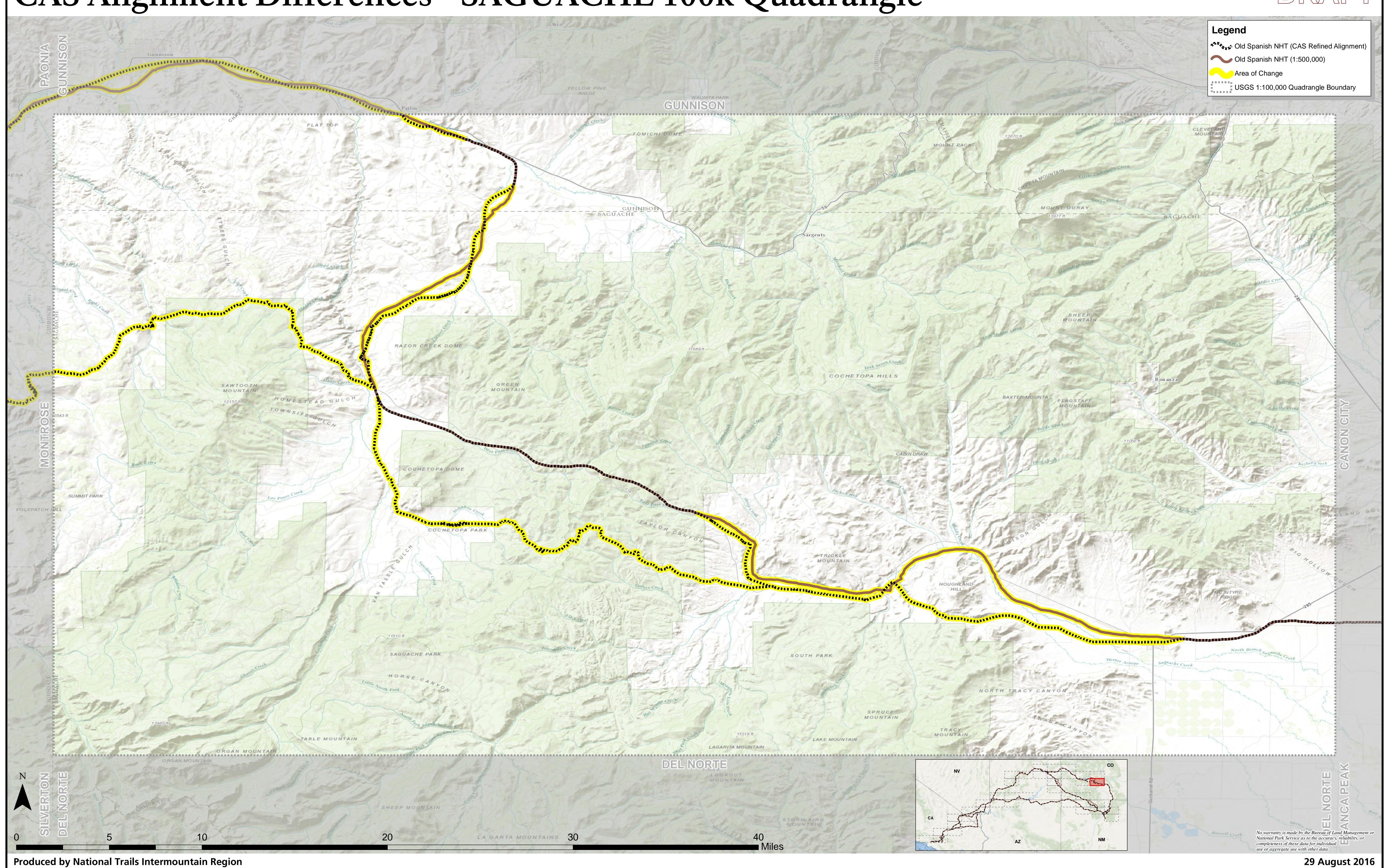






## CAS Alignment Differences - SAGUACHE 100k Quadrangle

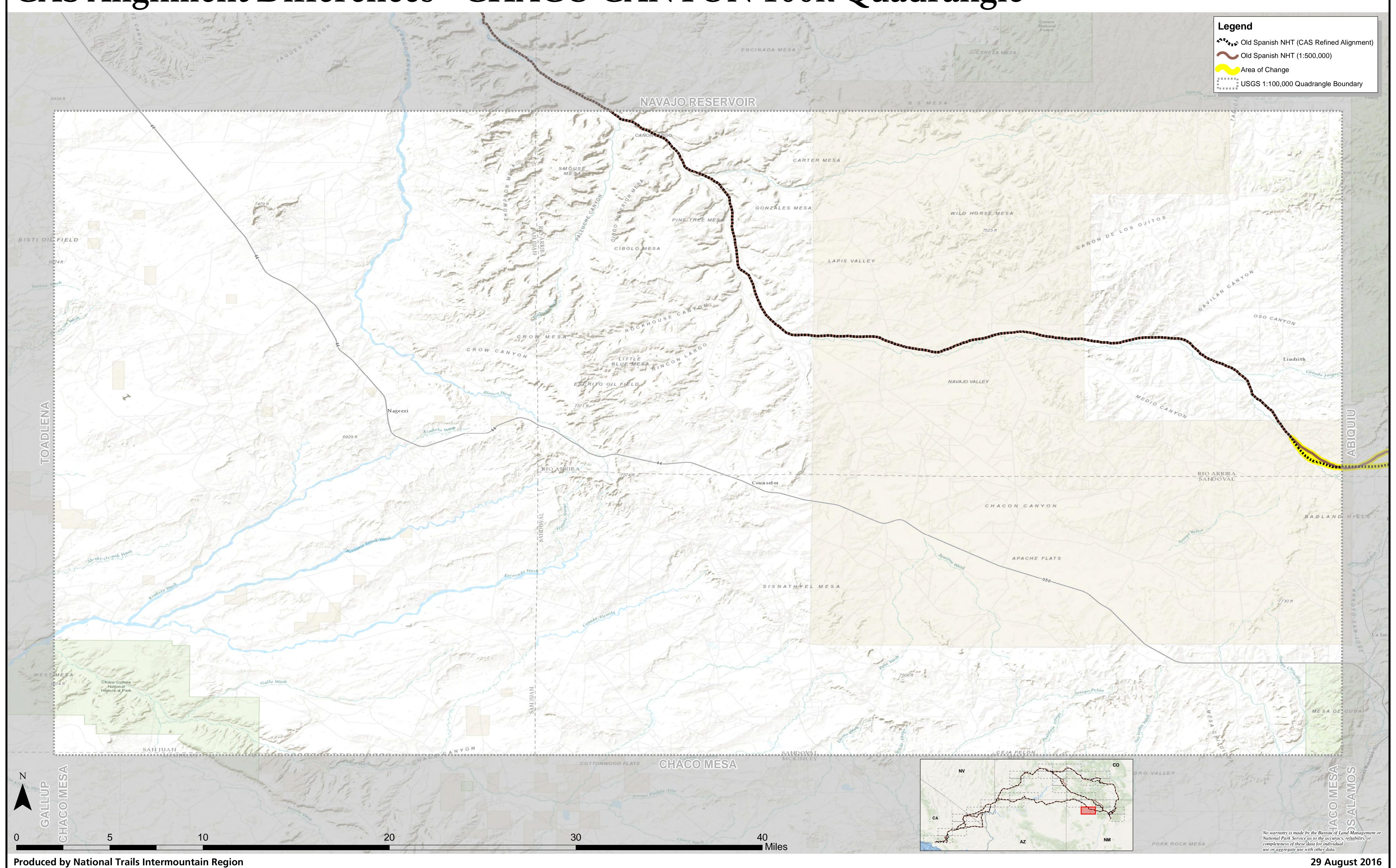






#### CAS Alignment Differences - CHACO CANYON 100k Quadrangle

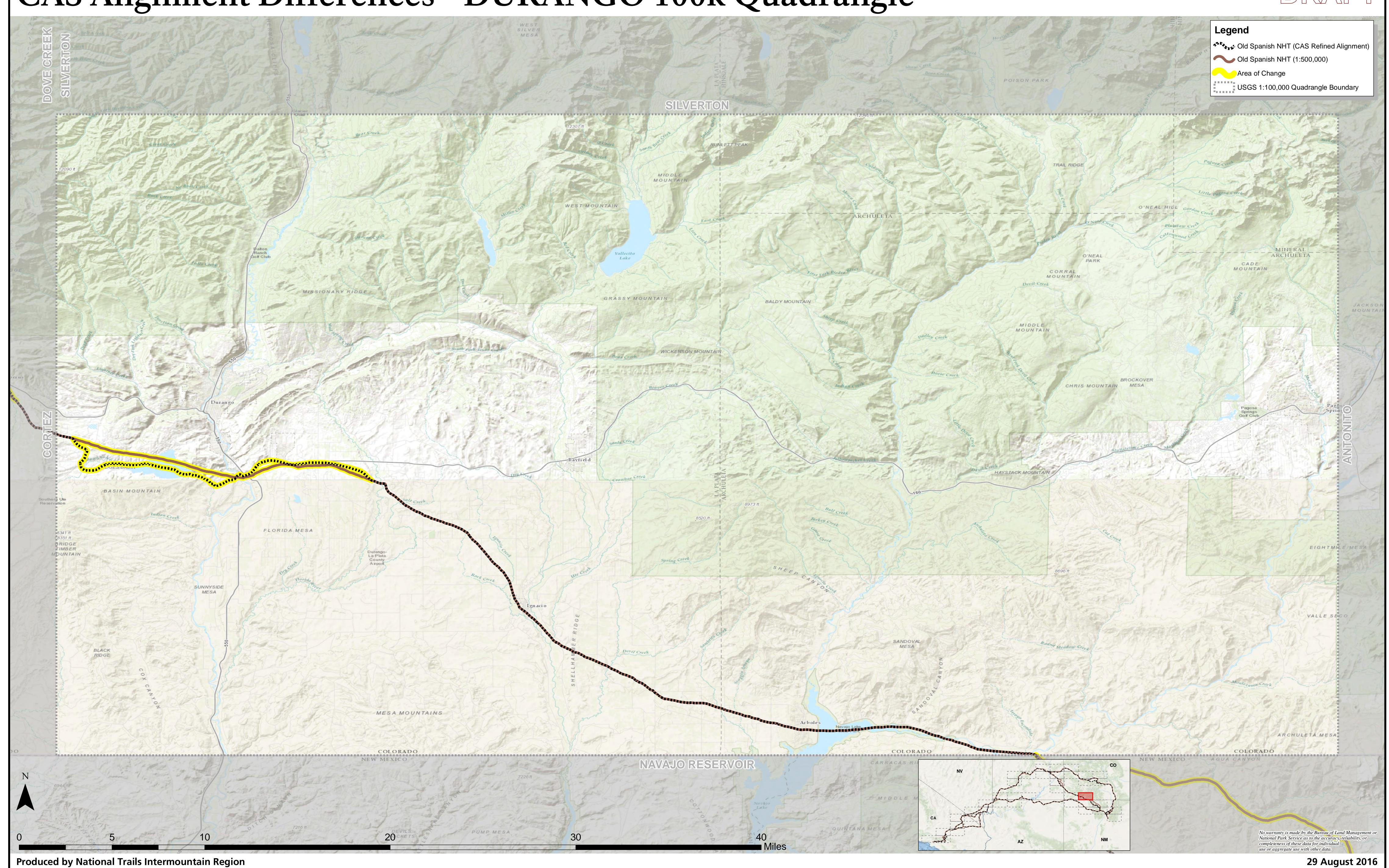






## CAS Alignment Differences - DURANGO 100k Quadrangle

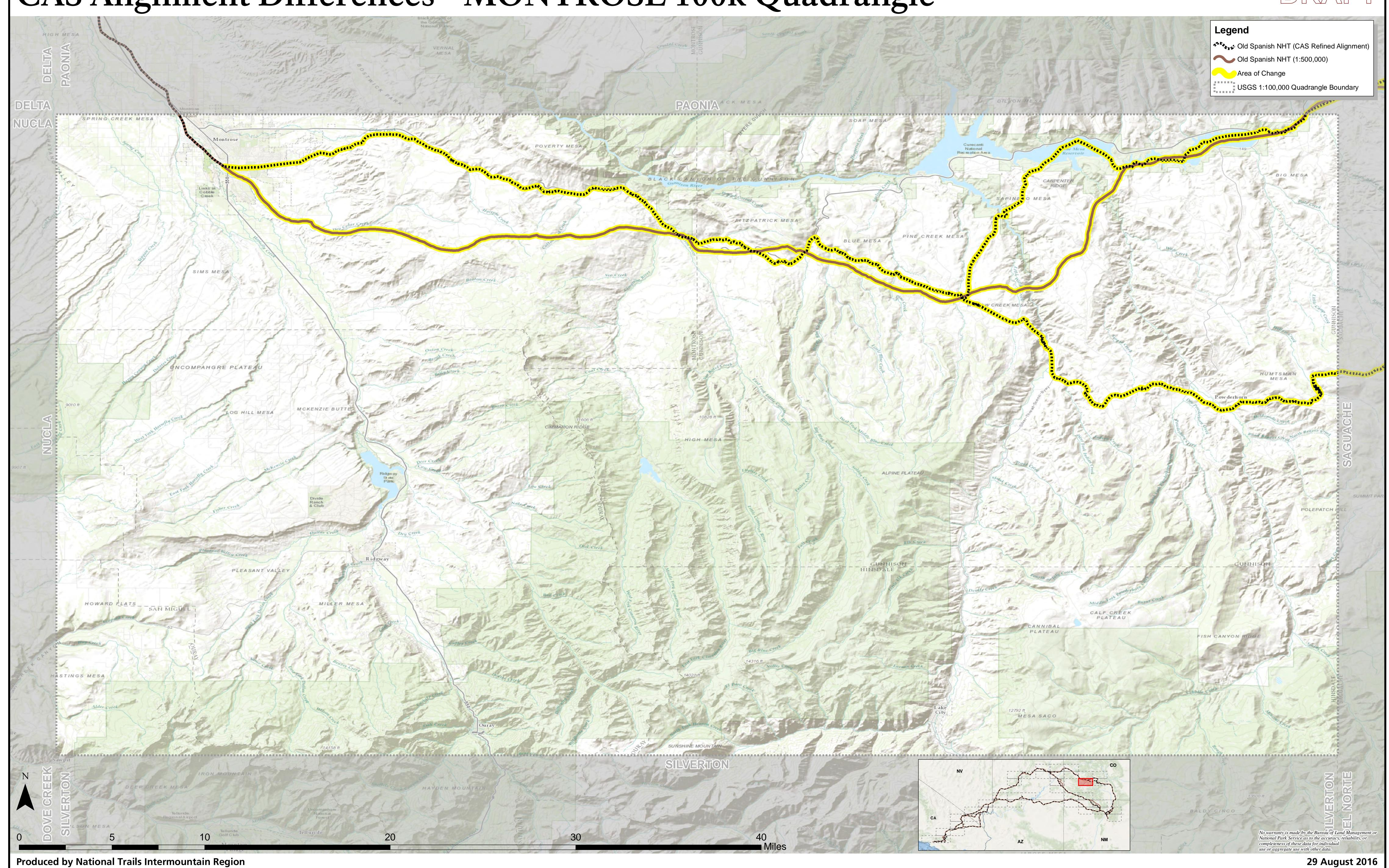






## CAS Alignment Differences - MONTROSE 100k Quadrangle

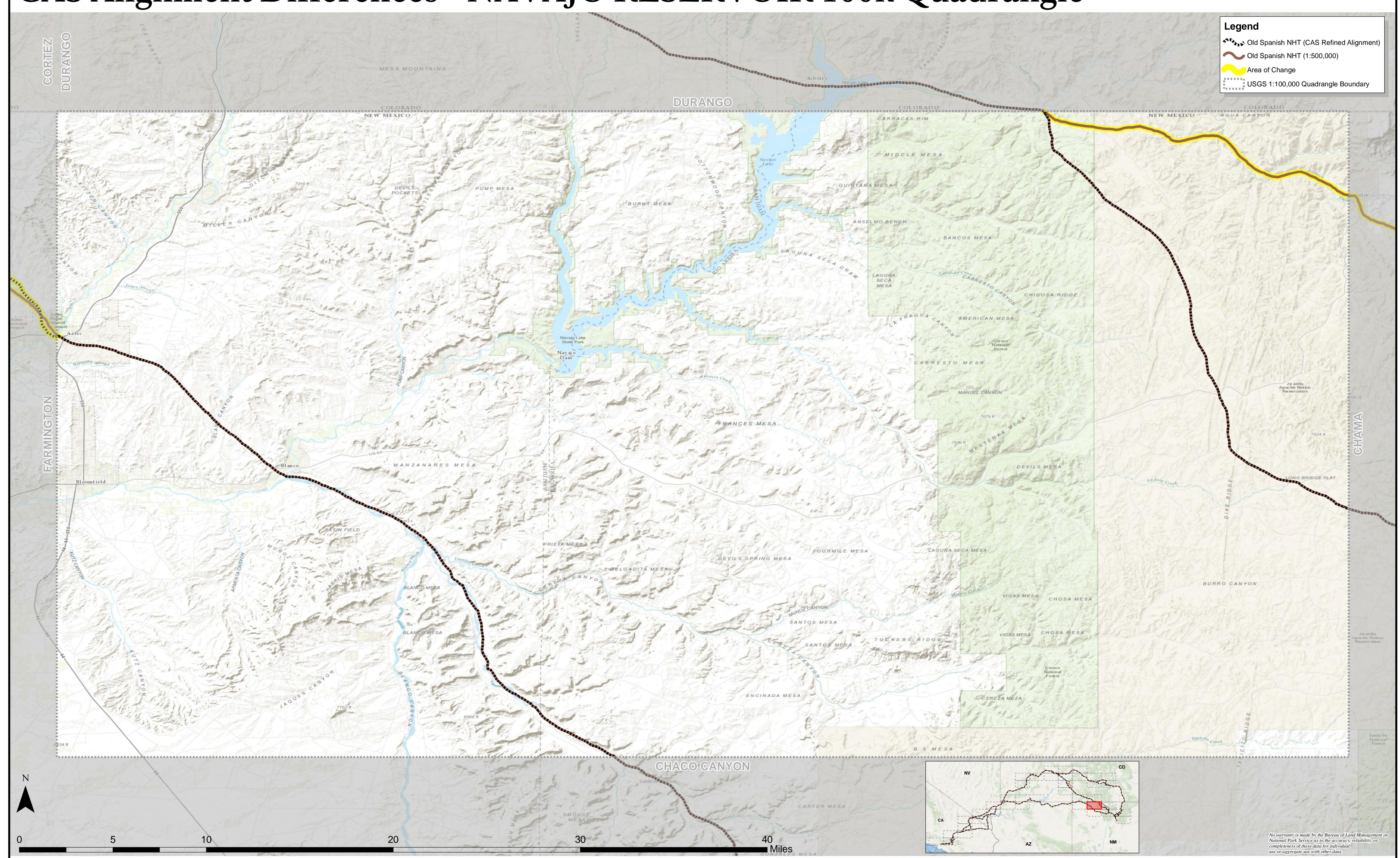






## CAS Alignment Differences - NAVAJO RESERVOIR 100k Quadrangle





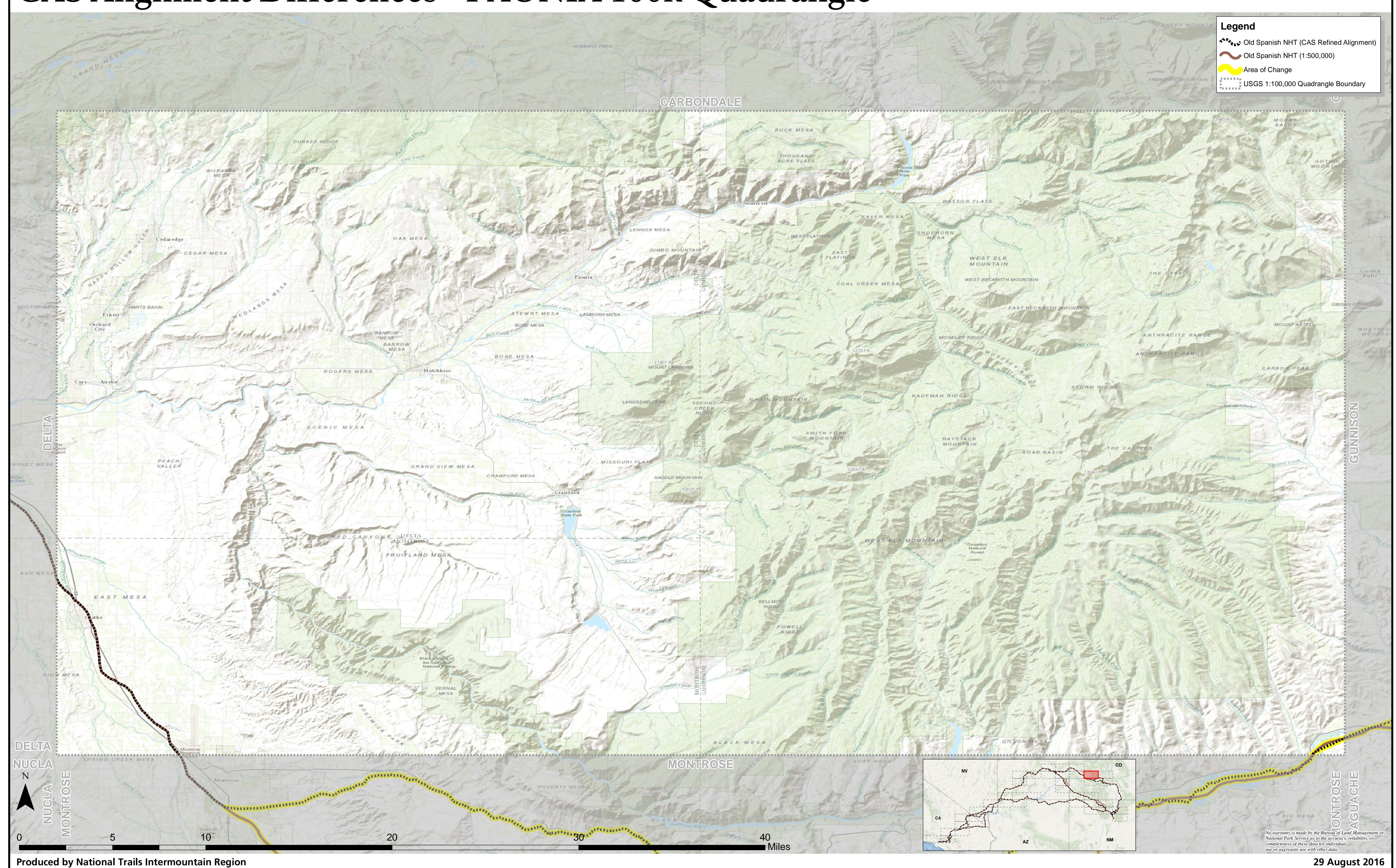
Produced by National Trails Intermountain Region

29 August 2016



### CAS Alignment Differences - PAONIA 100k Quadrangle

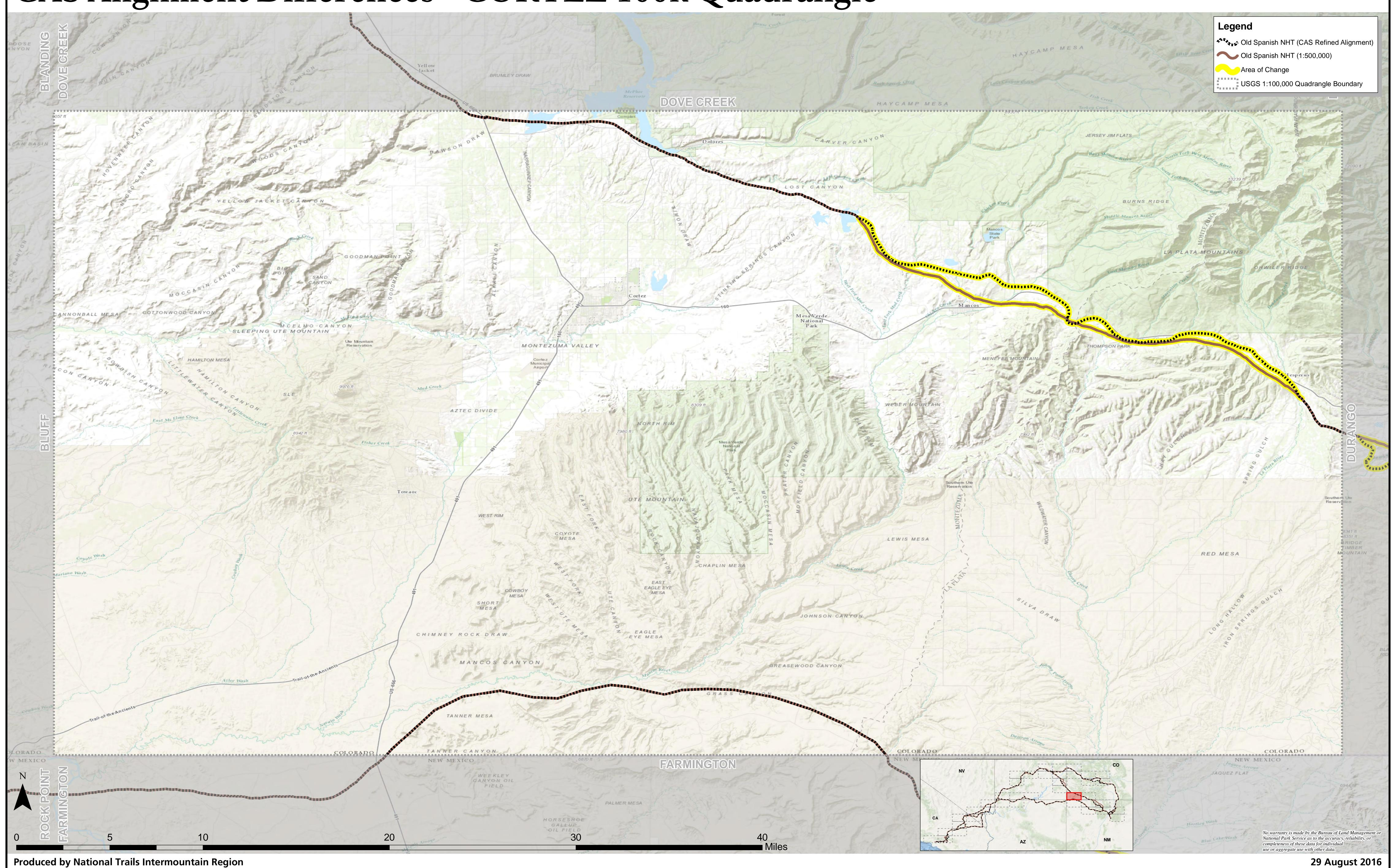






## CAS Alignment Differences - CORTEZ 100k Quadrangle

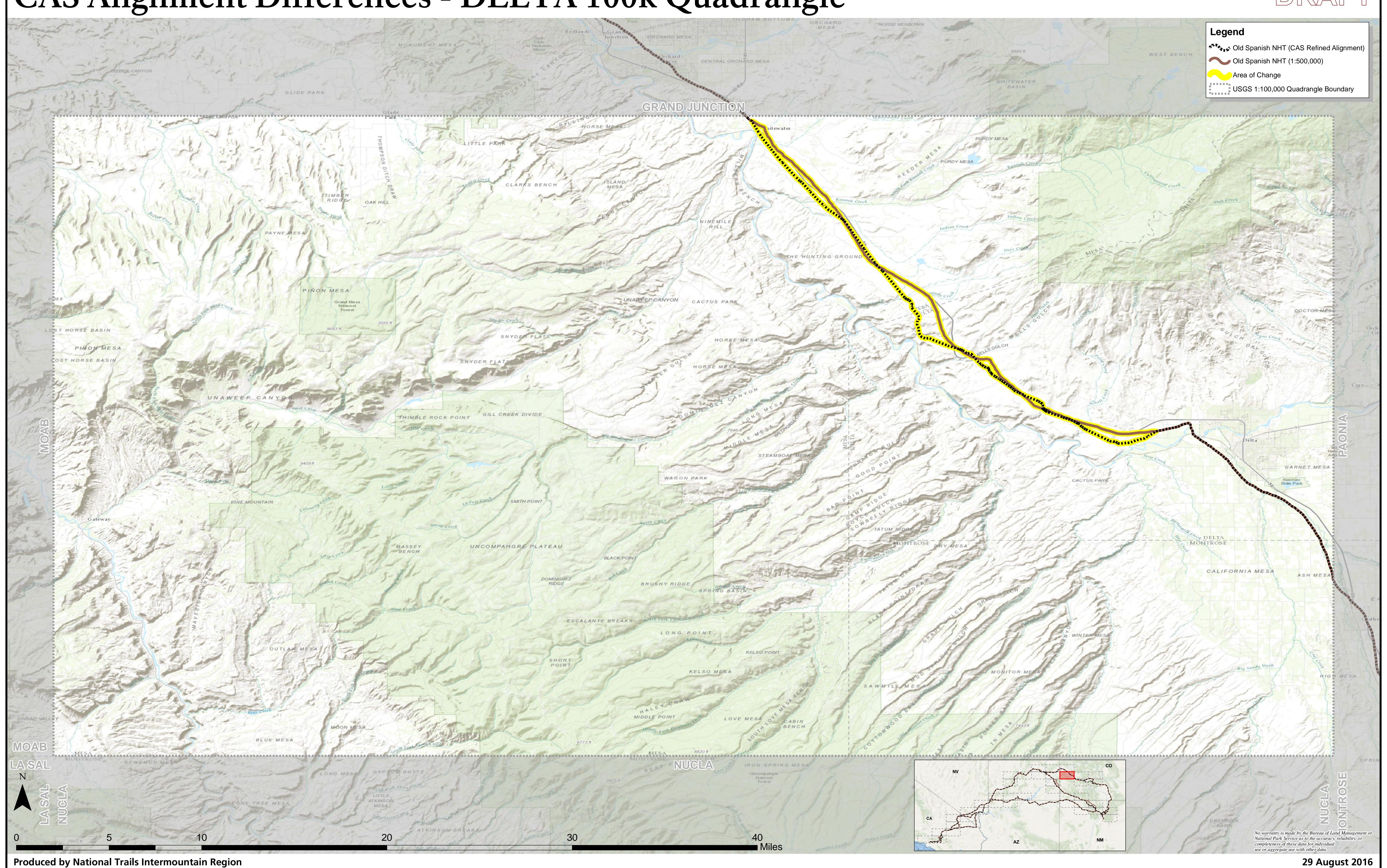






# CAS Alignment Differences - DELTA 100k Quadrangle

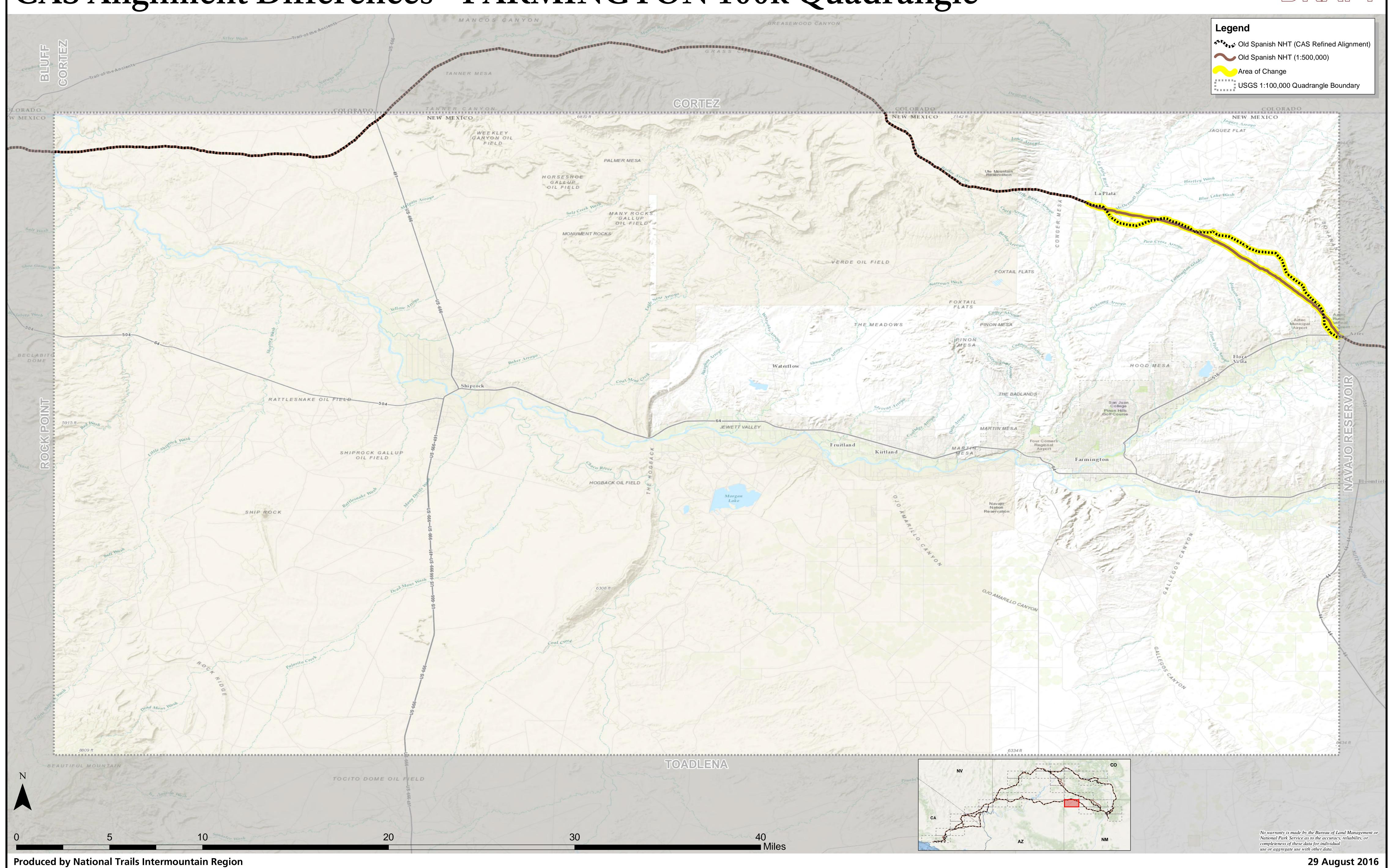






## CAS Alignment Differences - FARMINGTON 100k Quadrangle

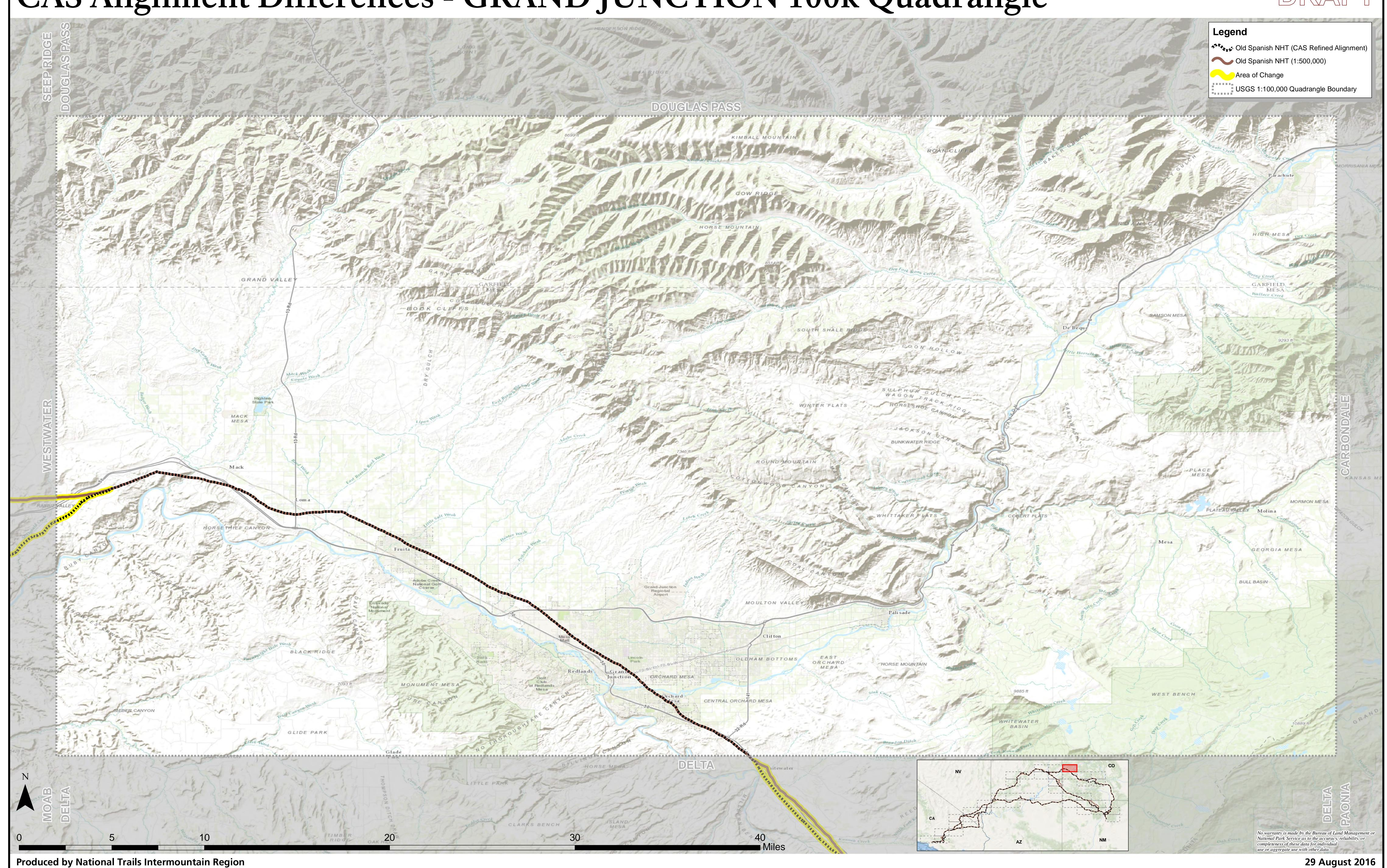






## CAS Alignment Differences - GRAND JUNCTION 100k Quadrangle

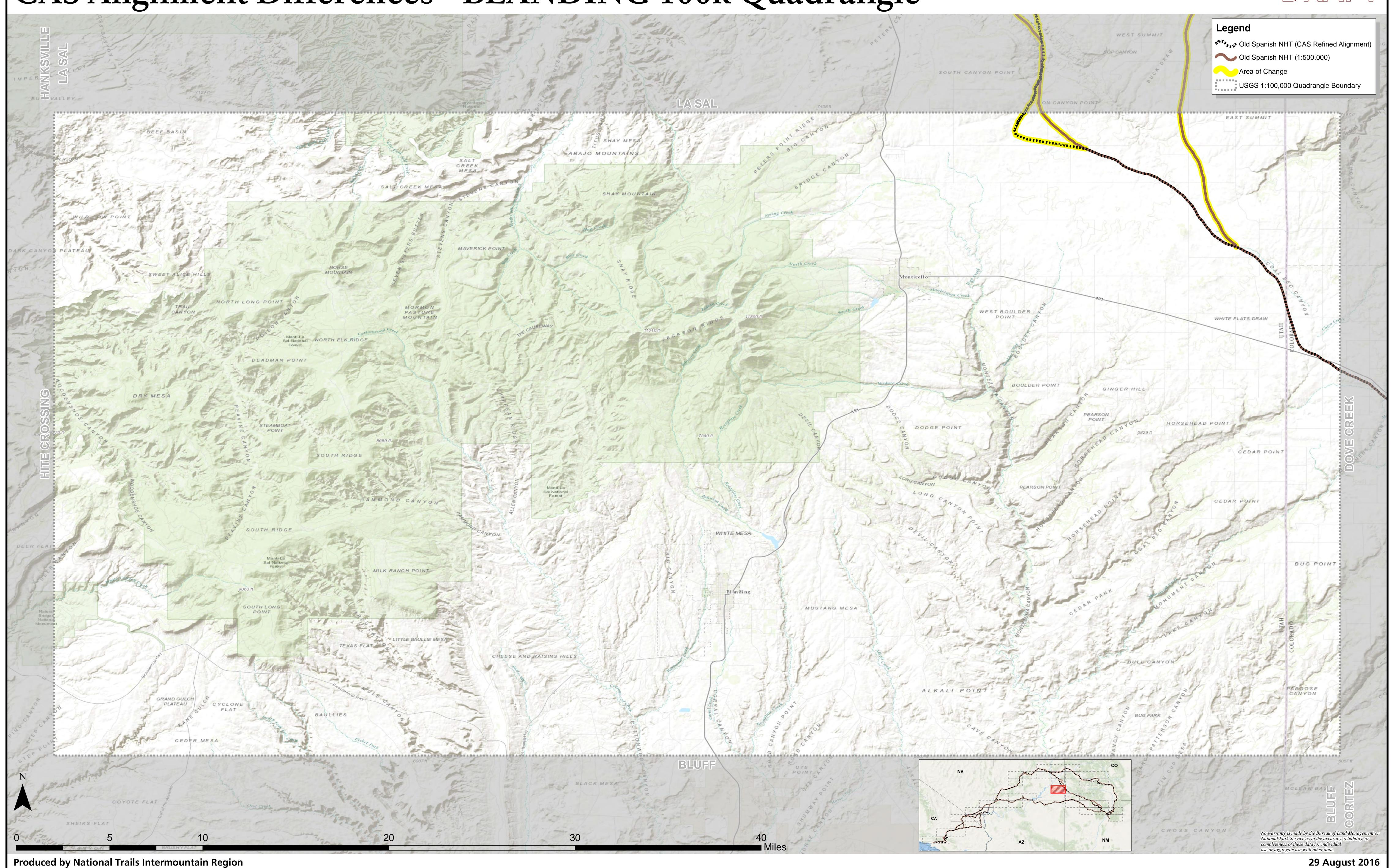






### CAS Alignment Differences - BLANDING 100k Quadrangle

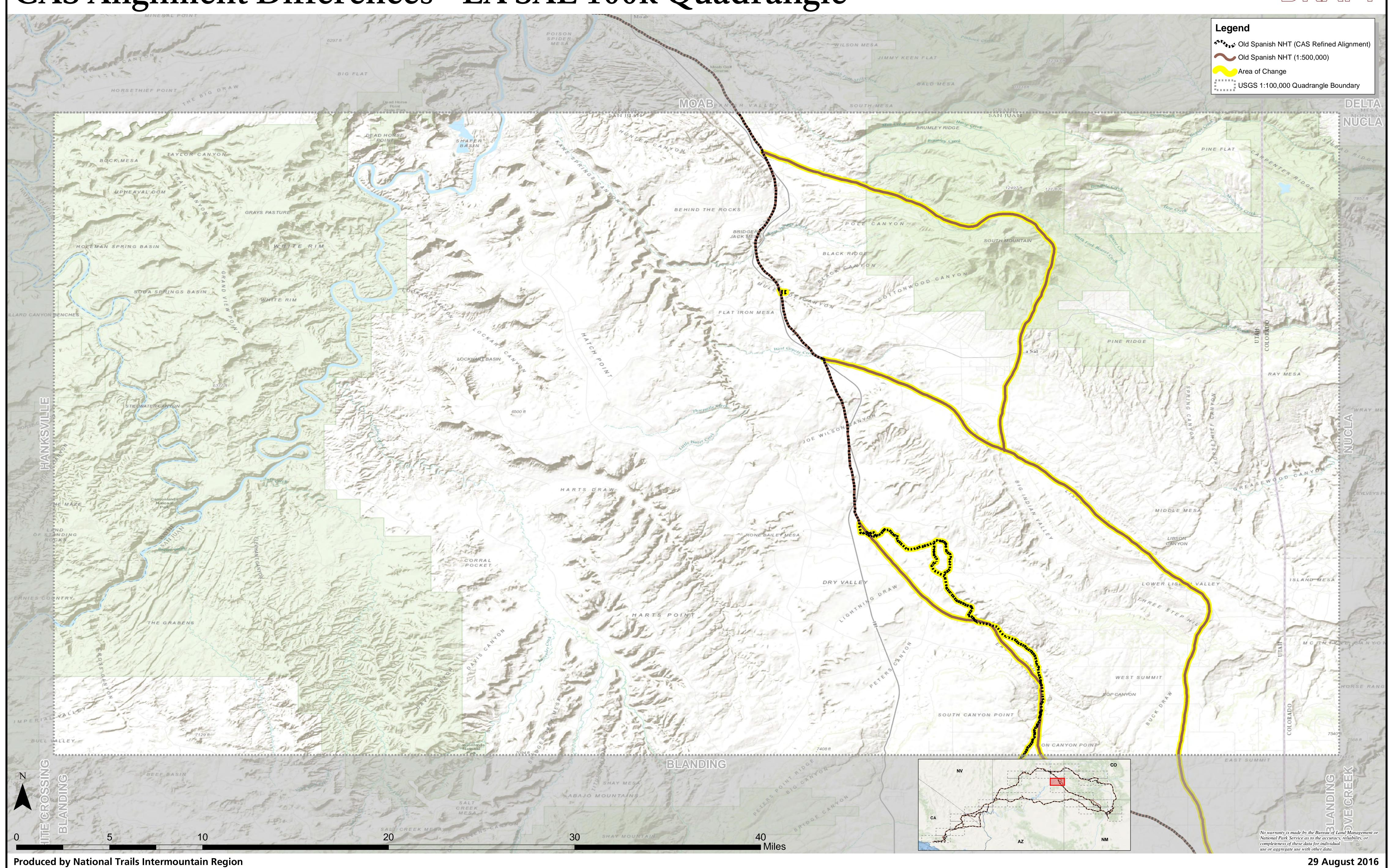






## CAS Alignment Differences - LA SAL 100k Quadrangle

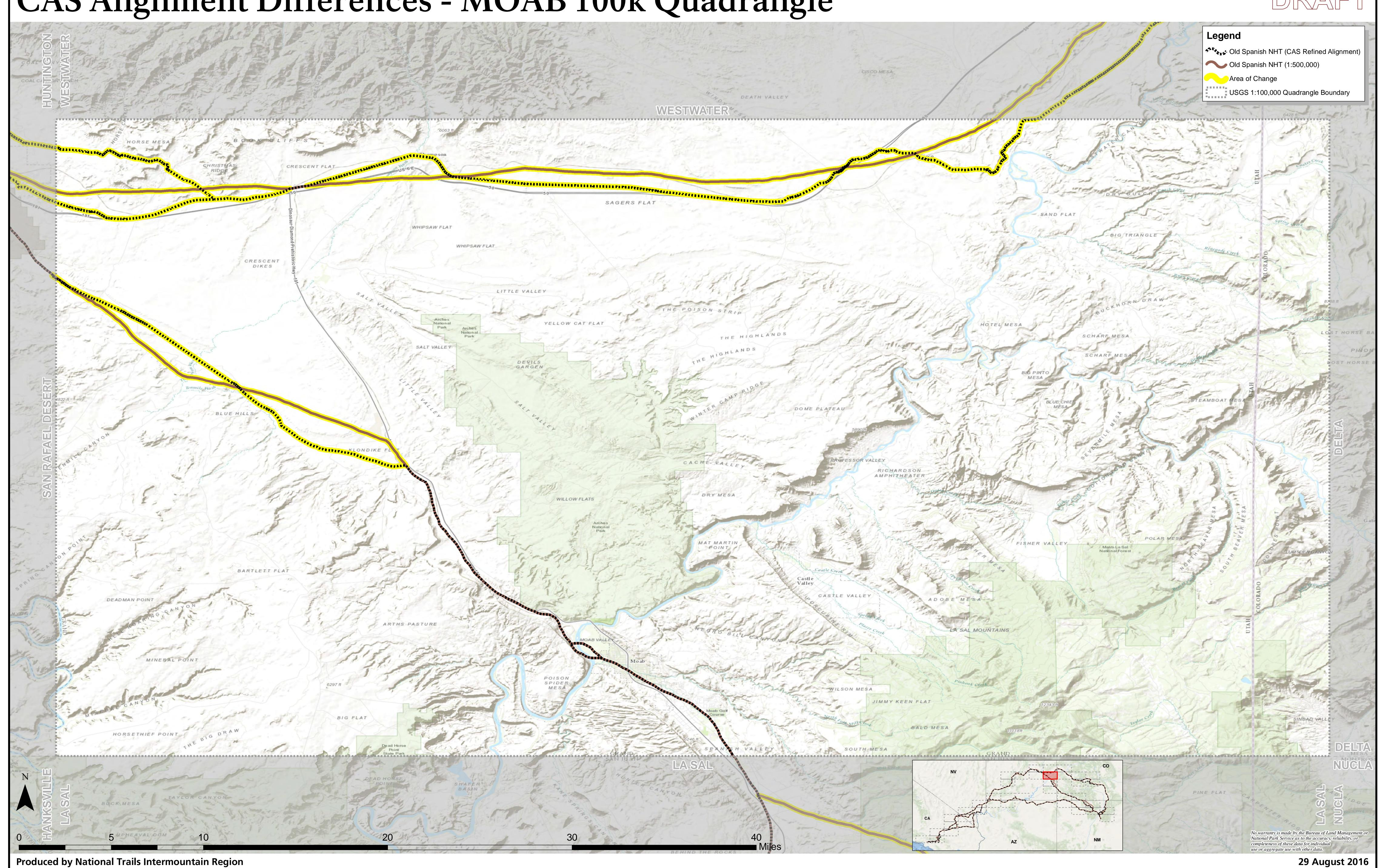






## CAS Alignment Differences - MOAB 100k Quadrangle

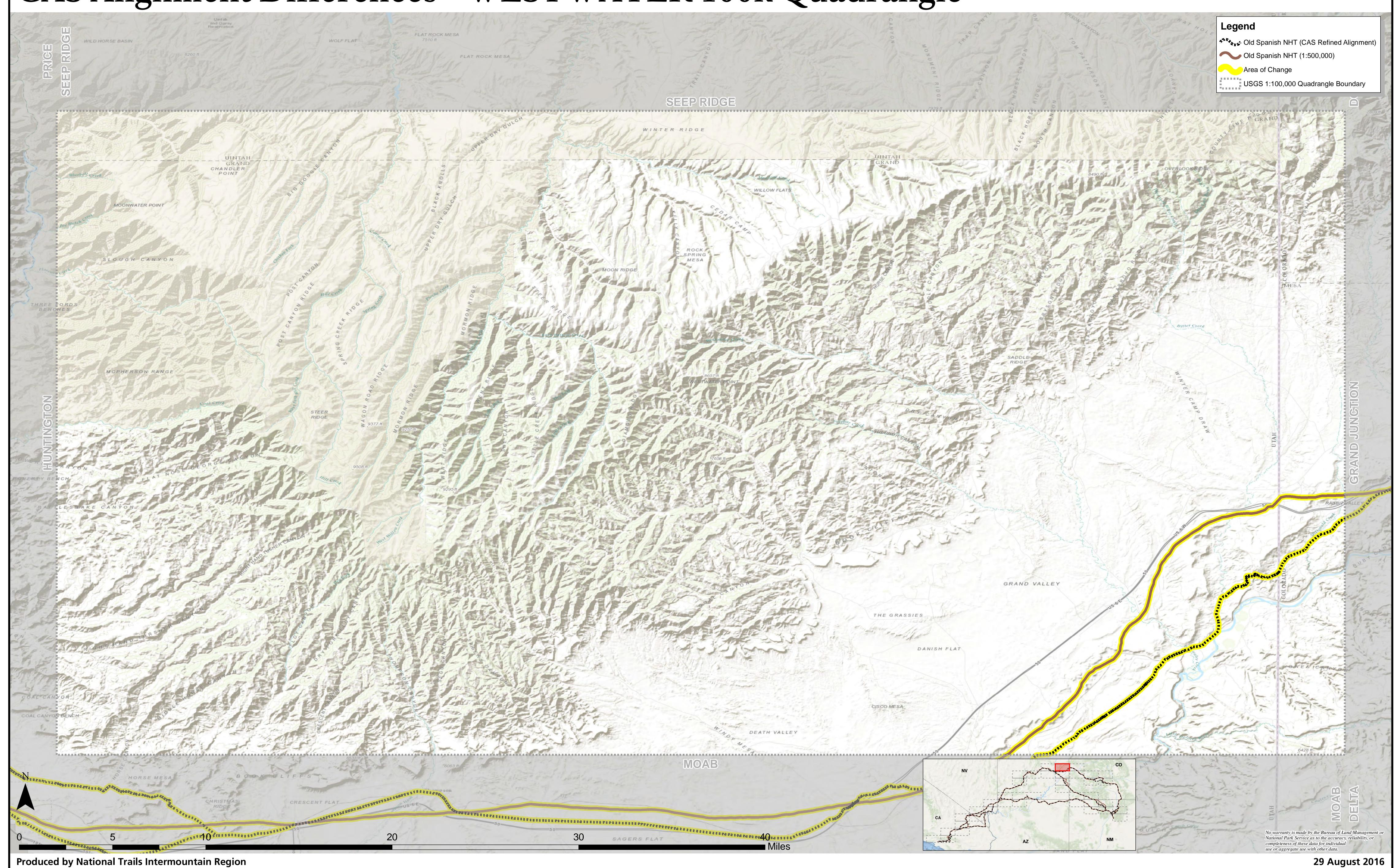






## CAS Alignment Differences - WESTWATER 100k Quadrangle

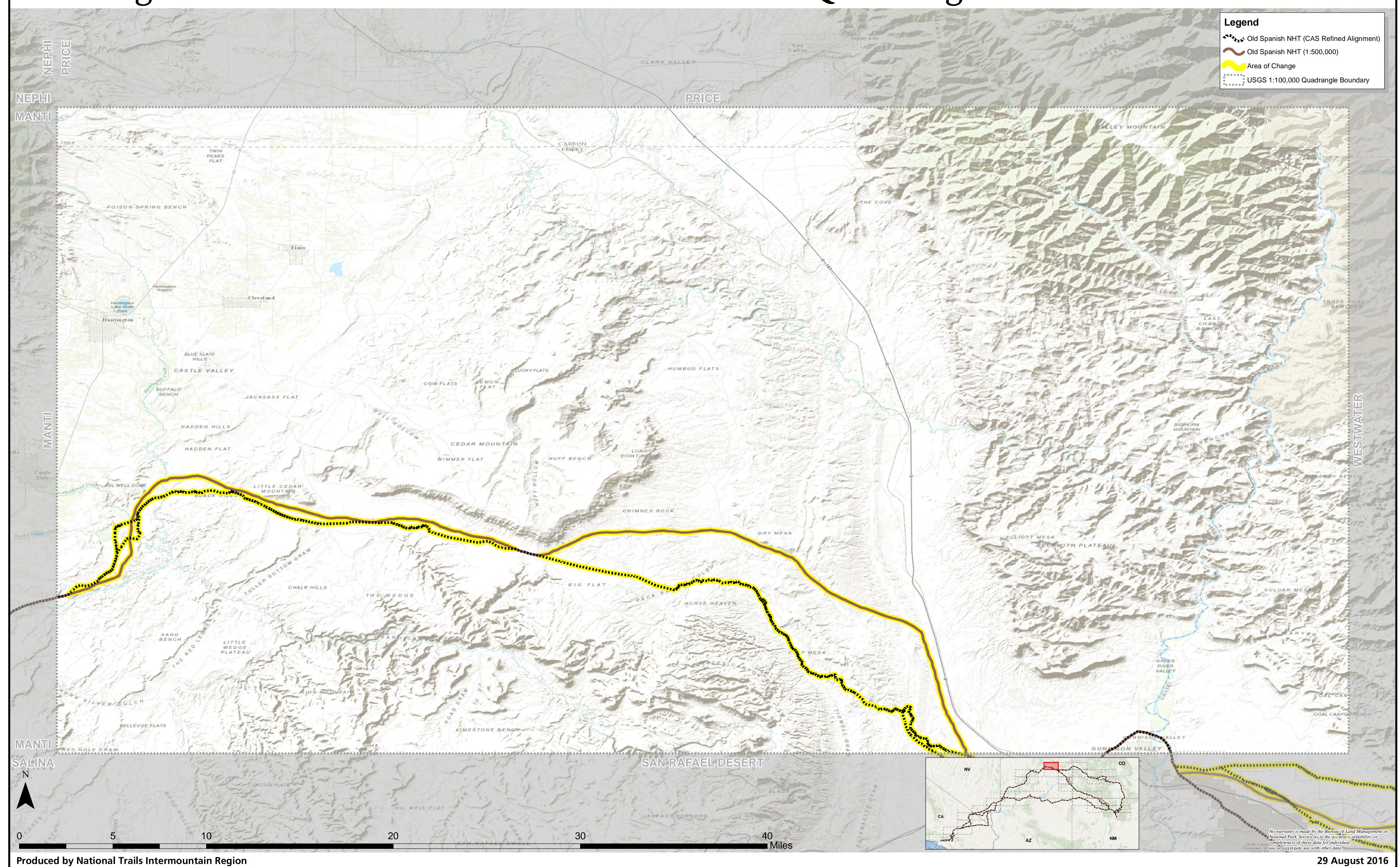






### CAS Alignment Differences - HUNTINGTON 100k Quadrangle

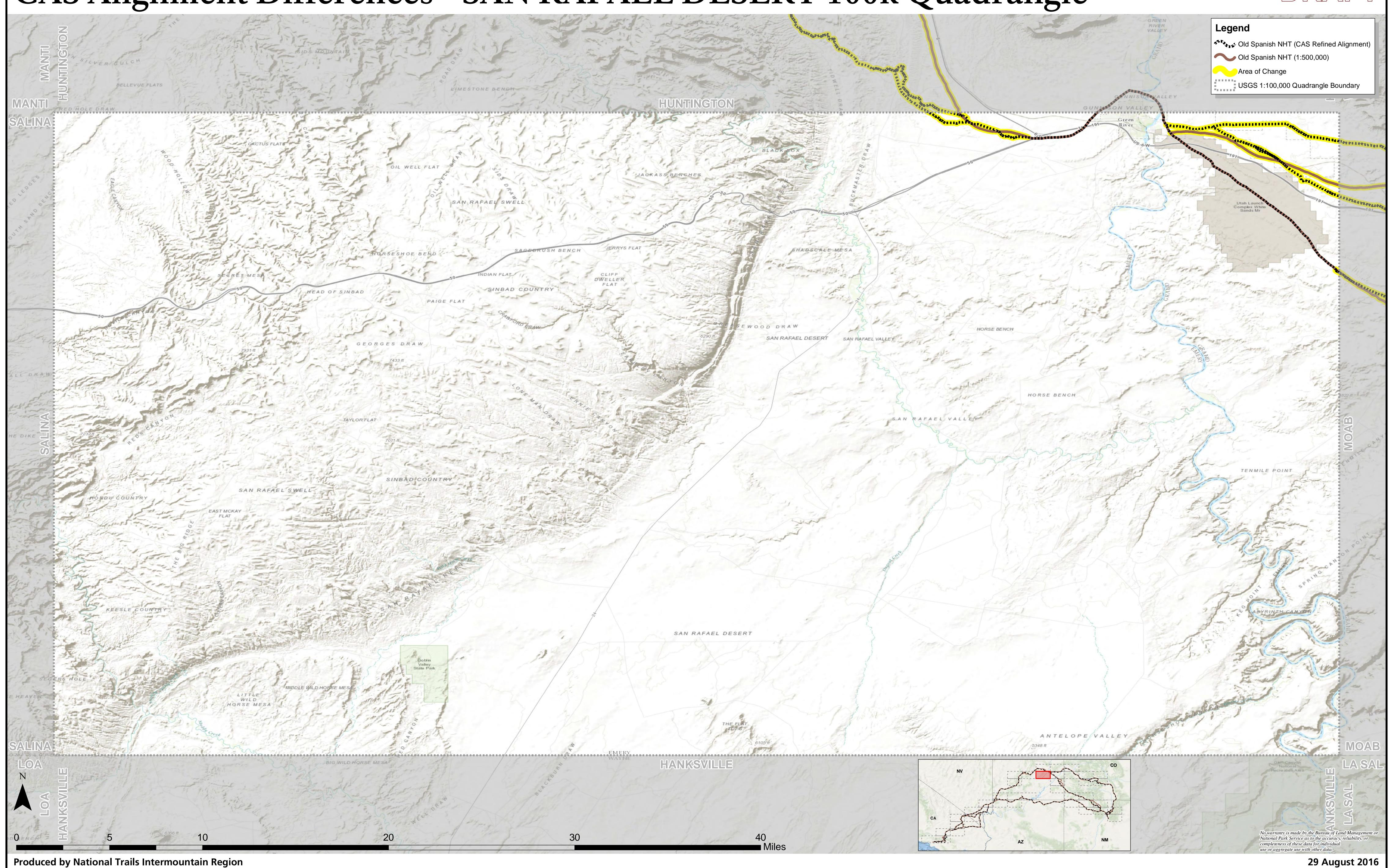






## CAS Alignment Differences - SAN RAFAEL DESERT 100k Quadrangle

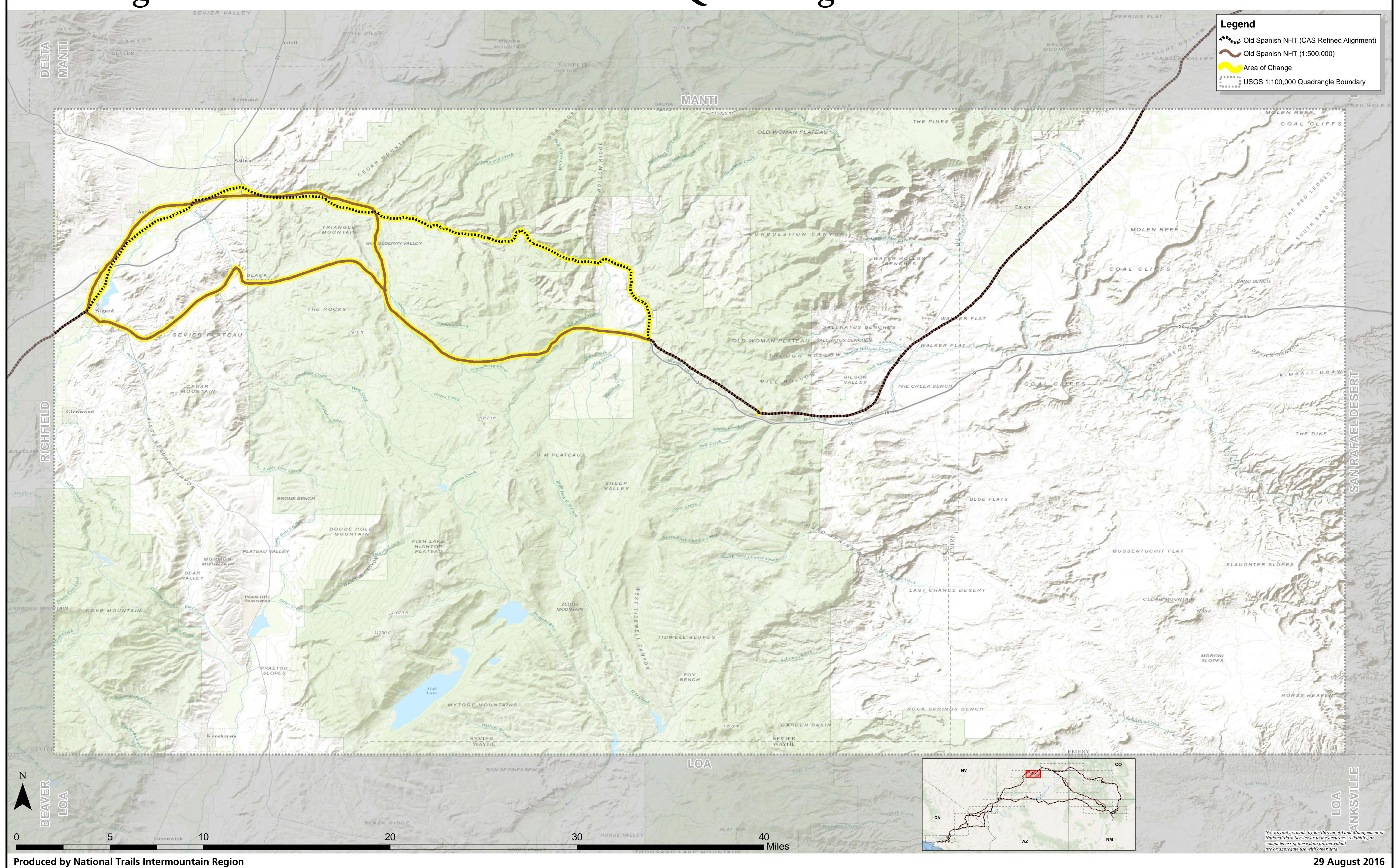






#### CAS Alignment Differences - SALINA 100k Quadrangle

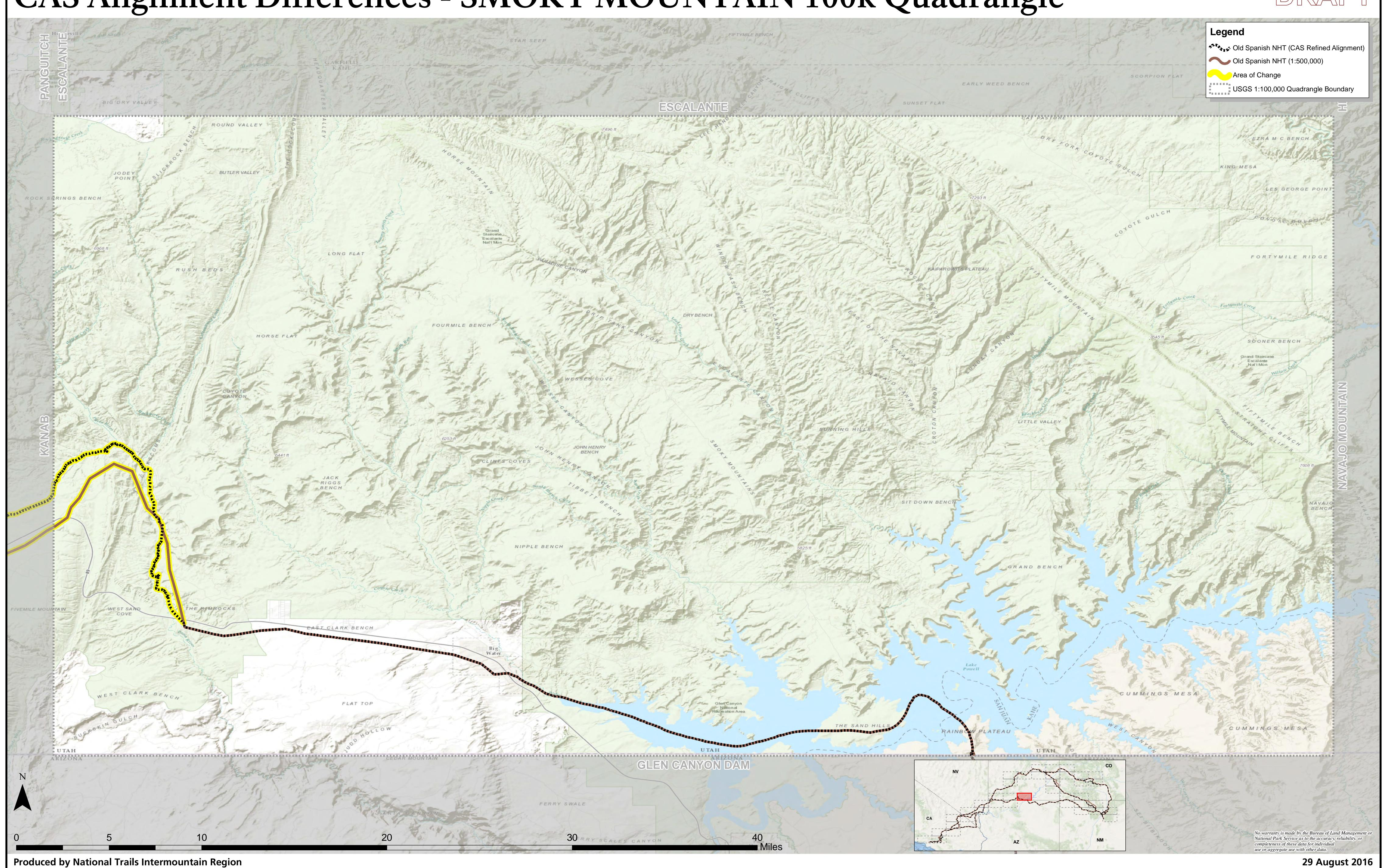




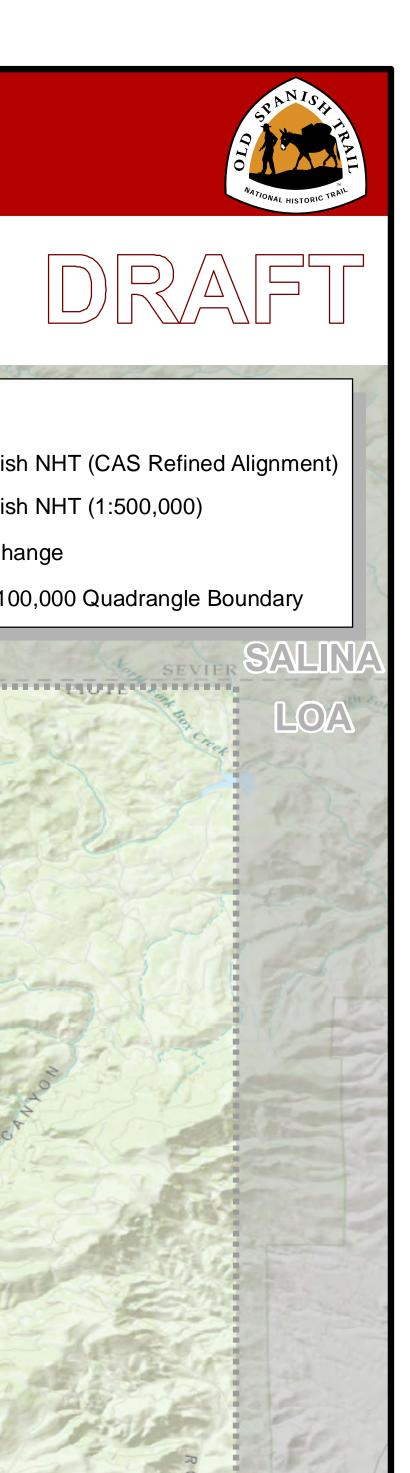


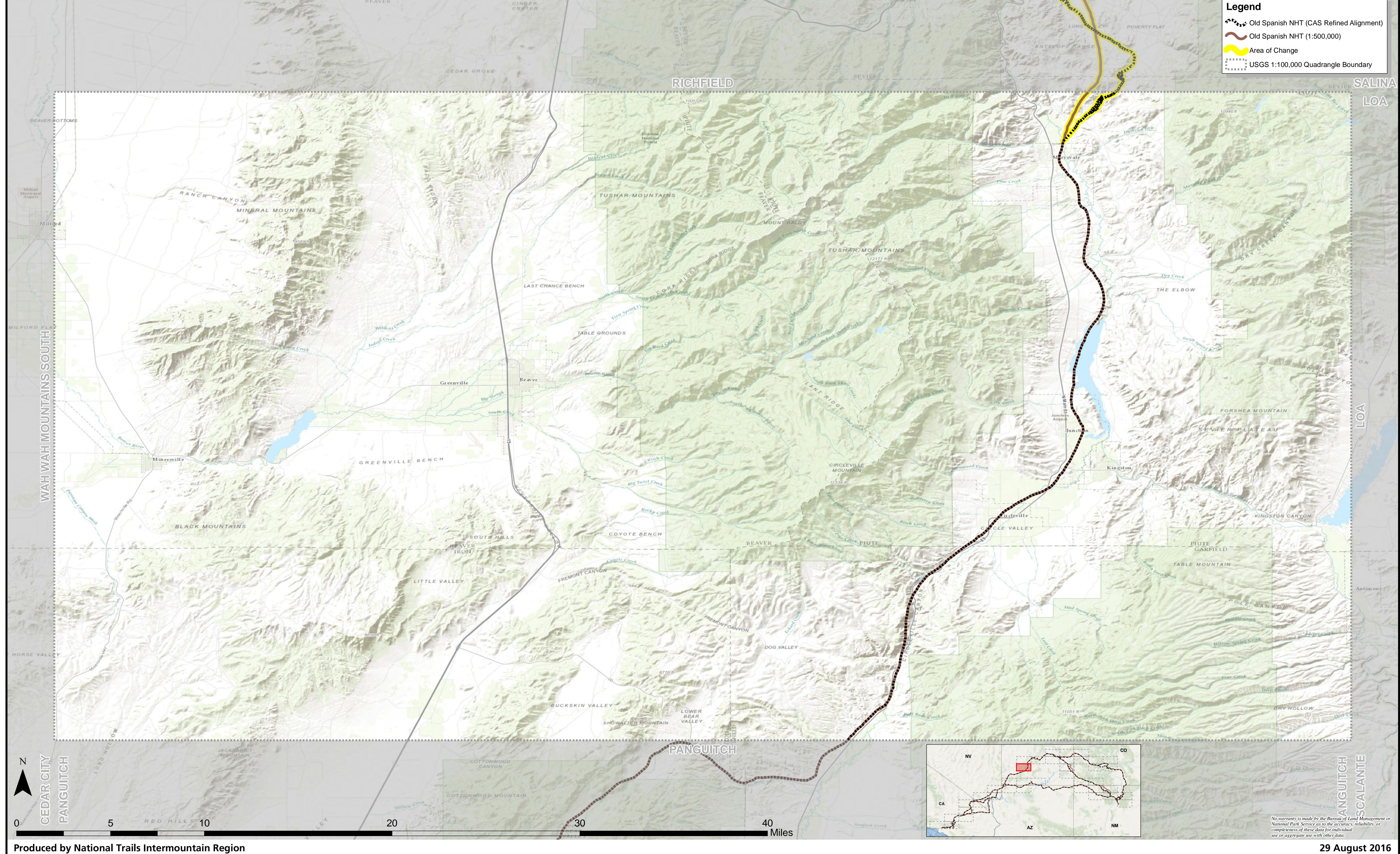
### CAS Alignment Differences - SMOKY MOUNTAIN 100k Quadrangle





## CAS Alignment Differences - BEAVER 100k Quadrangle

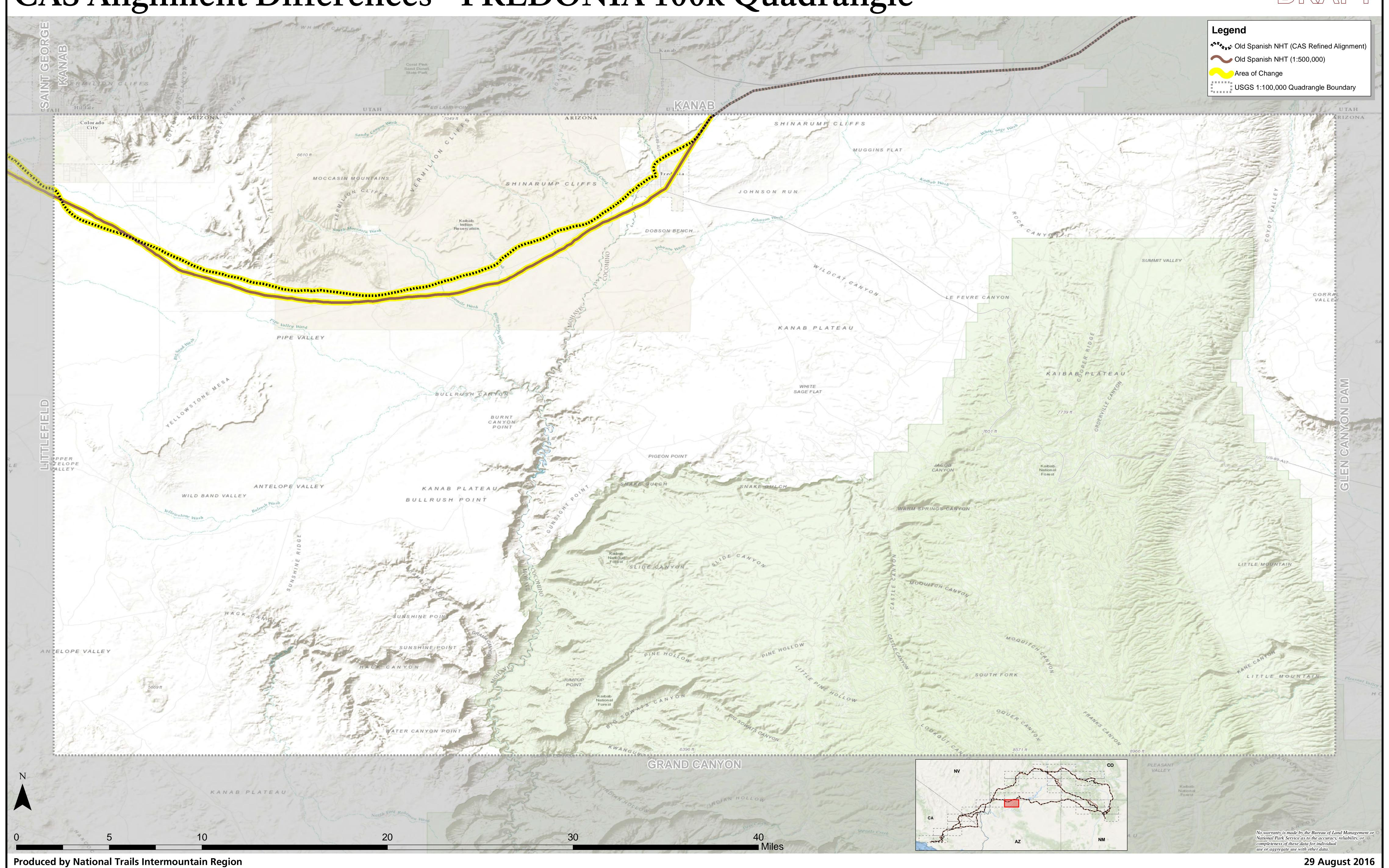






## CAS Alignment Differences - FREDONIA 100k Quadrangle

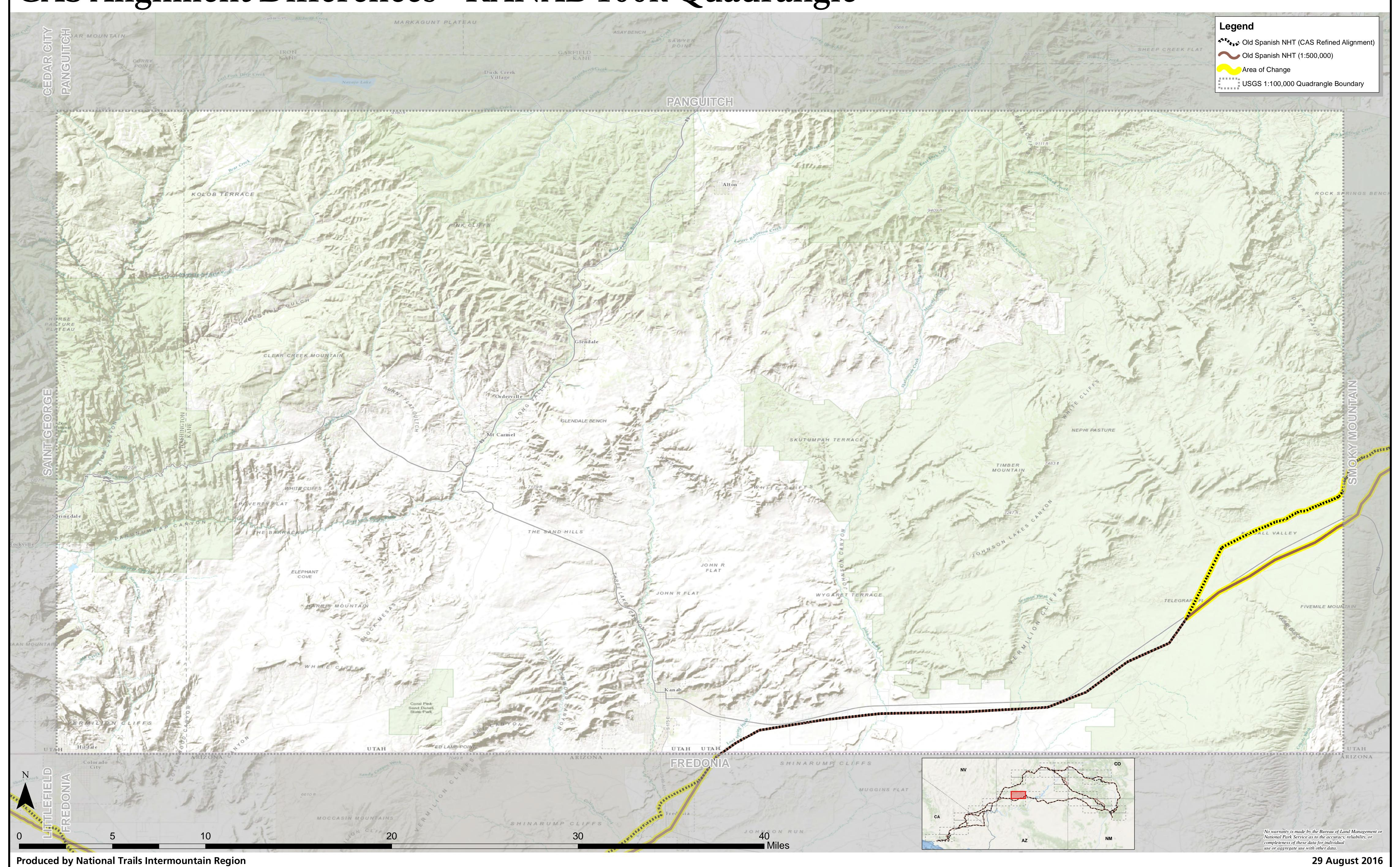






## CAS Alignment Differences - KANAB 100k Quadrangle

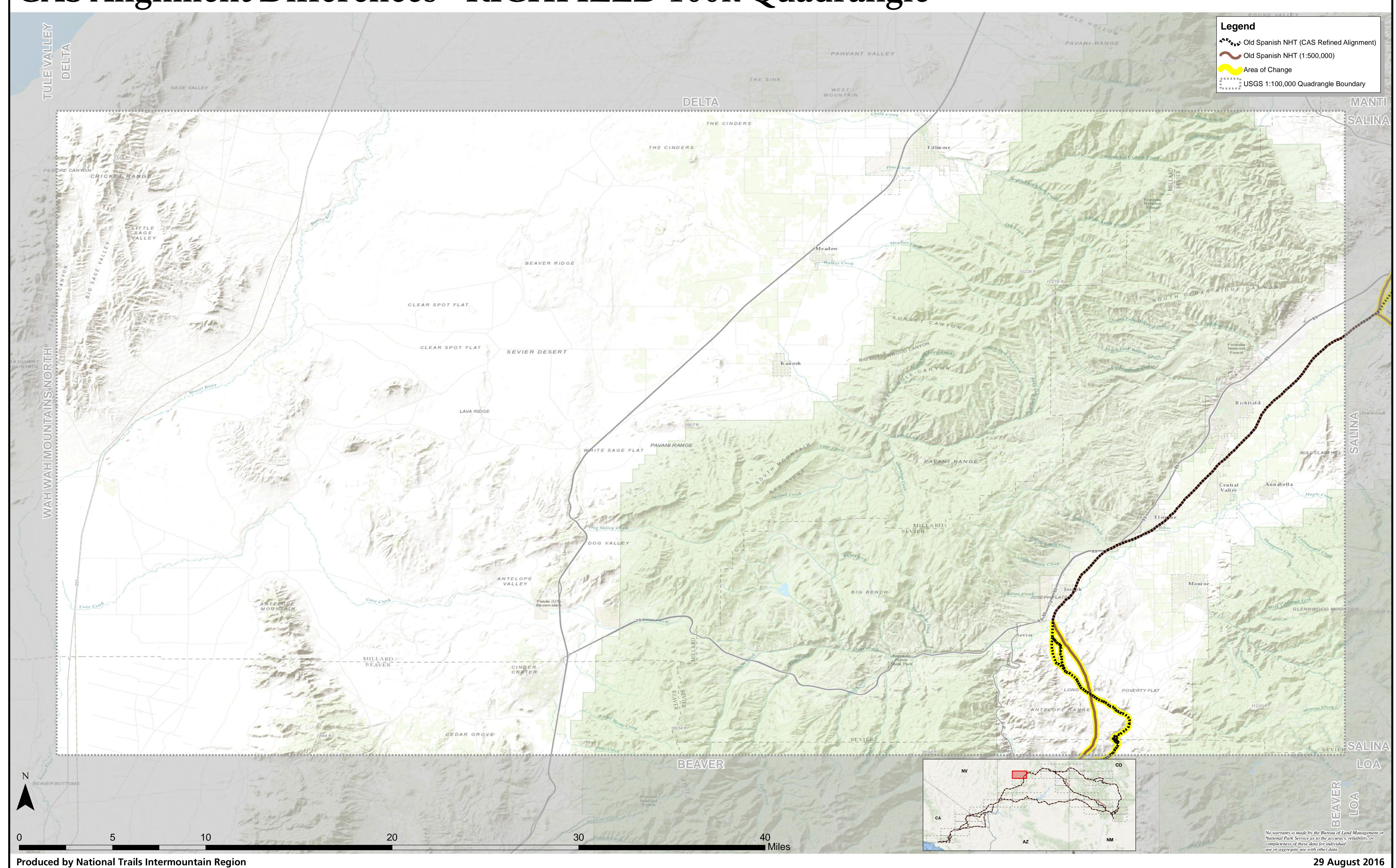






#### CAS Alignment Differences - RICHFIELD 100k Quadrangle

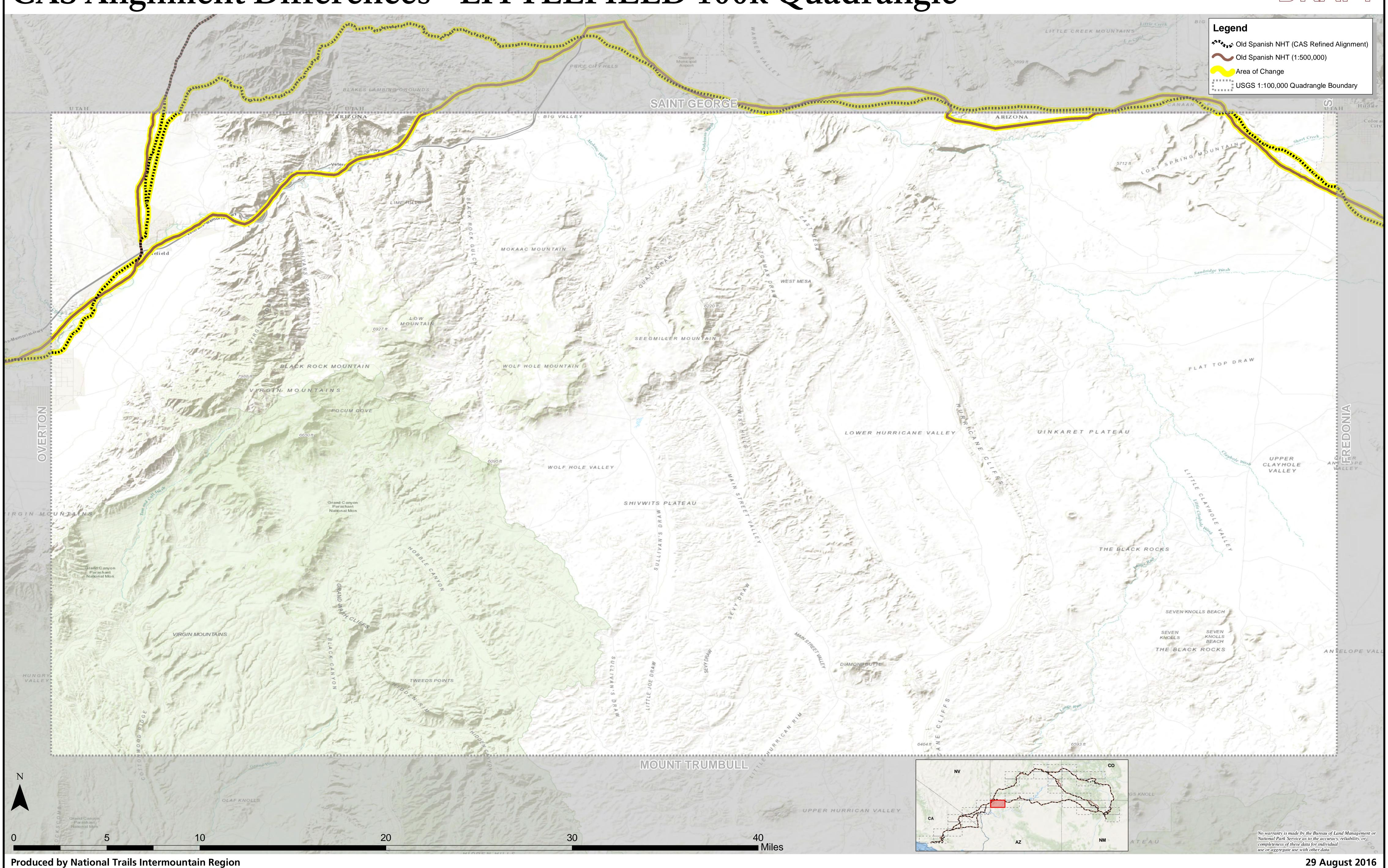






## CAS Alignment Differences - LITTLEFIELD 100k Quadrangle

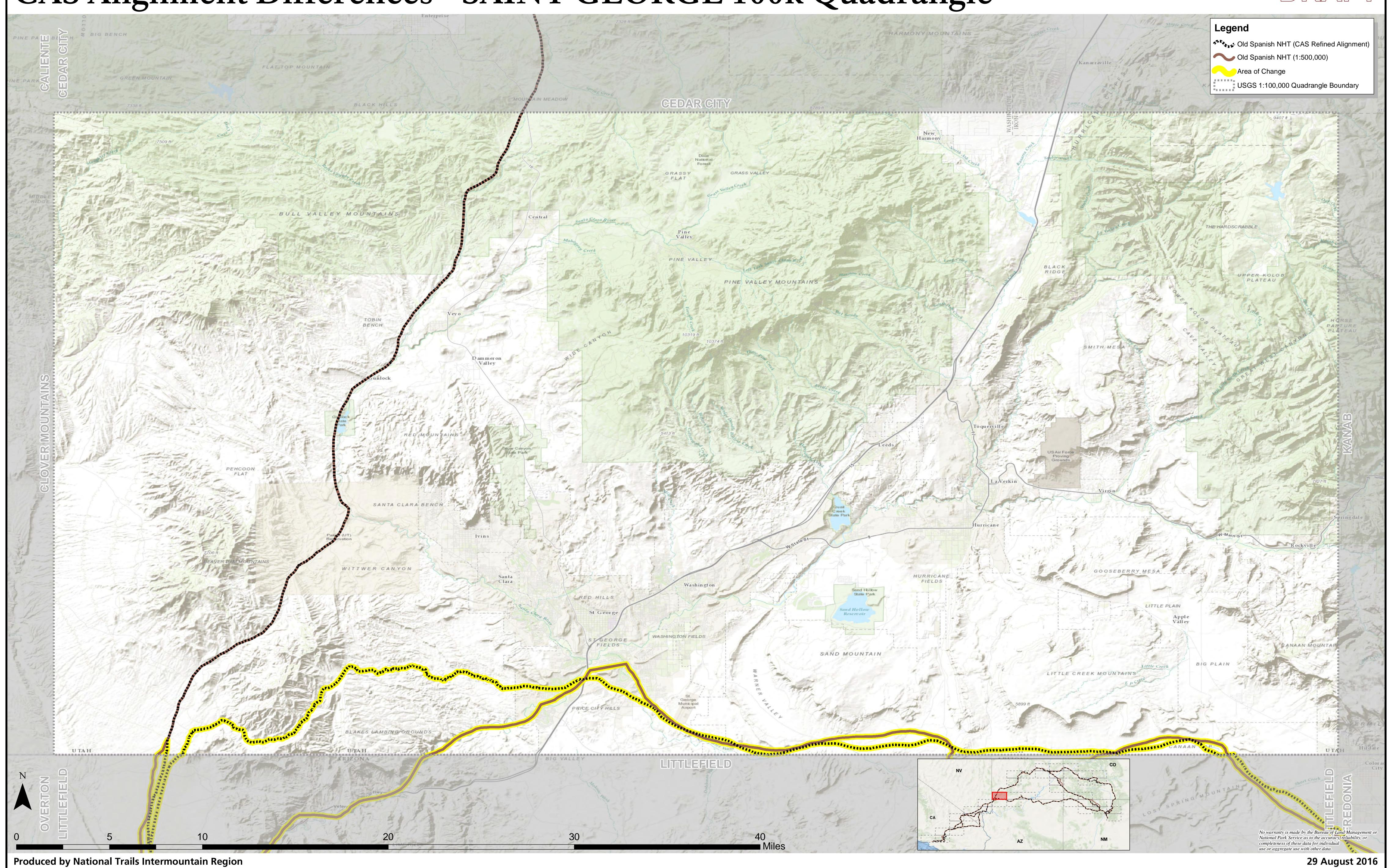






## CAS Alignment Differences - SAINT GEORGE 100k Quadrangle

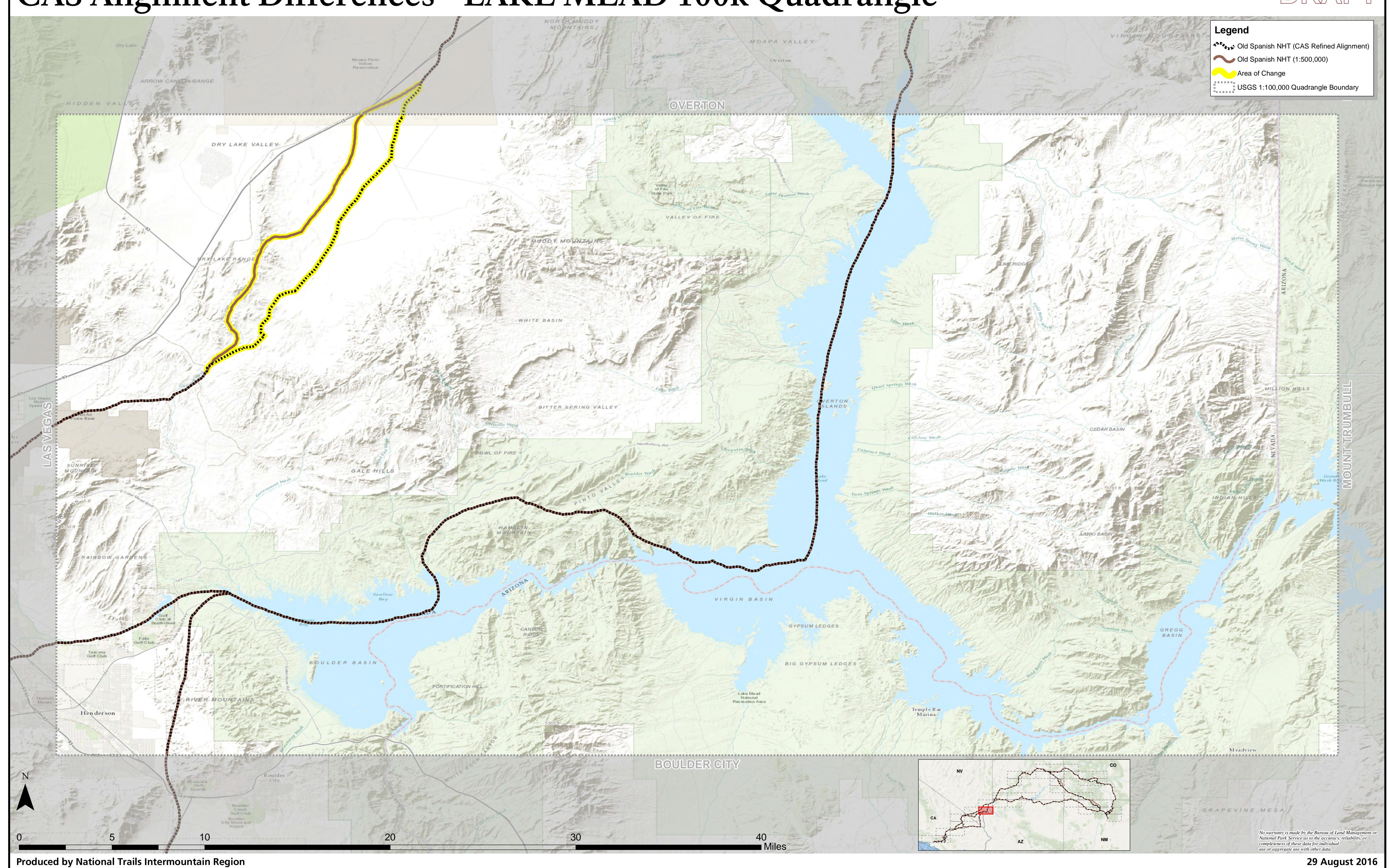






## CAS Alignment Differences - LAKE MEAD 100k Quadrangle

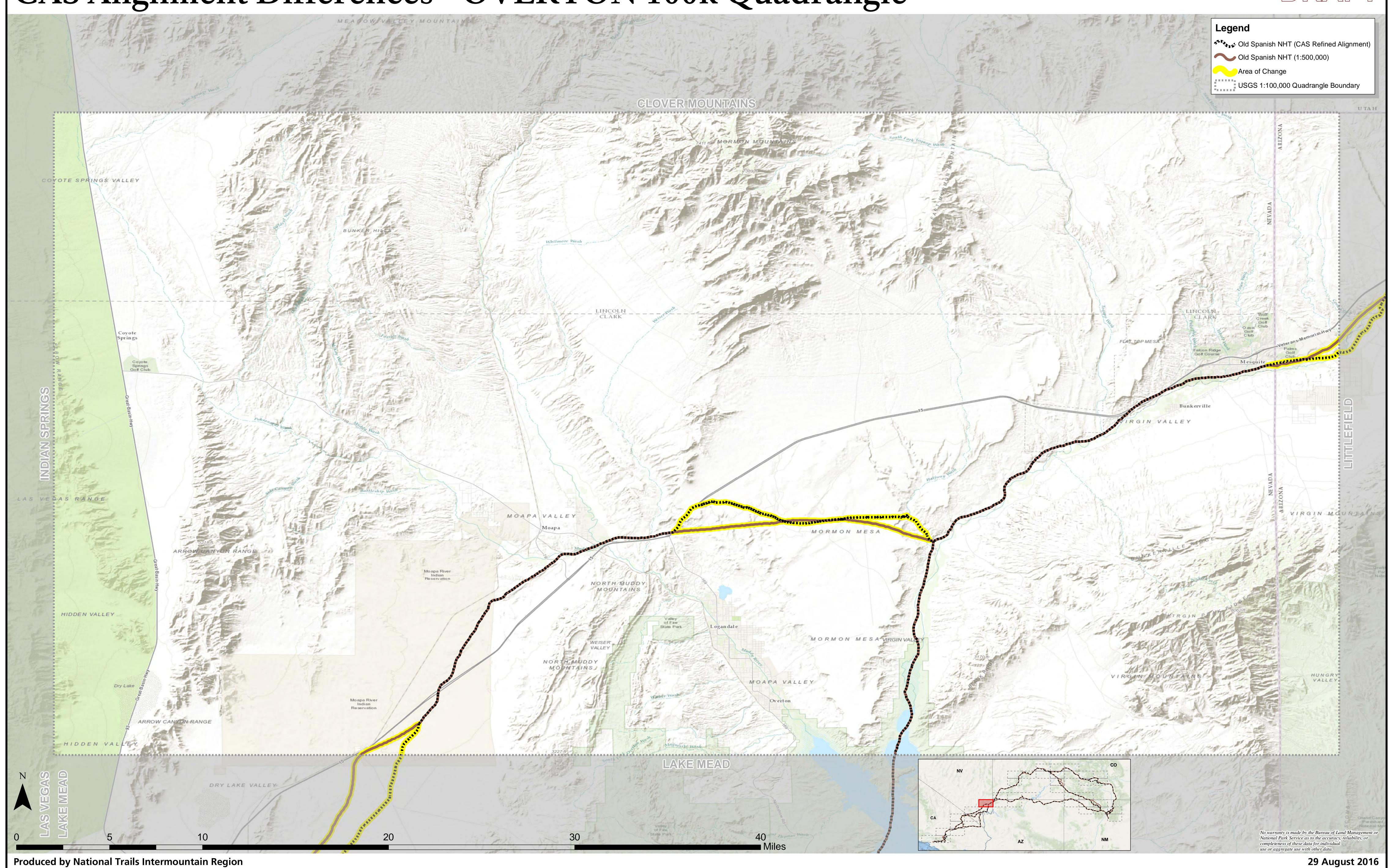






## CAS Alignment Differences - OVERTON 100k Quadrangle

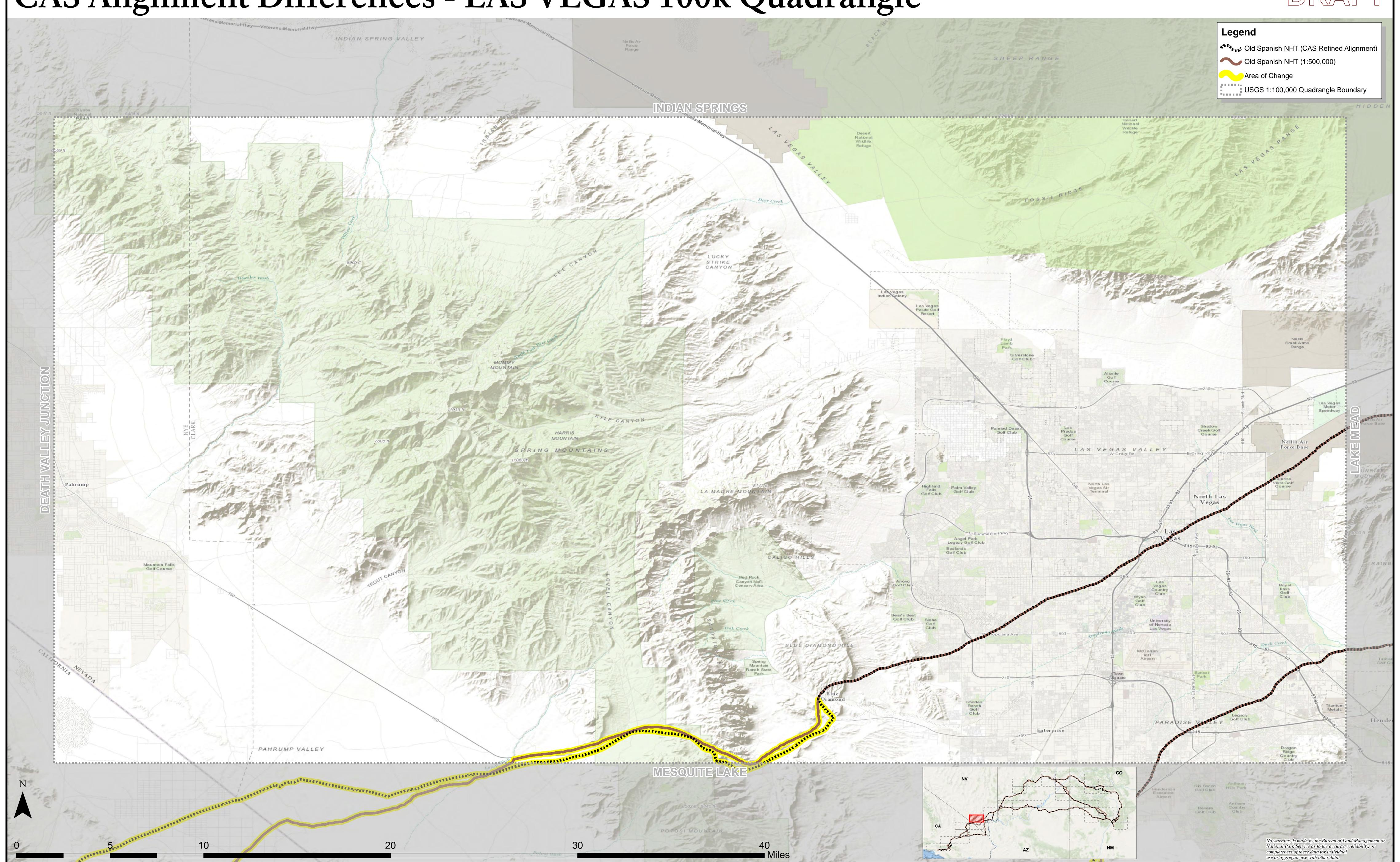






## CAS Alignment Differences - LAS VEGAS 100k Quadrangle



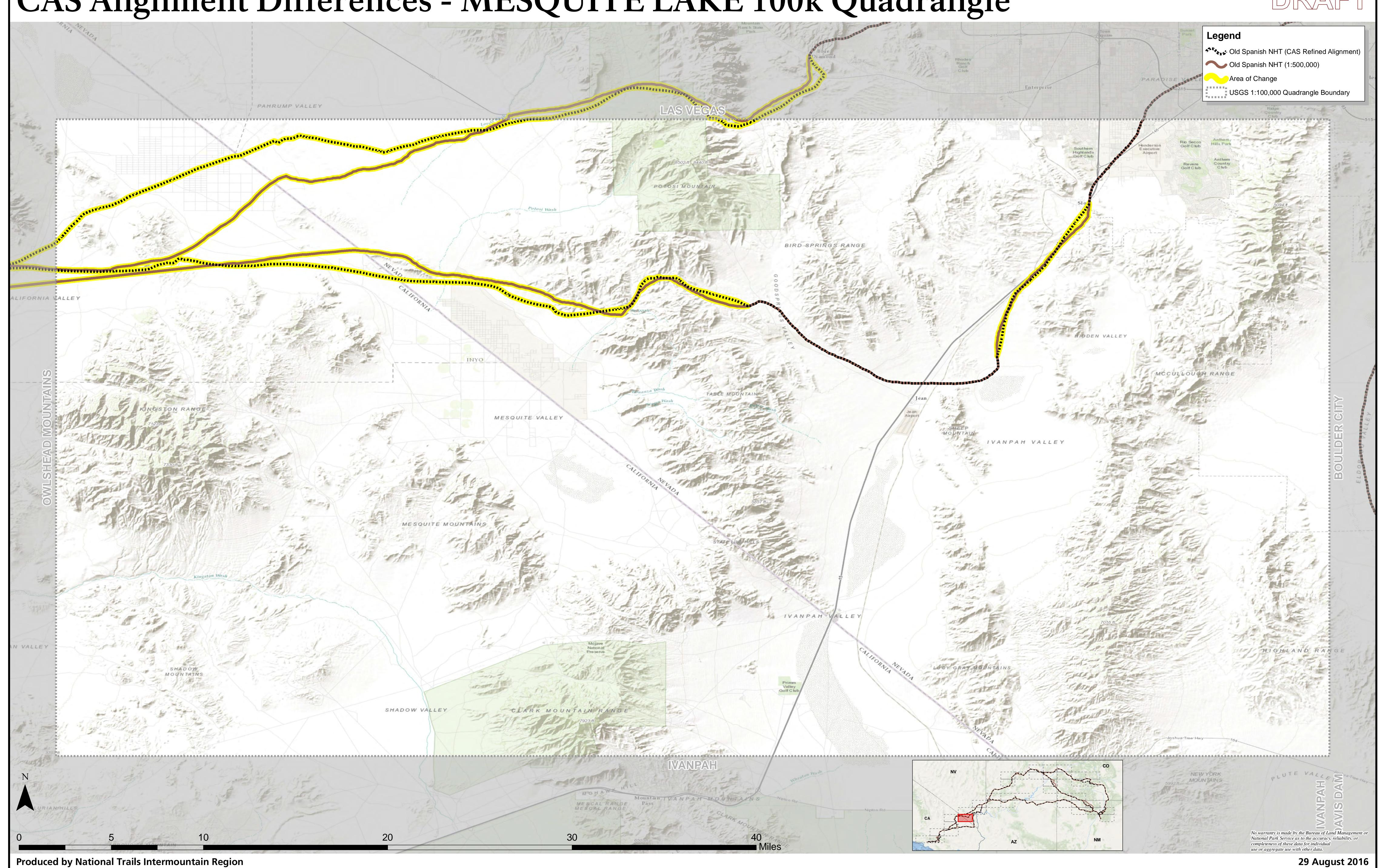


Produced by National Trails Intermountain Region



# CAS Alignment Differences - MESQUITE LAKE 100k Quadrangle

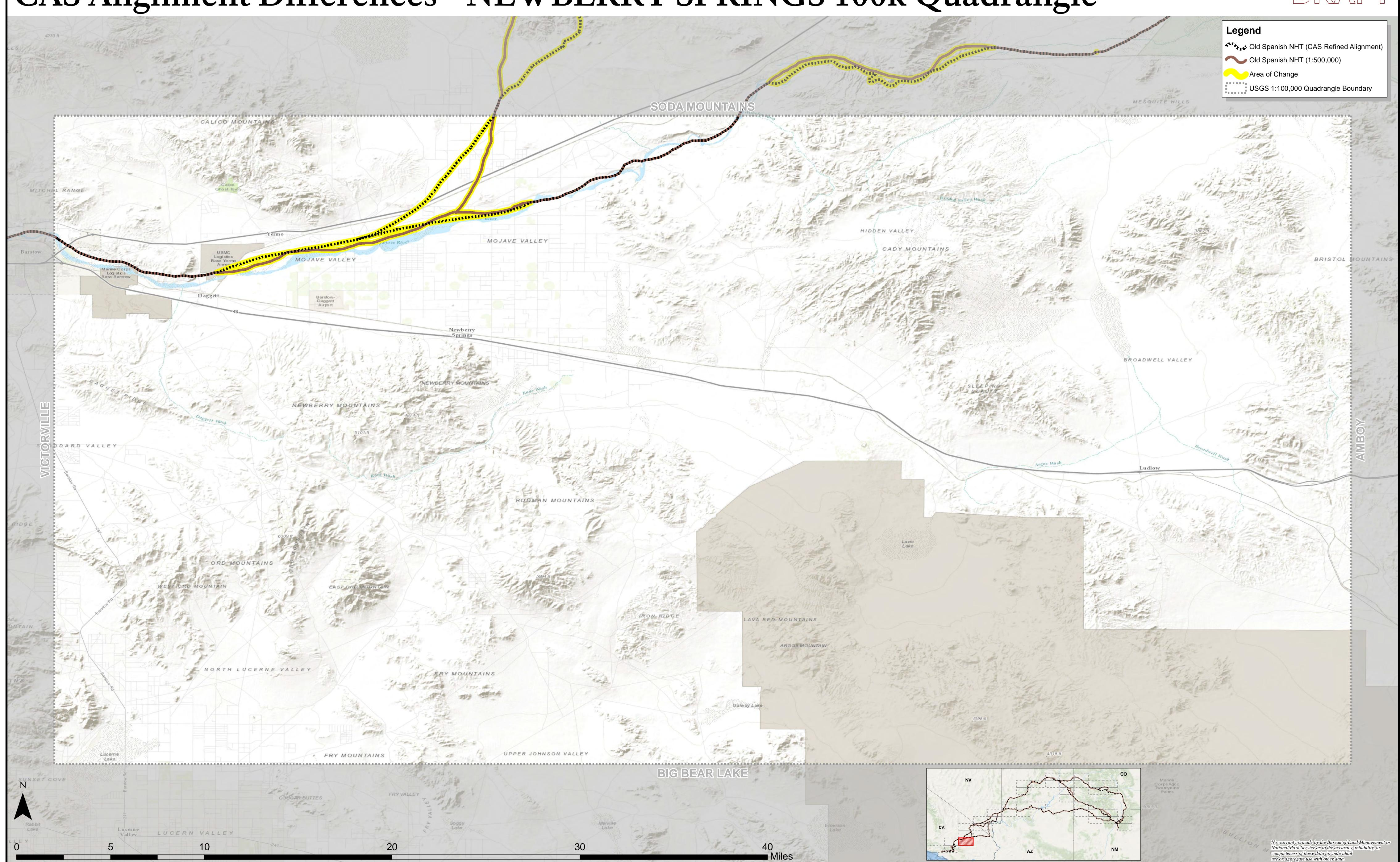






## CAS Alignment Differences - NEWBERRY SPRINGS 100k Quadrangle



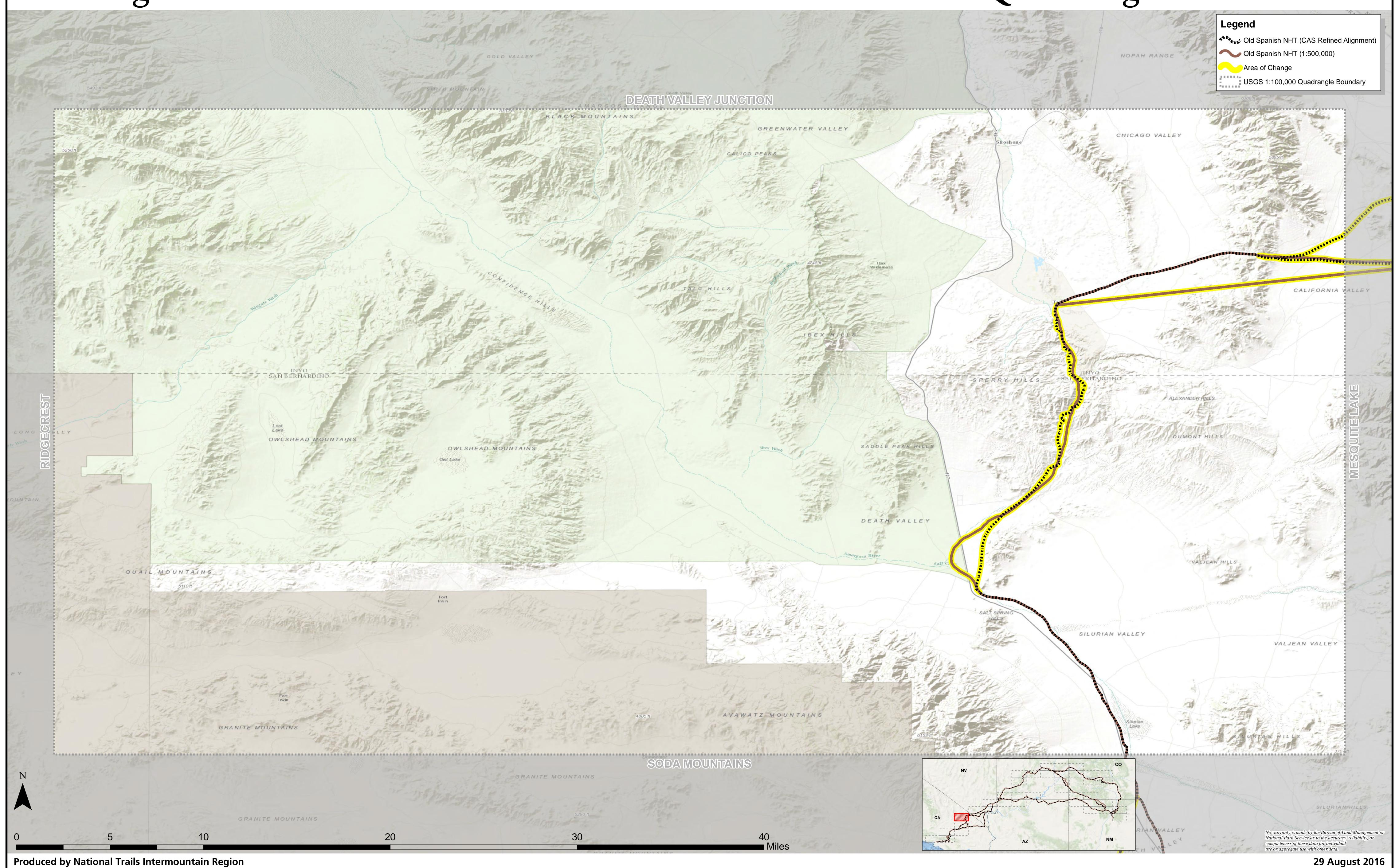


Produced by National Trails Intermountain Region



## CAS Alignment Differences - OWLSHEAD MOUNTAINS 100k Quadrangle

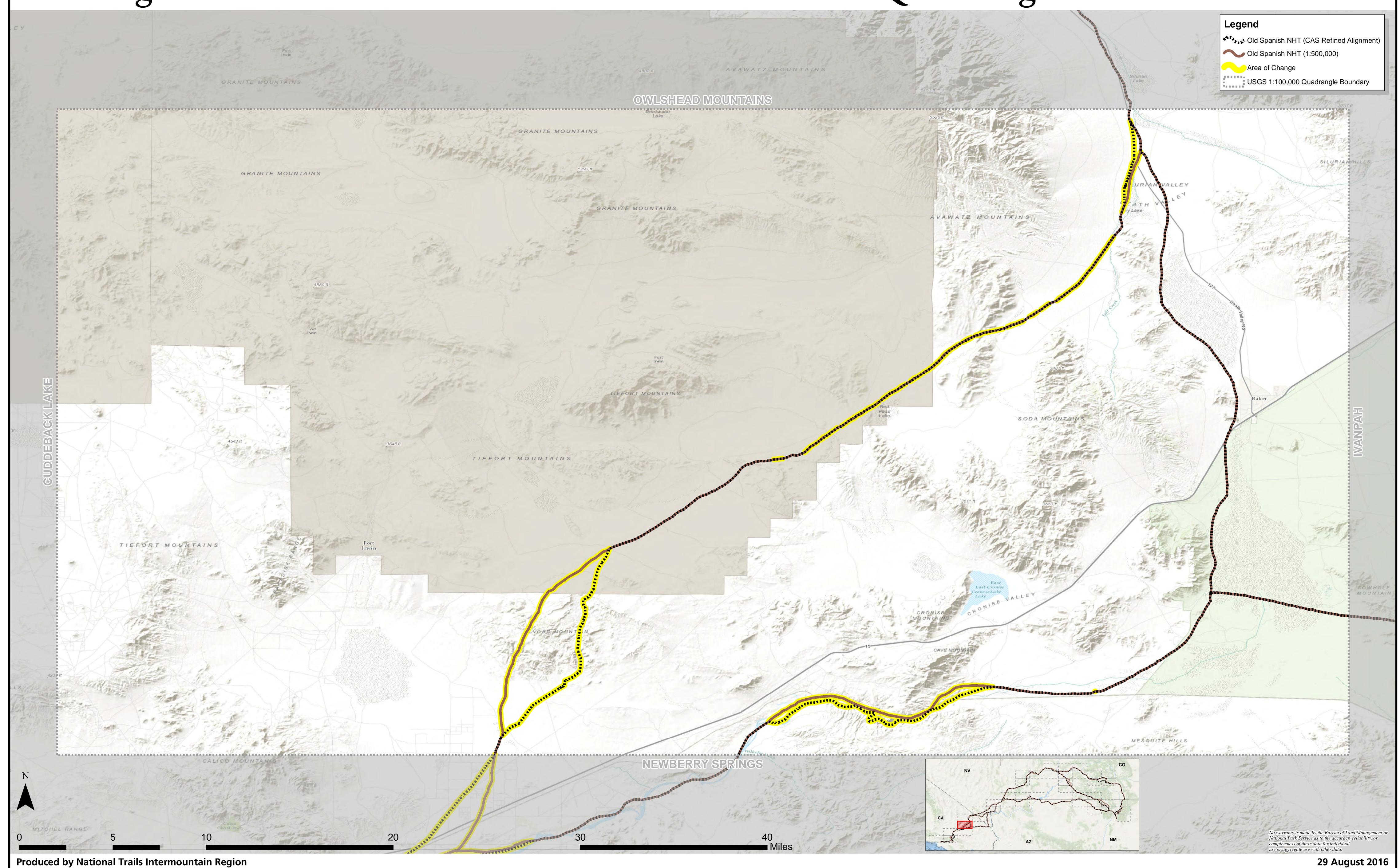






## CAS Alignment Differences - SODA MOUNTAINS 100k Quadrangle

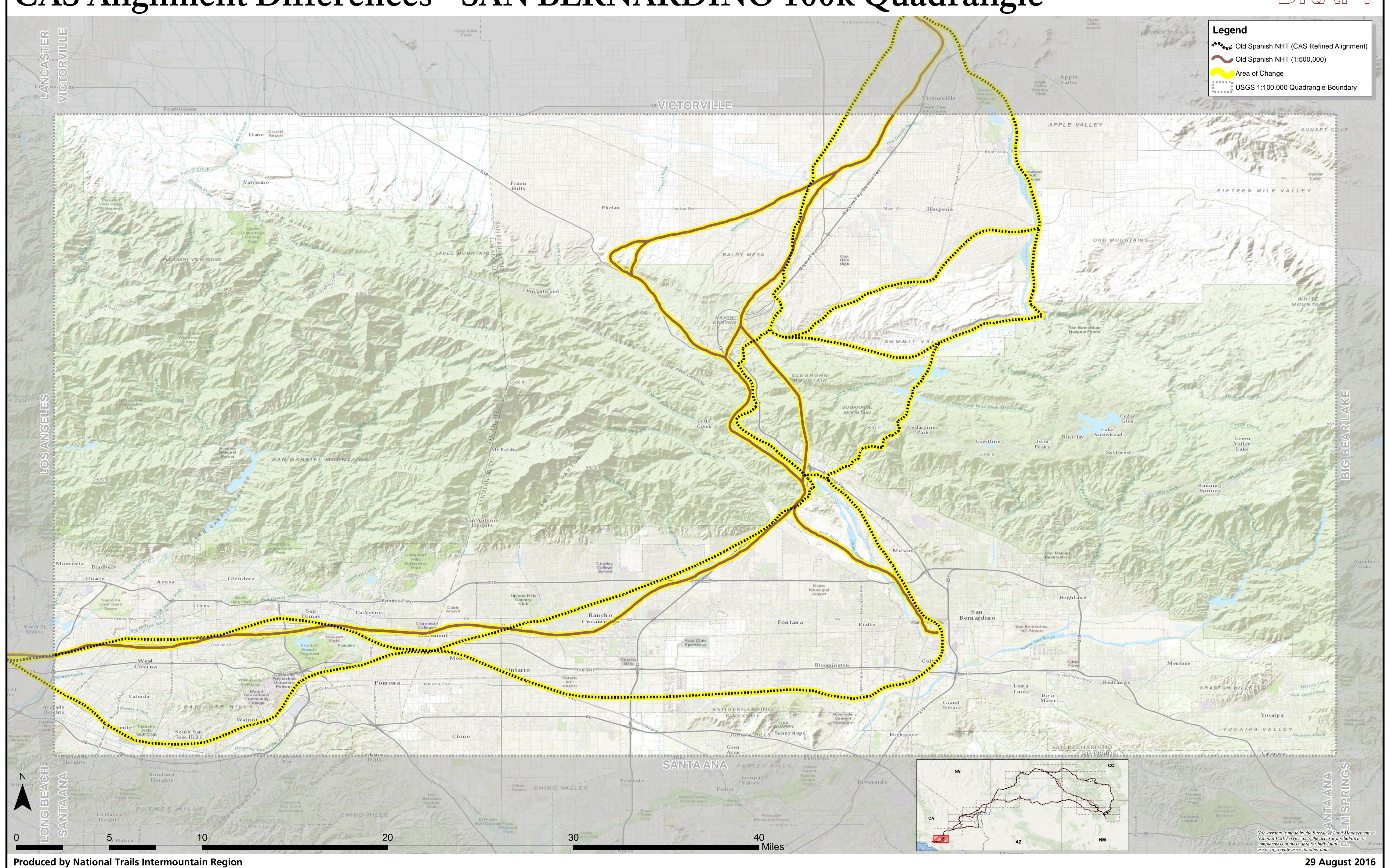






#### CAS Alignment Differences - SAN BERNARDINO 100k Quadrangle

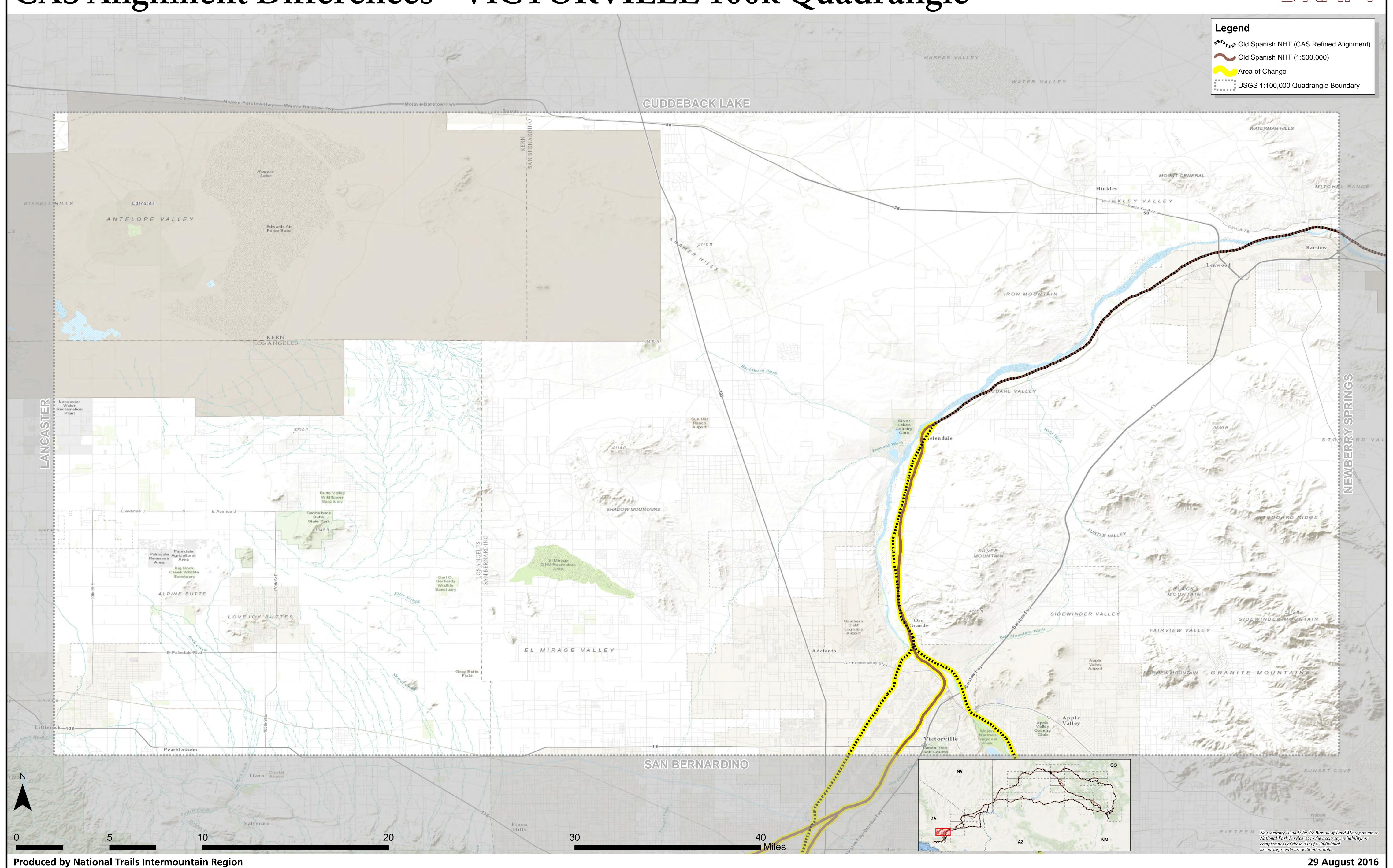






## CAS Alignment Differences - VICTORVILLE 100k Quadrangle

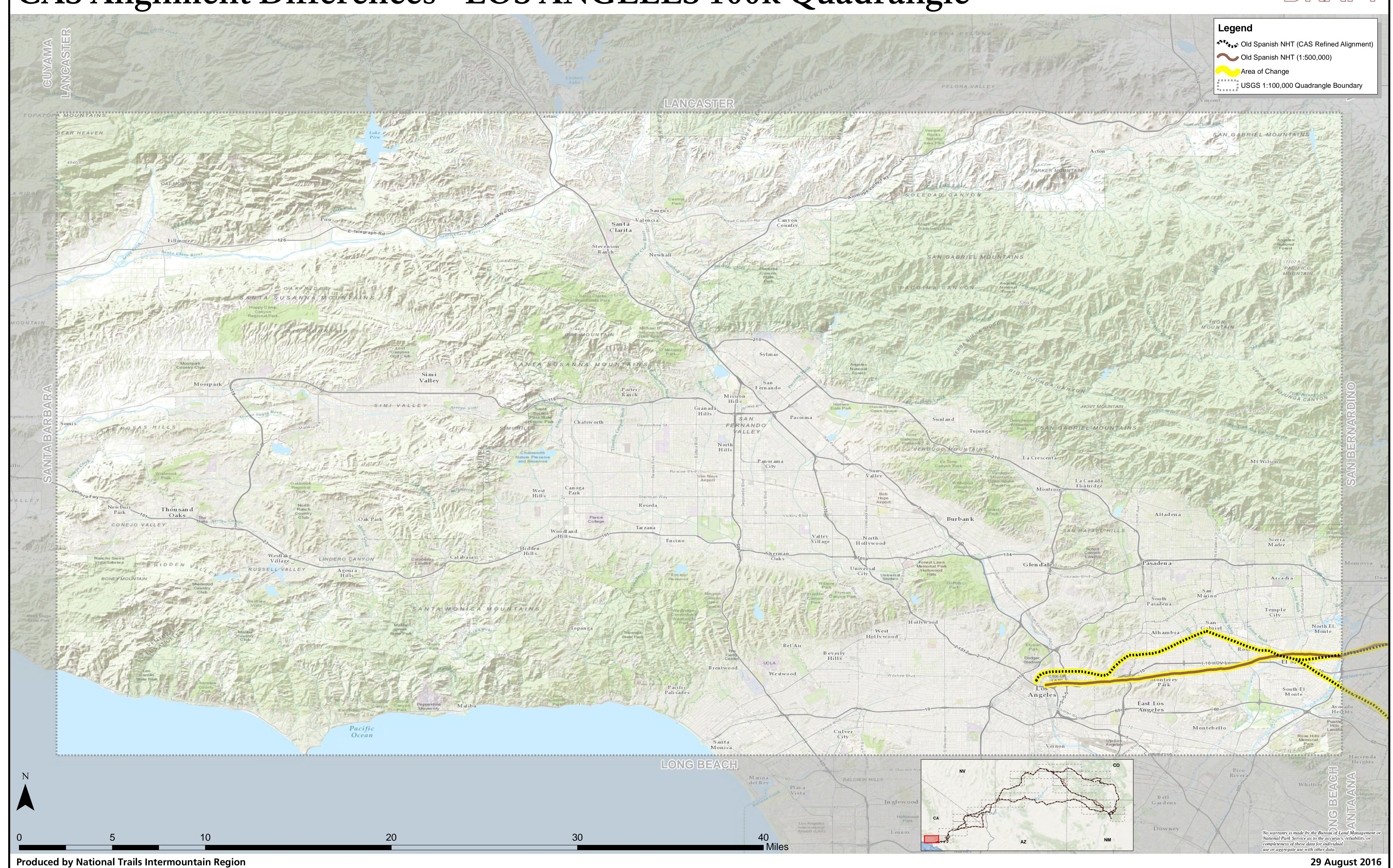






#### CAS Alignment Differences - LOS ANGELES 100k Quadrangle





FILE: OLSP\_100k\_Quads\_NHT\_Alignment\_Differences\_20160829