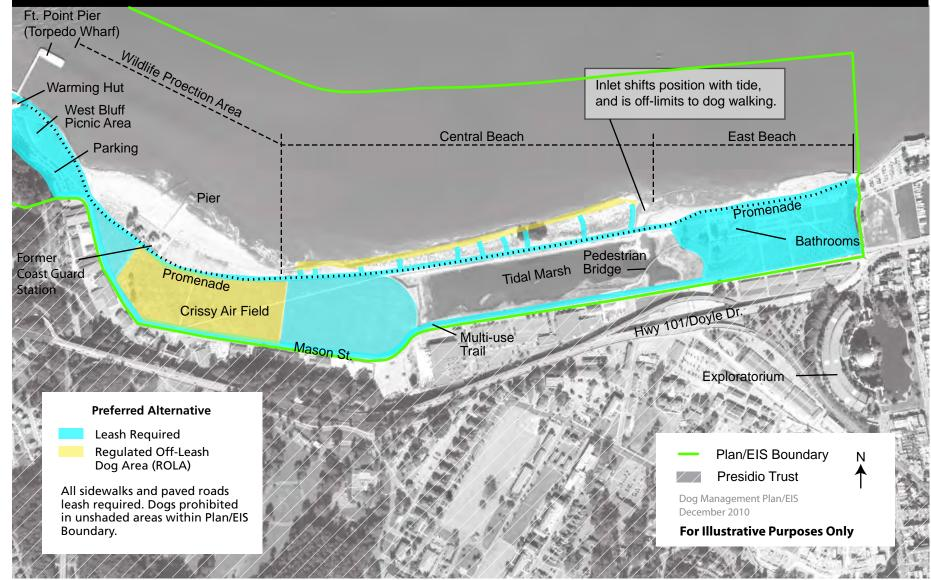
### Map 10 Preferred Alternative: Crissy Field

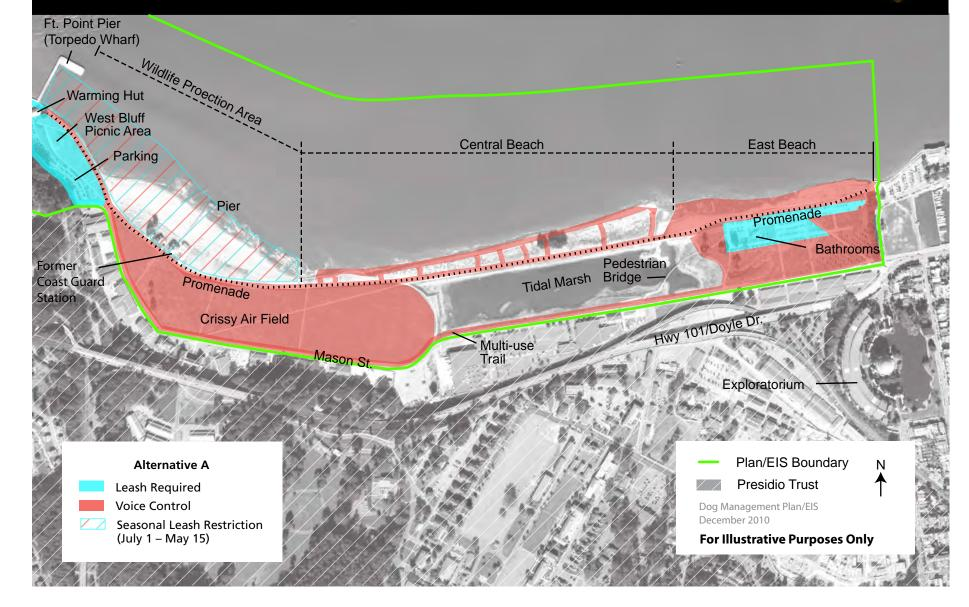


**Golden Gate National Recreation Area** 



**Golden Gate National Recreation Area** 

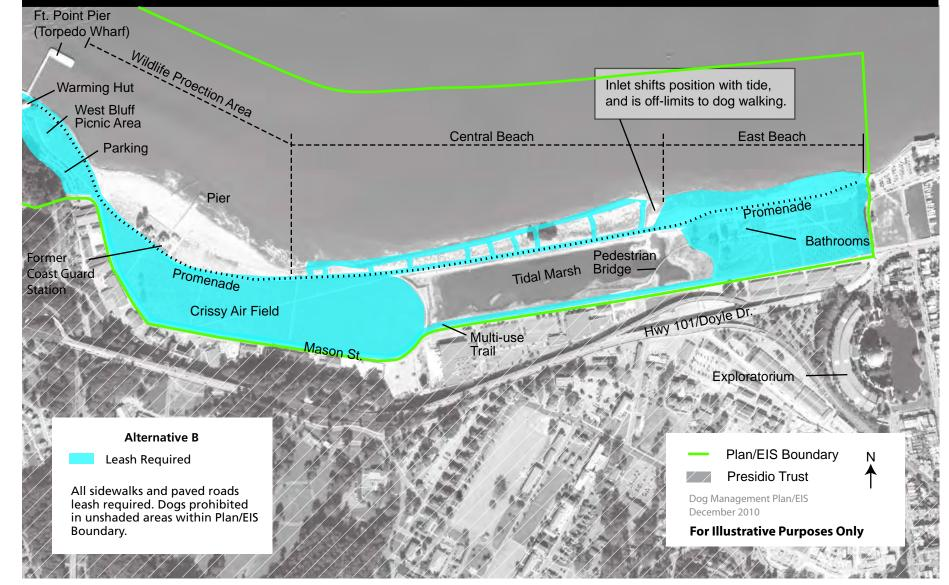
# Map 10-A: Crissy Field



**Golden Gate National Recreation Area** 

### Map 10-B: Crissy Field

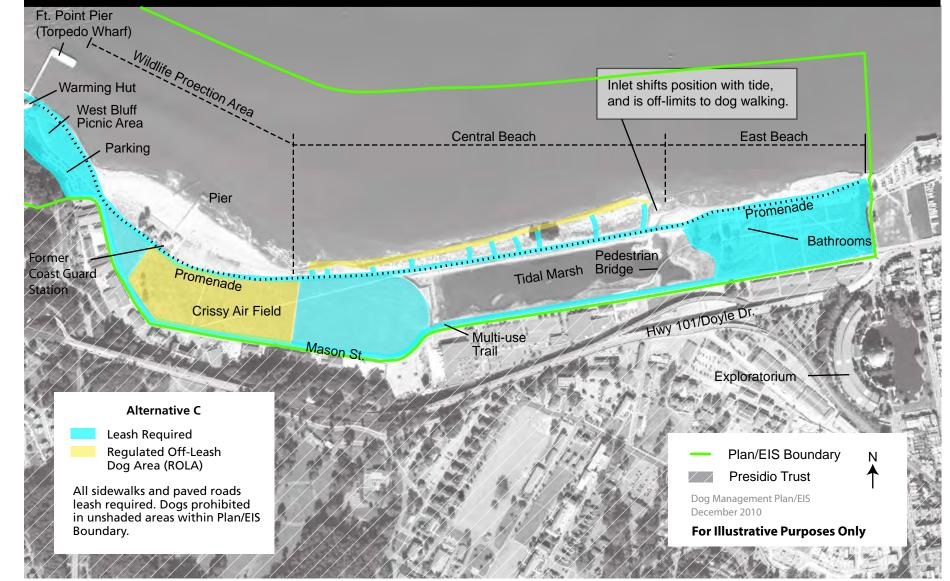




**Golden Gate National Recreation Area** 

## Map 10-C: Crissy Field

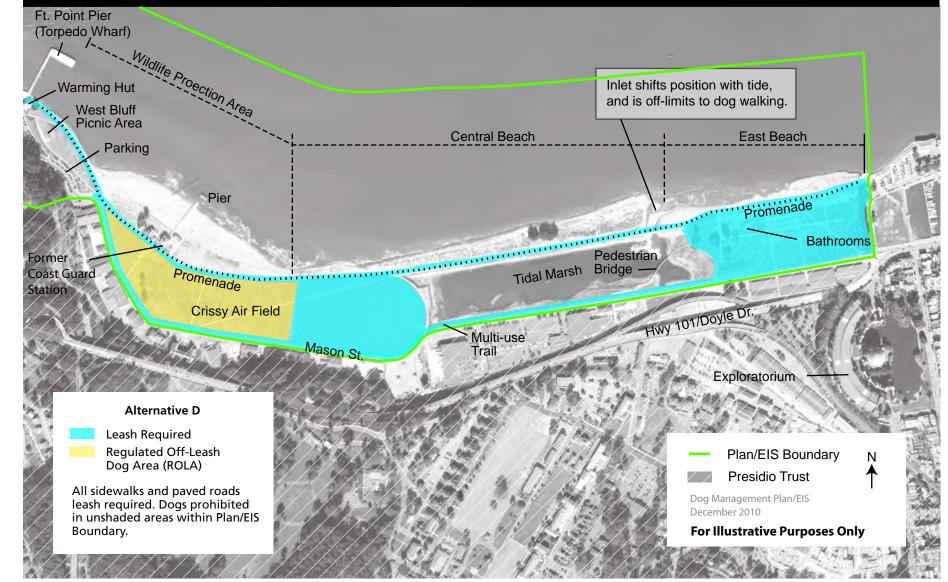




**Golden Gate National Recreation Area** 

### Map 10-D: Crissy Field





**Golden Gate National Recreation Area** 

in unshaded areas within Plan/EIS

Boundary.

#### Ft. Point Pier (Torpedo Wharf) Wildlife Proection Area Warming Hut Inlet shifts position with tide, and is off-limits to dog walking. West Bluff **Picnic Area Central Beach** East Beach Parking Promenade Pier Bathrooms Former Tidal Marsh Promenade **Coast Guard** Station Hwy 101/Doyle Dr **Crissy Air Field** Multi-use Mason St Trail Exploratorium Alternative E Leash Required **Regulated Off-Leash** Plan/EIS Boundary Ν Dog Area (ROLA) Presidio Trust All sidewalks and paved roads Dog Management Plan/EIS leash required. Dogs prohibited

December 2010

Map 10-E: Crissy Field

For Illustrative Purposes Only