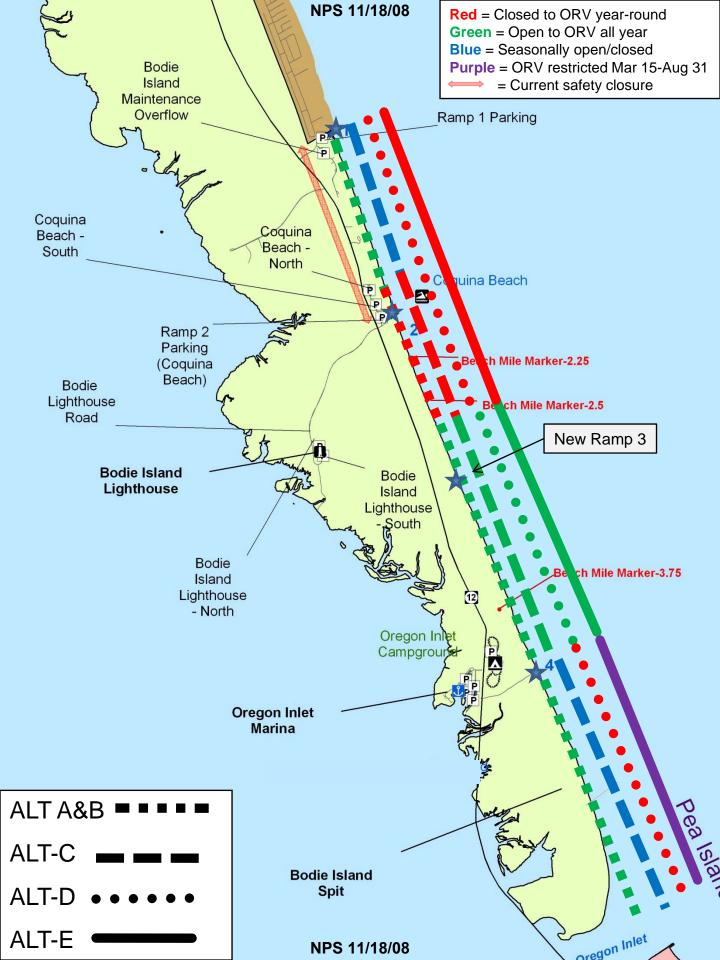
National Park Service



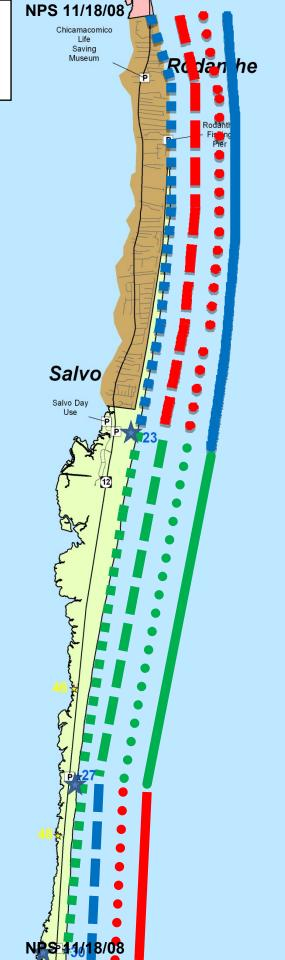
Cape Hatteras National Seashore ORV Management Alternatives Maps 11/18/08

NPS is not seeking or considering public comment on these materials at this time. NPS is sharing this information with the negotiated rulemaking advisory committee now solely for members' use in negotiating a consensus alternative for recommendation to the NPS. NPS highly values public input in the planning process and will actively seek public comment on the draft environmental impact statement (DEIS), which will include these alternatives and an analysis of their impacts. NPS plans to have the DEIS ready for public review in the early fall of 2009.



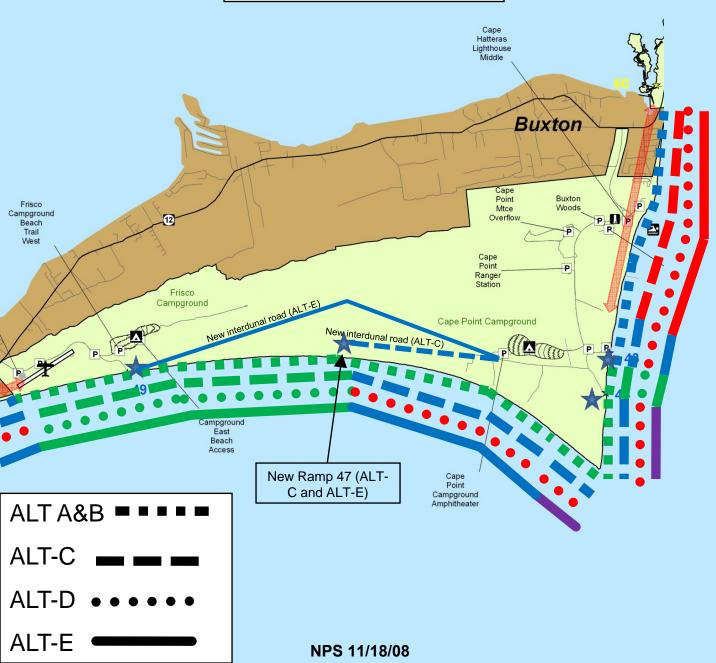


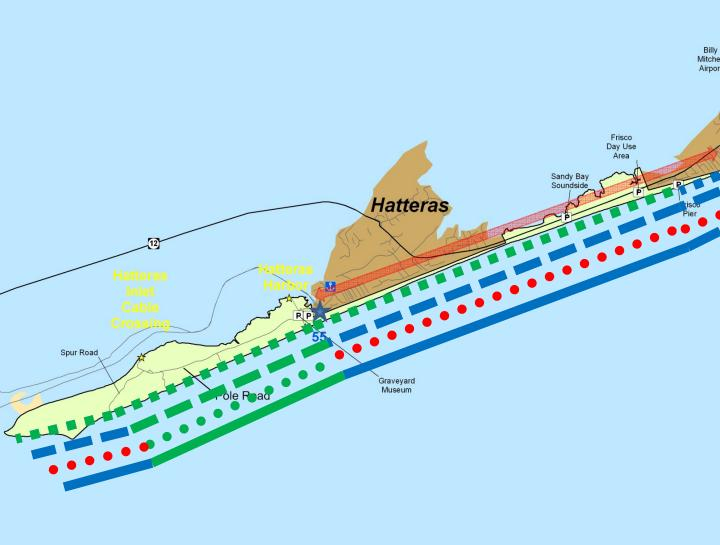
Red = Closed to ORV year-round
Green = Open to ORV all year
Blue = Seasonally open/closed
= Current safety closure





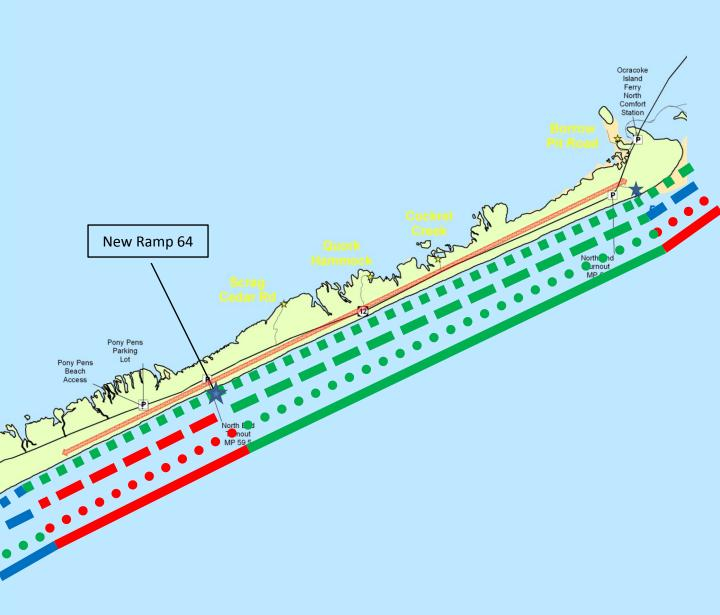
Red = Closed to ORV year-round
Green = Open to ORV all year
Blue = Seasonally open/closed
Purple = ORV restricted Mar 15-Aug 31
= Current safety closure





NPS 11/18/08

Red = Closed to ORV year-round
Green = Open to ORV all year
Blue = Seasonally open/closed
= Current safety closure



NPS 11/18/08

