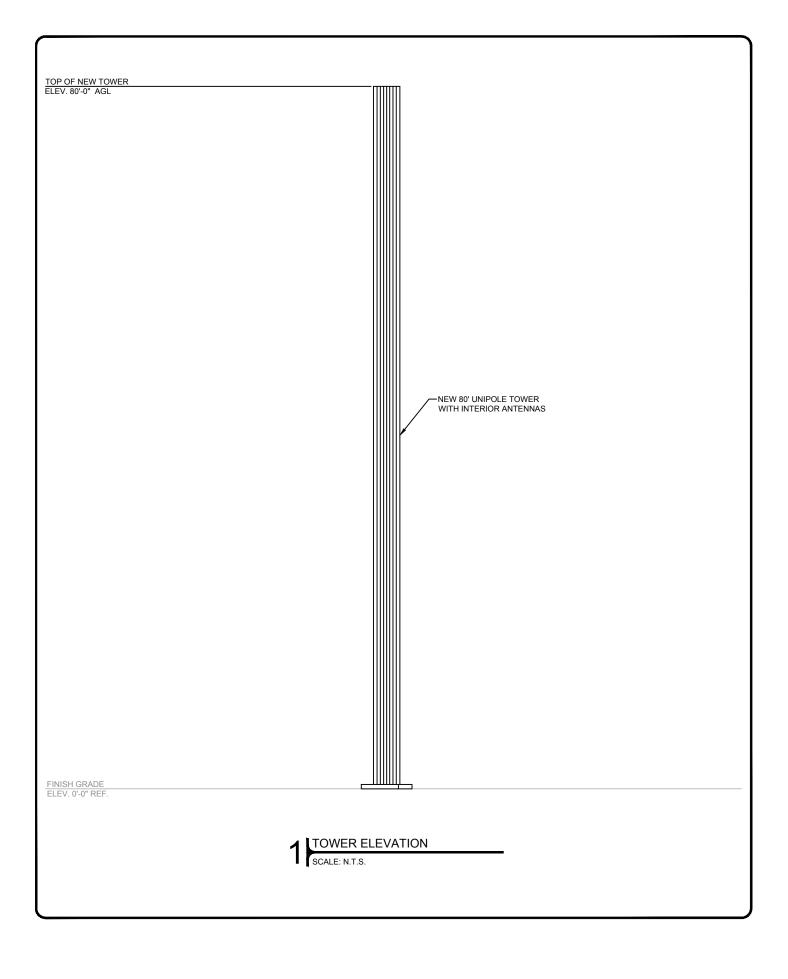
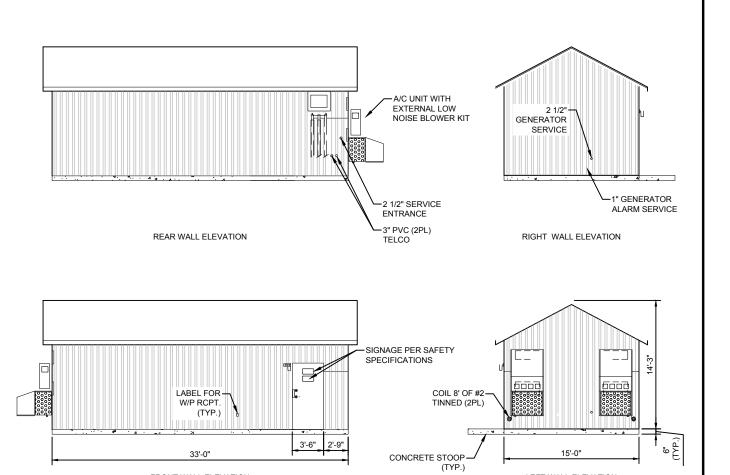
APPENDIX C – SITE DRAWINGS AND PHOTO SIMULATIONS



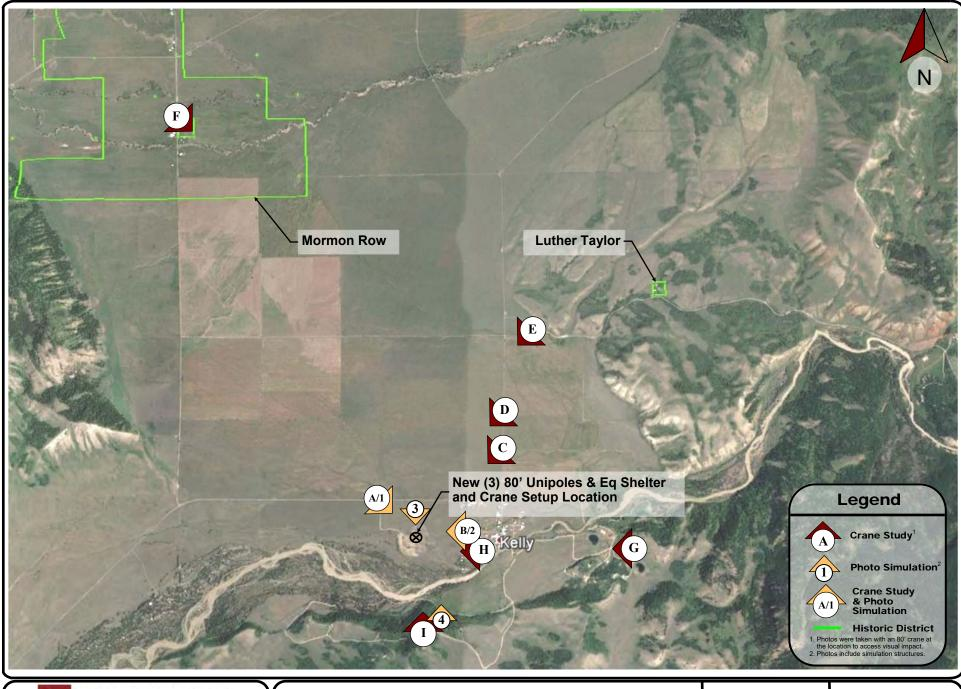
NOTES:□

- PRE-FABRICATED SHELTER EXTERIOR TO MATCH EXISTING PARK HEADWATERS LODGE ADJACENT TO SITE.
- 2. ALL DIMENSIONS SHOWN ARE FOR REFERENCE ONLY.
- 3. GENERATOR SHELTER EXTERIOR TO BE OF SIMILAR ARCHITECTURAL DESIGN.

FRONT WALL ELEVATION



LEFT WALL ELEVATION





KELLY PIT
VISUAL IMPACT STUDY & PHOTO SIMULATION
DIAMOND COMMUNICATIONS
GRAND TETON NATIONAL PARK

DATE PRINTED

07/20/18



Existing View from the North



New (3) 80' Unipole Towers with Internal Antennas and Equipment Shelters

(This Photo Simulation is for Illustrative Purposes Only)



KELLY PIT
PHOTO SIMULATION
DIAMOND COMMUNICATIONS
GRAND TETON NATIONAL PARK

DATE PRINTED

07/20/18





Existing View from the South



New (3) 80' Unipole Towers with Internal Antennas and Equipment Shelters

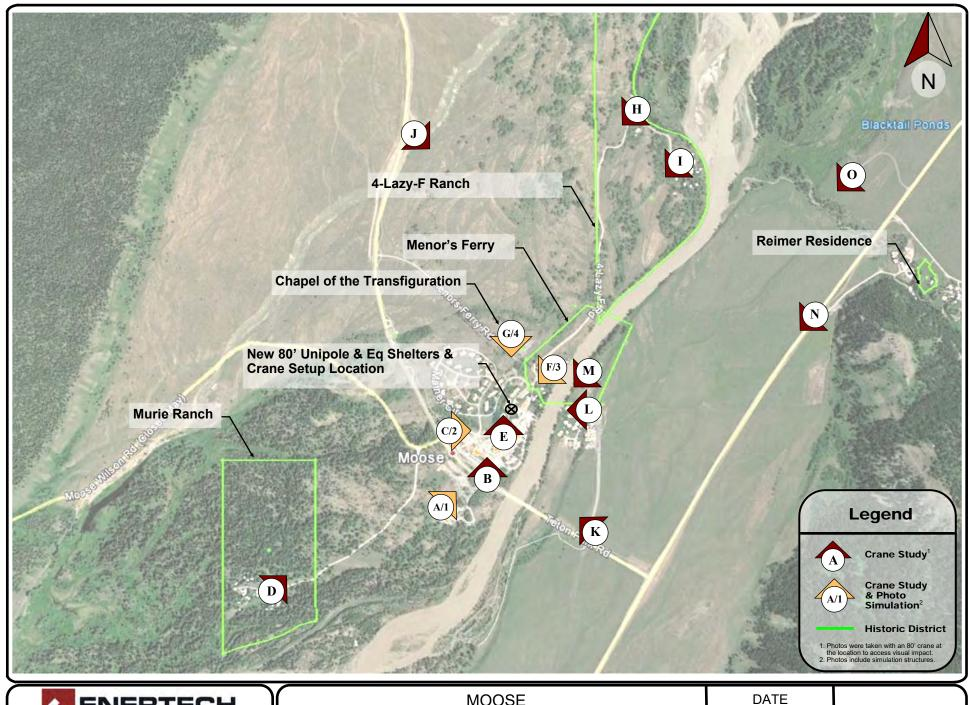
(This Photo Simulation is for Illustrative Purposes Only)



KELLY PIT
PHOTO SIMULATION
DIAMOND COMMUNICATIONS
GRAND TETON NATIONAL PARK

DATE PRINTED 07/20/18







MOOSE
VISUAL IMPACT STUDY & PHOTO SIMULATION
DIAMOND COMMUNICATIONS
GRAND TETON NATIONAL PARK

DATE PRINTED



Existing View to the North East



New 80' Unipole Tower with Interior Antennas and Equipment Shelter



1820 Watson Lane East New Braunfels, Texas 78130 www.enertechresources.com MOOSE
PHOTO SIMULATION
DIAMOND COMMUNICATIONS
GRAND TETON NATIONAL PARK

DATE PRINTED





Existing View to the South



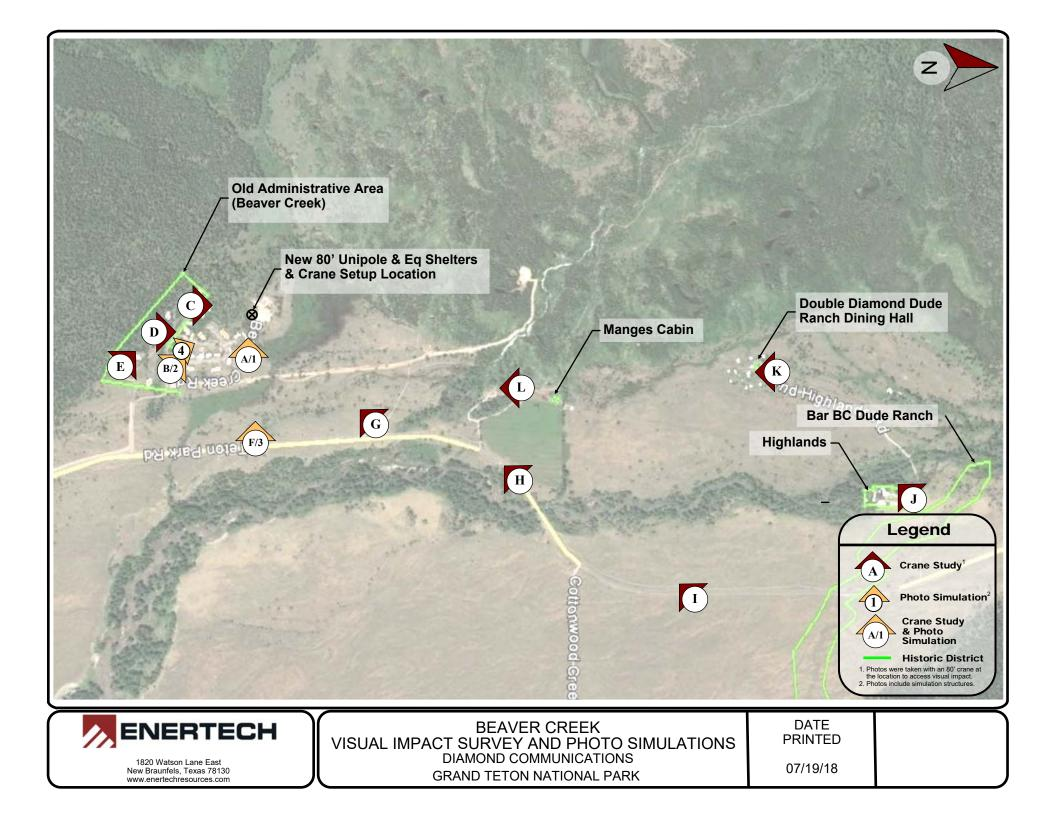
New 80' Unipole Tower with Interior Antennas and Equipment Shelter




1820 Watson Lane East New Braunfels, Texas 78130 www.enertechresources.com MOOSE
PHOTO SIMULATION
DIAMOND COMMUNICATIONS
GRAND TETON NATIONAL PARK

DATE PRINTED







Existing View to the West



New 80' Unipole Tower with Interior Antennas and Equipment Shelter



1820 Watson Lane East New Braunfels, Texas 78130 www.enertechresources.com BEAVER CREEK
PHOTO SIMULATION
DIAMOND COMMUNICATIONS
GRAND TETON NATIONAL PARK

DATE PRINTED

07/19/18



Existing View to the North West



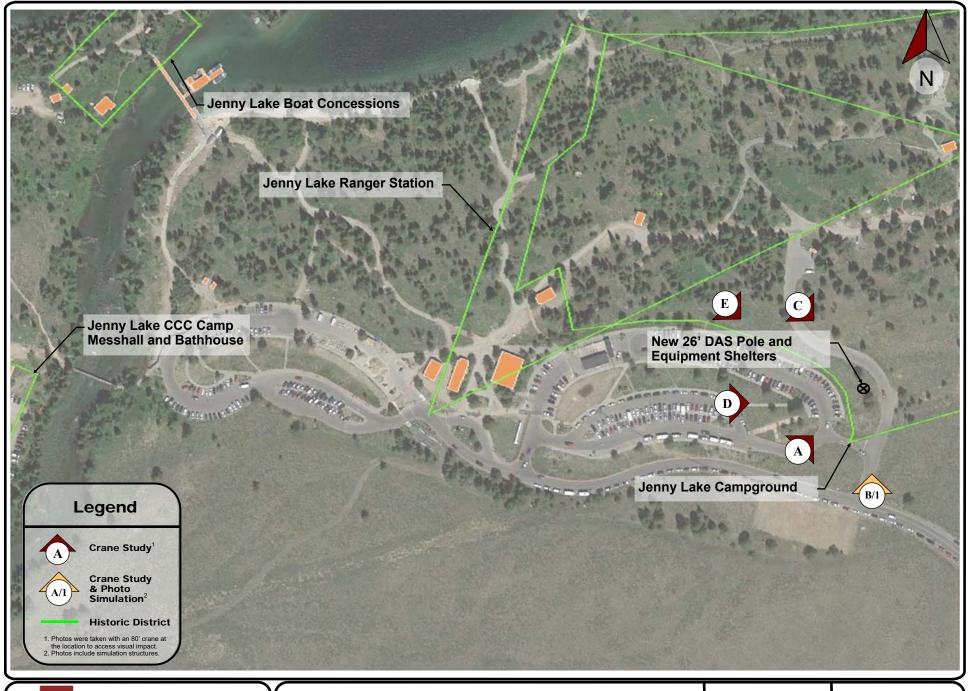
New 80' Unipole with Interior Antennas and Equipment Shelter



1820 Watson Lane East New Braunfels, Texas 78130 www.enertechresources.com BEAVER CREEK
PHOTO SIMULATION
DIAMOND COMMUNICATIONS
GRAND TETON NATIONAL PARK

DATE PRINTED


07/19/18






SOUTH JENNY LAKE POLE 1 & EQUIP SHELTER VISUAL IMPACT STUDY & PHOTO SIMULATION DIAMOND COMMUNICATIONS GRAND TETON NATIONAL PARK

DATE PRINTED



Existing View from the South East

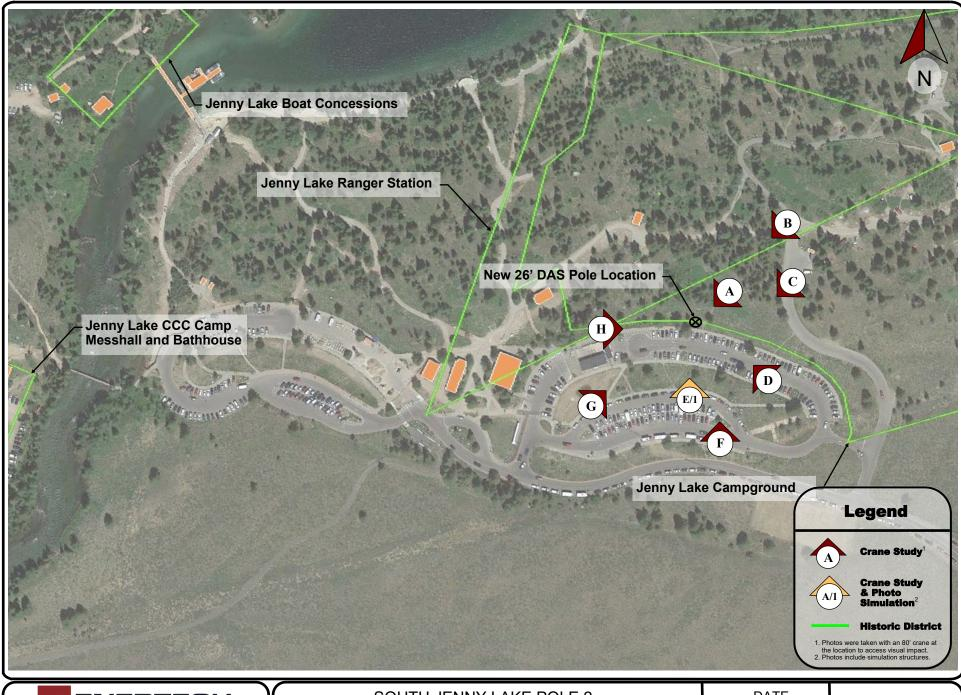


New 26' Pole #1 with Interior Antennas and Equipment Shelter



SOUTH JENNY LAKE LODGE PHOTO SIMULATION DIAMOND COMMUNICATIONS GRAND TETON NATIONAL PARK

DATE PRINTED 7/19/18





SOUTH JENNY LAKE POLE 2
VISUAL IMPACT STUDY & PHOTO SIMULATION
DIAMOND COMMUNICATIONS
GRAND TETON NATIONAL PARK

DATE PRINTED



Existing View from the South East

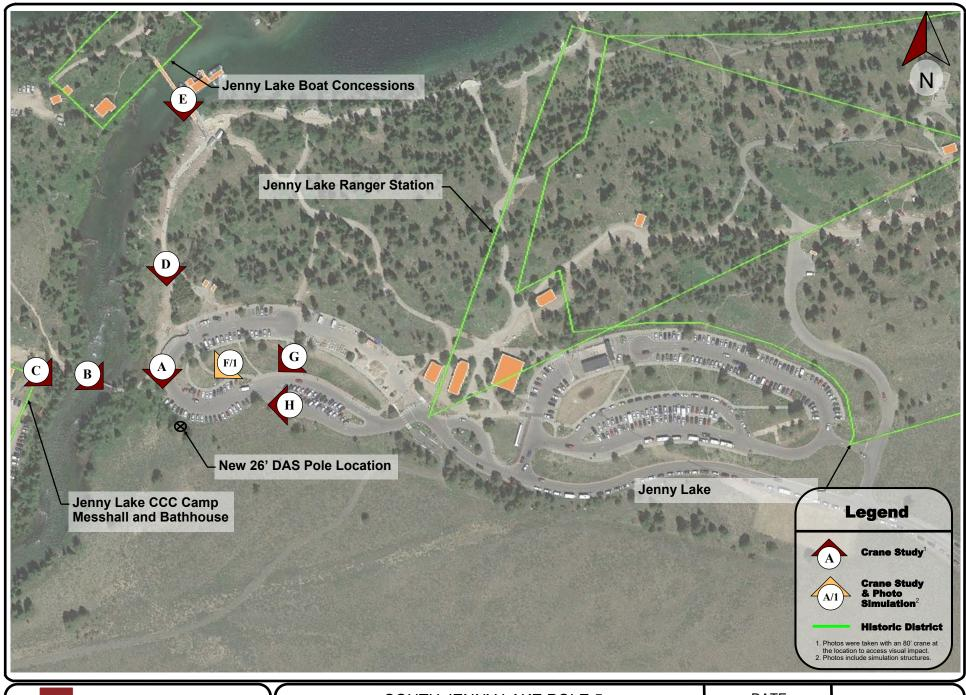


New 26' Pole #2 with Interior Antennas



1820 Watson Lane East New Braunfels, Texas 78130 www.enertechresources.com SOUTH JENNY LAKE LODGE PHOTO SIMULATION DIAMOND COMMUNICATIONS GRAND TETON NATIONAL PARK

DATE PRINTED 7/19/18





SOUTH JENNY LAKE POLE 5
VISUAL IMPACT STUDY & PHOTO SIMULATION
DIAMOND COMMUNICATIONS
GRAND TETON NATIONAL PARK

DATE PRINTED



Existing View from the North

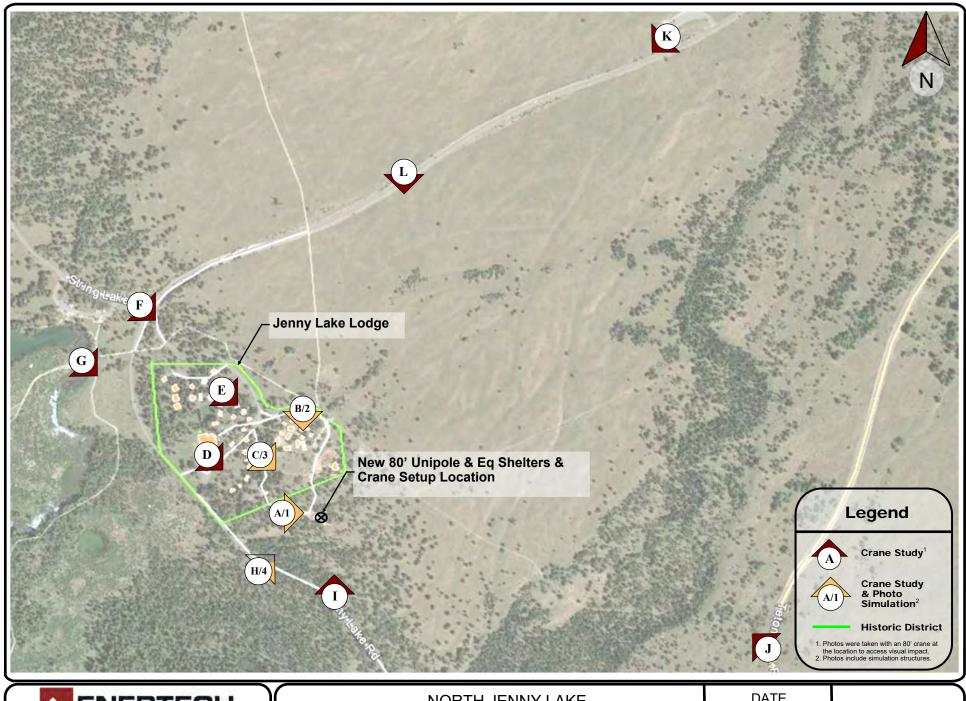


New 26' Pole #5 with Interior Antennas



1820 Watson Lane East New Braunfels, Texas 78130 www.enertechresources.com SOUTH JENNY LAKE LODGE PHOTO SIMULATION DIAMOND COMMUNICATIONS GRAND TETON NATIONAL PARK


DATE PRINTED 7/19/18




ENERTECH

1820 Watson Lane East New Braunfels, Texas 78130 www.enertechresources.com NORTH JENNY LAKE
VISUAL IMPACT STUDY & PHOTO SIMULATION
DIAMOND COMMUNICATIONS
GRAND TETON NATIONAL PARK

DATE PRINTED



Existing View to the South



New 80' Unipole Tower with Interior Antennas and Equipment Shelter



1820 Watson Lane East New Braunfels, Texas 78130 www.enertechresources.com NORTH JENNY LAKE LODGE PHOTO SIMULATION DIAMOND COMMUNICATIONS GRAND TETONS NATIONAL PARK

DATE PRINTED

07/19/18





JACKSON LAKE LODGE SHELTER
VISUAL IMPACT STUDY & PHOTO SIMULATION
DIAMOND COMMUNICATIONS
GRAND TETON NATIONAL PARK

DATE PRINTED



Existing View from the East



New Equipment Shelter

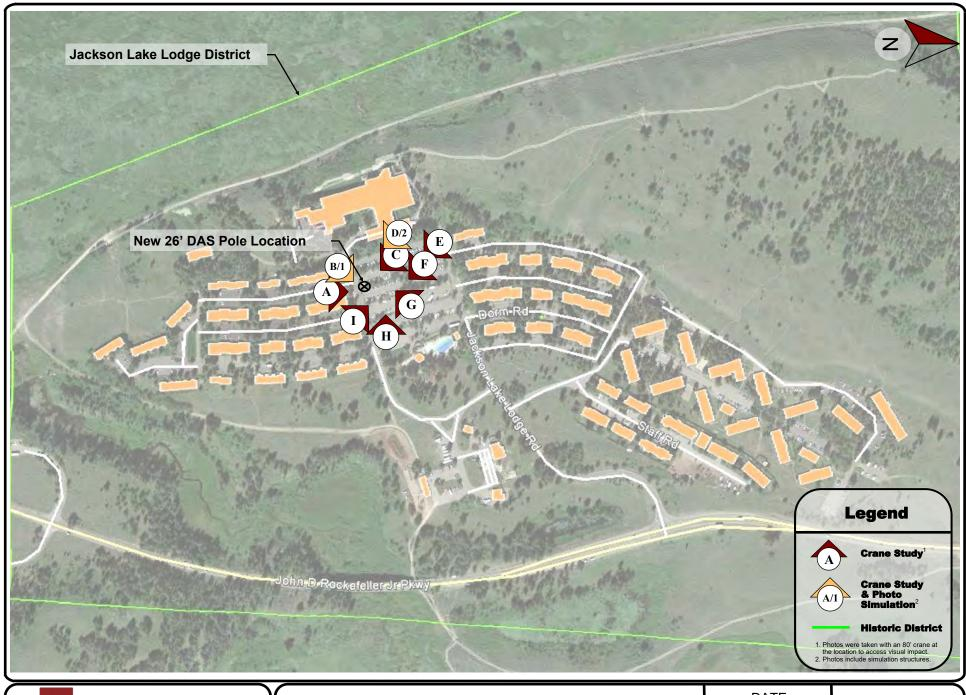


1820 Watson Lane East New Braunfels, Texas 78130 www.enertechresources.com DIAMOND COMMUNICATIONS
PHOTO SIMULATION
GRAND TETON NATIONAL PARK
JACKSON LAKE LODGE

DATE PRINTED

07/11/18


A





JACKSON LAKE LODGE POLE 6
VISUAL IMPACT STUDY & PHOTO SIMULATION
DIAMOND COMMUNICATIONS
GRAND TETON NATIONAL PARK

DATE PRINTED



Existing View to the South West



New 26' Pole #6 with Interior Antennas



1820 Watson Lane East New Braunfels, Texas 78130 www.enertechresources.com JACKSON LAKE LODGE PHOTO SIMULATION DIAMOND COMMUNICATIONS GRAND TETON NATIONAL PARK DATE PRINTED

07/19/18





DIAMOND COMMUNICATIONS
GRAND TETON NATIONAL PARK
VISUAL IMPACT STUDY & PHOTO SIMULATION
SIGNAL MOUNTAIN

DATE PRINTED

07/17/18



Existing View to the West



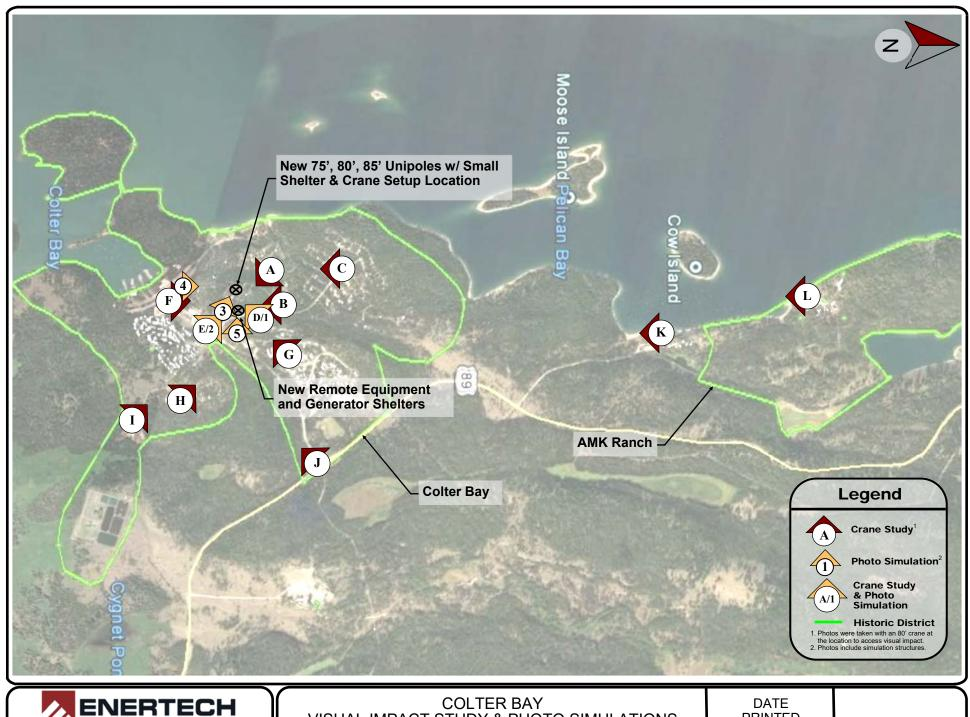
New 80' Unipole Tower with Interior Antennas and Equipment Shelter



1820 Watson Lane East New Braunfels, Texas 78130 www.enertechresources.com SIGNAL MOUNTAIN
PHOTO SIMULATION
DIAMOND COMMUNICATIONS
GRAND TETON NATIONAL PARK

DATE PRINTED







COLTER BAY
VISUAL IMPACT STUDY & PHOTO SIMULATIONS
DIAMOND COMMUNICATIONS **GRAND TETON NATIONAL PARK**

DATE PRINTED



Existing View to the North West



New 80' Unipole Tower with Interior Antennas and Equipment Shelter

(This Photo Simulation is for Illustrative Purposes Only)



1820 Watson Lane East New Braunfels, Texas 78130 www.enertechresources.com COLTER BAY
PHOTO SIMULATION
DIAMOND COMMUNICATIONS
GRAND TETON NATIONAL PARK

DATE PRINTED

07/19/18



Existing View to the North



New 80' Unipole Tower with Interior Antennas and Equipment Shelter



1820 Watson Lane East New Braunfels, Texas 78130 www.enertechresources.com COLTER BAY
PHOTO SIMULATION
DIAMOND COMMUNICATIONS
GRAND TETON NATIONAL PARK

DATE PRINTED





Existing View to the South West

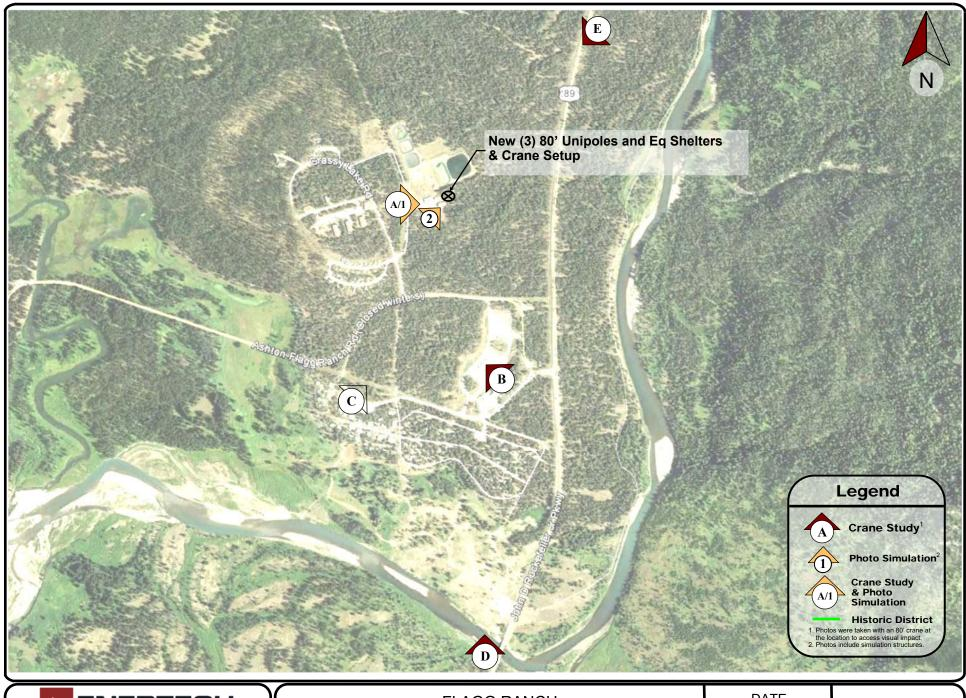


New Remote Equipment Shelter



1820 Watson Lane East New Braunfels, Texas 78130 www.enertechresources.com COLTER BAY
PHOTO SIMULATION
DIAMOND COMMUNICATIONS
GRAND TETON NATIONAL PARK

DATE PRINTED 07/19/18





FLAGG RANCH
VISUAL IMPACT STUDY & PHOTO SIMULATION
DIAMOND COMMUNICATIONS
GRAND TETON NATIONAL PARK

DATE PRINTED



Existing View to the Northeast



(3) New 80' Unipole Towers with Interior Antennas and Equipment Shelter

(This Photo Simulation is for Illustrative Purposes Only)



1820 Watson Lane East New Braunfels, Texas 78130 www.enertechresources.com FLAGG RANCH
PHOTO SIMULATION
DIAMOND COMMUNICATIONS
GRAND TETON NATIONAL PARK

DATE PRINTED

7/19/18