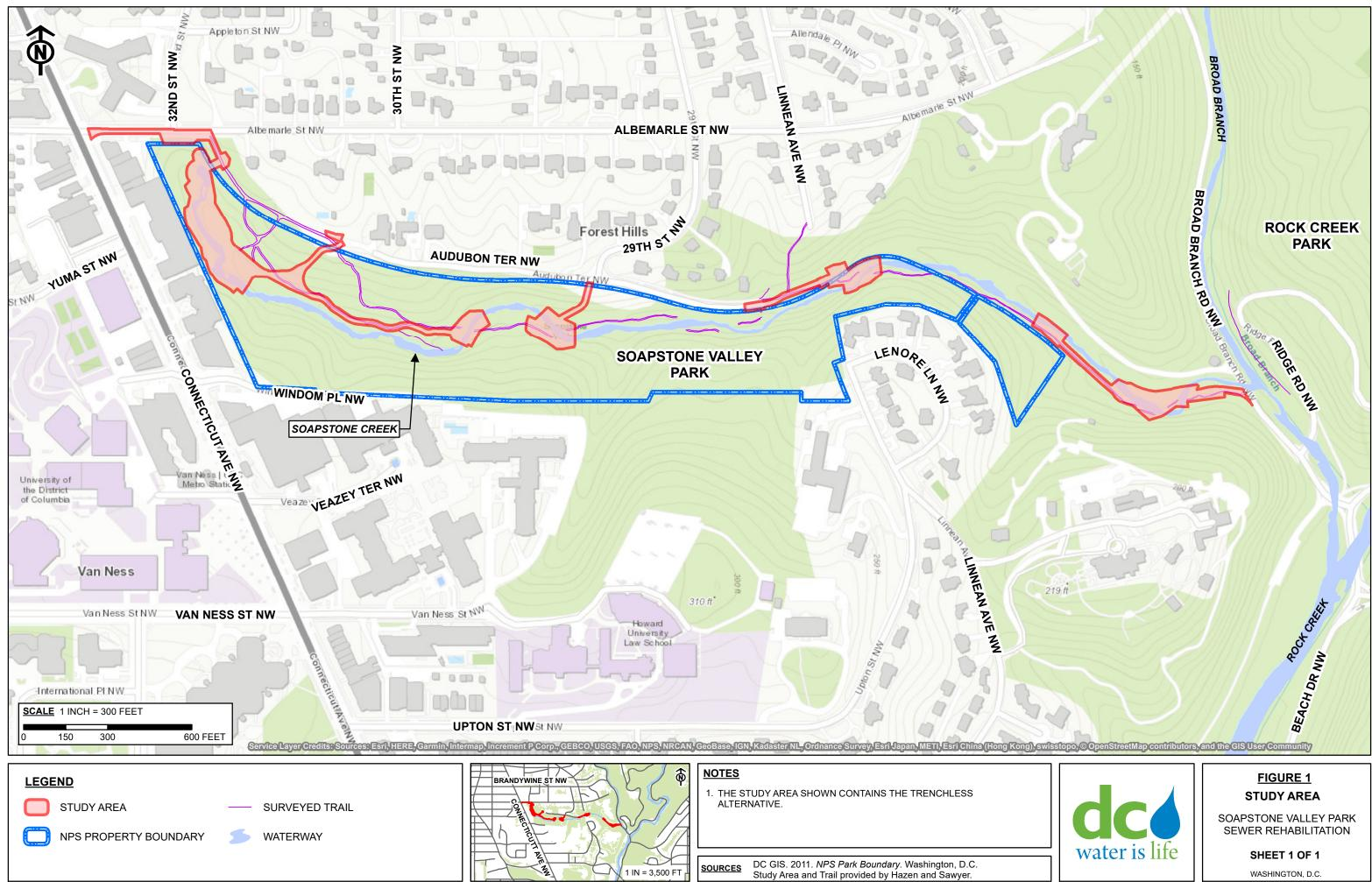
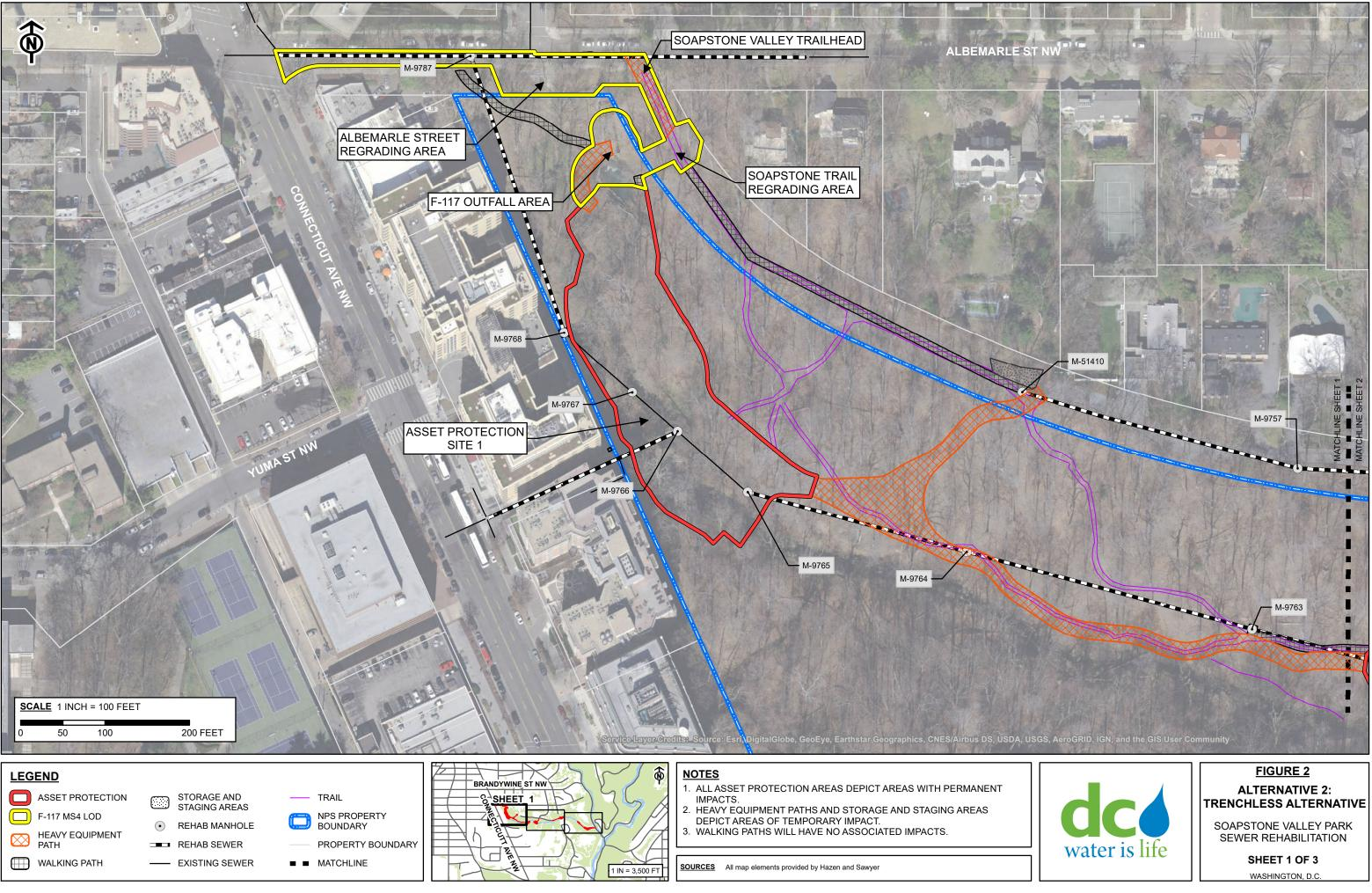
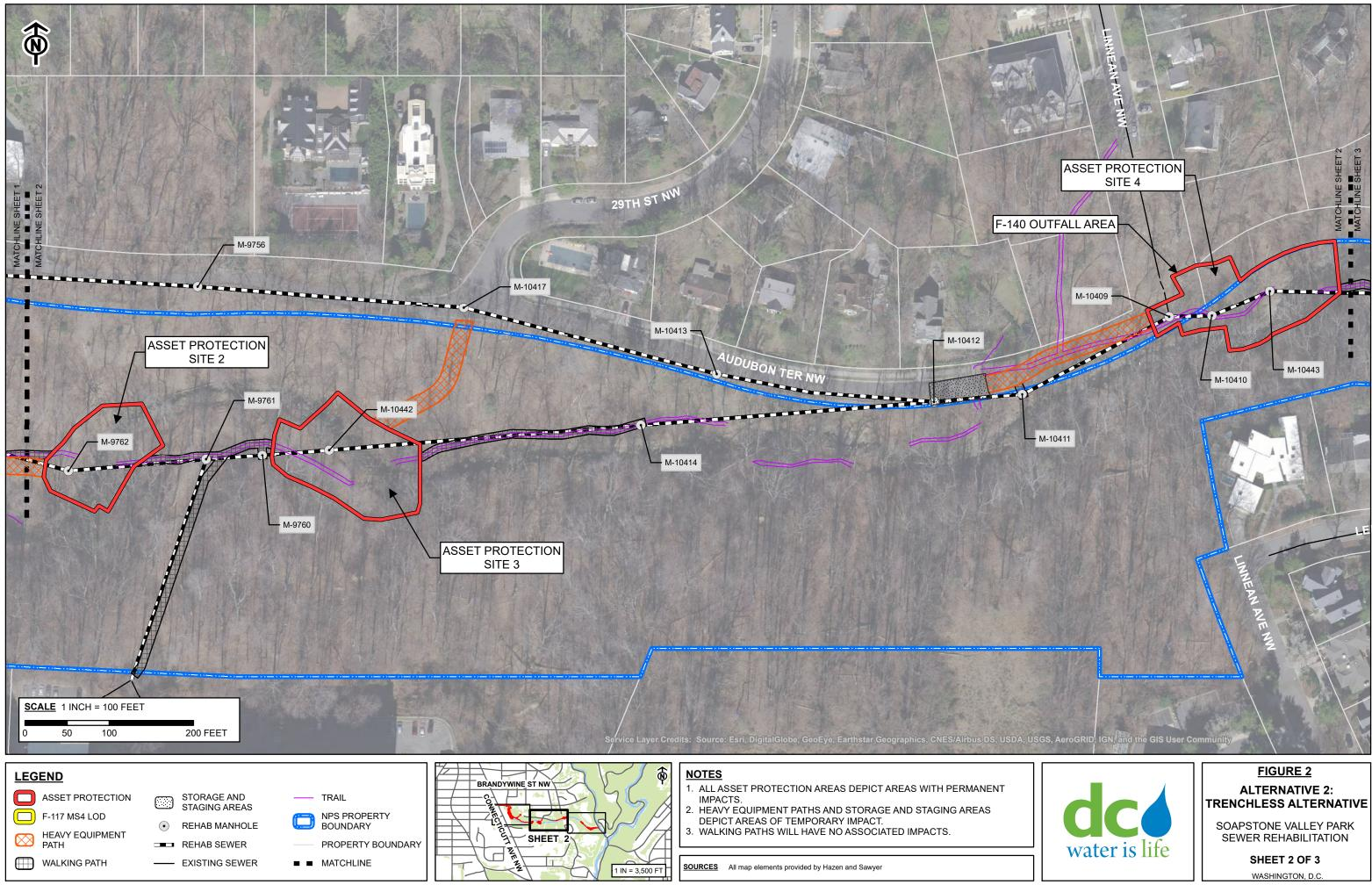
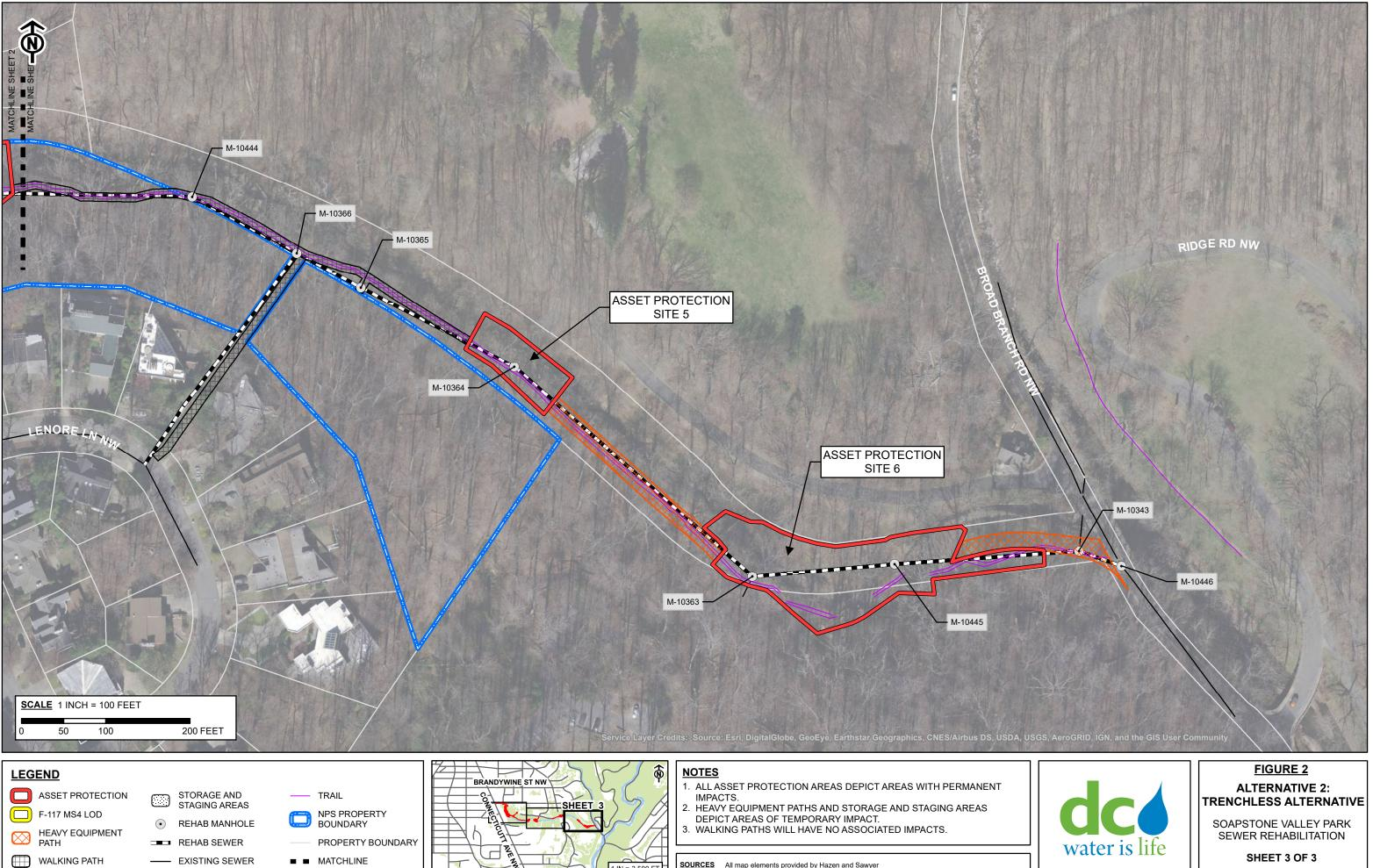
Appendix B:

# Figures





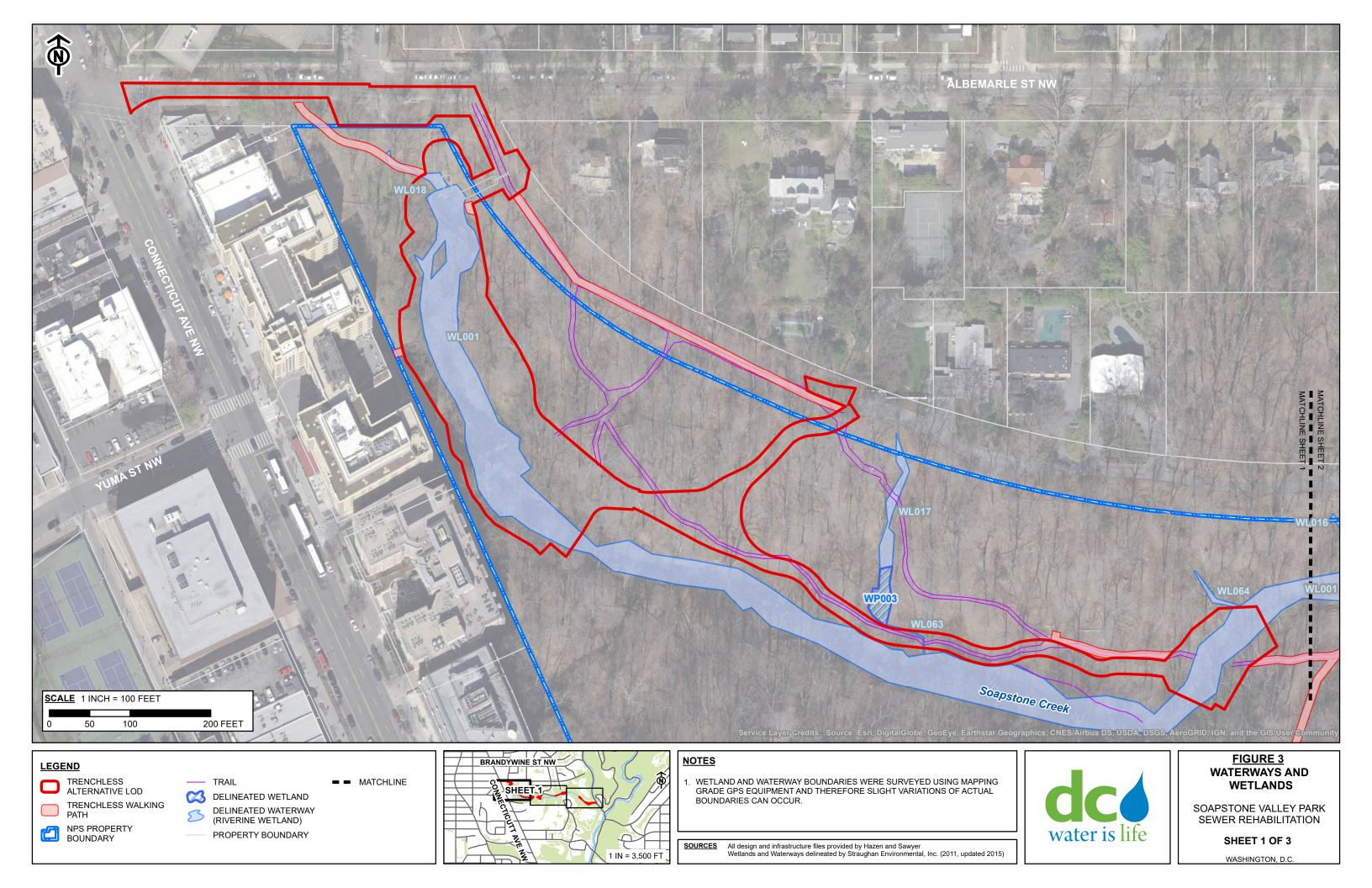


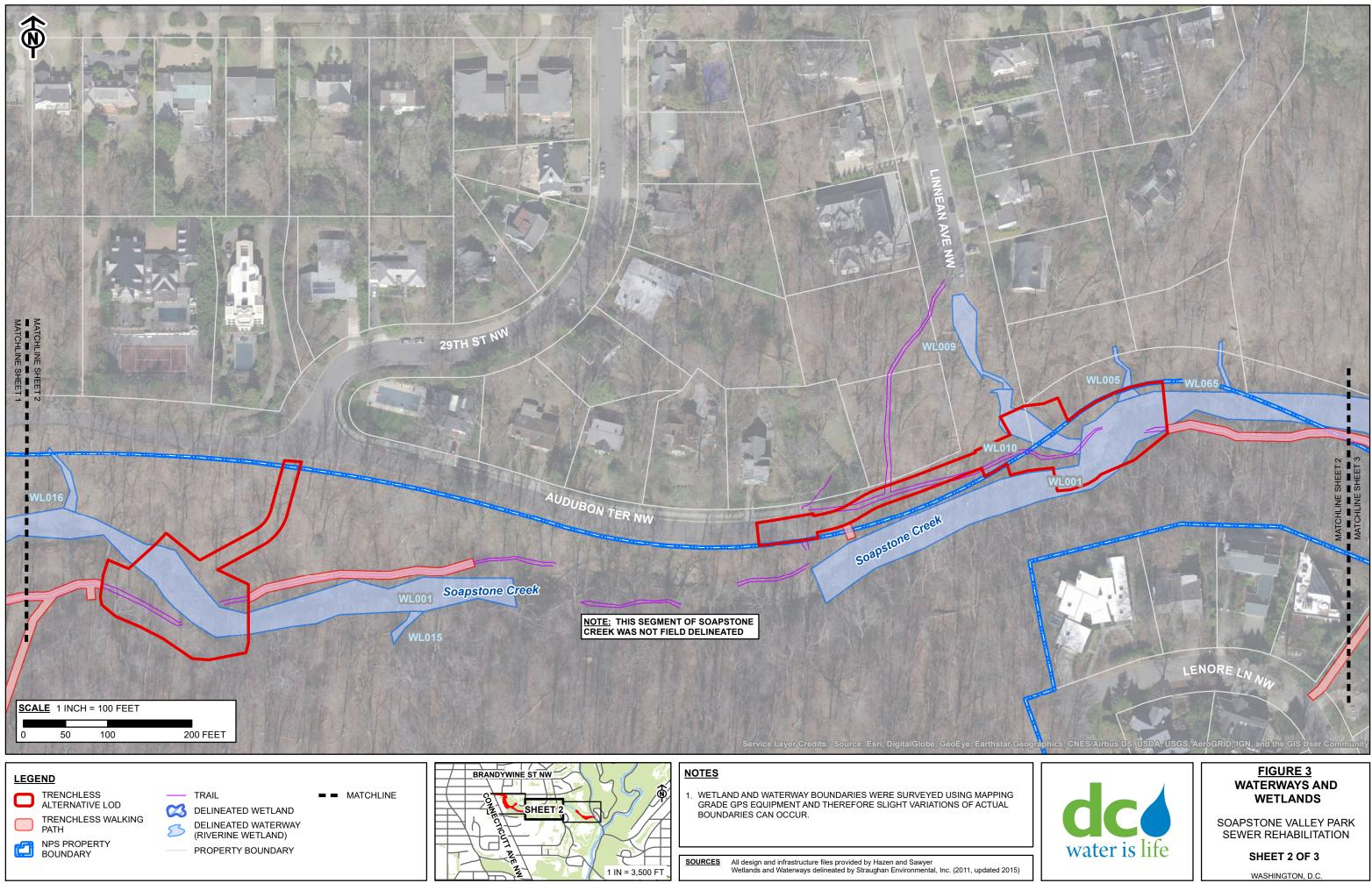


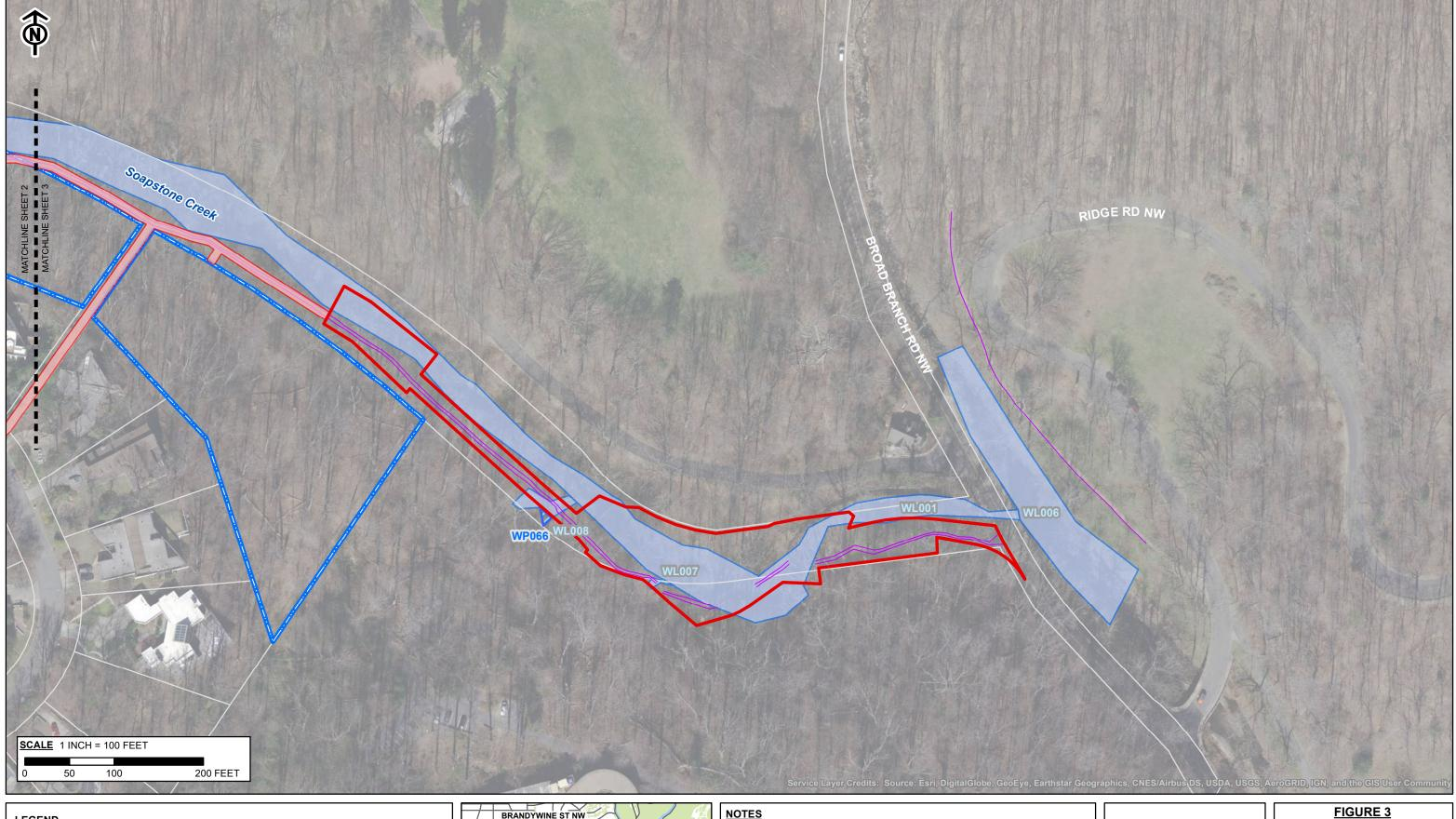
SOURCES All map elements provided by Hazen and Sawyer



WASHINGTON, D.C.











# <u>NOTES</u>

1. WETLAND AND WATERWAY BOUNDARIES WERE SURVEYED USING MAPPING GRADE GPS EQUIPMENT AND THEREFORE SLIGHT VARIATIONS OF ACTUAL BOUNDARIES CAN OCCUR.

SOURCES All design and infrastructure files provided by Hazen and Sawyer Wetlands and Waterways delineated by Straughan Environmental, Inc. (2011, updated 2015)

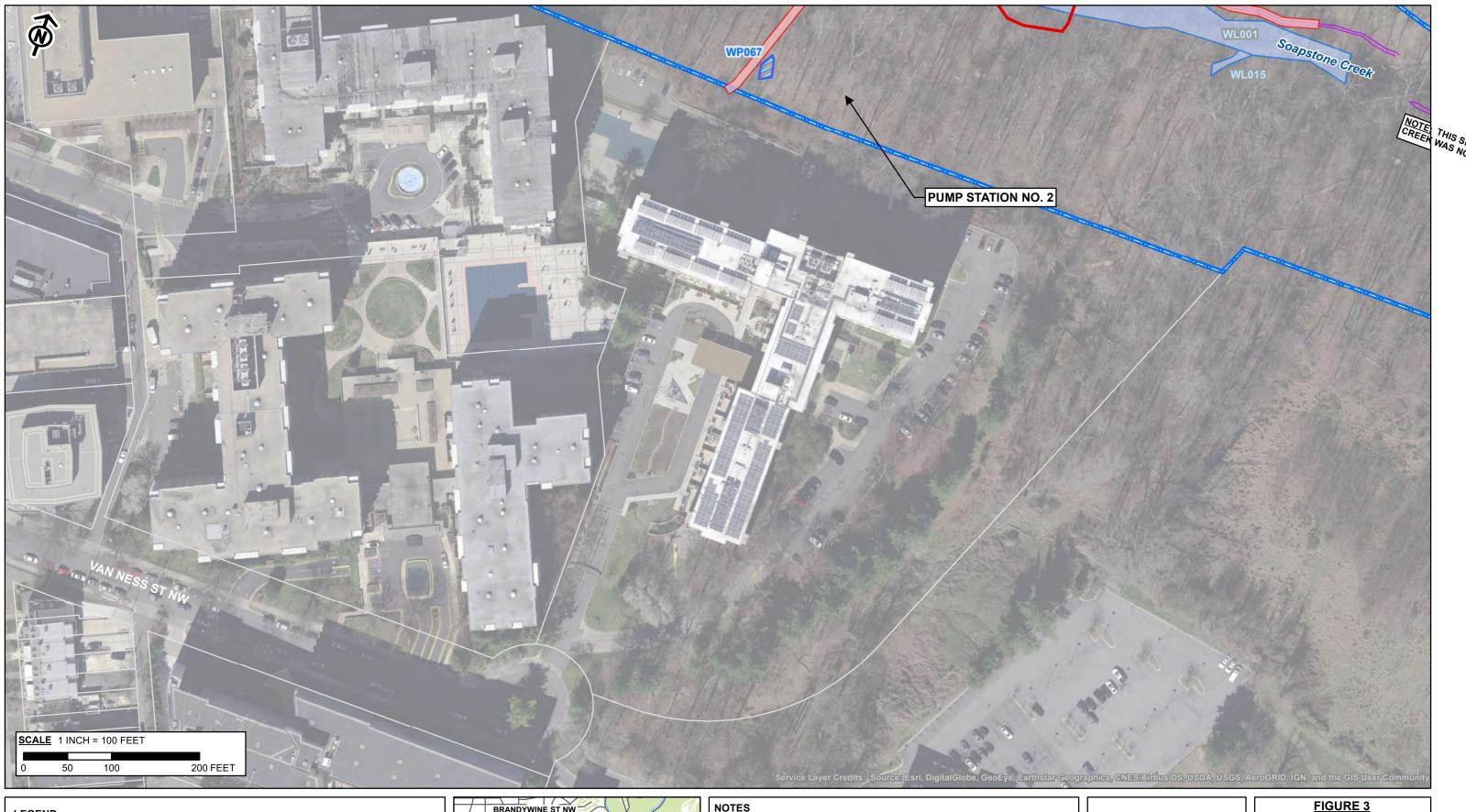




SOAPSTONE VALLEY PARK SEWER REHABILITATION

SHEET 3 OF 3

WASHINGTON, D.C.





- TRENCHLESS ALTERNATIVE LOD TRENCHLESS WALKING PATH NPS PROPERTY BOUNDARY
- TRAIL MATCHLINE CCS DELINEATED WETLAND DELINEATED WATERWAY (RIVERINE WETLAND)

B





## <u>NOTES</u>

1. WETLAND AND WATERWAY BOUNDARIES WERE SURVEYED USING MAPPING GRADE GPS EQUIPMENT AND THEREFORE SLIGHT VARIATIONS OF ACTUAL BOUNDARIES CAN OCCUR.

SOURCES All design and infrastructure files provided by Hazen and Sawyer Wetlands and Waterways delineated by Straughan Environmental, Inc. (2011, updated 2015)

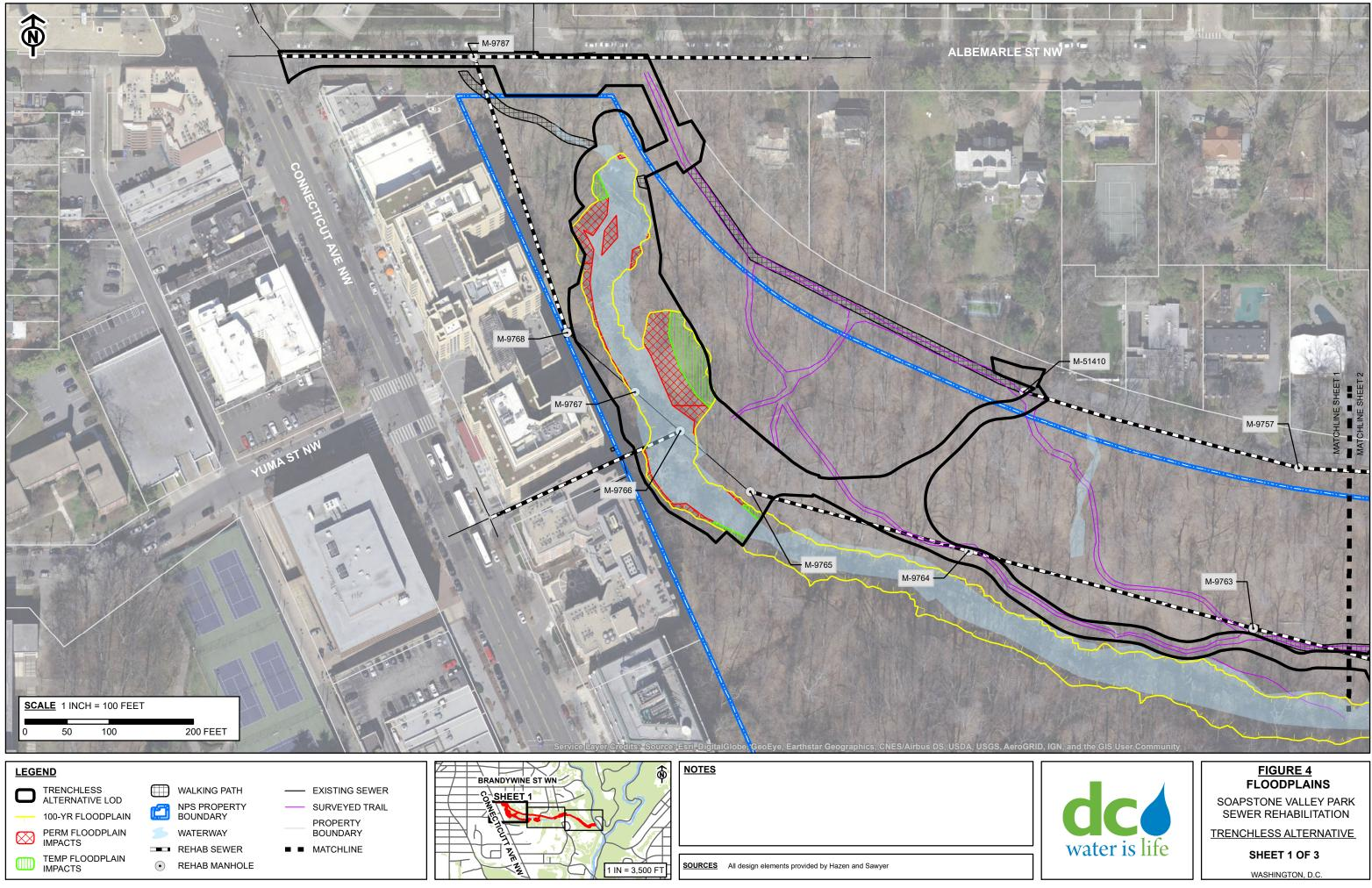


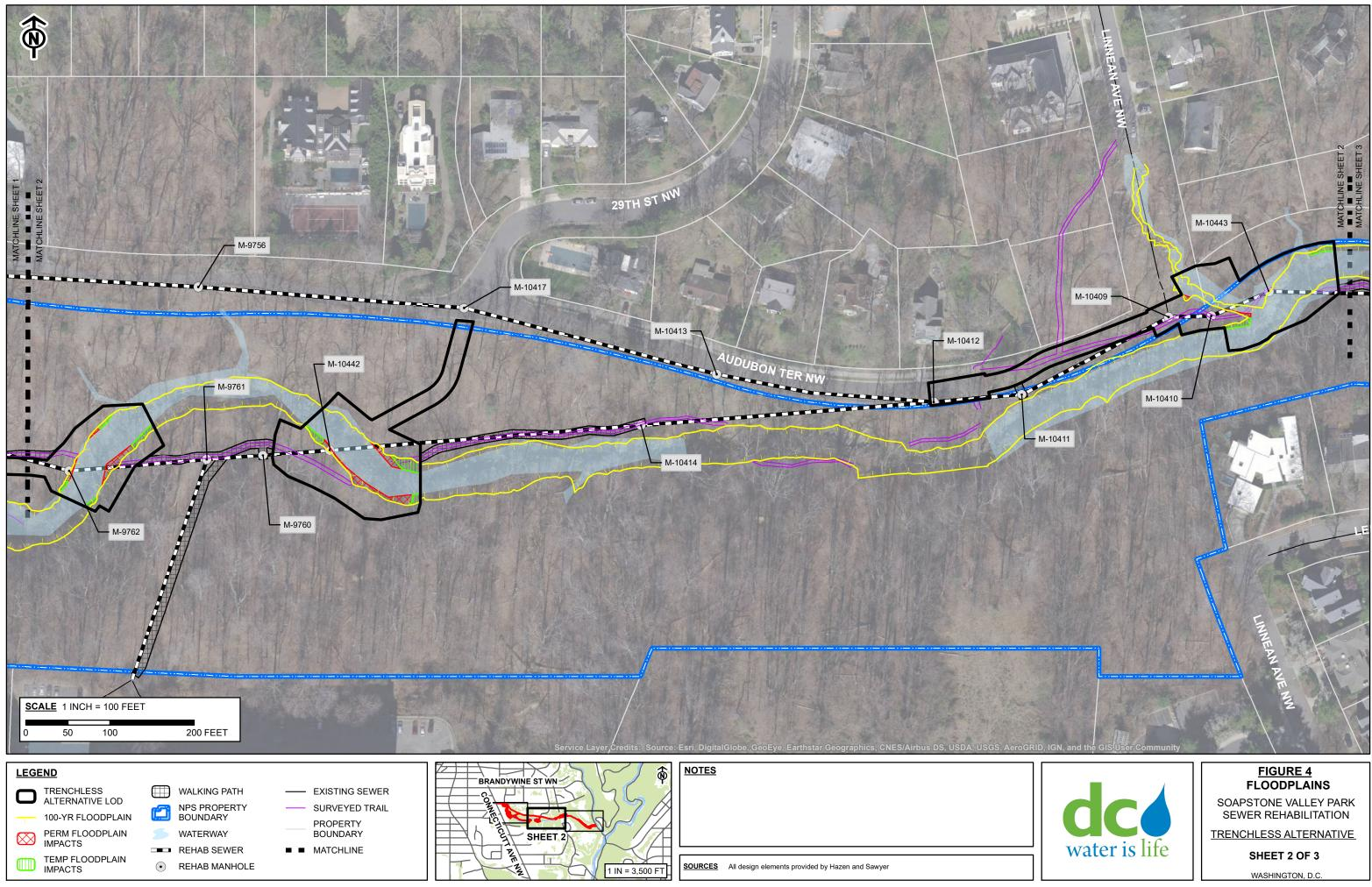


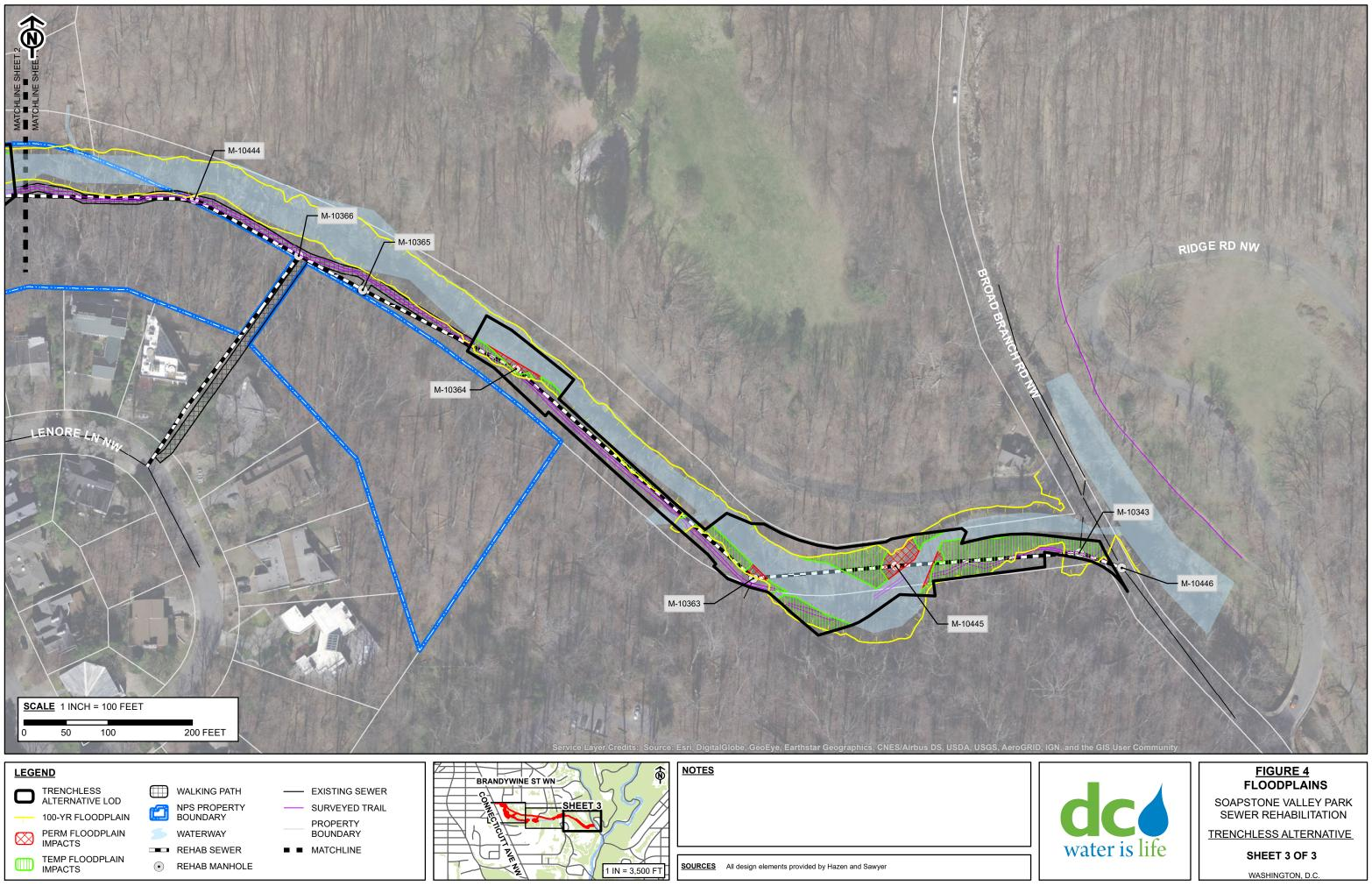
SOAPSTONE VALLEY PARK SEWER REHABILITATION

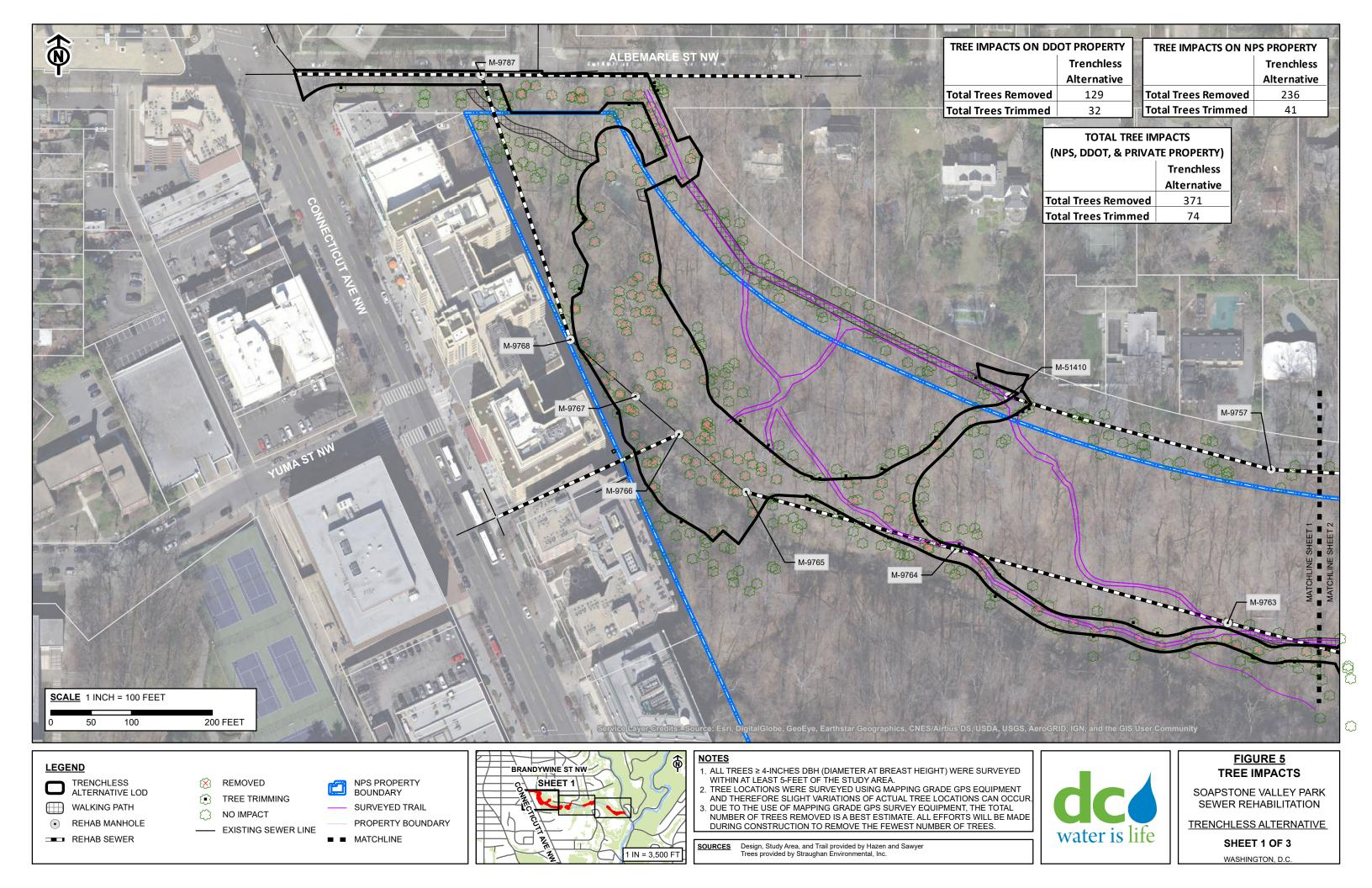
SHEET 4 OF 3

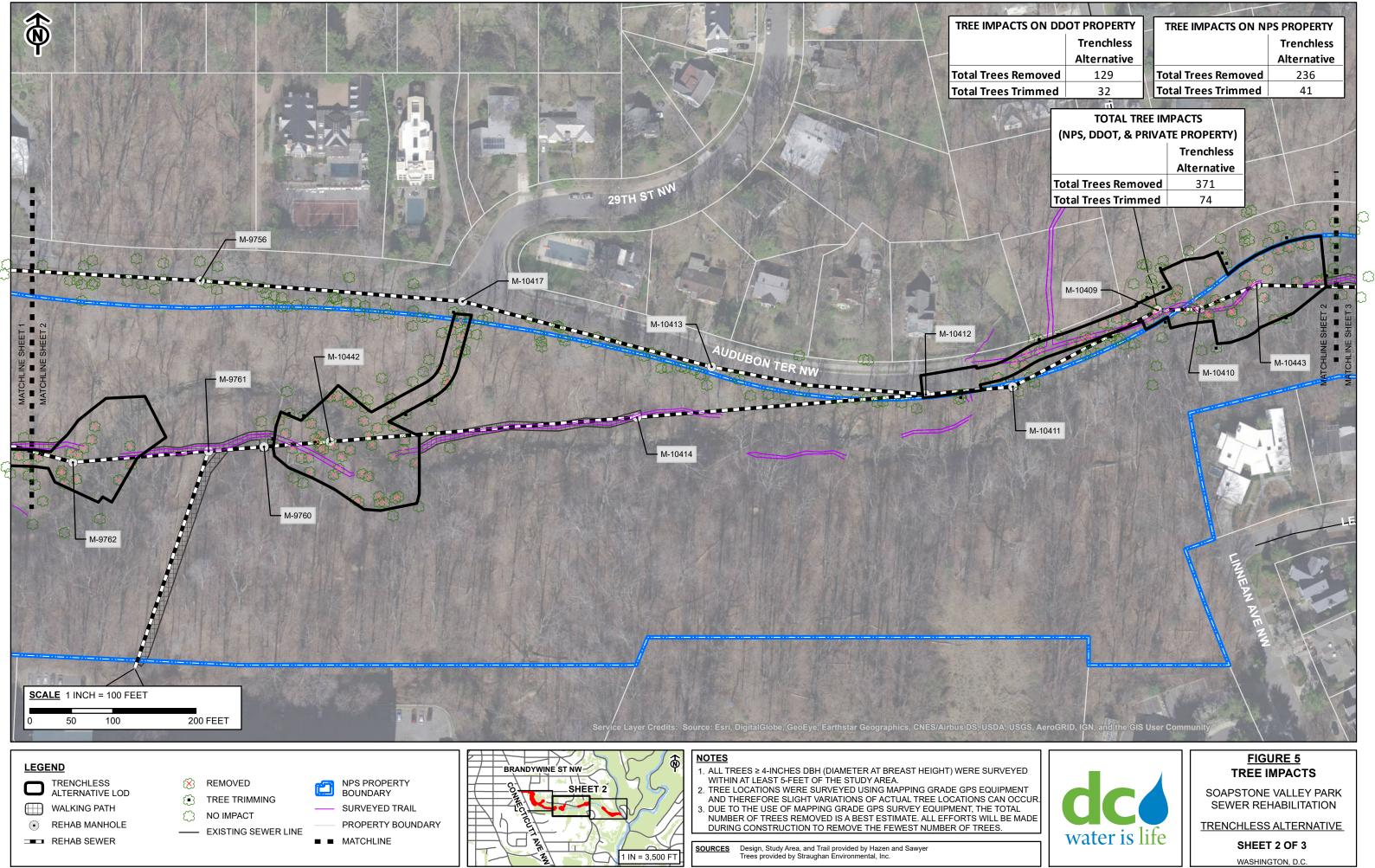
WASHINGTON, D.C.

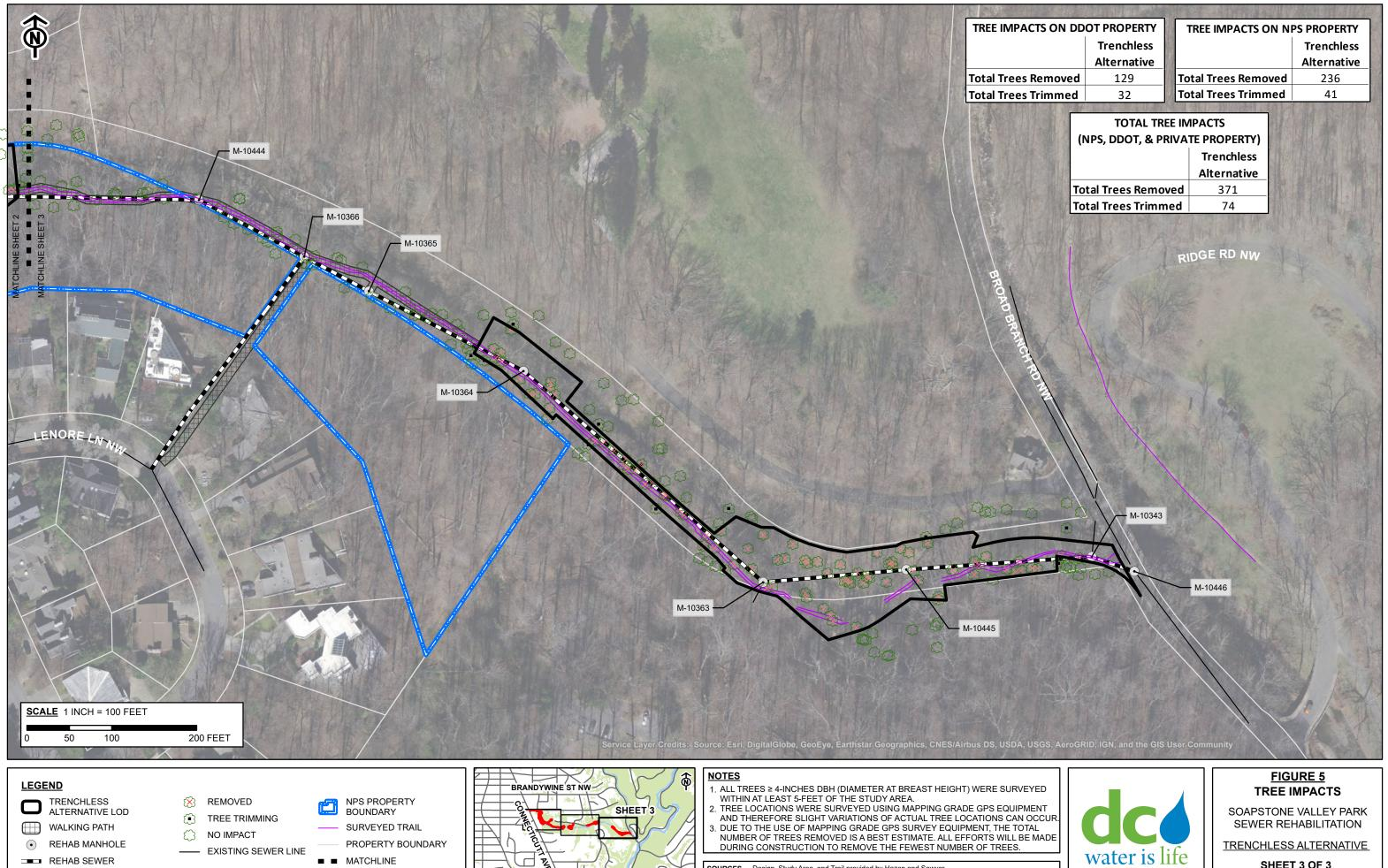








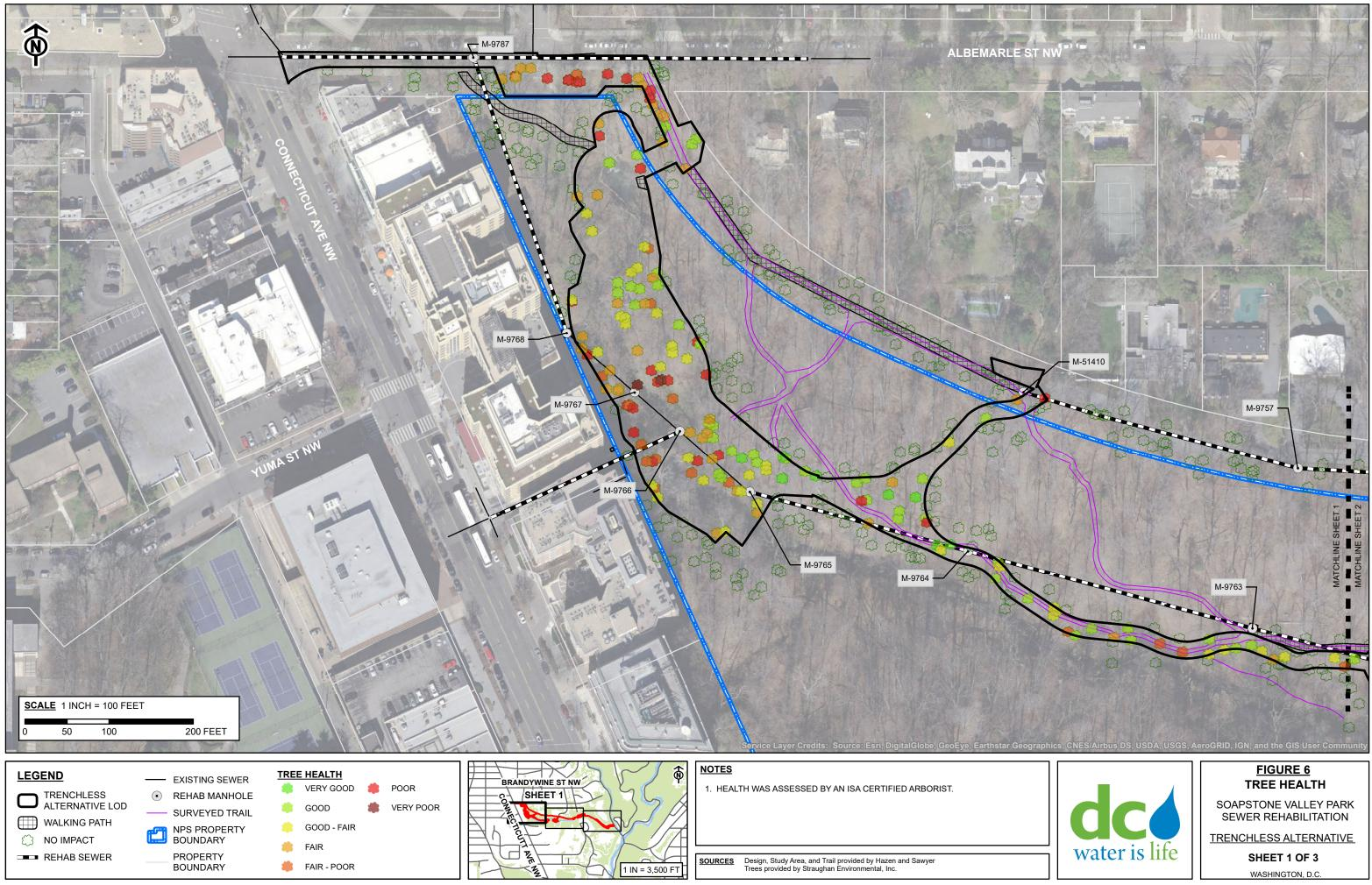


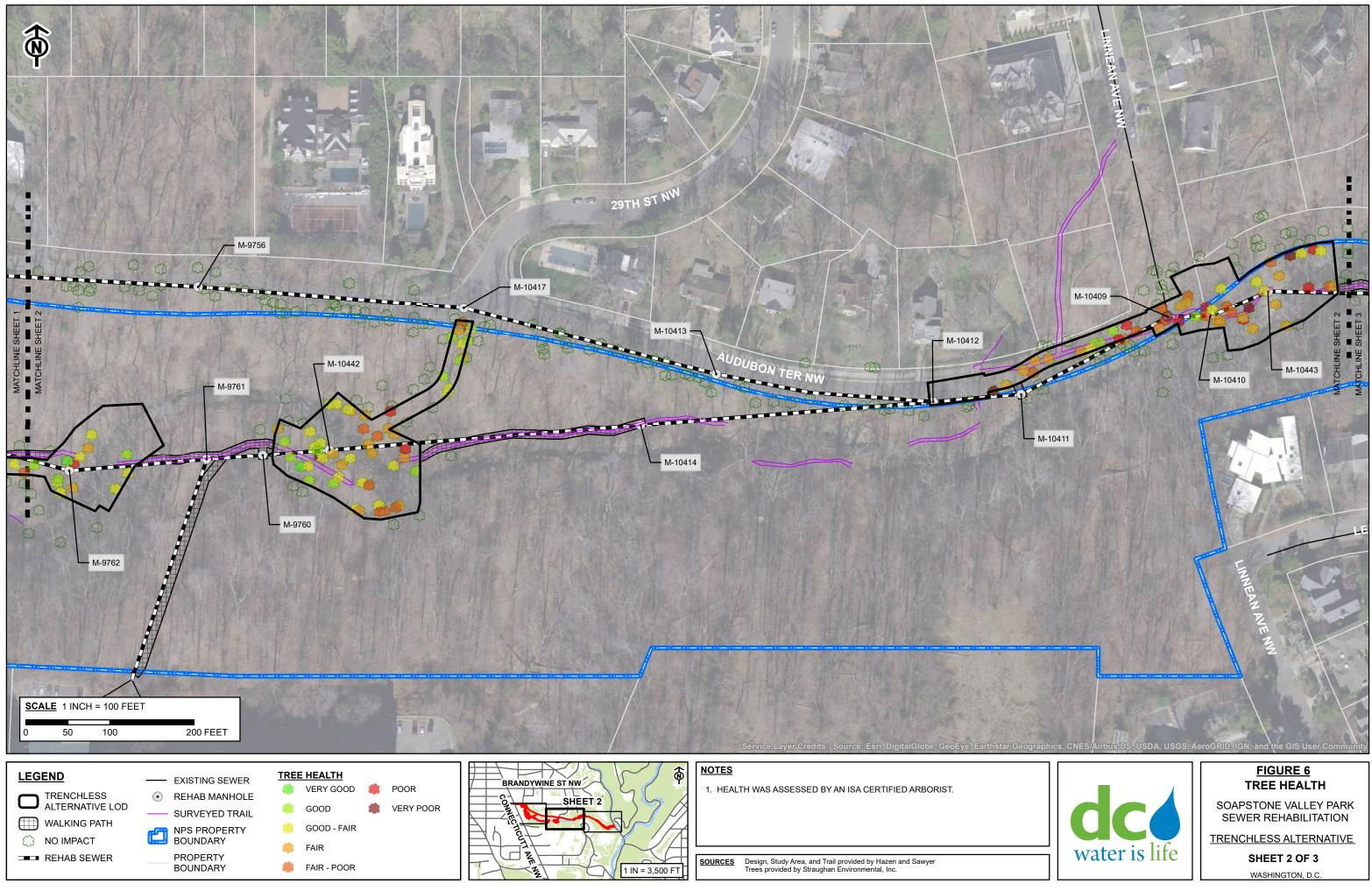


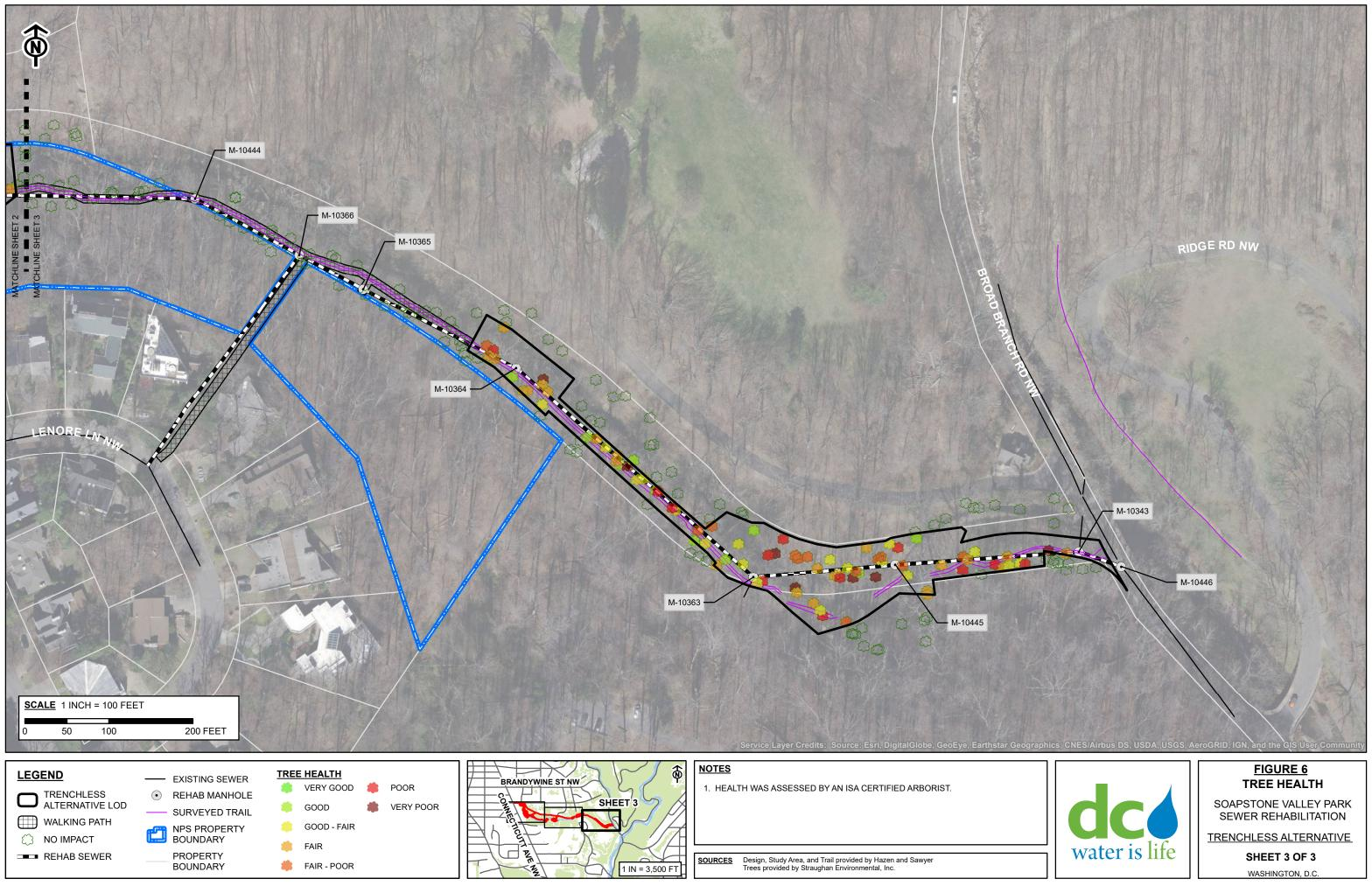
1 IN = 3,500 FT

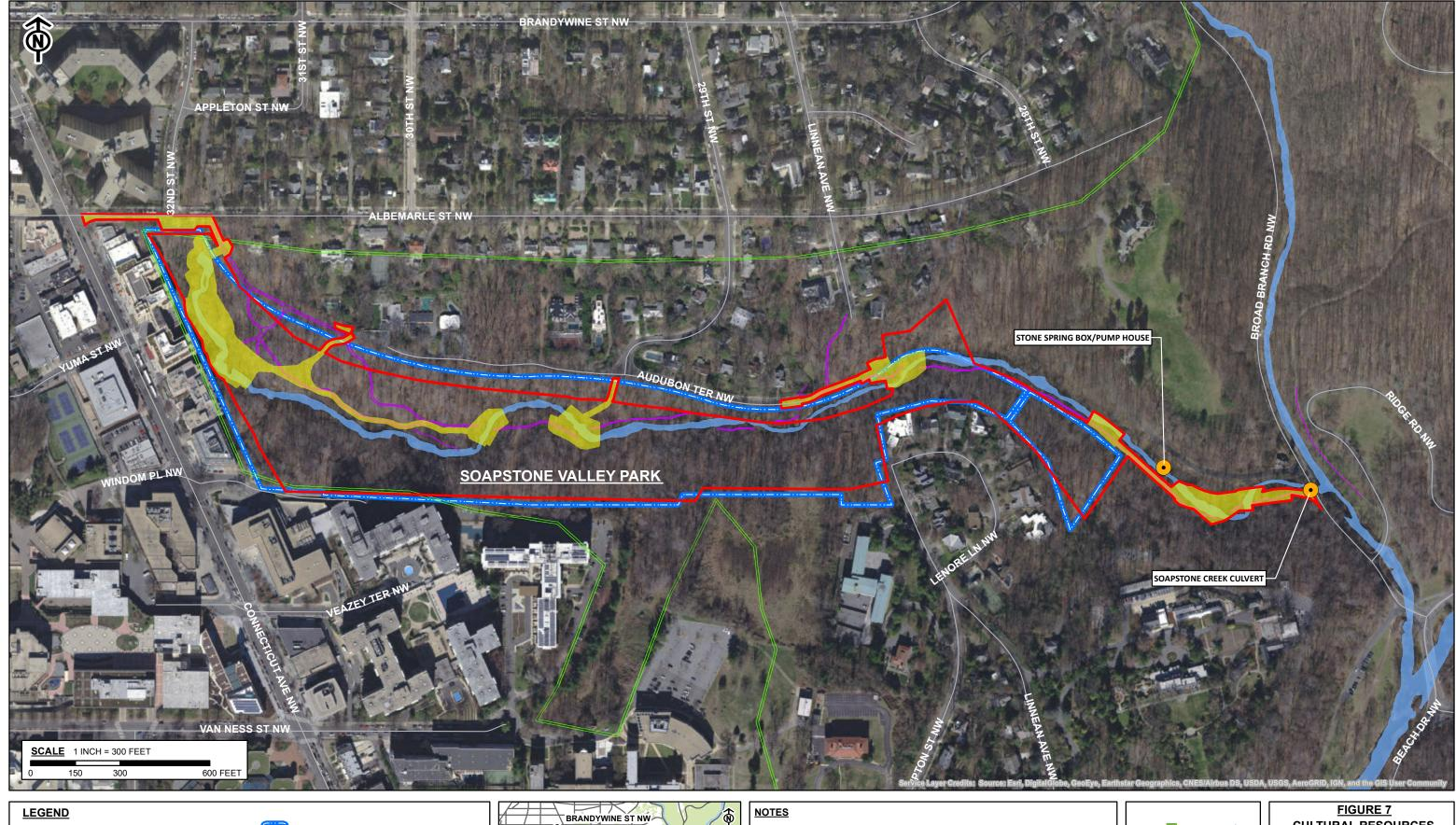
SOURCES Design, Study Area, and Trail provided by Hazen and Sawyer Trees provided by Straughan Environmental, Inc.

SHEET 3 OF 3 WASHINGTON, D.C.









- TRENCHLESS ALTERNATIVE ARCHEOLOGICAL APE
- TRENCHLESS ALTERNATIVE ARCHITECTURAL APE PROPOSED EXPANSION AREA OF ROCK
- CREEK PARK HISTORIC DISTRICT
- NPS PROPERTY BOUNDARY HISTORIC STRUCTURES SURVEYED TRAIL WATERWAY

STREET



1. BOUNDARY OF 'PROPOSED EXPANSION AREA OF ROCK CREEK PARK HISTORIC DISTRICT (HD)' WAS ADAPTED FROM MAP INCLUDED IN NATIONAL REGISTER OF HISTORIC PLACES NOMINATION FORM. THE NOMINATION IS IN PROCESS AND FINAL BOUNDARIES MAY VARY FROM WHAT IS SHOWN ON THIS MAP.

SOURCES DC GIS. 2011. NPS Park Boundary. Washington, D.C. Microsoft Corporation and/or its suppliers. 2010. bing Maps Aerial. Redmond, WA.



CULTURAL RESOURCES SOAPSTONE VALLEY PARK SEWER REHABILITATION TRENCHLESS ALTERNATIVE

> SHEET 1 OF 1 WASHINGTON, D.C.

